CITY OF NAPLES EAST GOLDEN GATE WELLFIELD TESTING AND MONITORING

HARTMAN & ASSOCIATES, INC.

engineers, hydrogeologists, surveyors & management consultants

CITY OF NAPLES EAST GOLDEN GATE WELLFIELD TESTING AND MONITORING

Prepared for

CITY OF NAPLES 380 RIVERSIDE CIRCLE NAPLES, FLORIDA 34102

Prepared by

HARTMAN & ASSOCIATES, INC. 201 EAST PINE STREET, SUITE 1000 ORLANDO, FLORIDA 32801

SEPTEMBER 2002

HAI #99.0010.007

HARTMAN & ASSOCIATES, INC.

PRINCIPALS:

Gerald C. Hartman, P.E., DEE Harold E. Schmidt, Jr., P.E., DEE James E. Christopher, P.E. Charles W. Drake, P.G. Mark A. Rynning, P.E., M.B.A. Mark I. Luke, P.S.M. William D. Musser, P.E.

SENIOR ASSOCIATES:

Marco H. Rocca, C.M.C. Roderick K. Cashe, P.E. Lawrence E. Jenkins, P.S.M.

<u>VIA UPS OVERNIGHT</u>

Mr. Robert Middleton Utilities Director City of Naples 380 Riverside Circle Naples, FL 34102

engineers, hydrogeologists, surveyors & management consultants

September 17, 2002

ASSOCIATES:

Douglas P. Dufresne, P.G. Jon D. Fox, P.E. James E. Golden, P.G. Troy E. Layton, P.E. Marker T. Woodcocck, P.E., M.B.A. Grant C. Malchow, M.B.A. John P. Toomey, P.E. W. Thomas Roberts, III, P.E. Mark A. Gabriel, P.E. George S. Filnt, M.P.A. Jennifer L. Wooddil, P.E. Jennifer L. Wooddil, P.E. Jennifer L. Wooddil, P.E. Jennifer L. Wooddil, P.E. Jennifer L. Woodshaw, P.E. Rafael A. Terrero, P.E., DEE Jill A. Manning, P.E. Daniel M. Nelson, P.E. Valerie C. Davis, P.G. Brian S. Fields, P.E.

SUBJECT: City of Naples East Golden Gate Wellfield Testing and Monitoring

Dear Mr. Middleton:


Enclosed for your review is Hartman & Associates, Inc. (HAI) Testing and Monitoring report for the City of Naples East Golden Gate Wellfield. You will receive draft responses to the WUP RAI by September 12, 2002. We conducted extensive aquifer testing and monitoring, and rainfall recording to evaluate drawdown impacts on wetlands and the lower Tamiami aquifer on the East Golden Gate Wellfield, on the Faka Union Canal, and on wetlands. Additional testing at specific sites may further assist the City in identifying and managing wellfield impacts, and in determining the impacts on surface waters and wetlands.

We appreciate the opportunity to be of service to you and trust this report will satisfy your needs. If you have any questions or comments, please do not hesitate to give me a call at (407) 839-3955.

Very truly yours,

Hartman & Associates, Inc.

W. Bruce Lafrenz, P.G. Project Manager



WBL/sas/reports/r-1/99.0010.007/Letter

Attachment

cc: Charles W. Drake, P.G., HAI

201 EAST PINE STREET • SUITE 1000 • ORLANDO, FL 32801 TELEPHONE (407) 839-3955 • FAX (407) 839-3790 • www.consulthai.com

TABLE OF CONTENTS

EAST GOLDEN GATE WELLFIELD TESTING AND MONITORING

TABLE OF CONTENTS

Section No.		Title	Page No.
	COV	ER LETTER AND SIGNATURE	
	Table	e of Contents	- i -
	List o	of Tables	- iv -
	List c	of Figures	- v -
	List c	of Appendices	- vi -
1.0	INTR	ODUCTION	
	1.1	General	1-1
	1.2	Wellfield Facilities	1-1
	1.3	Production Well Specifications	1-1
	1.4	Wellfield Testing Facilities	1-5
2.0	HYD	ROGEOLOGICAL SETTINGS	
	2.1	General	2-1
	2.2	Surficial Aquifer System	2-1
		2.2.1 Water Table Aquifer	2-5
		2.2.2 Lower Tamiami Confining Unit	2-6
		2.2.3 Lower Tamiami Aquifer	2-6
	2.3	Intermediate Aquifer System	2-7
		2.3.1 Upper Hawthorn Confining Unit	2-8
		2.3.2 Sandstone Aquifer	2-8
		2.3.3 Mid-Hawthorn Confining Unit	2-9
		2.3.4 Mid-Hawthorn Aquifer	2-10

EAST GOLDEN GATE WELLFIELD TESTING AND MONITORING

TABLE OF CONTENTS (continued)

Section <u>No.</u>		Title	Page No.
	2.4	Floridan Aquifer System	2-11
		2.4.1 Upper Floridan Aquifer	2-11
		2.4.2 Floridan Aquifer Middle Confining Unit	2-12
		2.4.3 Lower Floridan Aquifer	2-12
	2.5	Summary	2-13
3.0	TES	TING AND MONITORING PROCEDURES	
	3.1	General	3-1
	3.2	Monitor Wells	3-1
	3.3	Lithologic Descriptions	3-6
	3.4	Hydrologic Data Collection	3-6
	3.5	CRDT Testing	3-7
		3.5.1 CRDT – Phase One	3-7
		3.5.2 CRDT – Phase Two	3-10
4.0	ANA	LYSES AND RESULTS	
	4.1	General	4-1
	4.2	Water Level Monitoring	4-2
		4.2.1 Canal Stage Monitoring	4-2
		4.2.2 Groundwater Elevation Monitoring	4-4
	4.3	Aquifer Performance Test Methods of Analysis	4-11
		4.3.1 Walton (Hantush-Jacob) Method	4-11
		4.3.2 Jacob Straight-Line Method	4-13
		4.3.3 Hantush-Jacob Forward Solution Method	4-14
WDI //			

091102

EAST GOLDEN GATE WELLFIELD TESTING AND MONITORING

TABLE OF CONTENTS (continued)

Section <u>No.</u>	•••••	Title	Page No.
		4.3.4 Slug Test Analysis – Bouwer-Rice Method	4-15
	4.4	APT Results	4-17
		4.4.1 CRDT – Production Well #3	4-17
		4.4.2 CRDT – Production Well #23	4-21
		4.4.3 CRDT – Production Well #24	4-27
		4.4.4 Slug Tests	4-34
5.0	CON	ICLUSIONS AND RECOMMENDATIONS	
	5.1	Conclusions	5-1
	5.2	Recommendations	5-2

- iii -

EAST GOLDEN GATE WELLFIELD TESTING AND MONITORING

LIST OF TABLES

Table No.	Description	Page No.
1-1	East Golden Gate Wellfield Production Well Summary	1-4
3-1	East Golden Gate Wellfield Monitor Well Summary	3-5
3-2	Data Collection Schedule	3-9
4-1	Equilibrium Drawdown	4-5
4-2	Lower Tamiami Aquifer APT Testing Results	4-19

EAST GOLDEN GATEWELLFIELD TESTING AND MONITORING

LIST OF FIGURES

<u>Figure No.</u>	Title	Page No.
1-1	City of Naples Wellfield Location Map	1-2
1-2	East Golden Gate Wellfield Location Map	1-3
1-3	Monitoring Well Locations	1-6
2-1	East Golden Gate Well Acquifer Testing and Monitoring Report	2-2
2-2	Geologic Cross Section A - A', City of Naples	2-3
2-3	Generalized Hydrogeologic Cross Section of Collier	2-4
	County Area	
3-1	Monitoring Well Locations	3-2
3-2	Deep Monitor Well Construction Detail	3-3
3-3	Shallow Monitor Well Construction Detail	3-4
3-4	Monitoring Well Layout – Well #3 CRDT	3-8
4-1	Rainfall and Stage – Faka Union Canal	4-3
4-2	Monitor Well Hydrographs – MW3a & MW3b	4-6
4-3	Monitor Well Hydrographs – MW3c & MW3d	4-7
4-4	Monitor Well Hydrographs – MW3e & MW3f	4-8
4-5	Well #3 CRDT Hydrographs – Production Zone Monitor Wells	4-9
4-6	Well #3 CRDT Hydrographs – Shallow Monitor Wells	4-10
4-7	Walton Method – Well #3 CRDT	4-18
4-8	Jacob Straight Line Method – Well #3 CRDT	4-20
4-9	Hantush Forward Straight Line Method – Well #3 CRDT	4-22

- v -

EAST GOLDEN GATEWELLFIELD TESTING AND MONITORING

LIST OF FIGURES (continued)


Figure No.	Title	Page No.
4-10	Walton Method – Well #23 CRDT	4-23
4-11	Walton Method – Well #23 Recovery	4-24
4-12	Jacob Straight Line Method – Well #23 CRDT	4-25
4-13	Jacob Straight Line Method – Well #23 Recovery	4-26
4-14	Hantush Forward Solution Method – Well #23 CRDT	4-28
4-15	Hantush Forward Solution Method – Well #23 Recovery	4-29
4-16	Walton Method – Well #24 CRDT	4-30
4-17	Walton Method – Well #24 Recovery	4-31
4-18	Jacob Straight Line Method – Well #24 CRDT	4-32
4-19	Jacob Straight Line Method – Well #24 Recovery	4-33
4-20	Hantush Forward Solution Method – Well #24 CRDT	4-35
4-21	Hantush Forward Solution Method – Well #24 Recovery	4-36

LIST OF APPENDICES

Α	Well	Completion	Reports and	Well	Construction	Permits
---	------	------------	-------------	------	--------------	---------

- B Lithologic Logs
- C Background Hydrologic Data
- D CRDT Data Well #3
- E CRDT Data Wells #23 and #24
- F Slug Test Data

- vi -



SECTION 1 INTRODUCTION

1.1 GENERAL

Wellfield testing and monitoring was undertaken at the East Golden Gate Wellfield to provide additional tools for wellfield management, and, if possible to document the level of impacts to nearby surface waters and wetlands. This document contains information that includes wellfield facilities, regional hydrogeology, aquifer testing procedures, and aquifer performance test (APT) results and analyses, and recommendations for additional assessments. Appendices to this report provide additional data about bore hole lithology, aquifer tests, and wellfield monitoring of rainfall and canal states. Those data will be useful in responding to requests for information from the SFWMD.

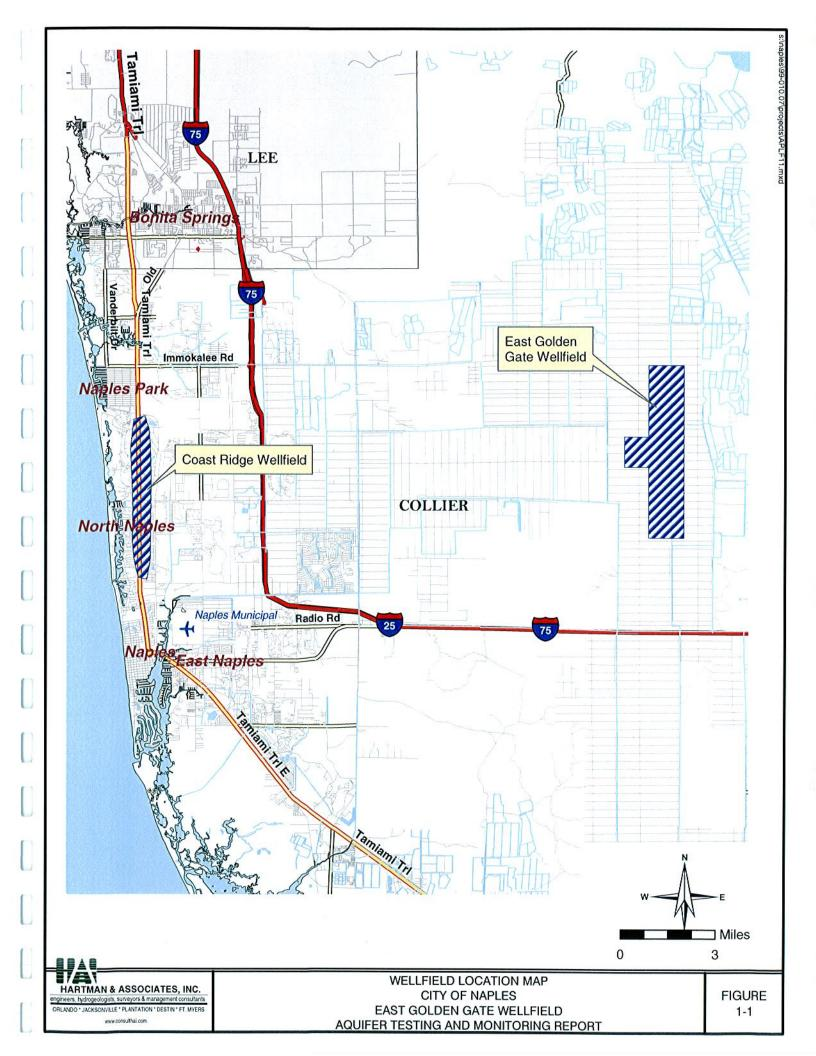
1.2 WELLFIELD FACILITIES

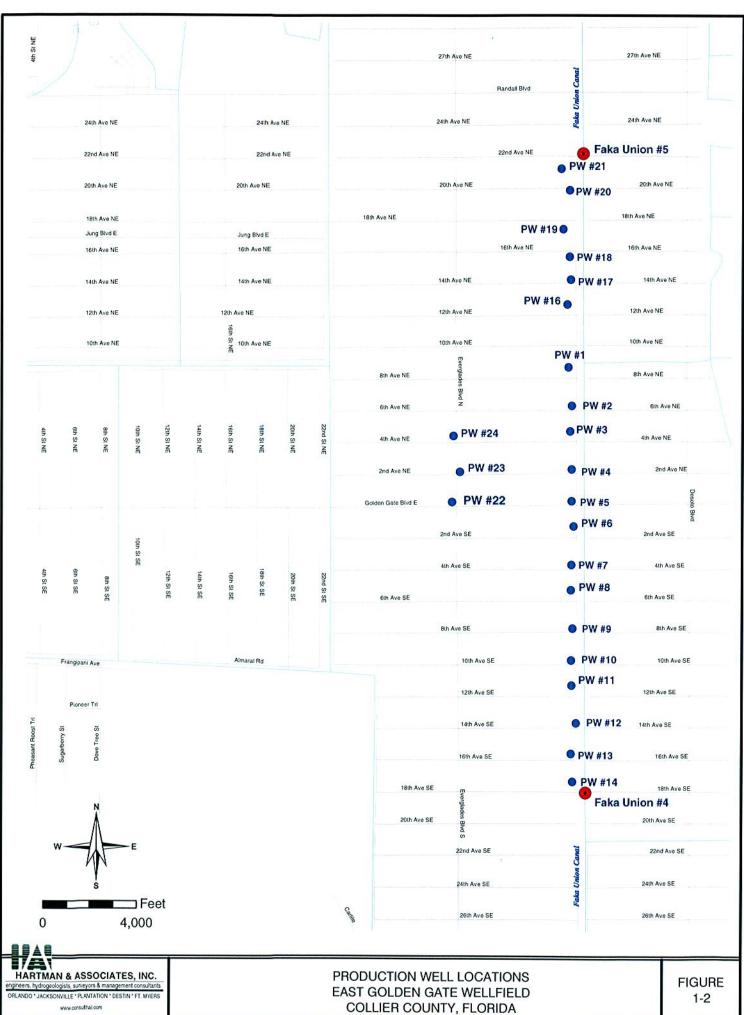
The City of Naples owns and operates two wellfields that comprise of a total of 65 water supply wells. The Coastal Ridge Wellfield consists of forty-two wells and the East Golden Gate Wellfield of twenty-three; the locations both wellfields are shown in Figure 1-1. The East Golden Gate Wellfield is located in central Collier County. It parallels the Faka Union Canal and Everglades Boulevard and extends for 5 miles in the north-south direction between 18th Avenue SE and 22nd Avenue NE, north of Interstate 75 and south of Immokolee Road (Figure 1-2).

1.3 PRODUCTION WELL SPECIFICATIONS

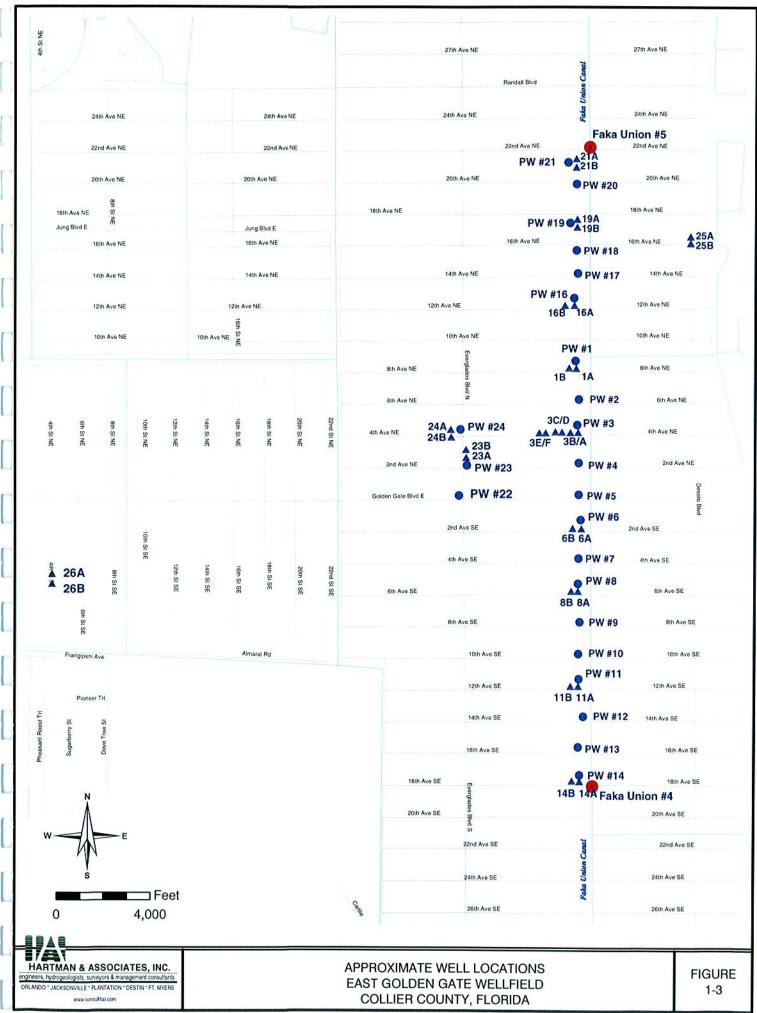
The East Golden Gate Wellfield consists of 23, 14-inch diameter production wells with pump capacities ranging from 350 gpm to 1,000 gpm. The wells were constructed between 1978 and 1988, and range in total depth from 70 feet to a maximum of 137 feet. The average design capacity of the production well is 726 gpm. Wells located north of Golden Gate Boulevard have an average of about 100 gpm more than those south of the Boulevard. Table 1-1 outlines the construction specifications and pump capacities of the East Golden Gate wells. The current total capacity of the wellfield is 24.05 MGD. That total will be increased in the future to 26.93 MGD by the addition of two new wells.

WBL/dg/sas/reports/r-1/Sec. 1.doc HAI #99.0010.007





FILE: S:\\NAPLES\99-010.07\PROJECTS\apwsf12.mxd PLOTTED: 9/10/2002 BY: svj



FILE: S:\\NAPLES\99-010.07\PROJECTS\apwsf13.mxd PLOTTED: 9/10/2002 BY: svj

TABLE 1-1

EAST GOLDEN GATE WELLFIELD PRODUCTION WELL SUMMARY

Well No.	Installation Date	Casing Diameter (in)	Total Depth (ft)	Casing Depth (ft)	Design Flow (gpm)	Well Status
1	1978	14	71	42	500	On-line
2	1978	14	93	47.5	500	On-line
3	1978	14	80	39	500	On-line
4	1978	14	81	42	700	On-line
5	1978	14	98	42	9 00	On-line
6	1978	14	101	42	500	On-line
7	1978	14	109	47	900	On-line
8	1978	14	133	42	900	On-line
9	1978	14	82	42	700	On-line
10	1978	14	131	42	700	On-line
11	1981	14	112	37	600	On-line
12	1981	14	100	37	700	On-line
13	1981	14	100	40	700	On-line
14	1981	14	80	- 38	700	On-line
16	1981	14	137	39	1,000	On-line
17	1981	14	117	40	1,000	On-line
18	1981	14	100	39	1,000	On-line
19	1985	14	85	42	1,000	On-line
20	1985	14	86	46	1,000	Standby
21	1985	14	78	51	700	On-line
22	1988	14	80	60	350	On-line
23	1988	14	75	59	750	On-line
24	1988	14	85	55	400	On-line
25	TBD	16	80	50	1,000	Proposed
26	TBD	16	80	50	1,000	Proposed


Current Wellfield Capacity (design)16,700 gpm =24.05 MGDProposed Wellfield Capacity (design)18,700 gpm =26.93 MGD

Updated Well status information as of October 25, 1999. Information supplied by City of Naples Utilities Department.

ì

1.4 WELLFIELD TESTING FACILITIES

Background water levels in the surficial and lower Tamiami aquifers were collected from monitor wells located at production wells #8, #11, #16, and offsite at #25 (DeSoto Boulevard at 16th Avenue, NE). An 8-day aquifer performance test (APT) was conducted. The APT consisted of a constant rate discharge testing (CRDT) of production wells #3, #23, and #24, and monitoring of groundwater changes at those and other sites (Figure 1-3). Stage changes in the Faka Union Canal and rainfall at the wellfield were also monitored.



SECTION 2

HYDROGEOLOGICAL SETTING

2.1 GENERAL

The hydrogeologic system in Collier County is a multi-layered assemblage consisting of ten distinct hydrologic units, which are in descending order to the lowermost unit:

- Water table aquifer
- Tamiami confining unit
- Lower Tamiami aquifer
- Upper Hawthorn confining unit
- Sandstone aquifer
- Mid-Hawthorn confining unit
- Mid-Hawthorn aquifer
- Upper Floridan aquifer
- Floridan acquifer middle confining unit
- Lower Floridan aquifer

The East Golden Gate Wellfield produces water from the lower Tamiami aquifer. In general, the potable water bearing formations under western Collier County includes the water table aquifer, the lower Tamiami aquifer, and the sandstone aquifer. Figure 2-1 presents general information on the geology, lithology and hydrostratigraphy of the Collier County Area. Figure 2-2 shows the location of a geologic cross-section in the Collier County Area, and the cross-section is shown on Figure 2-3.

2.2 SURFICIAL AQUIFER SYSTEM

The surficial aquifer system was described by Knapp, *et al.* (1986); their nomenclature is used for the water table and hydraulically connected aquifers lying above the top of the laterally extensive beds of lower permeability found in the Hawthorn Group. The

	Geo	logy		Lithology	Hydros	tratigraphy		
SYSTEM	SERIES	FORM	IATION		HYDROLOGIC SYSTEM	HYDROLOGIC		
QUARTER.	PLËIST.	UNDIFFER	RENTIATED	FINE TO MED QUARTZ SHELL AND SILT; NEAR BASE OF SEQUENCE	FER	WATER TABLE AQUIFER		
			7		TEMO	TAMIAMI CONFINING BED		
	PLIOCENE	TAMIAMI	FORMATIO	SANDY BIOGENIC LIMESTONE WITH VARIABLE INDURATION. VERY FOSSILFEROUS INCLUDING MOLLUSKS, ECHINOIDS, CORALS AND BRYOZOANS. GOOD MOLDIC POROSITY, HIGH YIELD.	SURFICAL AQUIFER SYSTEM	lower tamiami Aquifer		
			ЭĽ	HETEROGENEOUS MIX OF PHOSPHATIC		UPPER HAWTHORN CONFINING ZONE		
			CLAS	SANDS, CLAYS LIMESTONES AND DOLOMITES. WELL DEFINED PHOSPHATIC RUBBLE BED MARKS THE BASE OF THE SERIES.	UIFER	SANDSTONE AQUIFER		
TERTIARY	11	ROUP	UPPER CLASTIC	LOW PERMEABILITY IN SANDY SILT FACIES. REGIONAL LIMESTONE UNITS PROVIDE MODERATE WELL YIELDS.	intermediate aquifer	MID-HAWTHORN CONFINING ZONE		
	MIOCENE	HAWTHORN GROUP			NTERME	MID-HAWTHORN AQUIFER		
		HAWT	RBONATI	PHOSPHATIC POORLY INDURATED LIMESTONE AND DOLOMITE WITH MINIMUM AMOUNTS OF FINE SAND. MINOR SHELL FRAGMENTS.		LOWER HAWTHORN CONFINING ZONE		
			LOWER CARBONATE	LOW PERMEABILITY THROUGH MIDDLE SEQUENCE, BASAL POSPHATIC LIMESTONES ARE INDURATED AND SANDY, FRACTURE PERMEABILITY NEAR BASE WITH GOOD YIELD.	×	LOWER HAWTHORN/ TAMPA PRODUCING ZONE		
	OLIGOCENE	SUWANNEE	LLIMESTONE	LIGHT ORANGE BIOGENIC CALCARENITE LESS THAN 5% SAND. FORAMS AND ECHNOIDS. MOLDIC INTERGRANULAR POROSITY. HIGH YIELD NEAR TOP AND BOTTOM OF UNIT.	Floridan aquifer system	SUWANNEE AQUIFER		

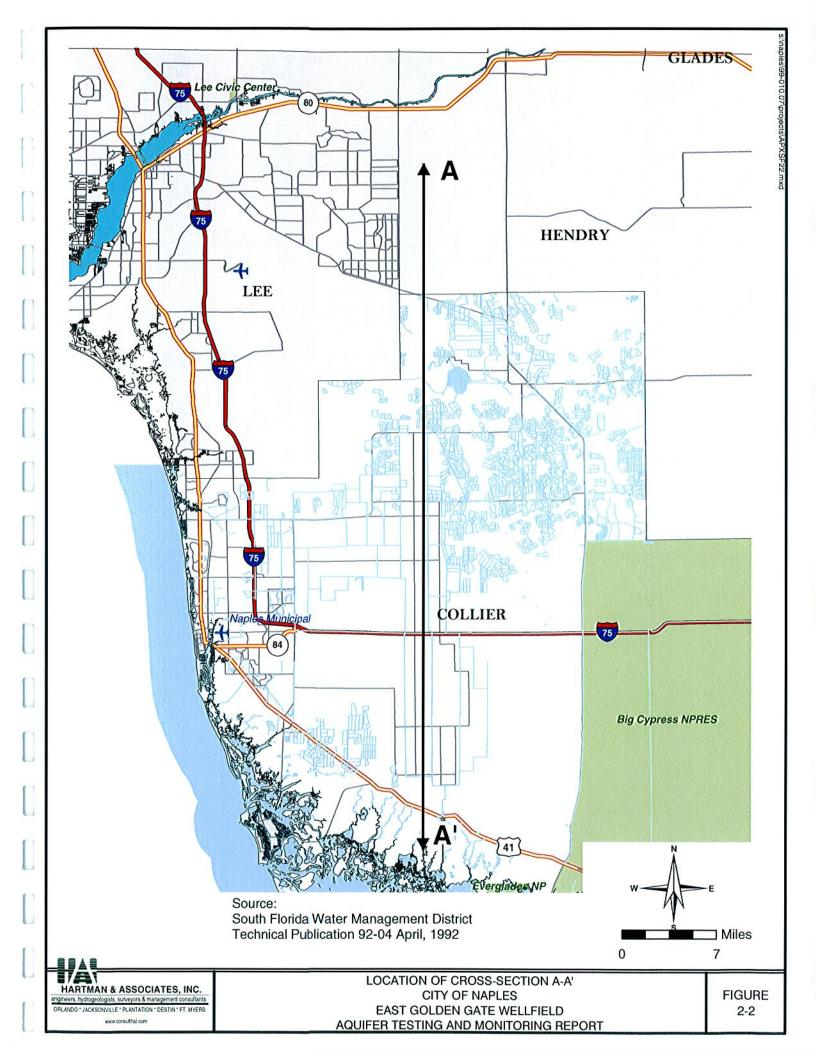
TECHNICAL PUBLICATION 92-01 FEBRUARY 1992

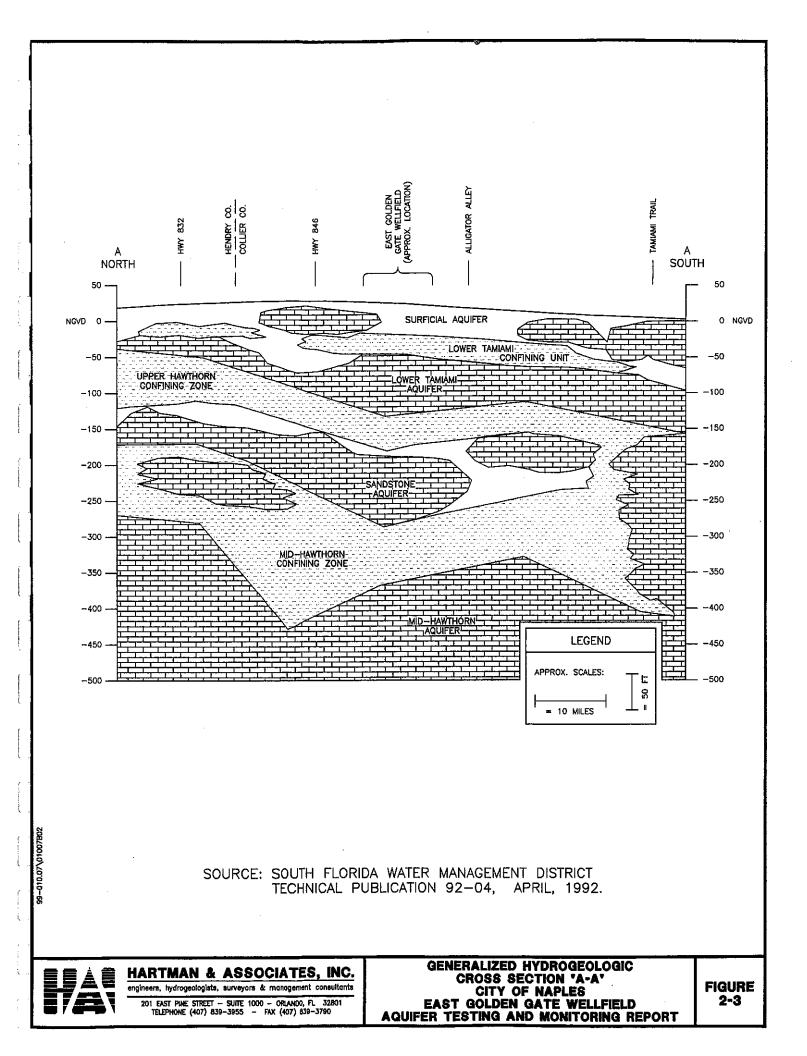
99-010.07\01007801

HARTMAN & ASSOCIATES, INC. engineers, hydrogeologists, surveyors & management consultants 201 EAST PINE STREET - SUITE 1000 - ORLANDO, FL 32801 TELEPHONE (407) 839-3955 - FAX (407) 839-3790

HYDROGEOLOGIC SYSTEM OF COLLIER COUNTY AREA CITY OF NAPLES EAST GOLDEN GATE WELLFIELD AQUIFER TESTING AND MONITORING REPORT

FIGURE 2-1





surficial aquifer system is divided into two aquifers, the water table and the lower Tamiami. They are separated by the Tamiami confining unit. The base of the lower Tamiami aquifer is formed by the lower permeability Upper Hawthorn confining zone. The surficial aquifer system is up to 250 feet thick in central Collier County and thins to about 50 feet toward the north. The conditions and properties described in these sections are general, rather than site-specific. Site-specific conditions, the purpose of this study, are described in Sections 3 and 4.

2.2.1 Water Table Aquifer

The water table aquifer extends from near land surface to the top of the Tamiami confining unit. It is composed of generally fine to medium grained, well-sorted quartz sands with minor to major amounts of shell and organics. Below the uppermost beds, and to the top of the Tamiami confining unit, are sandy limestones of the Tamiami Formation that are the primary water source at the East Golden Gate Wellfield.

Well cemented and low permeability limestone occurs locally as a cap rock over the top of the Tamiami Formation. Although of low primary permeability, fracturing has created a high secondary permeability, which helps vertical recharge. Transmissivity ranges from 1,200 gpd/ft to 2,000,000 gpd/ft (160 ft²/day to 267,400 ft²/day) storage is 2.0 x 10^{-4} to 3 x 10^{-1} (dimensionless), and leakance (where semi-confined) between the water table and lower Tamiami Aquifer is 4.7 x 10^{-7} day⁻¹ to 5.1 x 10^{-1} day⁻¹.

Transmissivity is generally lower along the coast because the aquifer is composed of fine-grained clastic deposits. In the central portion of the County, the aquifer is highly porous and has a highly clastic carbonate facies. Transmissivities are reported to range between 100,000 gpd/ft and 300,000 gpd/ft (13,400 ft²/day to 40,100 ft²/day), and in localized areas may exceed 1,000,000 gpd/ft (134,000 ft²/day).

Water quality in the water table aquifer is generally within potable standards. It is characteristically low in dissolved minerals, low to moderate in calcium hardness, but

frequently exceeds FDEP standards for iron and color. Chloride concentrations measured for this report ranged from less than 5 mg/L to 215 mg/L which is less than the drinking water standard of 250 mg/L. Conductivity values range from 300 μ mhos/cm to 1280 μ mhos/cm, which is better than the 1,500 μ mhos/cm generally considered as an acceptable value.

The relatively high range of leakance values indicates that in some areas vertical movement of water from the water table aquifer is relatively rapid in some areas. If the lower Tamiami aquifer is over-pumped, dewatering of the water table aquifer could occur where leakance is high.

2.2.2 Lower Tamiami Confining Unit

The Tamiami confining unit hydraulically separates the water table and lower Tamiami aquifers. The confining beds consist of 25 to 50 feet (averaging 30 feet) of low permeability poorly inducated limestones, dolosilts, and calcareous sandy clays that retard the vertical movement of water and are semi-confining, rather than fully confining. Leakance is between 1.0×10^{-4} and 1×10^{-1} day⁻¹.

2.2.3 Lower Tamiami Aquifer

The lower Tamiami aquifer is a major producer of potable water in Collier County and is the main aquifer for the City of Naples. The yield of the aquifer was reported by Knapp *et al.* (1986) to be higher at shallow depths and lower where sand content increases near the base of the unit. The deeper interval may include a poorly sorted clastic facies. The presence of silt and micrite reduces the effective porosity. The limestone sequence thickens toward the coast and to the south. The top of the lower Tamiami aquifer occurs between sea level and 100 feet below NGVD. Transmissivity ranges from 10,000 gpd/ft to 1,500,000 gpd/ft (134,000 to 200,000 ft²/day), storage ranges from 4.0 x 10⁻⁵ to 1.8 x 10^{-1} (dimensionless), and leakance ranges from 3.3 x 10^{-5} day⁻¹ to 1.5×10^{-1} day⁻¹.

WBL/sas/reports/r-1/Sec. 2 HAI #99.0010.007 Water quality from 14 wells penetrating the lower Tamiami aquifer were sampled by the SFWMD. The lower Tamiami aquifer is recharged from the overlying water table aquifer and water quality is similar for both aquifers. Iron concentrations are generally lower in the lower Tamiami aquifer than in the water table aquifer. This makes it more suitable for domestic supply and low volume irrigation systems.

Measured chloride concentrations range from less than 5 mg/L to over 10,000 mg/L, with the highest values occurring along the coast. A "trough" of low chlorides extended from Naples northeast to Immokalee. The chlorides increase to the northwest and southeast of the trough (Maddox, *et al.*, 1992). Data from the SFWMD indicates that chloride values range from 100 to 500 mg/L south of Bonita Springs. The high chlorides in that area may be the result of saline intrusion from the Cocohatchee River. Chlorides in excess of 1000 mg/L have been identified in three USGS observation wells along the Naples coastline (C-527, C-524, and C-526). Water of this quality occurring less than 1.5 miles from the City of Naples Coastal Ridge wellfield is a concern to water managers. SWIMM data indicate chloride levels exceed 500 mg/L in the area south of Highway US 41 and west of the State Road SR 951.

That distribution of conductance values is essentially the same as the distribution of chlorides. The lowest values (below 250 µmhos/cm) occur at Immokalee in the area of highest groundwater levels. From that location the values increase to the south and the east, and in some places the conductivity exceeds 1100 µmhos/cm. The highest values occur north of the Naples Coastal Ridge wellfield at the mouth of the Cocohatchee River and along the southeast coastal area. The higher conductivity values within the southeastern area may be due to the flatter water level gradients and slower movement of the water in the area.

2.3 INTERMEDIATE AQUIFER SYSTEM

In general, the intermediate aquifer system provides confinement between the underlying Floridan aquifer and the surficial aquifer system. The intermediate aquifer system is

composed predominantly of low permeability clays, dolosilts, limestones, and mixtures of these lithologies. Nevertheless, intervals of highly permeable limestone and dolomite are present and water within them is under artesian conditions. Two such aquifers are the Sandstone aquifer, which is relatively thin and discontinuous, and the mid-Hawthorn aquifer, which underlies all of the study area. Those two aquifers are isolated from adjacent water bearing strata above and below by clayey dolosilts are low permeability limestones.

2.3.1 Upper Hawthorn Confining Unit

This unit comprises the low permeability beds in the uppermost part of the Hawthorn Group. It is composed of low permeability, phosphate clayey dolosilts and sands, which separate the lower Tamiami aquifer from the Sandstone aquifer. The Hawthorn confining zone averages about 30 feet thick but can be up to 80 feet thick. In southern Collier County the underlying Sandstone aquifer pinches out and the Upper Hawthorn confining zone lies directly on the mid-Hawthorn confining zone. Where this occurs, they are termed the upper Hawthorn confining bed. The leakance of the Upper Hawthorn confining unit ranges from $3.3 \times 10^{-5} \text{ day}^{-1}$ to $1.5 \times 10^{-1} \text{ day}^{-1}$.

2.3.2 Sandstone Aquifer

Lithologically, this aquifer is composed of sandy limestone, sandstones, sandy dolomites, and calcareous sands confined above and below by clayey dolosilts. Individual beds of sandstone and limestone are highly permeable where intergranular and moldic porosities are well developed. The beds are sometimes interbedded with poorly indurated limestone and clayey dolosilt, creating several producing zones.

The upper surface of the aquifer dips gently to the southeast from the Lee-Collier County boundary and ranges from 100 feet below NGVD in that area to 300 feet below NGVD near Alligator Alley (U.S. Highway/84 Interstate I-75). As the unit dips to the southeast, it gradually thins and is absent south of Alligator Alley and in western Collier County.

The thickest sequences of the aquifer were identified from well logs west of Immokalee and along Highway 846. Transmissivities ranges from 6,000 gpd/ft to 110,000 gpd/ft (800 ft²/day to 14,700 ft²/day) and storage ranges from 3.0 x 10^{-5} to 1.5 x 10^{-4} (dimensionless).

Sulfate levels range from 8 to over 100 mg/L, and the calcium/magnesium hardness ranges from 48 to 144 mg/L. Iron concentrations range from 0.06 to 1.11 mg/L. The iron concentrations are lower than those in the Surficial Aquifer System making the Sandstone aquifer a better potential source of water for drip irrigation.

As might be expected, water quality decreases with distance from the area of the highest potentiometric head within the Sandstone aquifer. Water quality data from monitoring stations located on an east to west transect from the Lee-Collier County line to Estero, shows an increase in hardness, magnesium, potassium, and alkalinity towards the west.

Chloride concentrations from 14 mg/L to 580 mg/L (Maddox, *et al.*, 1996). The lowest concentrations occur in the Immokalee and Lehigh Acres areas and concentrations generally increase with distance from those areas. This coincides with the groundwater flow pattern of the Sandstone aquifer with the lowest chlorides occurring in the areas of highest potentiometric levels. As the flow moves south and southwest, the chloride levels increase.

2.3.3 Mid-Hawthorn Confining Unit

The mid-Hawthorn confining unit is composed of a relatively thick sequence of clayey dolosilts locally interbedded with thin seams of porous limestone, sand, and dolomites. The unit effectively separates the mid-Hawthorn aquifer from overlying aquifers. A well in the Corkscrew Island area penetrated only a very thin sequence of this zone and the vertical movement of water from the mid-Hawthorn aquifer into the Sandstone aquifer may be occurring in that area. In other areas, especially south of Highway 84, where the Sandstone aquifer is absent, the mid-Hawthorn confining unit merges with the upper

Hawthorn confining unit. A rubble bed of very coarse phosphate and quartz sand that can be traced through characteristic geophysical signatures throughout most of the lower West Coast is present at the base of this zone. Thin seams of limestone, sand, and dolomite are locally capable of producing small quantities of water under artesian pressure. They are, however, not considered a significant source and are cased off in wells tapping underlying aquifers.

Leakance of this zone is very low. Two aquifer tests were reported with estimates of leakance at 1.3×10^{-6} and $1.7 \times 10^{-4} \text{ day}^{-1}$, forming a relatively low permeability zone between the Sandstone and mid-Hawthorn aquifers.

2.3.4 Mid-Hawthorn Aquifer

The term "mid-Hawthorn aquifer" was applied as described by others to the phosphatic limestones and dolomites lying below a regional disconformity. This aquifer has been referred to as the "upper Hawthorn aquifer"; by the U.S. Geological Survey and SFWMD. It is present throughout the lower West Coast, and in many areas it is capable of producing significant quantities of water.

Lithologically, the unit consists of sandy and phosphatic limestones and dolomites which exhibit intergranular, moldic, and possibly fracture and solution porosity. The reworked zone at the base of the overlying confining zone may in some areas be a part of the aquifer. The mid-Hawthorn aquifer is interbedded with lower permeability beds of dolosilt and poorly indurated limestone.

The upper surface of the aquifer dips to the east-southeast from a high of 150 feet below NGVD in central Lee County. In Collier County the unit occurs between 300 and 400 feet below NGVD. The aquifer averages about 100 feet in thickness and the thickest sequence (130 feet) was observed in a well south of Alligator Alley.

091002

Three aquifer tests on the mid-Hawthorn aquifer were reported by Knapp, *et al.* (1986) Transmissivities ranged from 18,000 to 70,000 gpd/ft (2,400 ft²/day to 9,400 ft²/day and storage from 5.0×10^{-5} to 9.0×10^{-3} (dimensionless).

Water quality within the mid-Hawthorn aquifer in Collier County is variable. Generally, waters within this aquifer have high levels of calcium, magnesium, and sulfate, with moderate to high levels of dissolved chlorides. There is not enough data to determine regional water quality trends for the mid-Hawthorn aquifer. Chloride data from three wells located along State Roads 846 and 858 indicate that the water is within drinking water standards for chloride concentration. The mid-Hawthorn aquifer was originally used for potable supply by the Everglades City wellfield until the wells became too salty for use.

2.4 FLORIDAN AQUIFER SYSTEM

The Floridan aquifer system comprises the upper Floridan aquifer, the Floridan aquifer middle confining unit, and the lower Floridan aquifer. Each is described below.

2.4.1 Upper Floridan Aquifer

The upper Floridan aquifer includes the lower portion of the Hawthorn Group, the Suwannee Limestone, the Ocala Limestone, and the upper portion of the Avon Park Formation. In the Naples area this aquifer consist of several thin water-bearing zones of high permeability interlayered with thick zones of much lower permeability. The lithology of the upper Floridan aquifer consists of chalky to fossiliferous limestone (Reese, 2000).

The upper surface of the aquifer dips southward across Collier County with elevations ranging from 650 to 1050 feet below NGVD. The elevation in Naples is approximately 900 feet below NGVD (Copeland, 1991). In southwestern Florida, the thickness of the upper Floridan aquifer ranges from 700 to 1,200 feet.

Transmissivity values in the Upper Floridan aquifer reported by Bush and Johnson to range from 374,000 to 1,870,000 gpd/ft (50,000 to 250,000 ft²/day) in the northern extension of Collier County to 75,000 to 374,000 gpd/ft (10,000 to 50,000 ft²/day) in the rest of the County including the Naples area. Step drawdown data in southwestern Collier County, from four intervals within the Upper Floridan aquifer, yielded a combined transmissivity of 247,000 gpd/ft (33,000 ft²/day) (Reese, 2000).

The base of the brackish water zone in Collier County occurs near the basal contact of the Hawthorn formation. The chloride concentrations in the zone range from approximately 800 to 6,000 mg/L across Collier County with a concentration of approximately 4,000 mg/L in the Naples area. A transition zone with an average thickness of 150 feet exists between the brackish water zone and the saline water zone (Reese, 2000).

2.4.2 Floridan Aquifer Middle Confining Unit

The upper and lower Floridan aquifers are divided by a lower permeable zone that comprises the middle confining unit. This unit occurs in the Avon Park Formation. The most impermeable rock in this unit is dense, unfractured dolomite with bedded or disseminated deposits of gypsum and anhydrite.

The middle confining unit occurs at elevations ranging from 2,300 to 2,500 feet below NGVD in most of southern western Florida, with thickness ranging from 500 to 800 feet. Horizontal permeability values from packer testing in western Collier County range from 0.25 to 0.40 ft/day, which yields transmissivity values ranging from 125 to 320 ft²/day based on thickness of 500 to 800 feet.

2.4.3 Lower Floridan Aquifer

The lower Floridan aquifer includes the Oldsmar Formation and the upper portion of the Cedar Keys Formation and consists of dolomite and dolomitic limestone. This aquifer contains a highly transmissive zone called the boulder zone. That is suitable for injection/disposal of waste-RO concentrate. The elevation of the top of the Boulder zone, which contains massively bedded, cavernous or fractured dolomite, ranges from 2,900 to 3,100 feet below NGVD in southwest Florida. The boulder zone is approximately 400 feet thick in Collier County.

Transmissivity values for the Boulder zone in south Florida were measured between 23,936,000 gpd/ft to 184,000,000 gpd/ft ($3,200,000 \text{ and } 24,600,000 \text{ ft}^2/\text{day}$). The base of the Floridan aquifer extends below the Boulder zone and is underlain by massive, impermeable beds of anhydrite in the lower Cedar Keys Formation.

2.5 SUMMARY

The surficial aquifer system generally yields water of sufficient quantity and quality for development of public supply wellfields, but inconsistent confinement of the lower Tamiami aquifer has the potential to cause localized impacts to surface waters and wetlands. Water quality degrades with depth and is generally poorer along the coastal margins of the surficial aquifer. The East Golden Gate wellfield is pumping water from the lower unit of this aquifer system. Water quality from the East Golden Gate wellfield is good, and can reasonably be expected to remain so because of the quality of water in the overlying water table aquifer and the low permeability of the upper Hawthorn confining zone.

091002

SECTION 3

SECTION 3 TESTING AND MONITORING PROCEDURES

3.1 GENERAL

As part of CUP renewal process, the South Florida Water Management District requested that site-specific aquifer properties be determined in the area of the East Golden Gate Wellfield, and that those properties be used to evaluate the suitability of existing groundwater models to predict aquifer impacts. A secondary goal was to provide data that could be used to assess the relative influences of wellfield operations and historical drainage improvements on wetlands in East Golden Gate. A semi-quantitative assessment of wetland impacts may be possible from the results of testing, but based on our test, little to no impact was seen.

3.2 MONITOR WELLS

In preparation for the Aquifer Performance Test (APT), monitor well pairs were installed at the following East Golden Gate production wells: #1, #3, #6, #8, #11, #14, 16, #18, #19, #21, #23, and #24. Three additional monitor well pairs were installed at select locations throughout the wellfield as shown in Figure 3-1. Figures 3-2 and 3-3 provide construction details for each monitor well. All shallow monitor wells were constructed to the specifications or dimensions as shown. Each pair contains a shallow well drilled using the hollow stem auger methods and completed in the water table aquifer (~20 ft bls), and a deep well completed in the lower Tamiami aquifer (~80 to 137 ft bls). Well Construction Permits and Well Completion Reports for the production zone and water table monitor wells are included in Appendix A.

The production zone monitor wells are constructed of 4-inch diameter SCH 40 PVC casing grouted into an 8-inch diameter borehole. The production zone monitoring interval consisted of a nominal 4-inch diameter open bore-hole.

The water table aquifer monitor wells, built to SFWMD and Collier County standards, are constructed of 4-inch diameter SCH 40 PVC screen and casing. The bottom 10 feet consists of 0.01" slotted screen, and 4-inch diameter SCH 40 PVC casing forms the upper 10 feet. Each monitor well is protected by a steel cover and 2'x 2'x 6" concrete pad. Monitor well construction details are summarized in Table 3-1. Most of the monitor

-)2)				Wildwood B														0415	1 ¹¹			0 ,01	Aug NE		Ran	ndall Bivd 24th Av	ve NF		24th Ave NE
			Ric	T. I.	Rivers	Mould				Rock Rd			4th Ave N 22nd Ave I			Ave NE		24th Ave N 22nd Ave N					Ave NE 22nd Ave	e NE		24in A 22nd A		Fal	a Union #5
Lake Dr Cre			hard St	Cannor	문 n Blvd	Dragon	Լո		M Ba	ھ lingo Dr			20th Ave I			Ave NE		20th Ave N					Ave NE			20th Ave NE	PW #21	21A 21B	20th Ave NE
Acremaker Rd				Krape Rd	Sundanc	ce Rd			Shady L	n			18th Ave I Jung Blvd 16th Ave I	w	Jun	a Ave NE g Blvd E Ave NE		18th Ave N Jung Blvd I 16th Ave N	E			2333	Blvd E Ave NE			18th Ave NE	PW #19 16th Ave NE PW #1	19A 19B	18th Ave NE 16th Ave NE
ree Farm Rd assey By Ct	C												14th Ave	w	14th	Ave NE		14th Ave N 딸	E			16th :	14th Av	ve NE		14th Ave NE	PW #1	7•	14th Ave NE
	venna Rd Sanborn A	UA.											12th Ave		Wilson B		12th Ave N	VE MARK	e				Ih Ave NE	E		12th Ave NE	rglades Blvd	9PW #16 16A	12th Ave N
요 오 Kingsville Rd 8th Ave		nan Ave											10th Ave	NW	Bivd N			Toth Ave N				1000	Ave NE			8th Ave N	ž 16	PW #1	8th Ave NE
7th Ave NW																										6th Av	e NE	O PW #2	6th Ave N
5th Ave NW 3rd Ave NW	29th St NW 31st St NW	27th St NW	25th St NW	23rd St NW	21st St NW	19th St NW	17th St NW	15th St NW	13th St NW	11th St NW	9th St NW	7th St NW	5th St NW	3rd St NW	1st St NW	2nd St NE	6th St NE 4th St NE	8th St NE	10th St NE	12th St NE	14th St NE	16th St NE	18th St NE	20th St NE	22nd St NE	4th Ave NE 24A 24B 2nd Ave NE PW #23	23A	BAC PW #3 Stage 3B/A and R PW #4	e Recorder ain Gauge 2nd Ave
1st Ave NW	Golden Gate	Dive W																									PW #22	PW #5	
Ist Ave SW		DIVU W								Wi3	SW															2nd Ave SE	PW #	6 CA	2nd Ave S
3rd Ave SW	29th St SW 31st St SW	27th St SW	25th St SW	23rd St SW	21st St SW	19th St SW	17th St SW	15th St SW	13th St SW	11th St SW		7th St SW	5th St SW	3rd St SW	Wilson Blvd : 1st St SW	2nd St SE	4 26B	8th	10th S	12th St SE	14th \$	16th :	18th St SE	20th	22nd	4th Av	e SE	O PW #7	4th Ave
th Ave SW	* 8	SW	W	SW	SW	SW	SW	St SW	SW	WS		SW	tSW	SW	SM SM	SE	A 26A	St SE	10th St SE	St SE	4th St SE	16th St SE	t SE	20th St SE	22nd St SE	6th Ave SE	81	2 PW #8	6th Ave
th Ave SW		White Blvc				Golde	n Gate C	Canal				Note Dive					n St SE									8th Av	e SE	O PW #9	8th Ave
White Blvd 1th Ave SW		white Bive									W	/hite Blvd					Frangipan	i Ave			Almara	Rd					10th Ave SE	PW #10	
3th Ave SW						19th St SW	17th St SW	15th St SW	13th St SW	11th	9th St SW					. 3	Pion	eer Tri									2th Ave SE 11 I4th Ave SE	PW #11 B 11A	
5th Ave SW					Ŋ				W	11th St SW	SW					Tobias St apok St	heasant Roost Tri Sugarberry St	ve Tree St									6th Ave SE	• PW #1	
th Ave SW					21st St SW	1	6th Ave SV	N								¥	Phea: Sug	Dove										D141 #4	4
9th Ave SW				>	070																						14 14	B 14A Fak	a Union #4 201h Ave S
21st Ave SW		Bin	Della Dr	ard St SW																						22nd Ave SE	m		22nd Ave
Brd Ave SW	Bd	dsong Ln		Kea	ane Ave S	sw		Bra	antley Blvd	d																24th Ave SE	verglades		24th Ave S
ith Ave SW	Derek			Guevar	a Ave				<i>14</i> 115																	26th Ave SE	s Bivd S		26th Ave S
7th Ave SW		Jenkin	s Way Gan	Kearr	ney Ave S	sw	Ine																	Woodlan	Pa Ave	6	28th Ave SE		28th Ave S
th Ave SW			land Rd SW		lvista		ez Ad																	Benton Rd	AVe 04L	· · · · · · · · ·	10th Ave SE		30th Ave S
Ist Ave SW			×																					Ber	5	32nd	Ave SE		32nd A
			Evert	ly Ave SW																							341h Ave SE		34th Ave S
W #27			PR .	NS PH u	Crawford			D-1-7																		3	86th Ave SE		36th Ave S
A 27B			Blackburn	Smith	Washburn	n Ave SW	t i	Rob F	łd																		38th Ave SE		38th Ave S
DA		Indfill Rd																									40th Ave SE		40th Ave SE

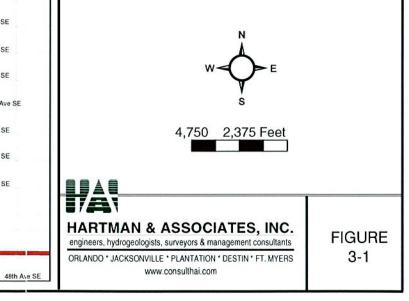
LEGEND

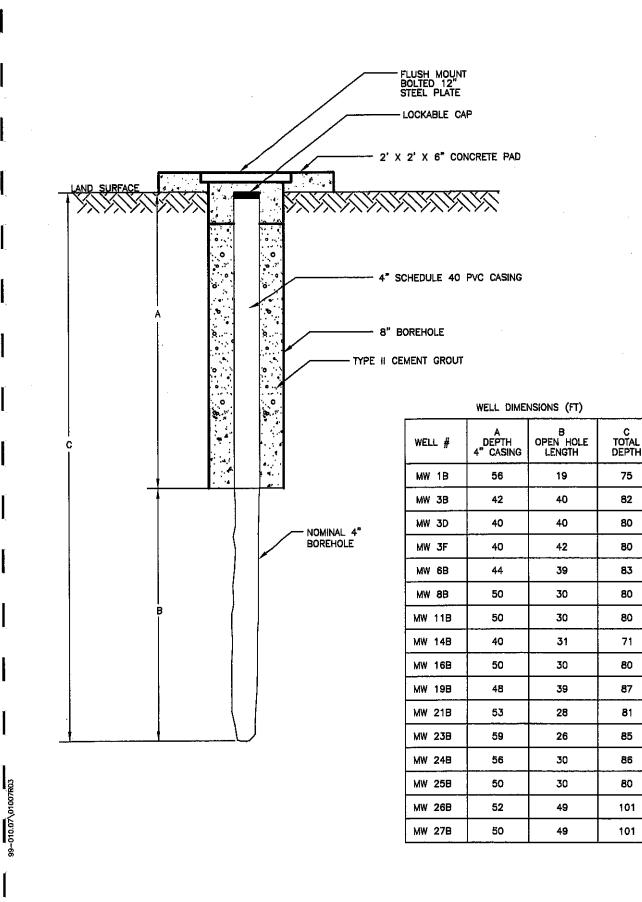
- Monitoring Well •
- Production Well 0
- Stage Recorder and Rain Gauage

WELL LOCATION MAP CITY OF NAPLES EAST GOLDENGATE WELLFIELD

AQUIFER TESTING AND MONITORING REPORT

Faka Union Control Structure



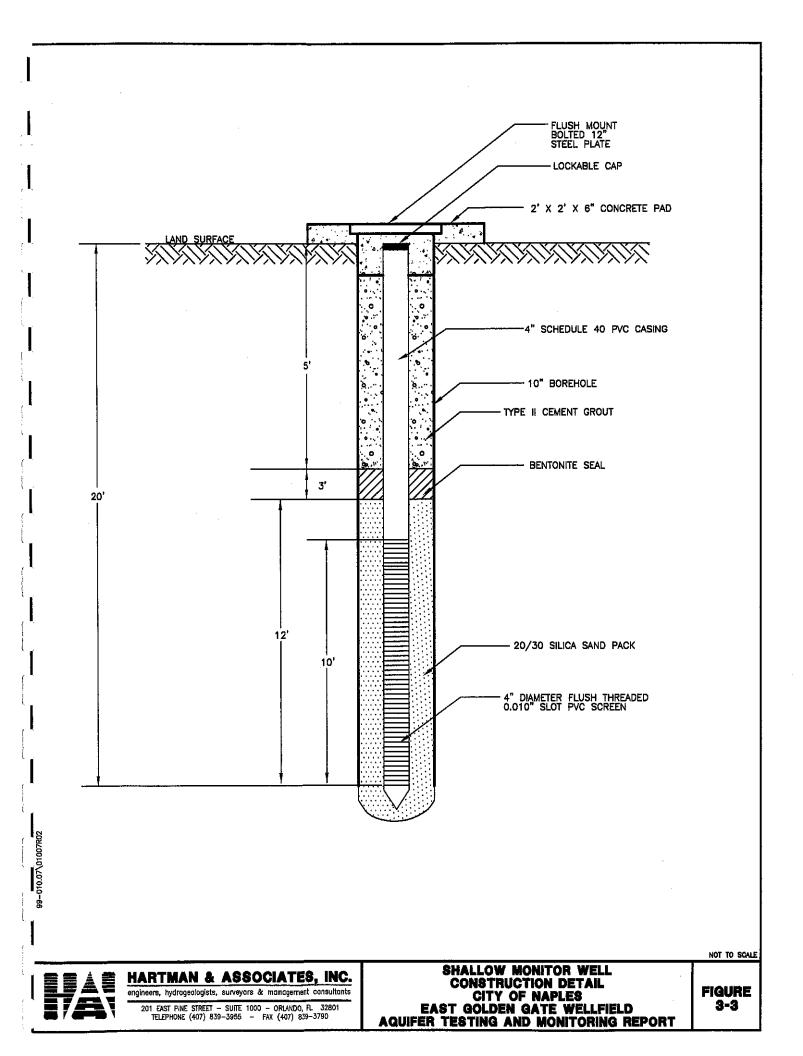


NOT TO SCALE

HARTMAN & ASSOCIATES, INC. engineers, hydrogeologists, surveyors & management consultants 201 EAST PINE STREET - SUITE 1000 - ORLANDO, FL 32801 TELEPHONE (407) 839-3955 - FAX (407) 839-3790

DEEP MONITOR WELL CONSTRUCTION DETAIL CITY OF NAPLES EAST GOLDEN GATE WELLFIELD AQUIFER TESTING AND MONITORING REPORT

FIGURE 3-2



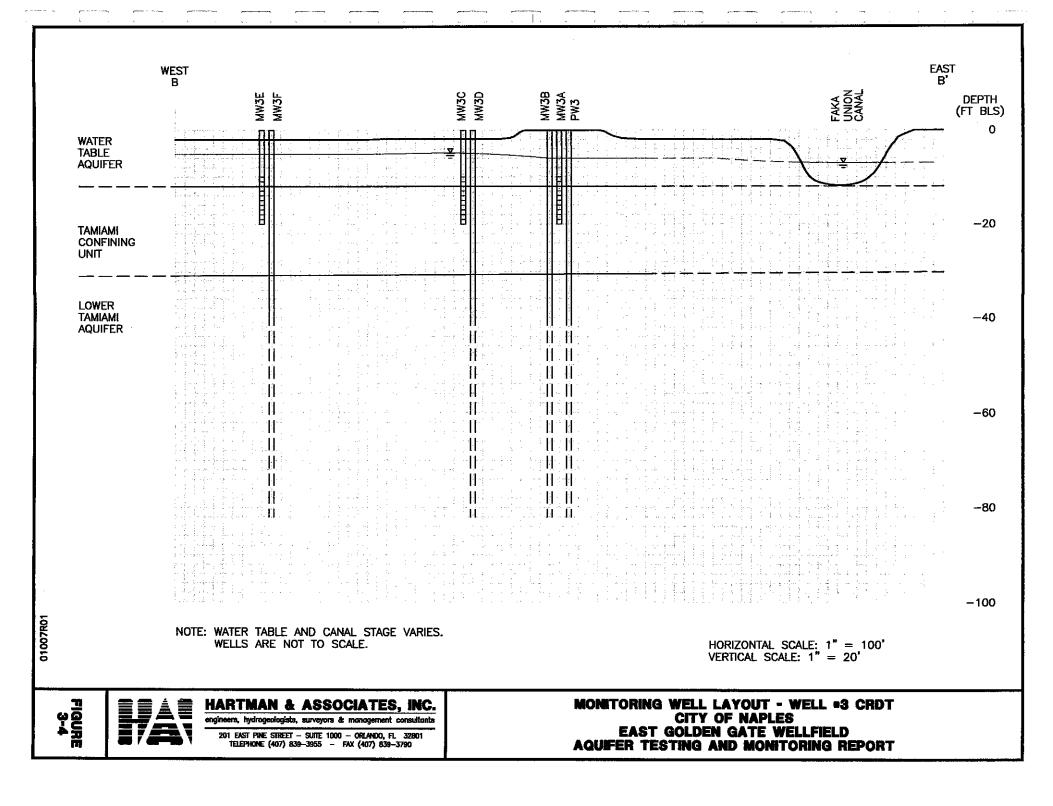


TABLE 3-1

EAST GOLDEN GATE WELLFIELD MONITOR WELL SUMMARY

Production	Monitor	Casing	Screen	Open Hole	
Well	Well	<u>(ft bls)</u>	<u>(ft bls)</u>	<u>(ft bls)</u>	
1	MW1a	0-10	10-20		
	MW1b	0-56		56-75	
3	MW3a	0-10	10-20		
	MW3b	0-42		42-82	
	MW3c	0-10	10-20		
	MW3d	0-40		40-80	
	MW3e	0-10	10-20		
	MW3f	0-40		40-80	
6	MW6a	0-10	10-20	44-83	
	MW6b	0-44		44-83	
8	MW8a	0-10	10-20		
	MW8b	0-50		50-80	
11	MW11a	0-10	10-20		
	MW11b	0-50		50-80	
14	MW14a	0-10	10-20		
	MW14b	0-40		40-71	
16	MW16a	0-10	10-20		
	MW16b	0-50		50-80	
19	MW19a	0-10	10-20		
	MW19b	19a 0-10 19b 0-48		48-87	
21	MW21a	0-10	10-20	48-87 53-81	
	MW21b	0-53		53-81	
23	MW23a	0-10	10-20		
	MW23b	0-59		59-85	
24	MW24a	0-10	10-20		
	MW24b	0-56		56-86	
	MW25a	0-10	10-20		
	MW25b	0-50		50-80	
	MW26a	0-10	10-20		
-	MW26b	0-52		52-101	
	MW27a	0-10	10-20		
	MW27b	0-50		50-101	

Note: All monitor wells are less than 15 feet from the associated production well.

wells were installed adjacent to production wells. Lithologic logs were prepared from cuttings obtained during the monitor well installation the logs are included in Appendix B.

3.3 LITHOLOGIC DESCRIPTIONS

Cuttings went collected during monitor well installation using both mud-rotary and hollow-stem auger drilling methods, and at several sites samples were collected from split-barrel samplers during Standard Penetration Test (SPT) borings. Cuttings were collected from deeper than 20 feet BLS at relatively few sites because those borings were almost all completed using the mud-rotary method which frequently resulted in lost circulation. Among those samples collected from mud-rotary cuttings, the loss of fine grain sediments to the drilling fluids may have caused under-reporting of clay or silt in the lithologic descriptions. All samples that were collected are described in Appendix B.

In almost all borings, the surface layer consisted of fine sand to a depth of 3 to 12 feet overlying clay or weathered limestone. In some locations, significant thickness of clay was reported, but clay was not encountered in all borings. Borings from the northern portion of the wellfield typically included silt and clay in greater abundance than borings in the southern and central portions. Where the clay appeared sparse or absent, the top of the limestone occurred at shallower depths. For example, at monitor well MW8B in the southern portion of the wellfield, the top of the limestone occurred at 5.75 feet BLS, but at monitor well MW21B in the northern portion of the wellfield, the top of the wellfield, the top of the limestone was 45 feet BLS. It appeared from cuttings and observation of well installation that the upper surface of the limestone could, in places, include a relatively resistant cap rock of recrystallized limestone. The cap rock may also provide a measure of confinement in some locations.

3.4 HYDROLOGIC DATA COLLECTION

Over the course of several months, groundwater and canal stage elevations were monitored near wells #8, #11 and #16 and at the corner of DeSoto Boulevard and 16th Avenue. The logger at MW#11 and recorded stage in the Faka Union Canal between Big Cypress Basin control structures #4 and #5. The intent of this phase of monitoring was to study the response of the aquifers to pumping stresses in the wellfield and at the location of a complaint about wellfield impacts. Data were collected using pressure transducers

wells are located near Well #3. Shallow and deep monitor wells MW3a and MW3b are located 9 feet and 13 feet from Well #3, respectively. Additional pairs of shallow and deep monitor wells (MW3ca/MW3d and MW3e/MW3f) are located about 100, 94, 310, and 300 from Well #3, respectively. A cross section of the CRDT site at Well #3 is depicted in Figure 3-4. Each monitor well pair includes a shallow well completed into the water table aquifer or confining unit (~20 ft bls), and a deep well completed in the lower Tamiami aquifer (70 to 101 ft bls).

Pressure transducers (5 psi) were installed in each of the shallow wells (MW3a, MW3c, and MW3e) to monitor the water table and 15 psi transducers were installed in the deep wells (MW3b, MW3d, and MW3f) to monitor water levels within the production zone. An additional 5 psi transducer was placed in a stilling well in the Faka Union Canal to monitor surface water levels. Top-of-casing or other measuring point elevations were determined by standard surveying methods. The elevations were tied to a common datum and referenced NGVD by comparing canal stages recorded concurrently by the SFWMD and HAI. The transducers were connected to an Aquistar DL8 Data Collection System. Information stored in the DL8 was downloaded and analyzed regularly in the weeks prior to the test to identify and correct electronic drift errors in the monitoring equipment. A sonic flow meter was also set up on Well #3 to monitor flow rates and total pumpage. Hydrographs depicting water levels at Well #3 prior to testing are included in Appendix C.

3.5 CRDT TESTING

Aquifer testing consisted of two phases of constant rate discharge tests with slug testing of the water table aquifer and/or the lower Tamiami aquifer confining unit at three sites (5 wells). In addition, stage monitoring of the Faka Union canal and rainfall monitoring in the East Golden Gate Wellfield were completed to identify potential impacts on surface waters.

3.5.1 CRDT – Phase One

Approximately three days prior to the initiation of the CRDT at Well #3, pumping from the nearest production wells in the East Golden Gate Wellfield was stopped. Pumping was stopped at wells #1, #2, #3, #4, #5, #22, #23, and #24 to allow groundwater levels to stabilize and to eliminate interference with the test. On the morning of the test, the data

logger at Well #3 was configured to take readings using a progressive monitoring interval. The monitoring setup is listed in Table 3-2.

TABLE 3-2

Interval (Minutes)	Number of Readings	Frequency (Seconds)			
20	1200	1			
10	300	2			
10	120	5 10			
15	90				
60	60	60			
9950	1990	300			

DATA COLLECTION SCHEDULE

A two channel data logger, the Aquistar DL2, was installed at Well #24, one mile east of Well #3. The DL2 was formatted to the same recording intervals as the DL8. Both data loggers were calibrated to a common time datum.

The CRDT commenced at 12:18 p.m. on July16, 2002. Well #3 initially pumped about 700 gpm, but stabilized after a short time at 540 gpm. The test was allowed to run for 168 hours. During this time, water levels in all monitor wells near Well #3, (Monitor Well MW24a and MW24b), were recorded regularly as shown in Table 3-2. Data from the DL8 was checked periodically to ensure that all transducers continued to function properly. It was observed that the transducer in monitor well MW3d failed near the end of the test after drawdown had stabilized. Stabilization occurred after about one hour.

After the 168-hour testing period, pumpage from Well #3 was discontinued. Prior to stopping the discharge portion of the test, the DL8 and DL2 data loggers were reconfigured to record water level recovery using the progressive schedule detailed in Table 3-2. The information stored in the data loggers and flow meter was downloaded at the end of the CRDT. Hydrographs of pre- and post- CRDT data are presented in Appendix D. Water level data from the CRDT are also included in Appendix D.

3.5.2 CRDT – Phase Two

Analysis of the data from the CRDT at Well #3 showed extreme variation in aquifer properties that could not easily be explained by aquifer heterogenity. The most likely explanation was that production Well #3 penetrated a cavity system in the lower Tamiami aquifer, and consequently, that the drawdown observed in the nearby monitoring wells included significant influence from fracture flow. That is, the fundamental assumption that the test was observing groundwater flow through a homogenous porous medium was incorrect. It was concluded that additional monitoring and testing was needed to better characterize aquifer properties at the wellfield. The second phase of CRDT testing used Wells #23 and #24, located approximately one mile from Well #3.

Prior to the testing at Wells #23 and #24, production wells #22, #23, #24, #2, #3 and #4 were shut off to allow for stabilization of the wellfield. The following morning, Well #23 was turned on at approximately 1000 gpm and allowed to run for eight hours. During that time, drawdown from the production well was recorded in the shallow monitor well MW23a, and the deep monitor well MW23b using the Aquistar DL8 and two transducers. Those monitor wells were located 41 feet and 45 feet from Well #23, respectively. Drawdown was also recorded at monitoring MW24a and MW24b, located approximately '4-mile north of Well #23. Following the 8-hour CRDT, Well #23 was shut down and recovery was recorded in monitor wells MW23a, MW23b, MW24a, and MW24b.

The following day, a reciprocal test was run. Well #24 was turned on at 1000 gpm and allowed to run for eight hours. Drawdown was measured at monitor wells MW24a, and MW24b located 15 and 20 feet from PW24, respectively. Data were also recorded at Well MW23a and MW23b.

During the second phase testing, slug tests of the water table aquifer and/or lower Tamiami confining unit were performed at five wells (MW11a, MW8a, MW3a, MW3c, and MW3e). Slug testing was done using a solid slug suspended on a cable. Water level changes were measured using a 5-psi submersible transducer placed approximately 8 feet below water level. Both slug (injection) and bail (withdrawal) data were recorded at MW11a. Similar procedures were performed on MW8a, MW3a, MW3c, and MW3e, but only injection data was recorded at MW3a, MW3c, and MW3e.

The testing portion of the APT was concluded with the slug testing and CRDT at Wells #23 and #24. Hydrographs for the second phase CRDT testing are included in Appendix E. Slug test data are included in Appendix F.

SECTION 4

SECTION 4 ANALYSES AND RESULTS

4.1 GENERAL

Aquifer testing data, background canal stage, and background groundwater elevation data were collected from a number of stations, but only a few proved useful in analyzing the aquifer testing results or the response of the wellfield near the Faka Union canal. Canal stage and groundwater elevations were monitored near the East Golden Gate Wellfield production Well #3 (4th Avenue NE) prior to the CRDT using pressure transducers and a tipping bucket rain gauge. Additional groundwater elevation data were stored using an 8-channel digital data logger (Aquistar DL8). Other data were collected at monitor wells MW24a and MW24b located near production well #24, and at monitor wells MW23a and MW23b located near production well #23. In addition, stage data were recorded by the SFWMD in the Faka Union canal between structures #4 and #5 – the reach adjacent to Well #3. That data was comparable to the stage data recorded by HAI, but was more complete.

The aquifer performance testing was designed to produce defensible and accurate values of transmissivity, storage, and leakance for the water table and Lower Tamiami aquifers in the East Golden Gate wellfield area. Several methods of testing and analysis were used to calculate those values. Constant rate discharge tests were performed using three different production wells (*i.e.* wells #3, #23, and #24) and slug tests were performed on five water table aquifer monitor wells. Analyses of the CRDT data were performed using Waterloo Hydrogeologic Inc. Aquifer Test Pro v. 3.5. Three methods appear reasonable for analyzing the CRDT using the known or assumed conditions. These are the Walton (Hantush-Jacob) curve fitting method; the Jacob straight-line method; and the Hantush-Jacob Forward Solution method. Slug test data were reduced using the Bouwer and Rice method.

Analysis of stage data was limited to description and characterization of base flow recession in the Faka Union canal, and correlation with rainfall records. Detailed wellby-well daily pumpage records are being retrieved from archived files by the staff at the Naples Water Plant. An analysis of stage changes and pumpage will be completed when those data are available.

4.2 WATER LEVEL MONITORING

Water level monitoring was completed to identify trends in groundwater elevation changes before or after a period of testing, and to compare changes in surface and groundwater elevations. Groundwater monitoring also was used, in conjunction with the lithologic descriptions, to provide a qualitatively estimate of where leakance was higher or lower.

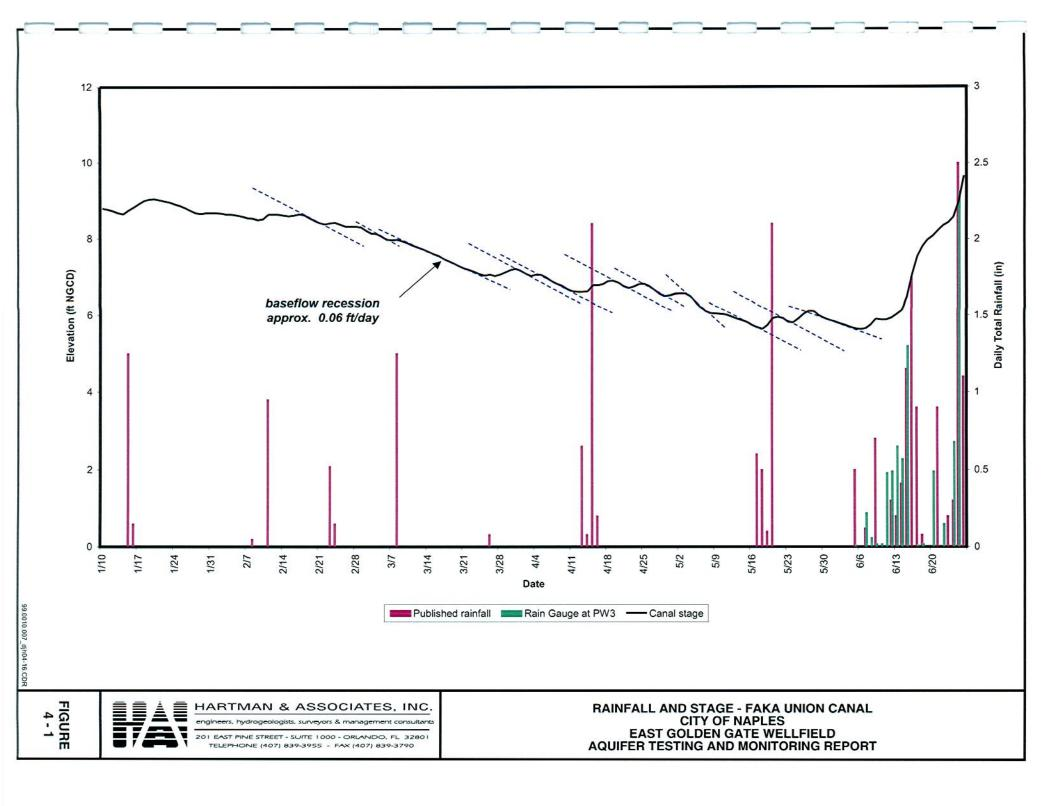
Canal stage and groundwater elevations at the Well #3 CRDT site were referenced to NGVD. Groundwater levels at other sites were referenced to an arbitrary datum set on a monitor well pad at each site. Those sites only record the relative groundwater elevations (although both monitor wells at a site were referenced to a common datum), and therefore only drawdown and the relative elevation differences between the water table aquifer and the Lower Tamiami aquifer were measured.

4.2.1 Canal Stage Monitoring

A data logger and pressure transducer were used to record canal stage in the Faka Union canal between February and August 2002. Canal stage was also recorded in the same reach by the SFWMD at a station located upstream from structure #4. Those data were consistent with the data recorded by HAI, and were used in preparing stage hydrographs Figure 4-1 illustrates canal stage and rainfall from local stations.

Water elevations in the reach of the Faka Union canal adjacent to the East Golden Gate Wellfield declined by approximately 3.25 feet between January 20, 2002 and June 6, 2002. That 4¹/₂ month period was particularly dry, with only 11.23 inches of rainfall recorded at nearby stations. In contrast, 10.61 inches of rain fell during the first three weeks of the wet season and canal stage increased by approximately four feet.

Baseflow is the minimum flow in a stream or canal, and occurs during prolonged dry periods when stormwater inflow is absent. The stage data for the Faka Union canal show several periods of uniform rates of stage decrease that are consistent with a constant discharge rate, or baseflow, out of the canal. Several components contribute total outflow; stage may decline because of evaporation, flow through the control structure, and discharge to the surficial aquifer. As observed from February through May of this year, the total rate of decline was consistently 0.06 ft/day (Figure 4-1). In comparison



water table aquifer declines at MW8a and MW25a (Figure 3-1) were 0.044 and 0.045 ft/day during the period from March 12 to March 26, 2002, and pan evaporation in central Collier County is approximately 65 in/year, or 0.015 ft/day (Fernald and Purdum, 1998). Clearly, additional outflows are present, but without knowledge of the rate of leakage through the control structures, the contribution to stage decline caused by drawdown in the wellfield cannot be determined.

4.2.2 Groundwater Elevation Monitoring

Groundwater monitoring was undertaken at several monitor well pairs throughout the East Golden Gate Wellfield (Table 4-1). Relative elevations and changes in elevation during pumping were observed at nine monitor well pairs at seven different production wells (Table 4-1). At four of the well pairs (MW8a/b, MW11a/b, MW16a/b, and MW25a/b) the raw water level data were corrected for transducer drift by comparison of the recorded data to water levels measured concurrently by hand.

Corrected drawdown at production zone monitor wells near three of the production wells (#16, #23, and #24) was less than one foot. Production zone drawdown at Wells #1 and #6was 7.3 and 6.0 feet, respectively, and drawdown at Well #8 was 1.8 feet. Drawdown at Well #3 was up to 22 feet in monitor well MW3b, located 13 feet from the well (Figure 4-2). Analysis of the drawdown at monitor well MW3b is problematic, but the large drawdown appears to be of the result of a direct fracture connection between production well #3 and monitor well MW3b. The influence of the cavity, if present, should decrease rapidly with distance. Drawdown at monitor wells MW3d, MW3b, 100 and 300 feet from Well #3, was 5.5 and 1 feet. Drawdown in the lower Tamiami aquifer at Well #3 stabilized rapidly at all three distances (Figures 4-3 through 4-5).

Water table drawdown stabilized at less than one foot at all monitor wells. Groundwater levels in all three shallow monitor wells stabilized at less than one foot of drawdown (Figure 4-6). If the background water level trend is removed the drawdown in the

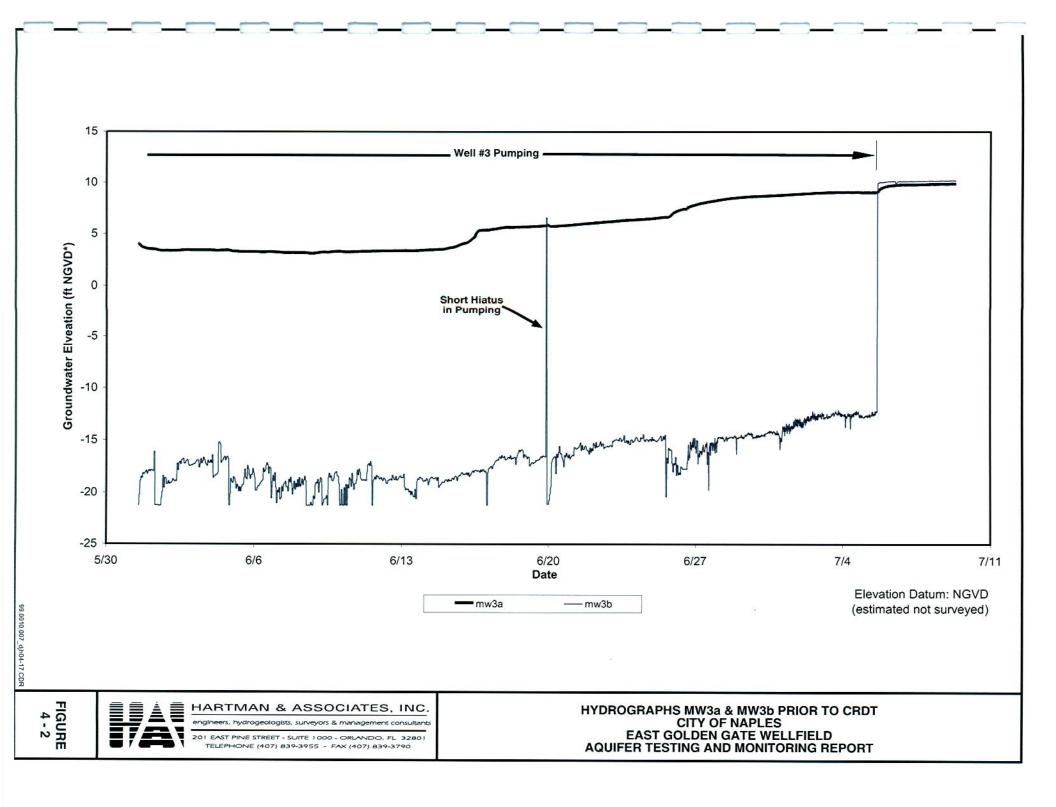
TABLE 4-1

EAST GOLDEN GATE WELLFIELD MONITOR WELL SUMMARY

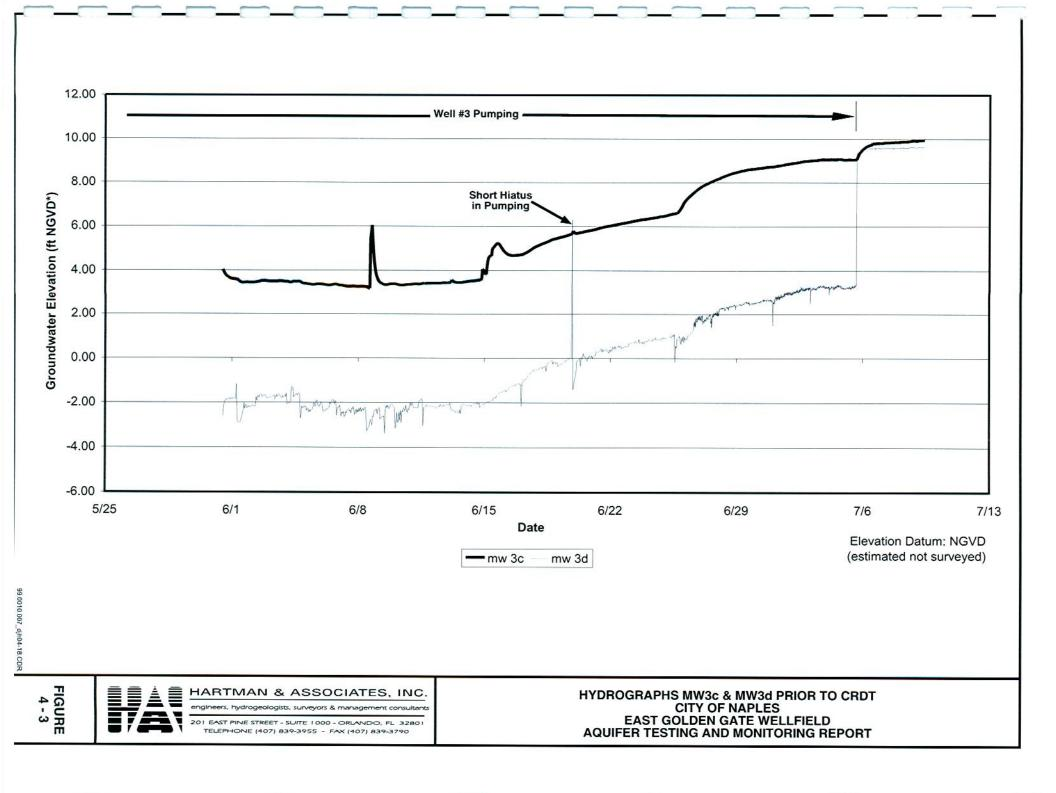
Production Well	<u>Monitor</u> <u>Well</u>	<u>Approximate</u> <u>Equilibrium</u> <u>Drawdown (ft)</u> <u>During Pumping</u>
1	MW1a	0.4
	MW1b	7.3
3	MW3a	0.5
	MW3b	~ 22
	MW3c	0.5
	MW3d	5.6
	MW3e	0.5
	MW3f	1.0
8	MW8a	0.4
	MW8b	1.8
11	MW11a	< 0.1
	MW11b	6.0
16	MW16a	< 0.1
	MW16b	0.3
23	MW23a	< 0.1
	MW23b	0.5
24	MW24a	0.4
	MW24b	0.9

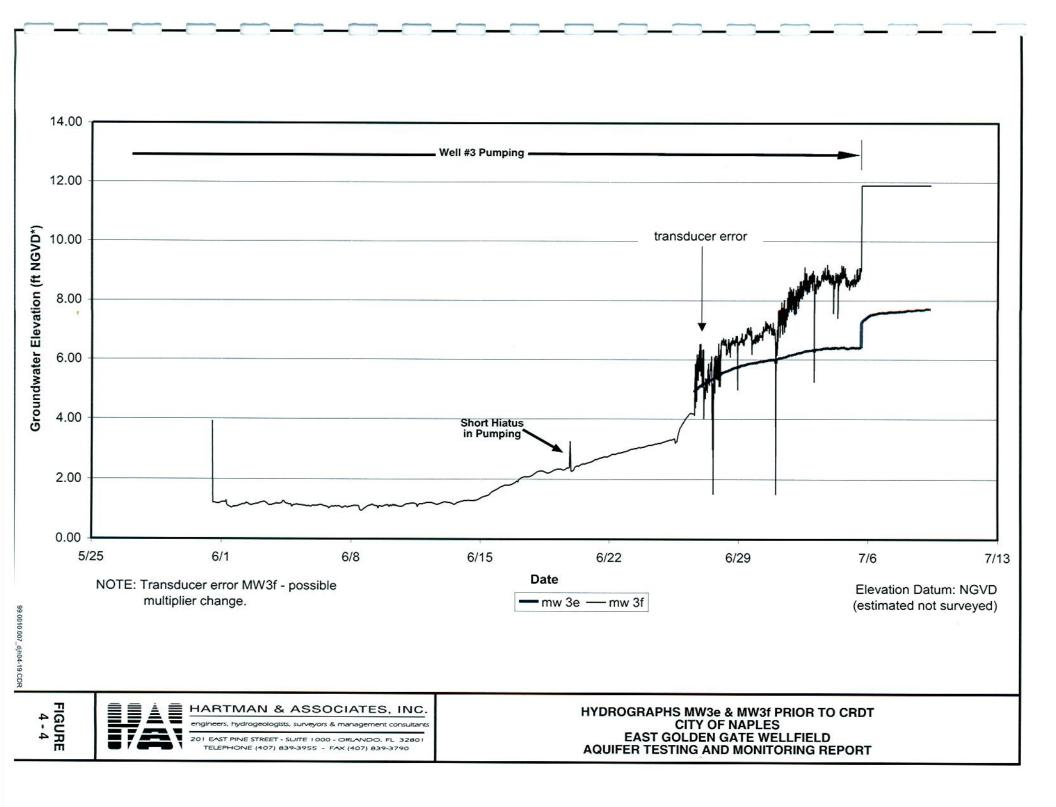
Note: All monitor wells except MW3c-MW3f are less than 15 feet from TW associated production well.

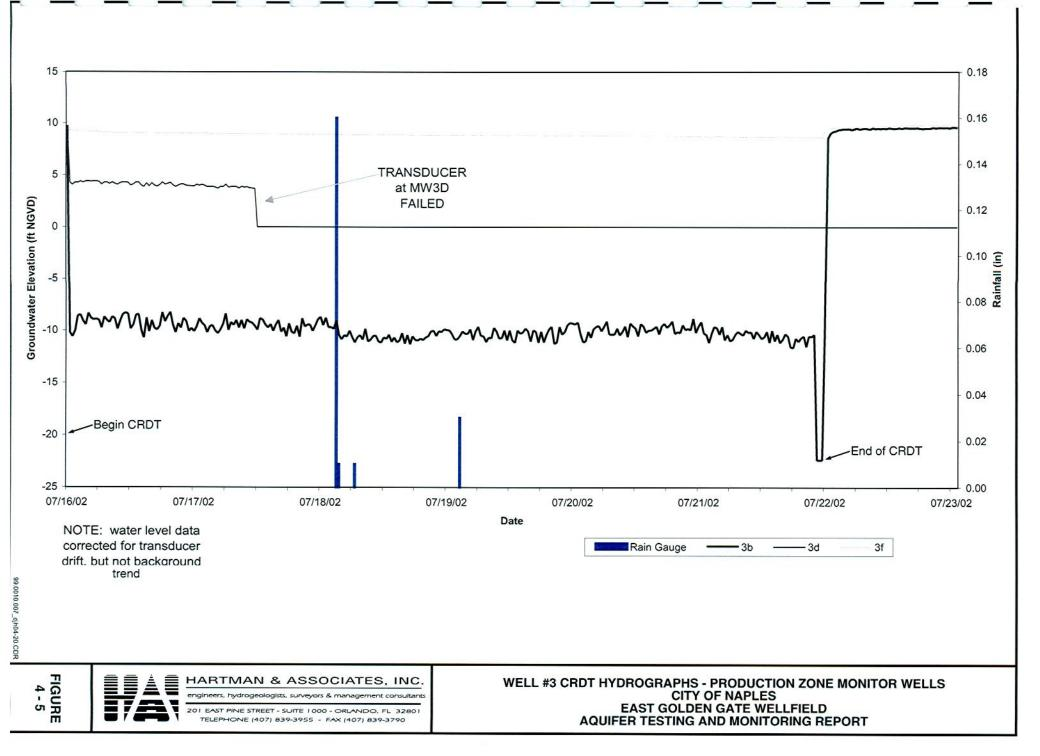
091002

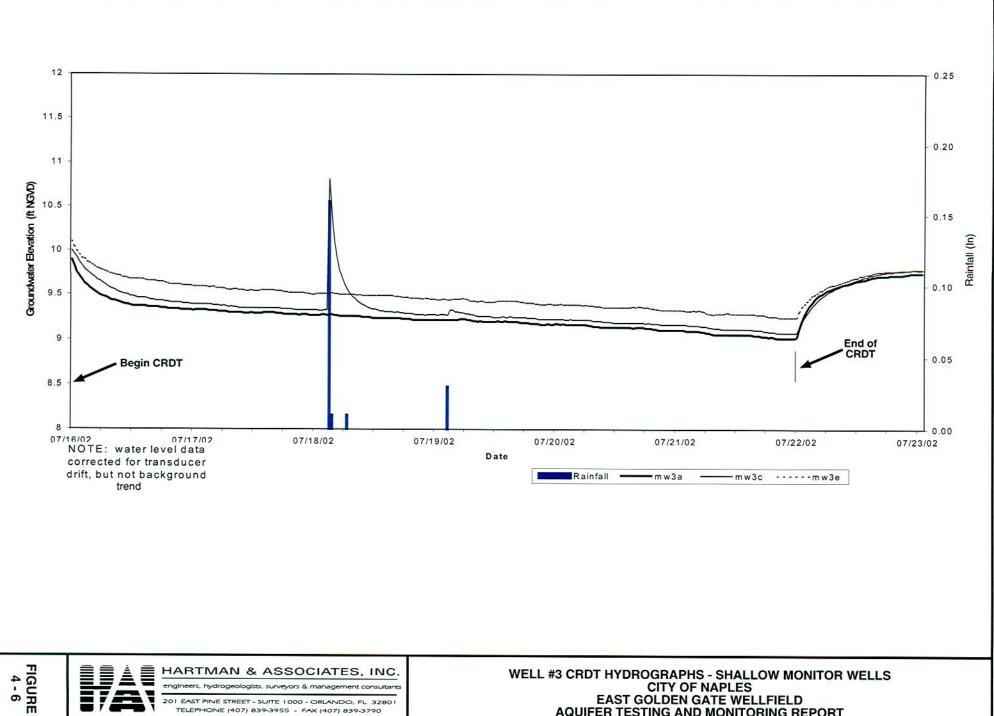


7 1 2 8 9 1 1 1









99.0010.007_djh04-21.CDF

AQUIFER TESTING AND MONITORING REPORT

surficial aquifer at a distance of 300 feet from the production well is approximately 0.68 feet.

4.3 AQUIFER PERFORMANCE TEST METHODS OF ANALYSIS

In many cases regional groundwater trends must be removed from drawdown data to give accurate results. Groundwater levels during the CRDT at Well #3 were almost uniform (Allowing for short-term, pumping related fluctuations), and no corrections for trend were needed. Transducer drift, if present, was removed prior to preparation of drawdown curves. CRDTs at Wells #23 and #24 were only 8-hours in duration and no corrections were necessary.

Aquifer Test Pro V.3.5 by Waterloo Hydrogeologic, Inc. was used to analyze the CRDT drawdown data by three methods. All of the methods are derived from the basic flow equation for confined aquifers, and all are based on several simplifying assumptions. As always, not all assumptions or conditions were met precisely, and the extent of the deviation may explain the variability of the results. Slug tests were performed at five sites to determine the horizontal hydraulic conductivity of the water table aquifer and/or lower Tamiami confining unit. The Bouwer and Rice Method (Bouwer, 1989) was used to analyze the slug test data.

A description of each method as presented by Waterloo Hydrogeologic follows:

4.3.1 Walton (Hantush-Jacob) Method

Walton developed a method of solution for pumping tests (based on Hantush-Jacob, 1955) in leaky-confined aquifers with unsteady-state flow. The flow equation for a confined aquifer with leakage is:

$$\frac{\partial^2 h}{\partial r^2} + \frac{\partial h}{r \partial r} - \frac{hK'}{Tb'} = \frac{S \partial h}{T \partial t}$$

where:

T = Transmissivityt = elapsed time since start of pumping

WBL/sas/jev/reports/r-1/Sec. 4 HAI #99.0010.007

4-11

091002

s = storage

r = radial distance from pumped well

 K^{3} = vertical hydraulic conductivity of the leaky aquitard

B' = thickness of the leaky aquitard

The Walton solution to the above equation is given by:

$$s = \frac{Q}{4\pi T} \int_{u}^{\infty} \frac{1}{y} \exp\left(-y - \frac{r^2}{B^2 y}\right) dy$$

with:

$$s = \frac{Q}{4\pi T} W\left(u, \frac{r}{B}\right)$$
 and $u = \frac{r^2 S}{4\pi T}$

and where W(u, r/B) is the leaky well function (Freeze and Cherry, 1979 and Hall, 1996).

The well function is a function of both u and r/B, u is defined above, and

$$\frac{r}{B} = \sqrt{\frac{K'}{Kbb'}}$$

Where b is the thickness of the aquifer and B is the leakage factor, the hydraulic resistance, c is:

$$c = \frac{b'}{K'} = \frac{1}{L}$$
 and $B = \sqrt{Kbc} = \sqrt{Tc} = \sqrt{\frac{T}{L}}$.

Rewritten, the equation becomes $L = \frac{T}{B^2}$, and $L = \frac{T(r/B)^2}{r^2}$.

If K' = 0 (non-leaky aquitard) then r/B = 0 and the solution reduces to the Theis solution for a confined system.

A log/log scale lot of the relationship W(u, r/B) along the Y-axis versus 1/u along the X-axis is used as the type curve as with the Theis method. The field measurements were plotted as t along the X-axis and s along the Y-axis. The data analysis were done by curve matching. The Walton Solution has the following assumptions:

- The aquifer is leaky and has an "apparent" infinite extent
- The aquifer and the confining layer are homogenous, isotropic, and of uniform thickness over the area influenced by pumping
- The potentionmetric surface was horizontal prior to pumping
- The well is pumped at a constant rate
- The well is fully penetrating
- Water removed from storage is discharged instantaneously with decline in head
- The well diameter is small, so well storage is negligible
- Leakage through the confining layer is vertical and proportional to the drawdown
- The head in any un-pumped aquifer(s) remains constant
- Storage in the confining layer is negligible
- Flow is unsteady

The data requirements for the Hantush-Jacob (no aquitard storage) Solution are:

- Drawdown vs. time data at an observation well
- Distance from the pumping well to the observation well
- Pumping rate (constant)

4.3.2 Jacob Straight-Line Method

The Jacob Straight-Line method is a simplification of the Theis method valid for greater time values and decreasing distance from the pumping well (smaller values of u). This method involves truncation of the infinite Taylor series that is used to estimate the well function W(u). Truncation of the equation causes inaccuracies that invalidate early time data. The resulting equation is:

$$S = \left(\frac{2.3Q}{4\pi T}\right) Log_{10}\left(\frac{2.25Tt}{Sr^2}\right)$$

That equation plots as a straight line on semi-logarithmic paper if the limiting conditions are met. Thus, straight-line plots of drawdown versus time can occur

after sufficient time has elapsed. In pumping rests with multiple observation wells, the closer wells will meet the conditions before the more distant ones, but at Well #3, the closest monitor wells were affected by very high storage in the pumped well, or fracture flow and were not used.

Transmissivity and storativity are calculated as:

$$T = \frac{2.3Q}{4\pi\Delta s}$$
 and $S = \frac{2.25Tt_0}{r^2}$

The data requirements for the Jacob Straight-Line method are:

- Drawdown vs. time data at an observation well
- Finite distance from the pumping well to the observation well
- Pumping rate (constant)

The Jacob Method assumes the following:

- The aquifer is confined and has an "apparent" infinite extent
- The aquifer is homogenous, isotropic, and of uniform thickness over the area influenced by pumping
- The piezometric surface was horizontal prior to pumping
- The well is pumped at a constant rate
- The well if fully penetrating
- Water removed from storage is discharged instantaneously with decline in head
- The well diameter is small, so well storage is negligible
- The values of u are small (rule of thumb u < 0.01)

4.3.3 Hantush-Jacob Forward Solution Method

The forward solution for the Hantush-Jacob analysis follows the same theory and assumptions as the standard Hantush-Jacob/Walton analysis, however it can be applied to a wider variety of pumping and aquifer conditions. Curve matching is accomplished in the program by minimizing the sum of the areas and/or by visual alignment.

4-14

The Hantush-Jacob Forward Solution has the following assumptions:

- The aquifer is leaky and has an "apparent" infinite extent
- The aquifer and the confining layer are homogenous, istropic, and of uniform thickness over the area influenced by pumping
- The piezometric surface was horizontal prior to pumping
- The well is pumped at a constant or variable rate
- The well is fully or partially penetrating
- Water removed from storage is discharged instantaneously with decline in head
- The well diameter is small, so well storage is negligible
- Leakage through the confining layer is vertical and proportional to the drawdown
- The head in any umpumped aquifers remain constant
- Storage in the confining layer is negligible
- Flow to the well is unsteady

Data requirements for the Hantush-Jacob Forward Solution are:

- Drawdown vs. time data at an observation well
- Distance from the pumping well to the observation well
- Pumping rate
- Pumping well dimensions
- B value; leakage factor

The program calculates a time-drawdown curve for each set of aquifer properties (T, S, and B) and plots it against the observed time-drawdown data. If an automatic (machine-calculated) solution is desired, that program attempts to minimize the sum of the errors. Visual alignment consistently provided more appealing solutions.

4.3.4 Slug Test Analysis - Bouwer-Rice Method

The Bouwer and Rice method is designed to estimate the hydraulic conductivity of an aquifer from a simple single well test. With the slug test, the portion of the aquifer "tested" for hydraulic conductivity is small compared to a pumping test, and is limited to a cylindrical area of small radius (r) immediately around the well screen.

Bower and Rice developed an equation for hydraulic conductivity:

$$K = \frac{r^2 \ln\left(\frac{R_{cont}}{R}\right)}{2L} \cdot \frac{1}{t} \cdot \ln\left(\frac{h_0}{h_t}\right)$$

where:

r = piezometer radius (or r _{eff} if water level change is within the screened interval)

R = radius measured from centre of well to undisturbed aquifer material

 R_{cont} = contributing radial distance over which the difference in head, h_{0} , is dissipated in the aquifer

L = the length of the screen

 h_t = displacement as a function of time h_t/h_0 must always be less than zero, i.e. water level must always approach the static water level as time increases)

 h_0 = initial displacement

Since the contributing (R_{cont}) of the aquifer is seldom, known, Bouwer and Rice developed empirical curves to account for this radius by three coefficients (A, B, C) which are all functions of the ratio of L/R. Coefficients A and B are used for partially penetrating wells, and coefficient C is used only for fully penetrating wells. The data were plotted with time on a linear X axis and h_t/h_o on a longtime Y axis.

The Bouwer and Rice Method assumes the following:

- Unconfined or leaky-confined aquifer (with vertical drainage from above) of "apparently" infinite extent
- Homogenous, isotropic aquifer or uniform thickness
- Water table is horizontal prior to the test
- Instantaneous change in head at start of test
- Inertia of water column and non-linear well losses are negligible

- Fully or partially penetraing well
- The well storage is not negligible, thus it is taken into account.
- The flow to the well is in a steady state
- There is no flow above the water table

Data requirements for the Bouwer and Rice Method are:

- Drawdown/recovery vs. time data at a pumping well
- Observations beginning from time zero onward (the value recorded at t=0 is used as the initial displacement, value H₀, by Aquifer Test and thus it must be a nonzero value)

4.4 APT RESULTS

Analyses of three CRDT and slug testing data re included in this section.

4.4.1 CRDT – Production Well #3

Only the data from monitor well MW3f was used to analyze the CRDT Data at Well #3. Well MW3f is 300 feet from Well #7 and appears less affected by the apparent fracture flow near Well #3. Monitor wells MW3d (94 feet) and MW3b (13 feet) were obviously influenced by the fracture flow and were not used.

Walton (Hantush-Jacob) Method

A Walton curve-match solution for analysis of transmissivity, storage, and leakance (T, S, and L) is illustrated in Figure 4-7. The Walton solutions for T, S, and L are 74,800 ft²/day for transmissivity, 5.02×10^{-5} for storage, and 8.3×10^{-5} day⁻¹ for leakance. The calculated values from this and other tests are listed in Table 4-2.

Jacob Straight-Line Method

A curve was fitted to the late-time (10+ minutes) drawdown data. Using the Jacob Straight-Line Method for the Well #3 CRDT data transmissivity was calculated to be 138,000 ft²/day and storage was calculated as 1.22×10^{-7} (Figure 4-8).

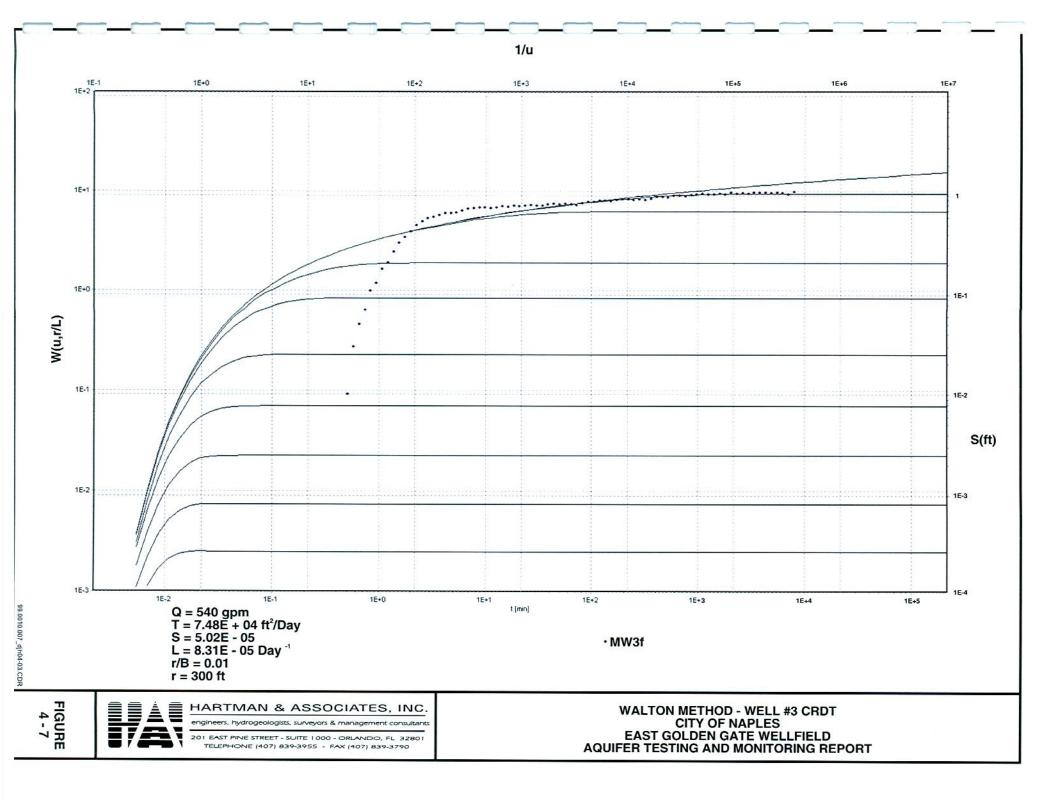


TABLE 4-2 AQUIFER PERFORMANCE TESTING RESULTS EAST GOLDEN GATE WELLFIELD

FIGURE NUMBER	PUMPING WELL	OBSERVATION WELL	AQUIFER	ANALYSIS METHOD	AQUIFER STRESS	DISCHARGE RATE (gpm)	DISTANCE FROM PUMPING WELL (ft)	T (ft²/day)	S	LEAKANCE (day ⁻ⁱ)	г/В	LEAKAGE FACTOR (ft)	^t K _h (ft/day)
4-7	PW-3	MW-3F	Lower Tamiami	Walton	CRDT	540	300	7.48E+04	5.02E-05	8.31E-05	0.01	ND	7.48E+02
4-8	PW-3	MW-3F	Lower Tamiami	Jacob Straight-Line	CRDT	540	300	1.38E+05	1.22E-07			ND	1.38E+03
4-9	PW-3	MW-3F	Lower Tamiami	Hantush - Forward Solution	CRDT	540	300	9.20E+04	5.17E-06	1.05E-05		9.36E+04	9.20E+02
	1						Geometric mean =	9.83E+04	3.16E-06	2.95E-05			9.83E+02
4-10	PW-23	MW-24B	Lower Tamiami	Walton	CRDT	1,000	1,300	7.68E+04	3.72E-04	1.14E-02	0.50	ND	7.68E+02
4-11	PW-23	MW-24B	Lower Tamiami	Walton	RECOVERY	1,000	1,300	6.85E+04	3.10E-04	1.01E-02	0.50	ND	6.85E+02
4-12	PW-23	MW-24B	Lower Tamiami	Jacob Straight-Line	CRDT	1,000	1,300	1.08E+05	3.18E-04		•	ND	1.08E+03
4-13	PW-23	MW-24B	Lower Tamiami	Jacob Straight-Line	RECOVERY	1,000	1,300	1.12E+05	2.63E-04			ND	1.12E+03
4-14	PW-23	MW-24B	Lower Tamiami	Hantush - Forward Solution	CRDT	1,000	1,300	5.55E+04	3.55E-04	1.54E-02		1.90E+03	5.55E+02
4-15	PW-23	MW-24B	Lower Tamiami	Hantush - Forward Solution	RECOVERY	1,000	1,300	9.08E+04	3.01E-04	5.91E-03		3.92E+03	9.08E+02
						,	Geometric mean =	8.27E+04	3.18E-04	1.01E-02		· · · · · ·	8.27E+02
4-16	PW-24	MW-24B	Lower Tamiami	Walton	CRDT	1,000	20	8.04E+04	1.25E-02	4.52E+00	0.15	ND	8.04E+02
4-17	PW-24	MW-24B	Lower Tamiami	Walton	RECOVERY	1,000	20	3.85E+04	9.48E-03	3.85E+00	0.20	ND	3.85E+02
4-18	PW-24	MW-24B	Lower Tamiami	Jacob Straight-Line	CRDT	1,000	20	7.77E+04	1.16E-02		-	ND	7.77E+02
4-19	PW-24	MW-24B	Lower Tamiami	Jacob Straight-Line	RECOVERY	1,000	20	9.00E+04	1.12E-03			ND	9.00E+02
4-20	PW-24	MW-24B	Lower Tamiami	Hantush - Forward Solution	CRDT	1,000	20	9.03E+04	2.50E-02	5.26E+00		1.31E+02	9.03E+02
4-21	PW-24	MW-24B	Lower Tamiami	Hantush - Forward Solution	RECOVERY	1,000	20	7.53E+04	2.86E-03	1.15E-01		8.10E+02	7.53E+02
	•						Geometric mean =	7.27E+04	6.92E-03	1.80E+00			7.27E+02
APPENDIX F	MW-3C	MW-3C	Water Table/ confining unit	Bouwer & Rice (1989)	SLUG			ND	ND			ND	5.00E-02
APPENDIX F	MW-3A	MW-3A	Water Table/ confining unit	Bouwer & Rice (1989)	SLUG		-	ND	ND		-	ND	7.00E-02
APPENDIX F	MW-3E	MW-3E	Water Table/ confining unit	Bouwer & Rice (1989)	SLUG		-	ND	ND		-	ND	2.20E-01
APPENDIX F	MW-11A	MW-11A	Water Table	Bouwer & Rice (1989)	SLUG			ND	ND			ND	3.12E+00
APPENDIX F	MW-11A	MW-11A	Water Table	Bouwer & Rice (1989)	BAIL	-	-	ND	ND	-	-	ND	4.33E+00
		· · · · · · · · · · · · · · · · · · ·	Water Table/ confining unit		SLUG			ND	ND			ND	1.10E-01

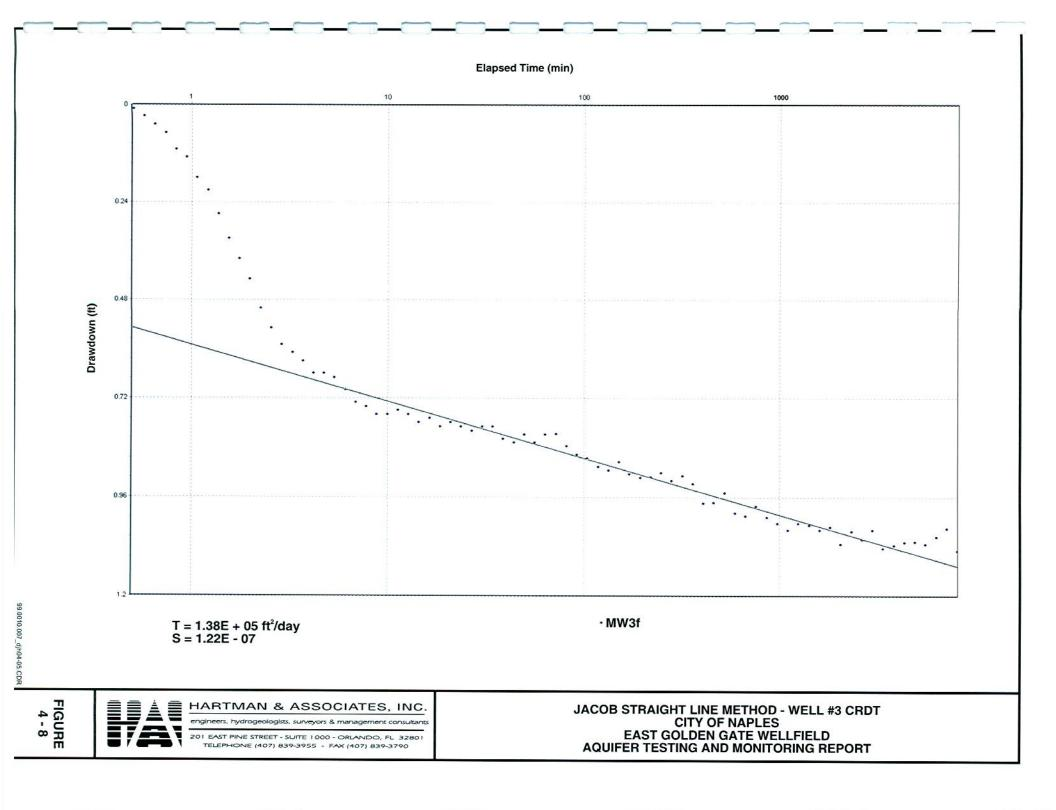
Note: ND= Not Determined

CRDT= Constant Rate Discharge Test

- = Not Applicable

¹ = K_h calculated using an assumed thickness of the Lower Tamiami aquifer of 100 feet

. .



Hantush-Jacob Forward Solution Method

The Hantush-Jacob Forward Solution curve also fit the late time (5+ minutes) drawdown data. The T, S, and L calculated from the Hantush Forward Solution Method are 92,000 ft²/day, 5.17×17^{-6} , and 1.05×10^{-5} day⁻¹, respectively (Figure 4-9).

Summary of Well #3 CRDT

Transmissivity ranged among the three methods from 74,800 ft²/day to 138,000 ft²/day; The geometric mean is 98,300 ft²/day. Storage varied from 1.22×10^{-7} to 5.02×10^{-5} and the geometric mean is 3.16×10^{-6} . The wide variability may be caused by deviation from the assumption of minimal storage in the pumped well. Leakance was calculated only in the Walton and Hantush Forward Solution Methods. Those two values were 8.05×10^{-5} day⁻¹ and 1.05×10^{-5} day⁻¹. The geometric mean is 2.95×10^{-5} day⁻¹.

4.4.2 CRDT – Production Well #3

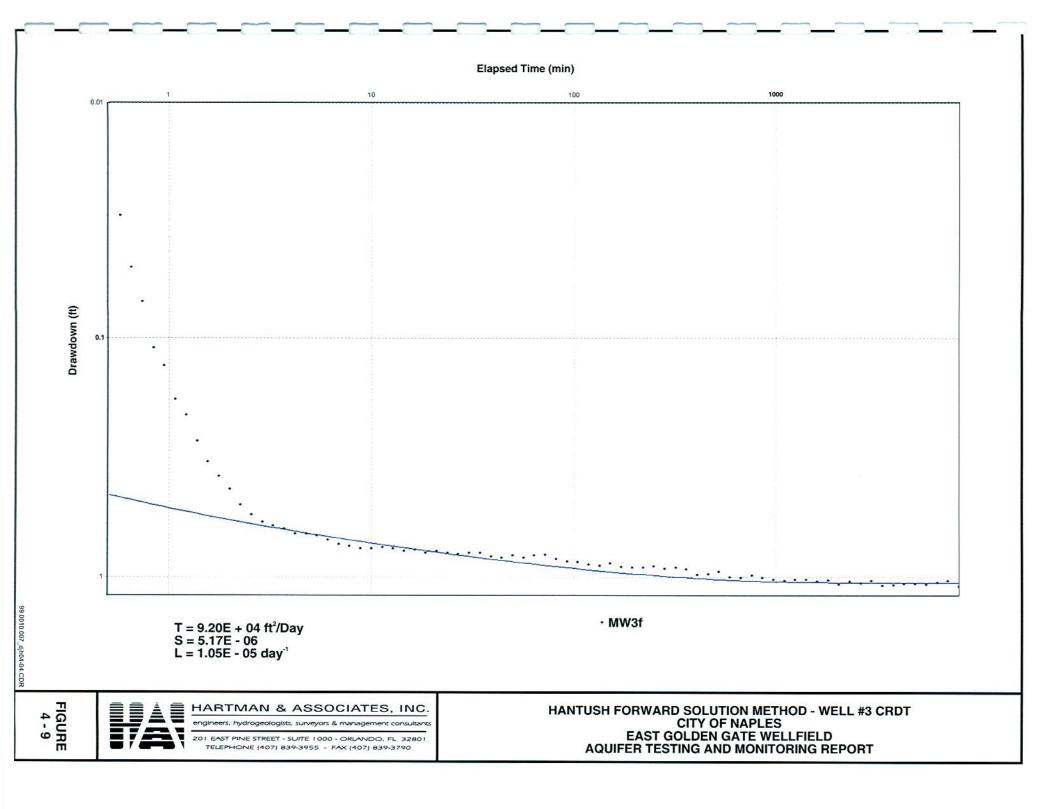
<u>Walton</u>

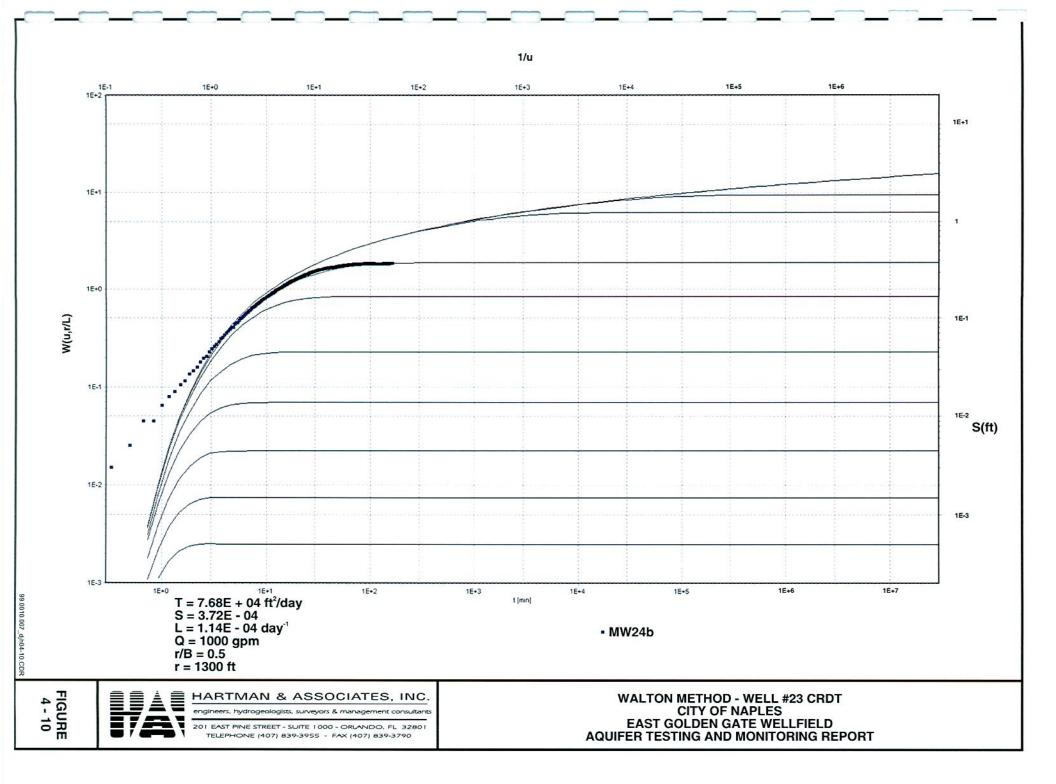
The Walton Method was used to analyze both drawdown and recovery data (Figures 4-10 and 4-11) from the CRDT of Well #23. Only data from monitor MW24b was used in the calculations. Transmissivity calculated from the drawdown and recovery data is 76,800 ft²/day and 68,500 ft²/day, storage is 3.22×10^{-4} and 3.10×10^{-4} , and leakance is 1.14×10^{-2} and 1.31×10^{-2} .

<u>Jacob</u>

The Jacob Method was also used to calculate aquifer properties from both CRDT and recovery data. (Figures 4-12 and 4-13). Transmissivity calculated from the drawdown and recovery data is 108,000 ft²/day and 112,000 ft²/day and storage is 3.18×10^{-4} and 2.63×10^{-4} .

WBL/sas/jev/reports/r-1/Sec. 4 HAI #99.0010.007





1E-1 1E+0 1E+1 1E+2 1E+3 1E+4 1E+5 1E+6 1E+1 1E+1 1E0 1E+0 W(u,r/L) 1E-1 1E-1 S(ft) 1E-2 1E-2 1E-3 1E-3 1E+0 1E+1 1E+2 1E+3 1E+4 1E+5 1E+6 1E+7 $T = 6.85E + 04 \text{ ft}^2/\text{day}$ S = 3.10E - 04 L = 1.25E - 02 day⁻¹ Q = 1000 gpm r/B = 0.5 t [min]

MW24b recov

WALTON METHOD - WELL #23 RECOVERY CITY OF NAPLES

EAST GOLDEN GATE WELLFIELD

AQUIFER TESTING AND MONITORING REPORT

1/u

r = 1300 ft

HARTMAN & ASSOCIATES, INC.

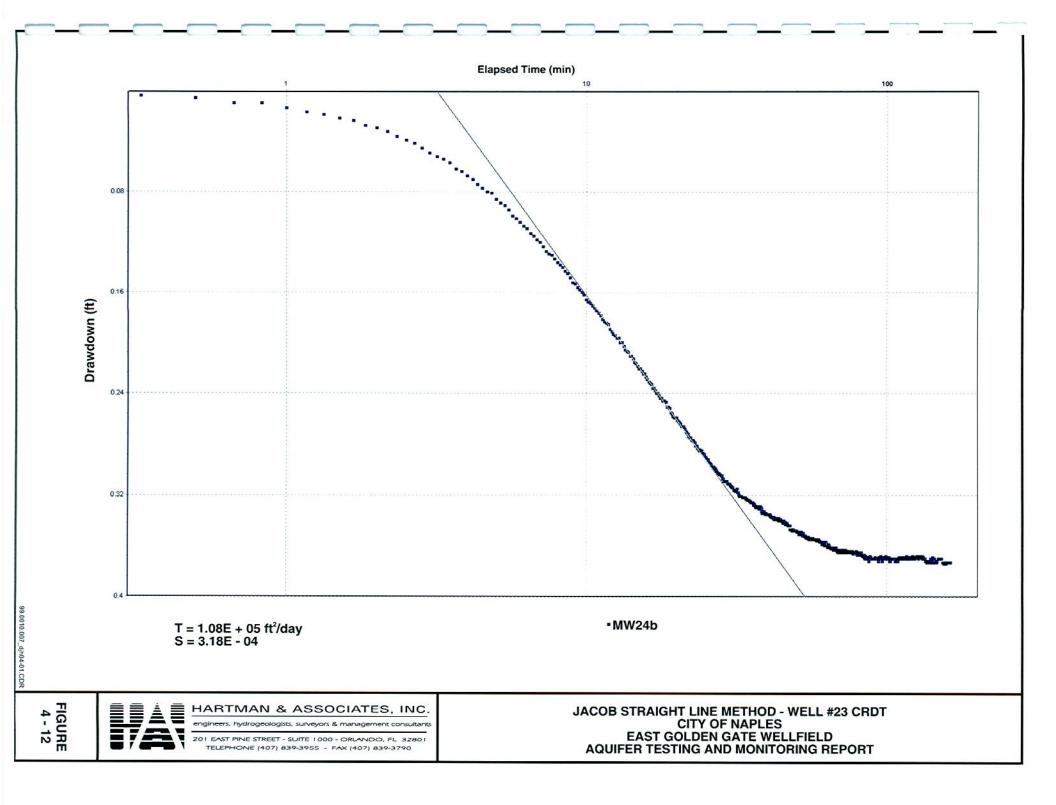
engineers, hydrogeologists, surveyors & management consultants

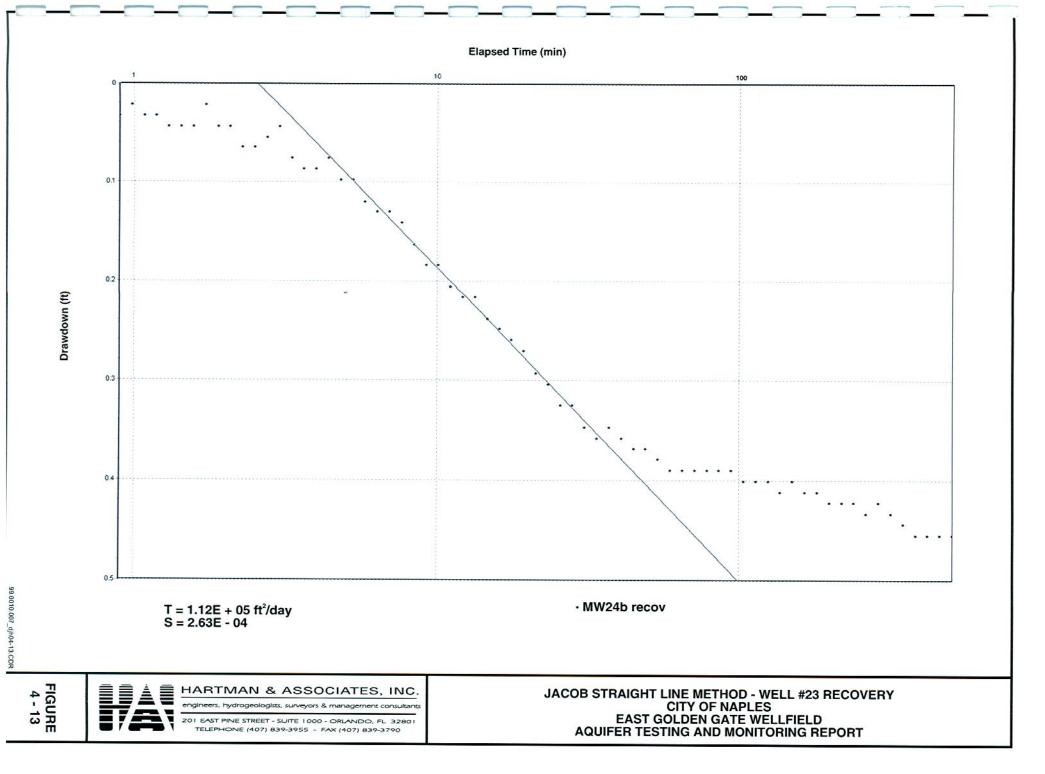
201 EAST PINE STREET - SUITE 1000 - ORLANDO, FL 32801 TELEPHONE (407) 839-3955 - FAX (407) 839-3790

99.0010.007

djh04-11.CDR

FIGURE 4 - 11





<u>Hantush</u>

The Hantush Forward Solution provided an acceptable fit to both drawdown and recovery late-time data (Figures 4-14 and 4-15). The calculated transmissivities are 55,500 ft²/day and 90,800 ft²/day, storage is 3.55×10^{-4} and 3.01×10^{-4} , and leakance is 1.54×10^{-2} day⁻¹ and 5.91×10^{-3} day⁻¹.

Summary of Well #23 CRDT

Transmissivity was calculated from six tests; it ranged from 55,500 ft²/day to 112,000 ft²/day. Storage ranged from 2.63 x 10^{-4} to 3.72 x 10^{-4} and leakance (from four tests) ranged from 5.93 x 10^{-3} day⁻¹ to 1.54 x 10^{-2} day⁻¹. The geometric mean of T is 82,700 ft²/day, the geometric mean of S is 3.18 x 10^{-4} , and the geometric mean of L is 1.01 x 10^{-2} day⁻¹.

4.4.3 CRDT – Production Well #24

An 8-hour CRDT (with 15 hours of recovery) was run on Well #24. Drawdown and recovery were observed at monitor well MW24b. Only the well MW24b data were used to calculate aquifer properties.

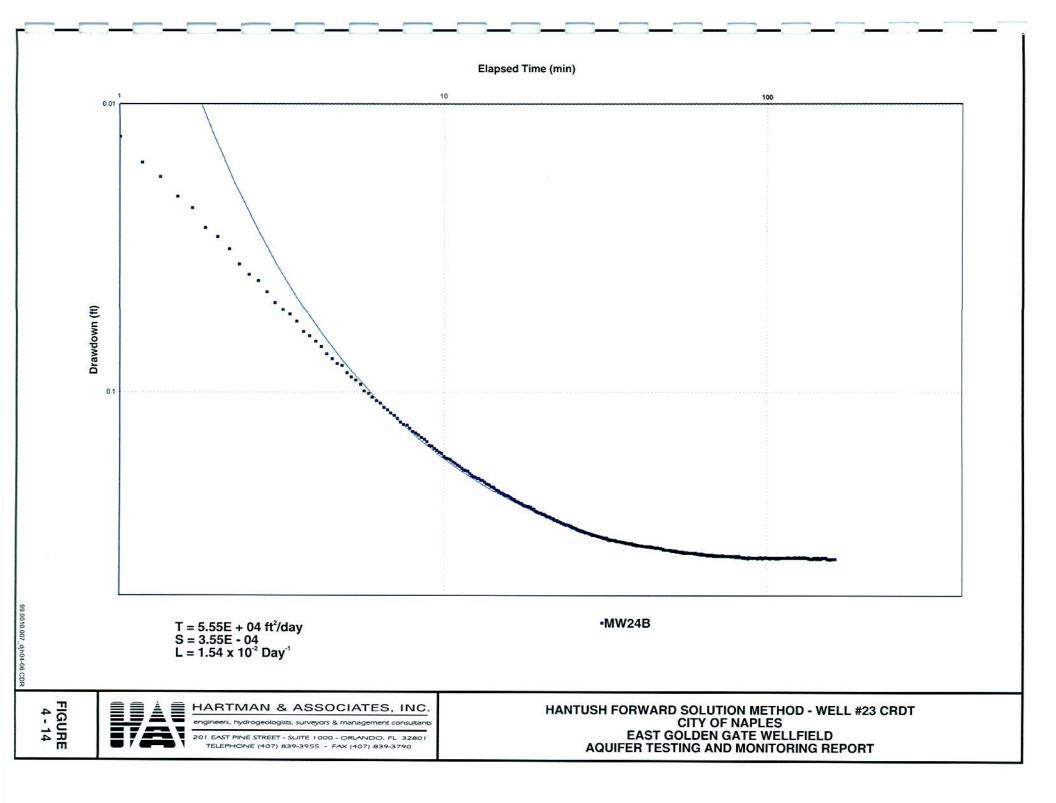
Walton (Hantush-Jacob) Method

T, S and L were calculated for drawdown and recovery data by the Walton Method (Figures 4-16 and 4-17). Transmissivity values from drawdown and recovery are $80,400 \text{ ft}^2/\text{day}$ and $38,500 \text{ ft}^2/\text{day}$, storage 1.25×10^{-2} and 9.48×10^{-3} , and leakance is $4.52 \text{ and } 3.85 \text{ day}^{-1}$.

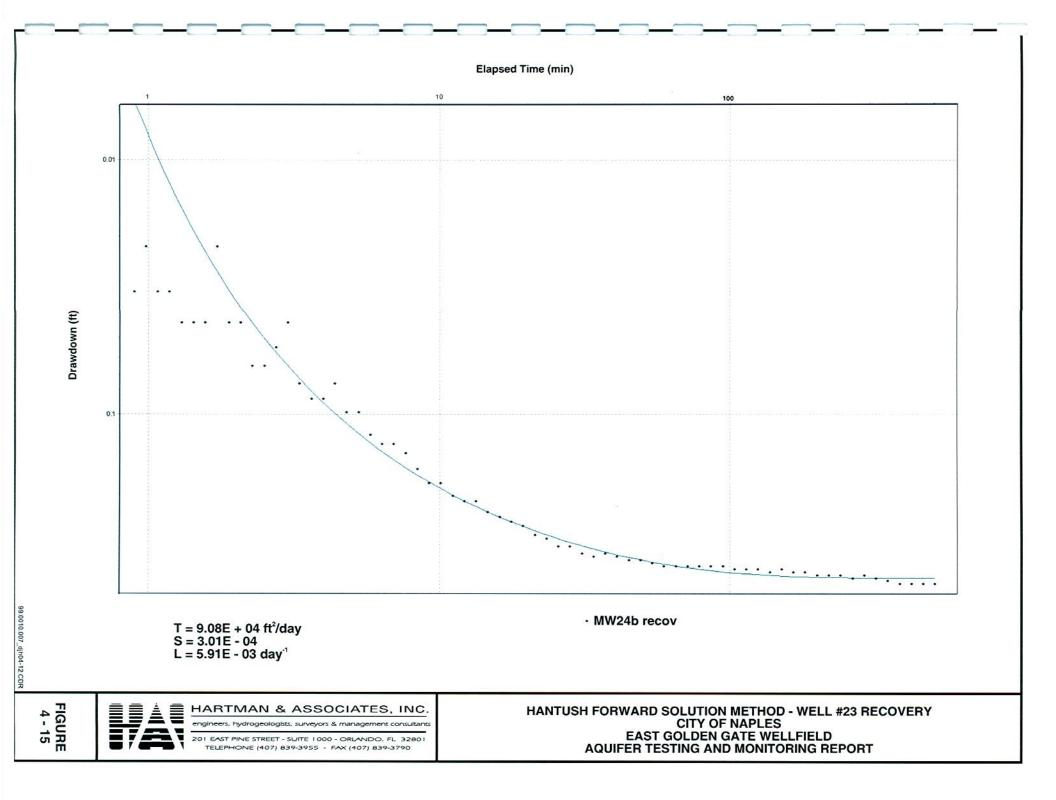
Jacob Straight Line- Method

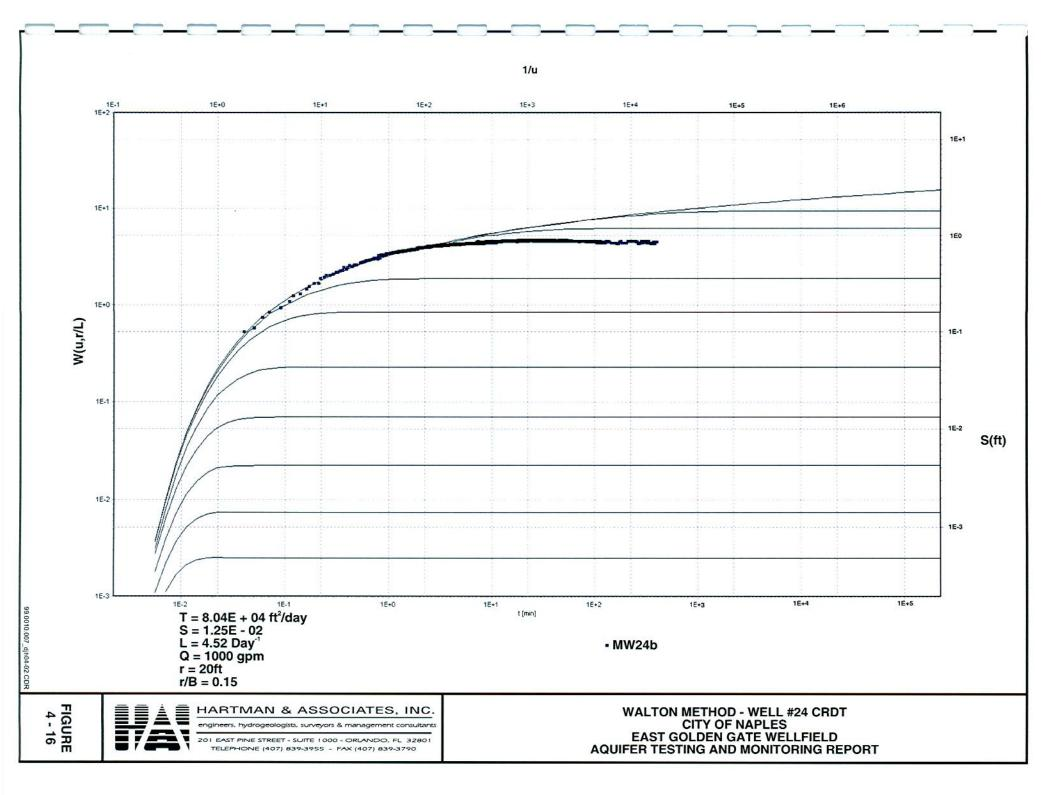
Transmissivity and storage calculated using drawdown and Recovery Data from monitor well MW24b are: $T = 77,700 \text{ ft}^2/\text{day}$ and $90,000 \text{ ft}^2/\text{day}$ and $S = 1.16 \times 10^{-2}$ and 1.12×10^{-3} , respectively (Figures 4-18 and 4-19).

WBL/sas/jev/reports/r-1/Sec. 4 HAI #99.0010.007



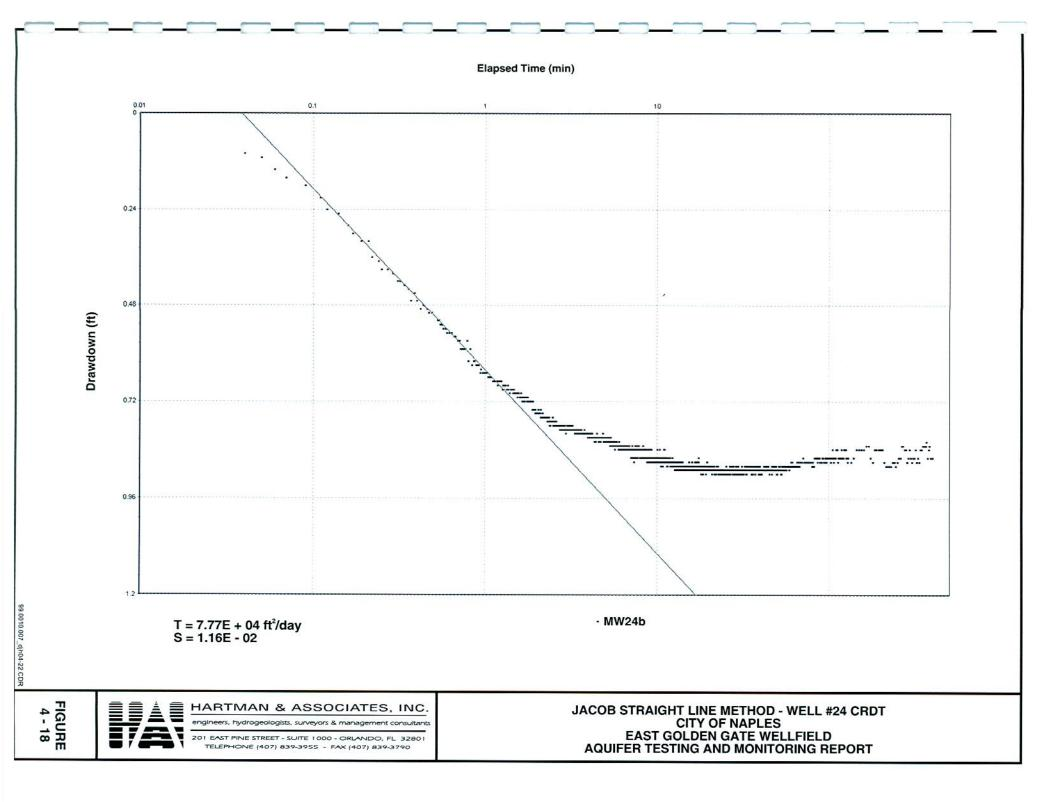
30/14 019

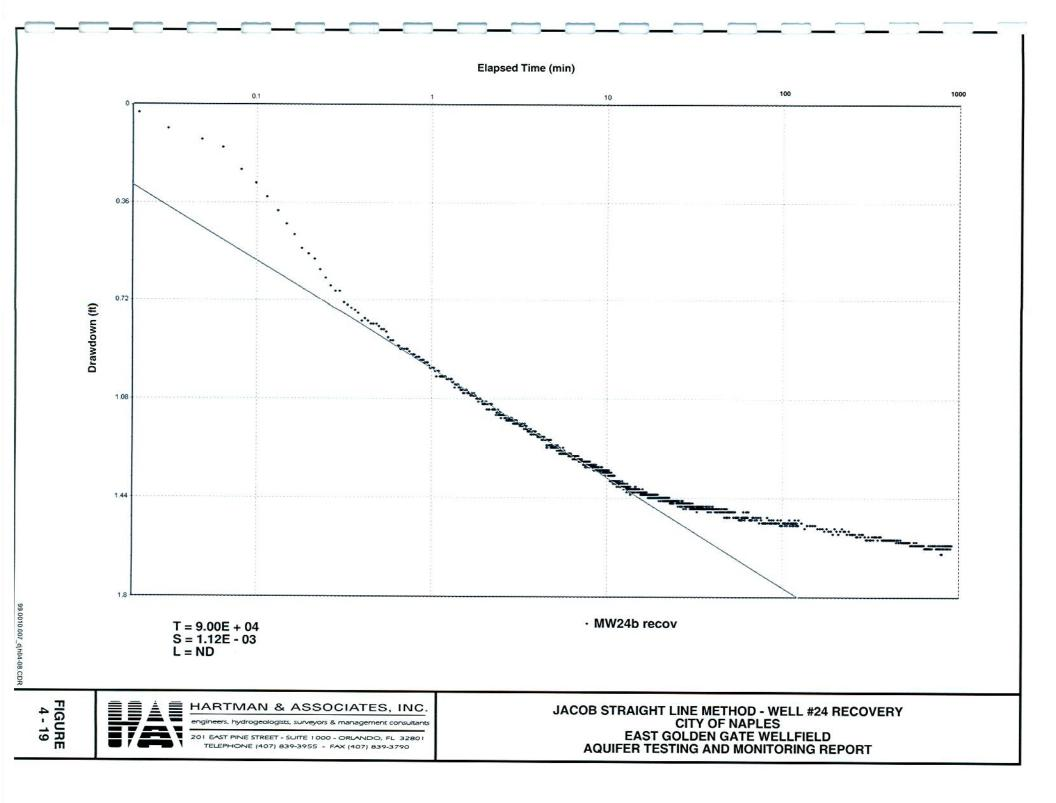




1E+6 1E-1 1E+0 1E+1 1E+2 1E+3 1E+4 1E+5 1E+2 1E+1 1E+1 1E0 L'isi'm 1E+0 W(u,r/L) 1E-1 1E-1 S(ft) 1E-2 1E-2 1E-3 1E-3 1E-2 1E-1 1E+0 1E+1 1E+2 1E+3 1E+4 1E+5 t [min] 99.0010.007_djh04-14.CDF T = 3.85E + 04S = 9.48E - 03 L = 3.85 Day¹ Q = 1000 gpm r = 20ft r/B = 0.2 · MW24b recov FIGURE 4 - 17 WALTON METHOD - WELL #24 RECOVERY CITY OF NAPLES EAST GOLDEN GATE WELLFIELD AQUIFER TESTING AND MONITORING REPORT HARTMAN & ASSOCIATES, INC. = = engineers, hydrogeologists, surveyors & management consultants -201 EAST PINE STREET - SUITE 1000 - ORLANDO, FL 32801 TELEPHONE (407) 839-3955 - FAX (407) 839-3790

1/u





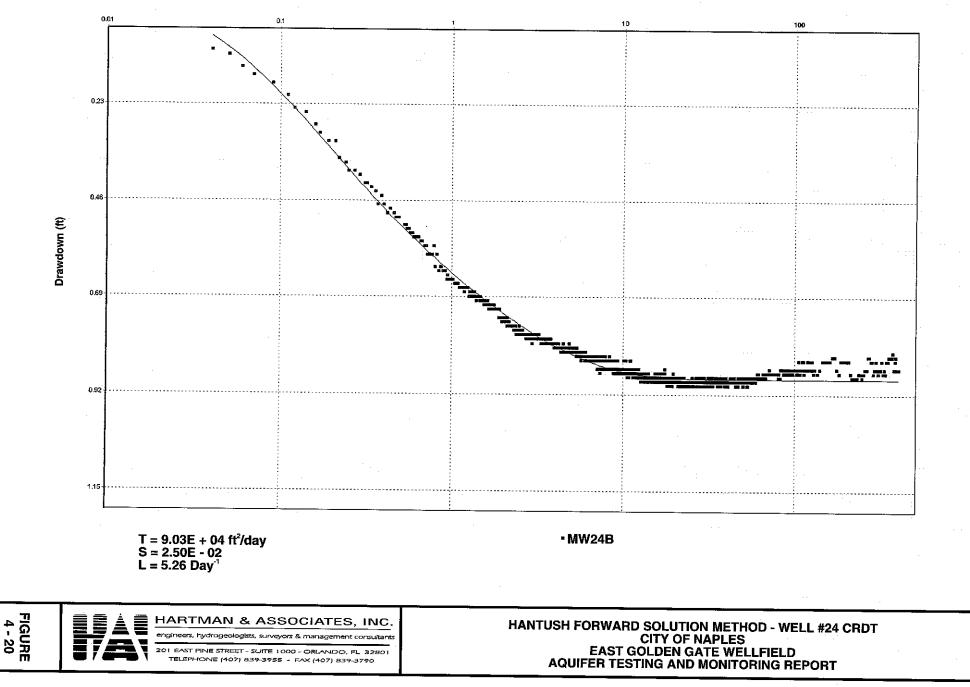
Hantush-Jacob Forward Solution Method

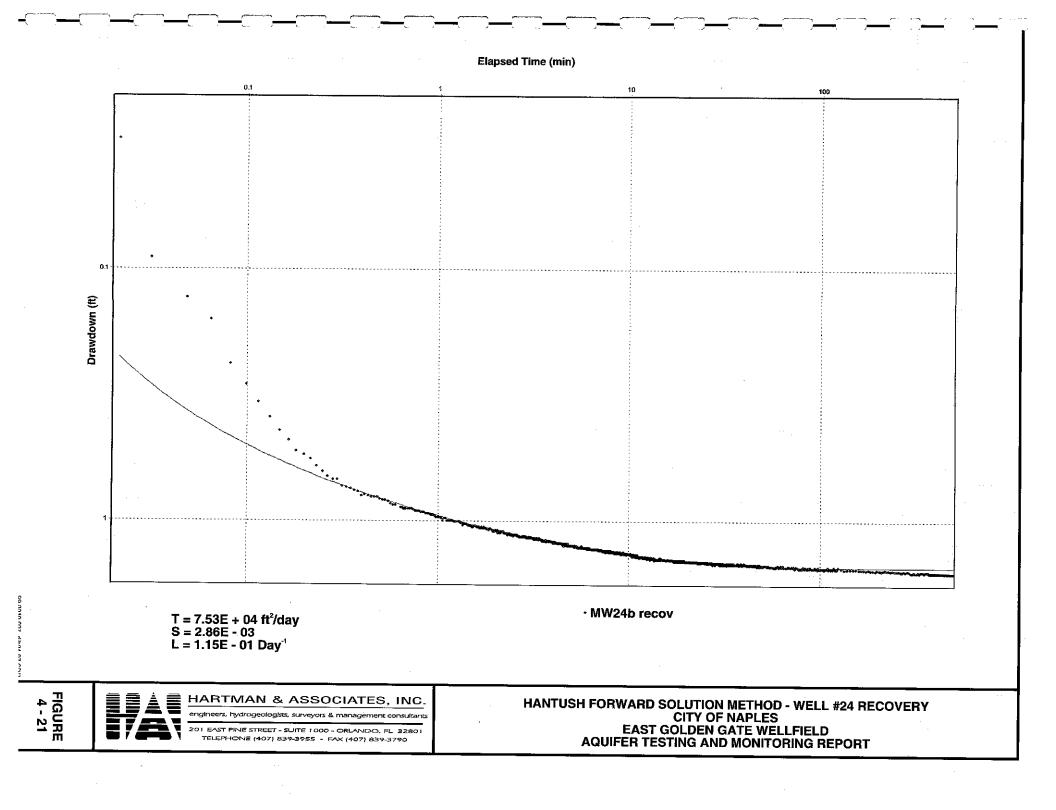
Transmissivity, storage, and leakance values were again calculated from the drawdown and recovery data at monitor well MW-24b (Figures 4-20 and 4-21). Those values are: T =90,300 ft²/day and 75,300 ft²/day, S =2.50 x 10⁻² and 2.86 x 10⁻³, and L =5.26 day⁻¹ and 0.12 day⁻¹.

4.4.4 Slug Tests

Slug testing was completed at five sites. Horizontal hydraulic conductivity in the surficial aquifer was calculated at monitor well MW11a (slug and bail tests) to be 3.12 and 4.33 ft/day (Table 4-1). The other sites tested, for the most part, the confining unit between the water table aquifer and the lower Tamiami aquifer. Those K_h values ranged form 0.05 ft/day to 0.22 ft/day. Data from the slug tests are presented in Appendix F.

Elapsed Time (min)





SECTION 5

SECTION 5 CONCLUSIONS AND RECOMMENDATIONS

5.1 CONCLUSIONS

ç i

. L.,

r ·

s S is

 f^{-1}

ξ.,

Canal stage was observed to respond directly and promptly to rainfall, but impacts resulting from pumpage of the wellfield were not documented using the current testing and monitoring methods. Additional monitoring and new testing methods may be required to complete a water balance for the drainage canal system, and to document the flow, or absence thereof, from the canals into the production zone of the East Golden Gate Wellfield.

Aquifer performance testing at the East Golden Gate Wellfield yielded average values for transmissivity at the three CRDT sites of 98,300, 82,700, and 72,700 ft²/day. Those values are well within the range reported previously for the central Collier County area as reported in Knapp, *et al.* (1986) and as used in the Collier County groundwater flow model created by the SFWMD (Bennett, 1992). Storage values derived from the APT ranged from 3.16×10^{-6} to 6.92×10^{-3} . Bennett used specific storage values that were set to the product of the aquifer thickness multiplied by 1×10^{-6} . Leakance derived from the APT ranged from 2.95×10^{-5} to 1.8 day^{-1} and the geometric mean was 0.025 day^{-1} . The average leakance calculated during the APT is higher than that used in the SFWMD model (~ $4 \times 10^{-4} \text{ day}^{-1}$), but the leakance at well #3 is similar to the SFWMD model values.

A qualitative assessment of the distribution of leakance values was made using the relative difference in equilibrium drawdown levels in the water table and lower Tamiami aquifer monitor wells at seven sites. The water table impact never exceeded 0.5 feet at any monitor well and in each case water levels recovered rapidly after pumping stopped. Higher leakance rates will result in more drawdown in the water table aquifer. Based on the ratio of water table aquifer drawdown to lower Tamiami aquifer drawdown, the leakance rate appears lower in the northern and southern ends of the East Golden Gate wellfield and higher in the center. Even so, a short-term drawdown of 0.5 feet, or less, at each production well has very little potential to harm surface waters or wetlands.


The data produced in testing and monitoring of the East Golden Gate wellfield shows that Lower Tamiami aquifer has abundant capacity to remain a reliable supply of potable water.

5-1

5.2 RECOMMENDATIONS

Canal monitoring and testing should be undertaken to collect sufficient information to create an accurate water balance model of the surficial aquifer and surface water drainage systems.

WBL/dg/sas/reports/r-1/Sec. 5.doc HAI #99.0010.007



APPENDIX A WELL COMPLETION REPORTS AND WELL CONSTRUCTION PERMITS

			·····				· · · ·		
ERMIT # 201) a UHOST Courry	1DCCO	40825010	#MWIA					nique I.D
	ultiple wells, indica				WELL USE: DE				Domestic
•	ng wells to be can		4						Other
/ >	CONTRACTORS			-	DRILL METHOD] Cable Tool [
GNATURE	Slot_		cense # R	HOLD		[]Jet	L 1/	Auger Other	
I certify that the in	formation provided in	this rep	ort is accurate	and tru .					Water Level
(<u> </u>		······						uring Pt. (Describe):	
arout	No. of Bags		From (Ft.)	To (Ft.)	Which is Ft.				
Neat Cement:						····		[XPVC Other_	
Sentonite:					[] Open Hole		pth t.)	DRILL CUTTINGS	
1	ni o i Chilli		200 910	10 0/5	Casing Diameter	<u> </u>	ŕ	Note cavities, depth to	r at formation changes.
	N: County (b)	4-	DANI O H	VE IVE	& Depth (Ft.)	From	То	Color Grain Size	
1/4 01	1/4 of Section	<u></u>	wp: <u>445</u>	Rge: 0.80	Diameter 411	\Box	20	Sand	Roer
DATE S	ТАМР		of well location or		From				
. .		-10#	AVE NE		то <u>ТО'</u>				
				57	Screened				
		Į		Re	Diameter 4"				
N		Fa			From <u>IOV</u>		l		
		8 ⁴¹	Are NE	S and S	To <u>70</u> *	ļ	ļ		
Official	Use Only			8		<u> </u>			
EMICAL ANALYS	IS WHEN REQUIRED				Liner [] or		<u> </u>		
Iron: ppm	Sulfate: ppm			Bird	Casing [] Diameter	ļ			
Դhlorides: բ	pm	1 At	AUCATE	Ø	From	<u> </u>	<u>-</u>		
] Lab Test [] Field Test Kit		ances from septic ta	······································	То				
Pump Type			eference points						
	[]Jet []Su	bmersib	ole []Turt	pine ¹		1			
prsepower	Capacit	у	G.P.M	vi	Driller's Name:	<u></u>	1	111620	
	Ft. Int	ake De	pth	_ Ft. 0-410/2) Rev 6/95	(print or type)	KOE	yer	Hutchise	20
							U		
permit is for m Indicate remainin	UHDST6 wells, indicating wells to be can ng wells to be can CONTRACTOR'S	te the n		ls drilled		P/Public	 IS Limite	Irrigation	Other
GNATURE			cense #6	1406		[]Jet] Auger Other	
certify that the ini	formation provided in	this rep	ort is accurate	and tru .	Measured Static Wa	ater Level	۱	Measured Pumping	Water Level
	· · · · · · · · · · · · · · · · · · ·							ring Pt. (Describe):	
Grout	No. of Bags		From (Ft.)	To (Ft.)	Which is Ft.				
Jeat Cement:					Casing: [] Black S		· · · · · · · · · · · · · · · · · · ·	f	
Bentonite:	·····				XI Open Hole	Der (F		DRILL CUTTINGS cuttings every 20 fL or	at formation changes.
	N: County <u>COL</u>	lier			Casing Diameter	From	То	Note cavities, depth to Color Grain Size	
1/4 of	1/4 of Section_	יד	wp: <u>495</u> f	Rge: <u>ABE</u>	Diameter 4"	$\overline{\Lambda}$	20	Sandi	
DATE S	TAMP	Sketch o	of well location or	property M	From ()	<u>⊢. </u>	<u> </u>		Link
			-th	n	To 56'				
		<u>IL</u>			Openhols	1			
		1		X	Diameter 81				
				2	From <u>SG</u> To TS				
			the me	· ~ ~	To				
Official I	Use Only	<u> _</u> \	MARENE	<u> 2010</u>					
***	IS WHEN REQUIRED			600	Liner [] or				
ຸງກ:ppm	Sulfate: ppm			<u>مرا</u>	Casing []				
Chlorides:p		1.	<i>s</i> h		Diameter From		ļ		
] Field Test Kit	<u></u>	*	ink and have	To				
ump Type	J i oot nit	or other re	inces from septic ta eference points	unt ann fiouse		 			
	[]Jet []Su	bmersib	le []Turb	pine				·	······································
'orsepower	Capacit	v	G.P.M	Λ	Driller's Name:	L	1	<u> </u>	
Imp Depth	Ft. Inf	ake Dej	pth	Ft. 0-410(2) Rev. 6/95	(print or type)	LO	clor	Hutchi	SON
			Form 41.1		(-	·····	······································

WELL COMPLE	TION REPORT (P	lease complete in black ink o	r type.)	OWNER'S NAME LIG OF NUKU
ERMIT #0000		COULCE D	₪ <u>#N ₪ ⊅</u> H	COMPLETION DATEFlorida Unique I.D
	wells indicate the wells indicate the wells to be cancelle	ne number of wells dri	lled	WELL USE: DEP/Public Irrigation Domestic Monitor
-		ells drilled pred an individual	completion report)	HRS Limited62-524 Other
GNATURE	2HC		# 2400	DRILL METHOD [] Rotary [] Cable Tool [] Combination
l ce	rtity that the information	provided in this report is a	courate and true.	[] Jet 🙀 Auger Other
Grout	No. of Bags	From (Ft.)	To (Ft.)	Measured Static Water Level Measured Pumping Water Level After Hours at G.P.M. Measuring Pt. (Describe):
· · · · · · · · · · · · · · · · · · ·	INC. OF Days			Which is Ft. [] Above [] Below Land Surface
Neat Cement:				Casing: [] Black Steel [] Galv. XPVC Other
Bentonite:				Open Hole Depth DRILL CUTTINGS LOG Examin
ELL LOCATION	: Site Address	Twp: 495 R	County, Coller	Casing Diameter From To Note cavities, depth to producing zones.
1l4 of	.1I4 of Section	Twp: <u></u> _R	e: AOE	& Depth (Ft.) From To Color Grain Size Type of Mater
DATE	STAMP	Sketch of well location on	property	From O
)				
		Cetrifte NT		Screenad
				Diameter
1		रे ि		To <u>70</u>
	Use Only	4th Ave	NEU	
	S WHEN REQUIRED	A		Liner [] or
	Sulfate: ppm	Y 2nd W	10 NE	Diameter
아loride: pr] Lab Test [] Field Test Kit	Give distances from septio		From To
Púmp Type		or other reference points		
	[]Jet []Subme	ersible [] Turbine		
brsepower		G.P.M		
		epth Ft,		priller's Name: KOORF HETCHEON
permit is for m Indicate remaini	ultiple wells, indicand the second seco	+ <u>IDCCOHOZD</u> Durate the number of with the number of with the number of with the number of the numbe	ells drilled <u>}</u>	COMPLETION DATE Florida Unique I.D. WELL USE: DEP/Public Irrigation Domestic Monitor HRS Limited 62-524 Other DRILL METHOD Rotary [] Cable Tool [] Combination
	CONTRACTOR'S	Hitcense #	auda	[] Jet [] Auger Other
I certify that the init	formation provided in	this report is accurate	e and tru	Measured Static Water Level Measured Pumping Water Level
· · · · · · · · · · · · · · · · · · ·				After Hours at G.P.M. Measuring Pt. (Describe):
Grout	No. of Bags	From (Ft.)	To (Ft.)	Which isFt. [] Above [] Below Land Surface
Neat Cement:				Casing: [] Black Steel [] Galv. [X] PVC Other
Bentonite:				XI Open Hole Depth DRILL CUTTINGS LOG Examine Screen (Ft.) cuttings every 20 ft. or at formation changes.
/ELL LOCATIO	N: County <u>COL</u>	lier		Casing Diameter & Depth (Ft.) From To Note cavities, depth to producing zones. Color Grain Size Type of Material
1/4 01	1/4 of Section(6		Diameter 411 Sand, Roele
DATE S	ТАМР	Sketch of well location	on property 👗	
		6th M	~	
			<u> </u>	Openhole
		6		Diameter <u>8"</u>
F		the lacked	- 85	From <u>L[2]</u> To <u>82</u>
		SP		
	IS WHEN REQUIRED	4 No		Liner [] or
	Sulfate: ppm	1 onder	F	Diameter
Chlorides:p	•	1 and	<u> </u>	From
1] Field Test Kit	Give distances from septic or other reference points	tank and house	То
Pump Type	f l.let i to-a	bmersible [] Tu		
orsepower	Capacit	v G.P.	.M.	
ump Depth	Ft. Int	y G.P take Depth	Ft.	priller's Name: (print or type) ROGLE Hertehison
		+om 41		The second secon

ILL COMPLET	TON REPORT (Please of SIOS 300 # 10 CO	complete in black ink or type.)		NO PLO	SOLLC Florida Unique I.D	
	ble wells indicate the nu				igation Domestic Monito	∇
•	vells to be cancelled				2-524Other	·
		led need an individual completion rep				
	<u> </u>	License # 240	е	[]Jet 🖒	Cable Tool [] Combination Auger Other	
·					Measured Pumping Water Level	
rout	No. of Bags	From (Ft.) To (Ft.)		.Ft.[]Above[]B	Isuring Pt. (Describe):	
leat Cement:			Casing: [] Bla	ck Steel [] Galv.	PVC Other	_
`∋ntonite:			[] Open Hole	Depth		
	Site Address 3821 L	+ AVC NE (County) COII	Ter XScreen	(Ft.)	- cuttings every 20 ft. or at formation change Note cavities, depth to producing zones.	ımine es.
114 of 1	4 of Section 5	Twp: 495 Rge: 280	Casing Diamete	From To		
	Longi	turio	& Depth (Ft.)	0 20	Color Grain Size Type of M	aterial
DATE S	TAMP Sketo	h of well location on property	Diameter		aur var near	<u> </u>
		35 HUTS	ToO			
			Screeno			
	14	MAVENE D	Diameter 11			
		r i	From 10		-	
			то <u>70</u>			
`						
Official Us		6	Liner [] or			
		NE	Casing []			
n: ppm S		NAL IN PAGE	Diameter			
nride: ppr	Give	distances from septic tank and to	se From	_		
	Field Test Kit or oth	ter reference points				
np Type		[] Turbine				<u> </u>
sepower] Jet [] Submersible	G.P.M				
•	Ft. Intake Depth _		Driller's Name: (print or type)	Voger	Hutchison	
np oopin		<u> </u>			•	
				•		
					·	
· ·						
•						

1

•

(K K	t .	() (ł		14 1 ()
	·····		29				
		complete in black ink or typ	* POWH6979		Narde	28 10 LLC, Florida Unique I.D	
	Itiple wells indicate the nu					gation Domestic	
	g wells to be cancelled	<u>() </u>				524Other	
GNATURE 📈	ONTRACTOR'S (All wells dril	License #	2400		, ·	Cable Tool [] Combi Auger Other	
· · · · · · · · · · · · · · · · · · ·				Measured Static Wa	ter Level	Measured Pumping Wate	er Level
rout	No. of Bags	From (Ft.)	To (Ft.)			uring Pt. (Describe):	i
leat Cement:	10	0	40	Which is Ft. Casing: [] Black S			
entonite:		40	20	Open Hole	Depth	DRILL CUTTINGS LOG	Examine
LL LOCATION	I: Site Address 2821 4			[] Screen	(Ft.)	cuttings every 20 ft. or at form	nation changes.
1I4 of	1l4 of Section 5	Twp: <u>LAC Rge:</u>	28E	Casing Diameter & Depth (Ft.)	From To	Note cavities, depth to produc	
titude		tude		Diameter 40	0 20	Sand, Ro	C)C
DATE	STAMP Sketc	h of well location on pro	perty	From <u>C'</u>			
		<u> </u>		10			
	<i>∏ 4</i> 1	MAULNE		openhole			
				Diameter 8"			
				From <u>40</u>			
Official	Use Only			·		· · · · · · · · · · · · · · · · · · ·	
EMICAL ANALYSI	S WHEN REQUIRED			Liner [] or		· · · · · · · · · · · · · · · · · · ·	
: ppm	Sulfate: ppm			Casing [] Diameter			
pride: p	pm S	nd Ave ME	8	From			
Lab Test [] Field Test Kit GiVe	distances from septic tar her reference points	nk and bese	То			
пр Туре			8				
Centrifugal	[] Jet [] Submersible	[] Turbine					
sepower	Capacity	G.P.M		Driller's Name:	<u></u>	n h h h m a	
np Depth	Ft. Intake Depth _	Ft.		(print or type)	\mathcal{N}	M MOSES	
					· · · · · · · · · · · · · · · · · · ·	·	
	•						
,							

			100 M		150	010110
1 FLL COMPLE		mplete in black ink o	rtype.) J.E.	OWNER'S NAME		
						Florida Unique I.D
	tiple wells indicate the nun		lled			gation Domestic Monitor 🗶
	y wells to be cancelled			HRS	Limited62-	524 Other
SIGNATURE		License	HALDO			Cable Tool [] Combination
l ce	ertif that the information provide	d in this report is ac	ccurate and true.		· · · · · · · · · · · · · · · · · · ·	
arout	No. of Bags	From (Ft.)	To (Ft.)			Measured Pumping Water Level
Neat Cement:		· · · · · · · · · · · · · · · · · · ·		Which is Ft. Casing: [] Black S		
entonite:				[] Open Hole	Depth	DRILL CUTTINGS LOG Examine
WELL LOCATION	I: Site Address 3821 4	MAY NE C	County) Collier	Screen	(Ft.)	
	114 of SectionT			Casing Diameter & Depth (Ft.)	From To	cuttings every 20 ft. or at formation changes. Note cavities, depth to producing zones.
i itude	Longitu	-		Diameter	620	Color Grain Size Type of Material
DATE	STAMP Sketch	of well location on		From		- cur a litera
pro-		38	fut	ToO		
				Screened		
ξ	14th	AveNE	2	Diameter		
r			22	From <u>10</u>		
			B		· · · - ·	
	Use Only		18			· · · · · · · · · · · · · · · · · · ·
CHEMICAL ANALYS!	S WHEN REQUIRED			Liner [] or Casing []		
l(: ppm	Sulfate: ppm			Diameter		· · · · · · · · · · · · · · · · · · ·
♀ _pride; p		d HCCNT istances from septic	c tank and house	From		
• •		er reference points		iu		
Г пр Туре						
(Centrifugal		•••				·
Horsepower		G.P.M Ft.	· · · · · · · · · · · · · · · · · · ·	Driller's Name:	Pocar	-Hertonian
j	n. Intake Deptit	FV		(print or type)	rege	
(· ·						
(
1						

• •

· · ·

•

ŗ

(

If permit is for mul Indicate remaining M TER WELL CO SIGNATURE	TION REPORT (Please thiple wells indicate the nut wells to be cancelled ONTRACTOR'S (All wells of CATRACTOR'S (All wells of CATRACTOR) No. of Bags	Imper of wells drille lilled need an individual of License #	ed	OWNER'S NAME Naples ID LLL COMPLETION DATE Florida Unique I.D.						
Neat Cement:	NO. OF BASS			Which is Ft. Casing: [] Black S	[] Abov	re []Be	elow Land Surface			
1 4 of L^**tude			28E	[] Open Hole [X Screen Casing Diameter & Depth (Ft.) Diameter	(F From	pth t.) To	DRILL CUTTINGS LOG Examine cuttings every 20 ft. or at formation changes. Note cavities, depth to producing zones. Color Grain Size Type of Material			
Grue MICAL ANALYSI: Iron: pprn C iride: p	Use Only S WHEN REQUIRED Sulfate: ppm	TAVE NE distances from septic t her reference points	ank and house	From To Diameter From To Liner [] or Casing [] Diameter From To	· · · · · · · · · · · · · · · · · · ·					
H sepower	[] Jet [] Submersible Capacity Ft. Intake Depth .	G.P.M	······	Driller's Name: (print or type)	Por	ger	Hutchison			

· · ·

i

TILL COMP	LE I I UN MEPL) 131	-inaza combiara	IN DIACK INK OF PYPY			<u></u> +	- may was		
ERMIT #2006	1040594 curry	#IPCC	0408251D	# MW REA	COMPLETION DATE Florida Unique I.D					
	ultiple wells, indica					-		Inigation Domestic _		
	ng wells to be can		~		•	-		ed 62-524 Other		
	CONTRACTOR'S				DRILL METHOD			Cable Tool [] Combination		
	DH1	\sim	Ricense #	2406				Auger Other		
I certify that the in	formation provided in	this re	port is accurate	and tru .	Measured Static Wa	ater Leve	ا	Measured Pumping Water Level		
Grout	No. of Bags		From (Ft.)	To (Ft.)				uring Pt. (Describe):		
	No. of Days			10(11.)	Which is Ft. (ADOV	e []Be 1Galv	WPVC Other		
Neat Cement:					[] Open Hole		pth	· ^!		
Bentonite:			4		Screen		pin t.)	DRILL CUTTINGS LOG Examine cuttings every 20 ft. or at formation change		
FILL LOCATIO	N: County <u>C</u>	ollie	C- 3871	2nd AresE	Casing Diameter	From	То	Note cavities, depth to producing zones.		
1/4 of	1/4 of Section	<u>-</u> - 1	wn: 49.5	BRE	& Depth (Ft.)	FIUD	<u> </u>	Color Grain Size Type of Materia		
· · · · · · · · · · · · · · · · · · ·	······································				Diameter 4d	\bigcirc	190	Sand Rock		
DATE S	STAMP	•	of well location o		From <u>O</u> \ To <u>(O</u>		<u> </u>			
		601	den vat	e			ļ			
J .				0	Screened		<u> </u>			
				Č	Diameter 4#	· · ···-	<u> </u>	<u> </u>		
1		•		4 <u>4</u>	From <u>()</u> To <u>20'</u>					
j .		1					<u> </u>			
	Use Only		-	8						
	IS WHEN REQUIRED	0.4	AVESE Q	1	Liner [] or					
	Sulfate: ppm	and			Casing [] Diameter					
Thiorides:p	pm				From			· · · · · · · · · · · · · · · · · · ·		
] Lab Test [] Field Test Kit	Give dist	lances from seplic t	ank and house	То		<u> </u>			
Pump Type		or other	reference points							
7] Centrifugal	[]Jet []Su	bmersi	ble []Turl	oine		···	i			
orsepower	Capacit	у	G.P.I	M	Driller's Name:	<u></u>				
a ump Deptn	Capacit Ft. Int	ake De	Ppth Form 41.1	Et. 10-410(2) Rev. 6/95	(print or type)	<u>V</u>	XIII	-Hotchson		
) 	21	· · · · · · · · · · · · · · · · · · ·		. (HL.	OF Naples		
			riease complete	in black ink or type.)				Elorida i Inigua i D		
								Florida Unique I.D Irrigation Domestic		
•	ultiple wells, indica		h	lls drilled						
	ng wells to be can	celled _	<u> </u>				is Limite	d 62-524 Other		
ATER WELL	CONTRACTOR'S	~	~	such.	DRILL METHOD	•] Cable Tool [] Combination		
	201/	£l	license # <u>'</u>	2400	<u> </u>		-] Auger Other		
I certify that the ini	for ma tion provided ir	n this rej	port is accurate	and tru .				Measured Pumping Water Level		
Grout	No. of Bags		From (Ft.)	To (Ft.)	Which is Ft. [ring Pt. (Describe):		
								VPVC Other		
Neat Cement:	<u></u>				Open Hole	Dep	-	<u>.</u>		
Bentonite:					[] Screen	Uep (Fi		DRILL CUTTINGS LOG Examine cuttings every 20 ft. or at formation change		
/ELL LOCATIC	N: County <u>C</u>	llier	- 38712	MARESE	Casing Diameter	From	То	Note cavities, depth to producing zones.		
1/4 of	1/4 of Section	ੱ⊤	WD: LIAS	Roe: 28E	& Depth (Ft.)			Color Grain Size Type of Material		
				-	Diameter <u>4"</u>	\mathcal{O}	20	Sand Rock		
DATE S	TAMP		of well location of		From To					
L.			dencat							
					Opennole					
•		Ì			Diameter 8"	-				
				. 13	From <u>69 4</u> 4 To <u>805</u> ' 73			······································		
				₩	···					
	Use Only			. Appendix						
	IS WHEN REQUIRED		A	ale I	Liner [] or			l		
	Sulfate: ppm	dina	LAVE 85		Casing [] Diameter					
Chlorides: p	pm .	[From			· · · · · · · · · · · · · · · · · · ·		
] Lab Test [] Field Test Kit	Give diet	ances from septic t	ank and house	То	·				
-ump Type		or other a	reference points							
[] Centrifugal	[]Jet []Sul							· · · · · · · · · · · · · · · · · · ·		
orsepower	Canacit		6.01	A	Driller's Name:	<u></u>	L			
ump Depth	Ft. Int	ake De	pth	Ft. 0-410(2) Rev. 6/95	(print or type)	K	<u>2)9</u> (r Netchison		
			#0mm 41.1				- 11 -			

PERMIT NUMBER	
V ,TER WELL CONTRACTOR'S	
	DRILL METHOD {] Rotary {] Cable Tool [] Combination
COMPLETION DATE 21218101	Lijet Klauger Other
V :LL USE: Public Irrigation 17-524 Domestic	
Neat Cement: No. of Bags From (Ft.) To (Ft.)	Measured Static Water Level
2010	Measured Pumping Water Level After Hours at G.P.M.
	Measuring Pt. (Describe):
entonite: No. of Bags	Which is Ft. [] Above [] Below Land Surface
WELL LOCATION: County COIL QC C:Qtr:Sec: 33_Twp: 48_ Rge: 28_	Casing: {] Black Steel [] Galv. [] PVC Other
C:Qtr:Sec: 33_Twp: 49_ Rge: 45_	[] Casing Depth DRILL CUTTINGS LOG
DATE STAMP Sketch of well location on property A	[] Screen (Ft.) Examine cuttings every 20 ft. or at formation
I Vieta	Diameter From To changes. Give color, grain size, and type of material. Note cavities, depth to producing zones.
S prim	Diameter 1 0 20 Brown Sand
annullu annullu	From U
and the second s	To
	Screered
E Goldenbette of	Diameter
Official Use Only	
n:ppm Sulfate:ppm	
	Diameter
Chlorides: ppm	From
Give distances from septic tank and house or other reference points	То
[] Centrifugal [] Jet [] Submersible [] Turbine Horsepower Capacity G.P.M	I certify that the information provided in this report is accurate and true. Driller's Name:
take/Injection Depth Ft.	(print or type) KCIEF HEACHISEN
	0
ELL COMPLETION REPORT (Please complete in black ink or ty PERMIT NUMBER 2001 121 (9472 "ATER WELL CONTRACTOR'S GNATURE	OWNER'S NAME <u>James</u> Weeks of LICENSE # <u>2406</u> DRILL METHOD ARotary [] Cable Tool [] Combination
COMPLETION DATE 0 171801	[] Jet [] Auger Other
*ELL USE: Public Irrigation 17-524 Domestic	Monitor Other
Jeat Cement: No. of Bags From (Ft.) To (Ft.)	Measured Static Water Level
	Measured Pumping Water Level
10 0 40	After Hours at G.P.M. Measuring Pt. (Describe):
Bentonite: No. of Bags 7 40 41	Which is Ft. [] Above [] Below Land Surface
WELL LOCATION: County COTTON Qtr:Qtr:Sec: 33_Twp: 48_Rge: 28	Casing: [] Black Steel [] Galv. [] PVC Other
Qtr:Qtr:Sec: 35 Twp: 48 Rge: 20	[] Casing Depth DRILL CUTTINGS LOG
DATE STAMP Sketch of well location on property N	[] Screen (Ft.) Examine cuttings every 20 ft. or at formation
E was	Diameter & Depth (Ft.) From To changes. Give color, grain size, and type of material. Note cavities, depth to producing zones.
Even 13th 16th 10th 10th 10th 10th 10th 10th 10th 10	Diameter 4" O SC Brown Sand
100	From 50 80 line Stone
En Codencate	Screened
3 Codencate B	Diameter 4
Official Use Only	From 501
Official Use Only CHEMICAL ANALYSIS	то
ion: nm Culfata; nm	
on:ppm Sulfate:ppm	Diameter
Chlorides:ppm	From
[] Lab Test [] Field Test Kit Give distances from septic tank and house or	To
ump Type	
Centrifugai [] Jet [] Submersible [] Turbine	I certify that the information provided in this report is accurate and true. Driller's Name:

ERMIT NUMBER 2001121651	OWNER'S NAME James Weaks
ATER WELL CONTRACTOR'S	
	DRILL METHOD [] Rotary [] Cable Tool [] Combination
COMPLETION DATE 92190	
/ELL USE: Public Irrigation 17-524 Domestic	Monitor N Other
Neat Cement: No. of Bags From (Ft.) To (Ft.)	Measured Static Water Level.
	Measured Pumping Water Level
2010	After Hours at G.P.M.
Bentonite: No. of Bags	Measuring Pt. (Describe):
VELL LOCATION: County CO11/4	Which is Ft. [] Above [] Below Land Surface Casing: [] Black Steel [] Galv. [] PVC Other
Ntr:Qtr:Sec:Twp:Rge:	
DATE STAMP Sketch of well location on property N	[] Casing Depth DRILL CUTTINGS LOG [] Screen (Ft.) Examine cuttings every 20 ft. or at formation
	Diameter changes. Give color, grain size, and type of
Elign	& Depth (Ht.) material: Note cavilies, depth to producing zones.
and the light	Diameter 1" C 20 Brows A Sand
	From
Junus	
And Is BA	Screenad
B condendette O	Diameter 411
Official Lise Only	
on:ppm Sulfate:ppmZ	
hlorides:ppm	Diameter
] Lab Test [] Field Test Kit	From
Give distances from septic ank and house or other reference points	
] Centrifugal [] Jet [] Submersible [] Turbine	
lorsepower Capacity G.P.M	I certify that the information provided in this report is accurate and true. Driller's Name:
ntake/Injection Depth Ft.	priller's Name: Roger Hutch Son
ERMIT NUMBER 2012 G4+	OWNER'S NAME CUTVOS WEEKS
IGNATURE	LICENSE # <u>QUOG</u> DRILL METHOD Miletary [] Cable Tool [] Combination
ERMIT NUMBER 2012 697 ATER WELL CONTRACTOR'S IGNATURE OMPLETION DATE /ELL USE: Public Irrigation 17-524 Domestic	LICENSE #QCIOCO DRILL METHOD Device [] Cable Tool [] Combination [] E
ATER WELL CONTRACTOR'S IGNATURE OMPLETION DATE 2 2 19'0 CELL USE: Public Irrigation 17-524 Domestic	LICENSE #QUOG DRILL METHOD Deficition []Combination []E MonitorOther
ATER WELL CONTRACTOR'S	LICENSE #QCOC DRILL METHOD Definition []Combination [] Other Monitor Other Measured Static Water Level
ATER WELL CONTRACTOR'S GNATURE	LICENSE #QUQQ DRILL METHOD Devices [] Cable Tool [] Combination [] E Monitor Other Measured Static Water Level Measured Pumping Water Level
ATER WELL CONTRACTOR'S GNATURE	LICENSE #QUQQ DRILL METHOD Devices [] Cable Tool [] Combination [] Monitor [] Jet [] Auger Other MonitorOther Measured Static Water Level
ATER WELL CONTRACTOR'S GNATURE	LICENSE # DRILL METHOD Deficitory [] Cable Tool [] Combination [] # Other Monitor Other Measured Static Water Level Measured Pumping Water Level After Hours at G.P.M. Measuring Pt. (Describe): Which is Ft. [] Above [] Below Land Surface
ATER WELL CONTRACTOR'S GNATURE	LICENSE # DRILL METHOD Deficitory [] Cable Tool [] Combination [] F Other Monitor Other Measured Static Water Level Measured Pumping Water Level After Hours at G.P.M. Measuring Pt. (Describe): Which is Ft. [] Above [] Below Land Surface Casing: [] Black Steel [] Galv. [] PVC Other
ATER WELL CONTRACTOR'S GNATURE	LICENSE # DRILL METHOD Definition [] Cable Tool [] Combination [] F Monitor Other Measured Static Water Level Measured Pumping Water Level After Hours at G.P.M. Measuring Pt. (Describe): Which is Ft. [] Above [] Below Land Surface Casing: [] Black Steel [] Galv. [] PVC Other [] Casing Depth DRILL CUTTINGS LOG
ATER WELL CONTRACTOR'S GNATURE	LICENSE # DRILL METHOD Totary [] Cable Tool [] Combination [] F Other Measured Static Water Level Measured Pumping Water Level After Hours at G.P.M. Measuring Pt. (Describe): Which is Ft. [] Above [] Below Land Surface Casing: [] Black Steel [] Galv. [] PVC Other [] Casing Depth DRILL CUTTINGS LOG [] Screen (Ft.) Examine cuttings every 20 ft. or at formation Dispeter of the other and the other an
ATER WELL CONTRACTOR'S GNATURE	LICENSE # DRILL METHOD Definition [] Cable Tool [] Combination [] F Monitor Other Measured Static Water Level Measured Pumping Water Level After Hours at G.P.M. Measuring Pt. (Describe): Which is Ft. [] Above [] Below Land Surface Casing: [] Black Steel [] Galv. [] PVC Other [] Casing Depth DRILL CUTTINGS LOG
ATER WELL CONTRACTOR'S GNATURE	LICENSE # DRILL METHOD Deficitory [] Cable Tool [] Combination [] Jet [] Auger Other Monitor Other Measured Static Water Level Measured Pumping Water Level After Hours at G.P.M. Measuring Pt. (Describe): Which is Ft. [] Above [] Below Land Surface Casing: [] Black Steel [] Galv. [] PVC Other [] Casing Depth DRILL CUTTINGS LOG [] Screen (Ft.) Examine cuttings every 20 ft. or at formation changes. Give color, grain size, and type of materiat. Note cavities, depth to producing zones. Diameter // (O SO) BCC: V SO O
ATER WELL CONTRACTOR'S GNATURE	LICENSE # QUOC DRILL METHOD Prototary [] Cable Tool [] Combination [] Jet [] Auger Other Monitor Other Measured Static Water Level Measured Pumping Water Level After Hours at G.P.M. Measuring Pt. (Describe): Which is Ft. [] Above [] Below Land Surface Casing: [] Black Steel [] Galv. [] PVC Other [] Casing Depth Diameter From & Depth (Ft.) From Diameter From Yor SO Brock Steel to producing zones.
ATER WELL CONTRACTOR'S GNATURE	LICENSE # QLOC DRILL METHOD The transformed static formation [] Cable Tool [] Combination Monitor [] Jet [] Auger Other [] Jet [] Auger Other Monitor Other
ATER WELL CONTRACTOR'S GNATURE	LICENSE # DRILL METHOD Deficitory [] Cable Tool [] Combination [] Jet [] Auger Other Monitor Other Measured Static Water Level Measured Pumping Water Level After Hours at G.P.M. Measuring Pt. (Describe): Which is Ft. [] Above [] Below Land Surface Casing: [] Black Steel [] Galv. [] PVC Other [] Casing Depth DRILL CUTTINGS LOG [] Screen (Ft.) Examine cuttings every 20 ft. or at formation changes. Give color, grain size, and type of material. Note cavities, depth to producing zones. Diameter // O SO Brown Storme To Size Invel Storme
ATER WELL CONTRACTOR'S GNATURE	LICENSE # DRILL METHOD Prototary [] Cable Tool [] Combination [] Jet [] Auger Other Monitor Other Measured Static Water Level Measured Pumping Water Level After Hours at G.P.M. Measuring Pt. (Describe): Which is Ft. [] Above [] Below Land Surface Casing: [] Black Steel [] Galv. [] PVC Other [] Casing Depth DRILL CUTTINGS LOG [] Screen (Ft.) Examine cuttings every 20 ft. or at formation changes. Give color, grain size, and type of material. Note cavities, depth to producing zones. Diameter // O SO Brow Store To Diameter // O SO Brow Store Diameter // O SO Brow Store Diameter // O SO Brow Store
ATER WELL CONTRACTOR'S GNATURE	LICENSE # DRILL METHOD [] Cable Tool [] Combination [] Jet [] Auger Other Monitor Other Measured Static Water Level Measured Pumping Water Level After Hours at G.P.M. Measuring Pt. (Describe): Which is Ft. [] Above [] Below Land Surface Casing: [] Black Steel [] Galv. [] PVC Other [] Casing Depth DRILL CUTTINGS LOG [] Screen (Ft.) Examine cuttings every 20 ft. or at formation Changes. Give color, grain size, and type of material. Note cavities, depth to producing zones. Diameter // C SO Brow Stope SC 100 Not Stope
ATER WELL CONTRACTOR'S IGNATURE	LICENSE # DRILL METHOD Prototary [] Cable Tool [] Combination [] Jet [] Auger Other Monitor Other Measured Static Water Level Measured Pumping Water Level After Hours at G.P.M. Measuring Pt. (Describe): Which is Ft. [] Above [] Below Land Surface Casing: [] Black Steel [] Galv. [] PVC Other [] Casing Depth DRILL CUTTINGS LOG [] Screen (Ft.) Examine cuttings every 20 ft. or at formation changes. Give color, grain size, and type of material. Note cavities, depth to producing zones. Diameter // O SO Brow Store To Diameter // O SO Brow Store Diameter // O SO Brow Store Diameter // O SO Brow Store
ATER WELL CONTRACTOR'S IGNATURE	LICENSE #
ATER WELL CONTRACTOR'S IGNATURE OMPLETION DATE /ELL USE: Public irrigation 17-524 Domestic. /ELL USE: Public irrigation 17-524 Domestic. Neat Cement: No. of Bags 40/ Bentonite: No. of Bags 40// /ELL LOCATION: County COTI LUY /ELL LOCATION: County COTI LUY // LOCATION: County COTI LUY // LOCATION: County COTI LUY // Condendation on property N // Condend	LICENSE # DRILL METHOD Deteration [] Cable Tool [] Combination [] Jet [] Auger Other Monitor Other Measured Static Water Level Measured Pumping Water Level After Hours at G.P.M. Measuring Pt. (Describe): Which is Ft. [] Above [] Below Land Surface Casing: [] Black Steel [] Galv. [] PVC Other [] Casing Depth DRILL CUTTINGS LOG [] Screen (Ft.) Examine cuttings every 20 ft. or at formation Diameter (Ft.) Examine cuttings every 20 ft. or at formation Diameter /// Cosc 8:0 Inve Store To SC 8:0 Inve Store Diameter /// Cosc 8:0 Inve Store Diameter /// Cosc 8:0 Inve Store Diameter /// Cosc 8:0 Inve Store
ATER WELL CONTRACTOR'S IGNATURE OMPLETION DATE IX 19 0 VELL USE: Public Irrigation 17-524 Domestic Veat Cement: No. of Bags From (Ft.) To (Ft.) Bentonite: No. of Bags 7 40 4/1 VELL LOCATION: County COIL ULY VELL LOCATION: County COIL ULY Tr: Qtr: Sec: 3.3 Twp: 48 Rge: 28 DATE STAMP Sketch of well location on property N DATE STAMP Sketch of well location on property N DATE STAMP CONCLONGED AND CONCL	LICENSE #QUOG DRILL METHOD Whotary [] Cable Tool [] Combination [] F Monitor Other Measured Static Water Level Measured Pumping Water Level After Hours at G.P.M. Measuring Pt. (Describe): Which is Ft. [] Above [] Below Land Surface Casing: [] Black Steel [] Galv. [] PVC Other [] Casing Depth DRILL CUTTINGS LOG [] Screen (Ft.) Examine cuttings every 20 ft. or at formation changes. Give color, grain size, and type of material. Note cavities, depth to producing zones. Diameter // O SO Brown Society (Storker) Diameter // O SO Brown Society Diameter // D SOC Brown Society Diameter // D SOC Brown S
ATER WELL CONTRACTOR'S IGNATURE OMPLETION DATE IX 19 0 VELL USE: Public Irrigation 17-524 Domestic Veat Cement: No. of Bags From (Ft.) To (Ft.) Neat Cement: No. of Bags From (Ft.) To (Ft.) Bentonite: No. of Bags From (Contraction of Contraction on property in the second	LICENSE # DRILL METHOD Deteration []Cable Tool []Combination []F Monitor Other Measured Static Water Level Measured Pumping Water Level After Hours at G.P.M. Measuring Pt. (Describe): Which is Ft. []Above []Below Land Surface Casing: []Black Steel []Galv. []PVC Other []Casing Depth DRILL CUTTINGS LOG []Screen (Ft.) Examine cuttings every 20 ft. or at formation changes. Give color, grain size, and type of material. Note cavities, depth to producing zones. Diameter // O SO Brown Storne Composition Composition C
ATER WELL CONTRACTOR'S IGNATURE OMPLETION DATE IZ ISNATURE OMPLETION DATE IZ VELL USE: Public ISNATURE VELL USE: Public ISNATURE Velt Comment: No. of Bags ISNATURE	LICENSE # DRILL METHOD [] Cable Tool [] Combination [] Jet [] Auger Other Monitor Other Measured Static Water Level Measured Pumping Water Level After Hours at G.P.M. Measuring Pt. (Describe): Which is Ft. [] Above [] Below Land Surface Casing: [] Black Steel [] Galv. [] PVC Other [] Casing Depth DRILL CUTTINGS LOG [] Screen (Ft.) Erom To Changes. Give color, grain size, and type of material. Note cavities, depth to producing zones. Diameter // O SO Brcc. v. Sand From C' SO 80 Inve Store Diameter // Company Diameter // Company / Diameter // Company // Diameter // Company //
ATER WELL CONTRACTOR'S IGNATURE OMPLETION DATE IZELL USE: Public. Irrigation 17-524 Domestic. Neat Cement: No. of Bags IO IO	LICENSE # DRILL METHOD (] Cable Tool [] Combination (] Jet [] Auger Other Monitor Other Measured Static Water Level Measured Pumping Water Level After Hours at G.P.M. Measuring Pt. (Describe): Which is Ft. [] Above [] Below Land Surface Casing: [] Black Steel [] Galv. [] PVC Other [] Casing Depth DRILL CUTTINGS LOG [] Screen (Ft.) Examine cuttings every 20 ft. or at formation changes. Give color, grain size, and type of & Depth (Ft.) From To changes. Give color, grain size, and type of material. Note cavities, depth to producing zones. Diameter SCO SCO SCO Diameter SCO SCO Diameter Component is accurate and true.
ATER WELL CONTRACTOR'S IGNATURE OMPLETION DATE IX I9 0 /ELL USE: Public Irrigation 17-524 Domestic Neat Cement: No. of Bags From (Ft.) To (Ft.) Bentonite: No. of Bags From (F	LICENSE # DRILL METHOD Flotary [] Cable Tool [] Combination [] Jet [] Auger Other Monitor Other Measured Static Water Level Measured Pumping Water Level After Hours at G.P.M. Measuring Pt. (Describe): Which is Ft. [] Above [] Below Land Surface Casing: [] Black Steel [] Galv. [] PVC Other [] Casing Depth DRILL CUTTINGS LOG [] Screen (Ft.) Examine cutings every 20 ft. or at formation changes. Give color, grain size, and type of & Depth (Ft.) From To changes. Give color, grain size, and type of material. Note cavilies, depth to producing zones. Diameter // Cosc Brcc. un Social Diameter // Cosc Br

RMIT #202200512117 # 100000829 DID # MW14A	OWNER'S NAME
	COMPLETION DATEFlorida Unique I.D.
t jermit is for multiple wells indicate the number of wells drilled	WELL USE: DEP/Public Irrigation Domestic Monitor X
Indicate remaining wells to be cancelled	HRS Limited62-524Other
*** ATER WELL CONTRACTOR'S (All wells drilled need an individual completion report) * NATURE	DRILL METHOD [] Rotary [] Cable Tool [] Combination [] Jet [X Auger Other
I certify final the information provided in this report is accurate and true.	Measured Static Water Level Measured Pumping Water Level
Crout No. of Bags From (Ft.) To (Ft.)	After Hours at G.P.M. Measuring Pt. (Describe):
eat Cement:	Which isFt. { } Above [] Below Land Surface Casing: [] Black Steel [] Galv. X PVC Other
Bentonite:	[] Open Hole Depth DPILL CUTTINCS LOC
LL LOCATION: Site Address IBM ALESE (County) COLLE	Cuttings every 20 ft, or at formation changes
1l4 of1l4 of SectionTwp: 49S_Rge: 28E	Casing Diameter From To Note cavities, depth to producing zones. & Depth (Ft.) From To <u>Color Grain Size Type of Material</u>
Latitude Longitude	Diameter 4" 0 20 Sand, Rock
DATE STAMP Sketch of well location on property	From
	To
2 With Ave SE	Screened
2 16th Avest	Diameter L / V From / D '
	From <u>70'</u> To <u>70'</u>
3 18th Arc SE	
Official Use Only EMICAL ANALYSIS WHEN REQUIRED	
	Liner [] or Casing []
iron:ppm Sulfate:ppm	Diameter
Chloride: ppm Give distances from septic tank and house	From To
Lab Test [] Field Test Kit Group Type	
{ } Centrifugal [} Jet [] Submersible {] Turbine	
rsepower Capacity G.P.M	Driller's Name: POOD LINCH COM
mp Depth Ft. Intake Depth Ft.	priller's Name: KOGERHUTCHISON
	0
	· · · · · ·
	OWNER'S NAME CITY OF NOLDUS
3 AMIT #2002 040242 Court (Please complete in black ink or type.)	COMPLETION DATEFlorida Unique I.D
termit is for multiple wells indicate the number of wells drilled	WELL USE: DEP/Public Irrigation Domestic Monitor
ndicate remaining wells to be cancelled	HRS Limited62-524 Other
A TER WELL CONTRACTOR'S (All walls drilled need an individual completion report)	DRILL METHOD 🔀 Rotary [] Cable Tool [] Combination
NATURE	[] Jet [] Auger Other
	Measured Static Water Level Measured Pumping Water Level
From (Ft.) To (Ft.)	After Hours at G.P.M. Measuring Pt. (Describe):
sat Cement:	Which is Ft. [] Above [] Below Land Surface Casing: [] Black Steel [] Galv. M PVC Other
Bentonite:	Open Hole Depth DRILL CUTTINGS LOG Examine
LL LOCATION: Site Address 18+ Streat SE (County) Collier	Screen (Ft.) cuttings every 20 ft. or at formation changes.
114 of114 of Section 7	Casing Diameter & Depth (Ft.) From To Note cavities, depth to producing zones. Color + Grain Size + Type of Material
_atitude Longitude	Diameter
DATE STAMP Sketch of well location on property	
	To <u>40</u>
S IGHNAVE SE N	Openhole
	Diameter 9 11 From 40
Official Use Only SISH Ave SE	
	Liner [] or
Iron: ppm Sulfate: ppm	Diameter
Chloride: ppm	From
cab rest [] Field rest kit or other reference points	
Funnp Type] Centrifugal [] Jet [] Submersible [] Turbine	
sepower Capacity G.P.M	
p Depth Ft. Intake Depth Ft.	(print or type) Roger Hutchison

	UWNER'S NAME
JIGNATURE	DRILL METHOD []Rotary []Cable Tool []Combination
COMPLETION DATE 121801	[] Jet NAuger Other/6A
/ELLUSE: Public Irrigation 17-524 Domestic_	
	Monitor Coner
Neat Cement: No. of Bags From (Ft.) To (Ft.)	Measured Pumping Water Level
12010	After Hours at G.P.M.
Bentonite: No. of Bags	Measuring Pt. (Describe):
	Which is Ft. [] Above [] Below Land Surface
WELL LOCATION: County OIT III Otr: Qtr: Sec: O.Z. Twp: Twp: <td< td=""><td>Casing: [] Black Steel [] Galv. [] PVC Other</td></td<>	Casing: [] Black Steel [] Galv. [] PVC Other
	[] Casing Depth DRILL CUTTINGS LOG
DATE STAMP Sketch of well location on property A	[] Screen (Ft.) Examine cuttings every 20 ft. or at formation
	Diameter & Depth (Ft.) From To changes. Give color, grain size, and type of material. Note cavities, depth to producing zones,
R Prop	
En Criden Coste 10	Screencol
Official Use Only	Diamete 4 4
	To 20'
on:ppm Sulfate:ppm	
Chlorides:ppm	Diameter
[] Lab Test [] Field Test Kit Give distances from septic tank and house or	То
'ump Type	
[] Centrifugal [] Jet [] Submersible [] Turbine	I certify that the information provided in this report is accurate and true.
Horsepower Capacity G.P.M	
	Driller's Name:
Thake/Injection Depth Ft.	(print or type) ROGELHOTCHISCOM
Ttake/Injection Depth Ft.	
EELI COMPLETION REPORT (Please complete in black ink or ty (Please complete in black ink or typ PERMIT NUMBER 20112) 63 ATER WELL CONTRACTOR'S .GNATURE	(print or type) ROGER HOTCH SCY pe.) Porm 25-18 Rev. 4/94 Form 25-18 Rev. 4/94 Form 25-18 Rev. 4/94 Form 25-18 Rev. 4/94 LICENSE #
VELL COMPLETION REPORT (Please complete in black ink or ty (Please complete in black ink or ty PERMIT NUMBER 2001/2) 63 ATER WELL CONTRACTOR'S 	(print or type) KOGE HOTCM SOV pe.) Form 25-18 Rev. 4/94 Form 25
EELI COMPLETION REPORT (Please complete in black ink or ty (Please complete in black ink or typ PERMIT NUMBER 20112) 63 ATER WELL CONTRACTOR'S .GNATURE	(print or type) KOGE HOTCM SOV pe.) Form 25-18 Rev. 4/94 Form 25
VELL COMPLETION REPORT (Please complete in black ink or type PERMIT NUMBER ATER WELL CONTRACTOR'S	(print or type) <u>ROGER HOTCM SOV</u> pe.) Form 25-18 Rev. 4/94 Porm 25-18 Rev. 4/94 OWNER'S NAME <u>James Weaks</u> LICENSE # <u>QUOC</u> DRILL METHOD [Glotary [] Cable Tool [] Combination [] Jet [] Auger Other
VELL COMPLETION REPORT (Please complete in black ink or ty (Please complete in black ink or ty PERMIT NUMBER 2001/2) 63 ATER WELL CONTRACTOR'S 	(print or type) KOGE HOTCM SOV pe.) Form 25-18 Rev. 4/94 Form 25-18 Rev. 4/94 OWNER'S NAME
VELL COMPLETION REPORT (Please complete in black ink or type PERMIT NUMBER ATER WELL CONTRACTOR'S	(print or type) KOGE HOTCM SOV (print or type) Form 25-18 Rev. 4/94 Form 25-18 Rev. 4/94 OWNER'S NAME OWNER'S NAME LICENSE # DRILL METHOD [Adotary [] Cable Tool [] Combination [] Jet [] Auger Other Monitor Other Measured Static Water Level Measured Pumping Water Level After Hours at G.P.M.
VELL COMPLETION REPORT (Please complete in black ink or type) PERMIT NUMBER 20112163 ATER WELL CONTRACTOR'S 3	(print or type) <u>ROPE HOTOMSON</u> (print or type) <u>Form 25-18 Rev. 4/94</u> Form 25-18 Rev. 4/94 Form 25-18 Rev. 4/94 OWNER'S NAME <u>COMOS WOOKS</u> LICENSE # <u>QUOC</u> DRILL METHOD [Afflotary [] Cable Tool [] Combination [] Jet [] Auger Other <u>UCC</u> Monitor <u>Other</u> Measured Static Water Level <u>G.P.M.</u> Measuring Pt. (Describe): <u>G.P.M.</u>
VELL COMPLETION REPORT (Please complete in black ink or type PERMIT NUMBER QOIDICIOS ATER WELL CONTRACTOR'S .3NATURE COMPLETION DATE ELL USE: Public Irrigation 17-524 Domestic Neat Cement: No. of Bags From (Ft.) To (Ft.) O HO U	(print or type) <u>ROGENED TOTOM SOV</u>
VELL COMPLETION REPORT (Please complete in black ink or type PERMIT NUMBER QOIDICIOS ATER WELL CONTRACTOR'S .3NATURE COMPLETION DATE ELL USE: Public Irrigation 17-524 Domestic Neat Cement: No. of Bags From (Ft.) To (Ft.) O HO U	(print or type) <u>ROPE HOTCM SOV</u> pe.) pe.) Form 25-18 Rev. 4/94 Form 25-18 Rev. 4/94 OWNER'S NAME <u>January</u> LICENSE # <u>DUCC</u> DRILL METHOD [Glotary {] Cable Tool [] Combination [] Jet [] Auger Other <u>Jucc</u> Monitor Other <u>Jucc</u> Measured Static Water Level <u>G.P.M.</u> Measuring Pt. (Describe): <u>G.P.M.</u> Which is <u>Ft. {] Above [] Below Land Surface</u> Casing: [] Black Steel [] Galv. [] PVC Other <u>Jucc</u>
VELL COMPLETION REPORT (Please complete in black ink or type PERMIT NUMBER ATER WELL CONTRACTOR'S ATER WELL CONTRACTOR'S	(print or type) <u>ROPE HOTCM SOV</u> pe.) pe.) Pe.) Form 25-18 Rev. 4/94 Form 25-18 Rev. 4/94 OWNER'S NAME <u>January</u> [] Cable Tool [] Combination LICENSE # <u>QUOC</u> DRILL METHOD [Polotary [] Cable Tool [] Combination [] Jet [] Auger Other Monitor Other Measured Static Water Level Measured Pumping Water Level Measured Pumping Water Level Measuring Pt. (Describe): Which is Ft. [] Above [] Below Land Surface Casing: [] Black Steel [] Galv. [] PVC Other
VELL COMPLETION REPORT (Please complete in black ink or type PERMIT NUMBER ATER WELL CONTRACTOR'S	(print or type) <u>ROGENED ANDE</u> ype.) Pe.) Pe.) DWNER'S NAME <u>Form 25-18 Rev. 4/94</u> OWNER'S NAME <u>Form 25-18 Rev. 4/94</u> OWNER'S NAME <u>Content of the second se</u>
VELL COMPLETION REPORT (Please complete in black ink or type PERMIT NUMBER ATER WELL CONTRACTOR'S	(print or type) KOCK HOTCANSON pe.) pe.) Pe.) Form 25-18 Rev. 4/94 Form 25-18 Rev. 4/94 OWNER'S NAME OWNER'S NAME LICENSE # DRILL METHOD / Rotary [] Cable Tool [] Combination [] Jet [] Auger Other DRILL METHOD / Rotary [] Cable Tool [] Combination [] Jet [] Auger Other Monitor Monitor Monitor Measured Static Water Level Measured Pumping Water Level After Hours at G.P.M. Measuring Pt. (Describe): Which is Ft. [] Above [] Below Land Surface Casing: [] Black Steel [] Galv. [] PVC Other [] Casing Depth DRILL CUTTINGS LOG [] Screen (Ft.) Examine cuttings every 20 ft. or at formation Diameter Erem Changes. Give color. grain size, and two of
VELL COMPLETION REPORT (Please complete in black ink or type PERMIT NUMBER ATER WELL CONTRACTOR'S	(print or type) Roger Hotton Koll ype.) Form 25-18 Rev. 4/94 Pe.) Form 25-18 Rev. 4/94 OWNER'S NAME
VELL COMPLETION REPORT (Please complete in black ink or type PERMIT NUMBER ATER WELL CONTRACTOR'S	(print or type)
VELL COMPLETION REPORT (Please complete in black ink or type PERMIT NUMBER ATER WELL CONTRACTOR'S	(print or type) KOOR HOTAN KOW Periode Form 25-18 Rev. 4/94 Porm 25-18 Rev. 4/94 Form 25-18 Rev. 4/94 OWNER'S NAME Cames DWNER'S NAME Cames DELLCENSE # Cames DRILL METHOD After I auger Other Other Monitor Other Measured Static Water Level Image: Casing Pt. (Describe): Which is Ft. [] Above [] Below Land Surface Casing: [] Black Steel [] Galv. [] PVC Other Image: Charge Static Order [] Casing Depth Diameter (Ft.) Examine cuttings every 20 ft. or at formation Charges Give coor, grain size, and type of Material. Note cavities, depth to producing zones. Diameter Yes
VELL COMPLETION REPORT (Please complete in black ink or type) PERMIT NUMBER 2012163 ATER WELL CONTRACTOR'S	(print or type)
VELL COMPLETION REPORT (Please complete in black ink or type PERMIT NUMBER 201121031 ATER WELL CONTRACTOR'S	(print or type)
UELL COMPLETION REPORT (Please complete in black ink or type PERMIT NUMBER 201121031 ATER WELL CONTRACTOR'S	(print or type)
VELL COMPLETION REPORT (Please complete in black ink or type PERMIT NUMBER 201121031 ATER WELL CONTRACTOR'S	(print or type)
VELL COMPLETION REPORT (Please complete in black ink or type PERMIT NUMBER 2012/03 ATER WELL CONTRACTOR'S 30 SMATURE 30 COMPLETION DATE 1800 ELL USE: Public INeat Cement: No. of Bags From (Ft.) To (Ft.) 0 Heat Cement: No. of Bags From (Ft.) To (Ft.) 0 USE: County Contractions: County County Collection on property MELL LOCATION: County DATE STAMP Sketch of well location on property Official Use Only Grow Official Use Only Grow CHEMICAL ANALYSIS Grow	(print or type)
VELL COMPLETION REPORT (Please complete in black ink or type PERMIT NUMBER 201203 ATER WELL CONTRACTOR'S 30 SNATURE 30 COMPLETION DATE 18001 ELL USE: Public Intervention 17-524 Domestic 0 Neat Cement: No. of Bags From (Ft.) To (Ft.) 0 USE: Value Velt Location Grade Date Stamp Sketch of well location on property Date Stamp 12 Official Use Only Grade CHEMICAL ANALYSIS ppm Suffate: ppm	(print or type)
VELL COMPLETION REPORT (Please complete in black ink or type PERMIT NUMBER ATER WELL CONTRACTOR'S .3NATURE COMPLETION DATE Date report Inter well contractor's .3NATURE COMPLETION DATE Date report Inter well contractor's .3NATURE COMPLETION DATE Date report Intervention 17-524 Domestic Inveat Cement: No. of Bags From (Ft.) To (Ft.) Intervention County Collectory Date stamp Sketch of well location on property Note that the stamp Colden bate Official Use Only CHEMICAL ANALYSIS n: ppm Sulfate: ppm Chemical Analysis Ppm Chemical I blield Test Kit	(print or type) KOGE HOTCM KOM
VELL COMPLETION REPORT (Please complete in black ink or type PERMIT NUMBER VIIIOGS ATER WELL CONTRACTOR'S JATER WELL CONTRACTOR'S JATER WELL CONTRACTOR'S JATER WELL CONTRACTOR'S SNATURE VIIION DATE COMPLETION DATE VIIION COMPLETION DATE VIIION Stetch of Well USE Public IL USE: Public IL USE: Public Invest Cement: No. of Bags From (Ft.) To (Ft.) To (Ft.) entonite: No. of Bags From (Ft.) To (Ft.) Official Use Only County Official Use Only Sketch of well location on property Official Use Only Graden Code CHEMICAL ANALYSIS Graden Code n: ppm Sulfate: ppm CHEMICAL ANALYSIS Graden Code n: ppm Sulfate: ppm Give distances (on pagent, task and house or light)	(print or type)
VELL COMPLETION REPORT (Please complete in black ink or type PERMIT NUMBER CONTRACTORS ATER WELL CONTRACTORS JATER WELL CONTRACTORS JATER WELL CONTRACTORS JATER WELL CONTRACTORS COMPLETION DATE Jate of 180 01 COMPLETION DATE Jate of 180 01 Veat Cement: No. of Bags From (Ft.) To (Ft.) Intermediation on property Stetch of well location on property & WELL LOCATION: County Coll 100 WELL LOCATION: County Coll 00 Official Use Only Colden Code Official Use Only Gree distances from segnt: tank and house or other reference points Official Use Only Colden Code CHEMICAL ANALYSIS Rest [] Field Test Kit mp Type Give distances from segnt: tank and house or other reference points	(print or type) KOGE HOTCM KOM
VELL COMPLETION REPORT (Please complete in black ink or type PERMIT NUMBER OUTO 12 G3 ATER WELL CONTRACTORS ATER WELL CONTRACTORS SNATURE Omestic COMPLETION DATE Omestic ILL USE: Public Irrigation 17-524 Domestic INeat Cement: No. of Bags From (Ft.) To (Ft.) To (Ft.) Intermediate Complete In black ink or type Intermediate Complete In black ink or type Weat Cement: No. of Bags From (Ft.) To (Ft.) Intermediate Comment: No. of Bags From (Ft.) To (Ft.) Intermediate Complete In black Ink or type On the state Complete In black Ink or type Weill LOCATION: County County Intermediate Complete Intermediate Complete In black Ink or type Intermediate Complete Intermediate Intermediate Complete Intermediate Complete Interm	(print or type)
VELL COMPLETION REPORT (Please complete in black ink or type PERMIT NUMBER 201121031 ATER WELL CONTRACTOR'S	(print or type) Koger Hottom Kord Pee.) Form 25-18 Rev. 4/94 Pee.) Form 25-18 Rev. 4/94 OWNER'S NAME
VELL COMPLETION REPORT (Please complete in black ink or type PERMIT NUMBER OUTO 12 G3 ATER WELL CONTRACTORS ATER WELL CONTRACTORS SNATURE Omestic COMPLETION DATE Omestic ILL USE: Public Irrigation 17-524 Domestic INeat Cement: No. of Bags From (Ft.) To (Ft.) To (Ft.) Intermediate Complete In black ink or type Intermediate Complete In black ink or type Weat Cement: No. of Bags From (Ft.) To (Ft.) Intermediate Comment: No. of Bags From (Ft.) To (Ft.) Intermediate Complete In black Ink or type On the state Complete In black Ink or type Weill LOCATION: County County Intermediate Complete Intermediate Complete In black Ink or type Intermediate Complete Intermediate Intermediate Complete Intermediate Complete Interm	(print or type)

	Wuge -								- Kanger		
RMIT # XX	<u>2040573</u> www.#	IDC	<u>04082</u> 6m	# <u>~~~~</u>		COMPLETION DATE Florida Unique I.D WELL USE: DEP/Public Irrigation Domestic					
permit is for m	ultiple wells, indica	te the	number of we	lls drilled <u>1</u>	- V						
	ng wells to be canc				~				d 62-524		
ATER WELL	CONTRACTOR'S	>	┣		D	HILL METHOD] Cable Tool [
	CONTRACTOR'S	<u></u>	icense # <u></u>	1406	- г.	1			Auger Other		
I certify that the in	formation provided in	this rep	port is accurate	and tru .					Measured Pumping ring Pt. (Describe):		
irout	No. of Bags		From (Ft.)	To (Ft.)		Which is Ft. [· · · · · · · · · · · · · · · · · · ·	
Neat Cement:			<u> </u>						NPVC Other _		
Bentonite:] Open Hote		oth	DRILL CUTTING	SLOG Examine	
						X Screen	(Fi	l.)	cuttings every 20 ft. o Note cavities, depth to	r at formation char	iges.
	N: County CO	<u>Il re</u>	<u> </u>	DOF		Casing Diameter & Depth (Ft.)	From	То	Color Grain Size	Type of Mater	rial
1/4 of	1/4 of Section	5 <u>5</u> T	wp: <u>465</u>	Rge: XDC		Diameter	\circ	りう	Sand,		
DATES	STAMP	Sketch	of well location o	n property		From () ^t					
	·	S 1	of well location o	_ ^		то <u>10</u>					
		graaboo Breef				Screened					
		କ୍ଷା				Diameter <u>U</u> "					
		3	18th Abe N	EX		From 101 To 201					
		2-			H				•···•••		{
·	Use Only	ង្កា			┢						
- E	Sulfate:ppm	ä				Liner [] or Casing []					
Chlorides:			16th			Diameter			<u> </u>		
,	· ·				-	From To					
Púmp Type] Field Test Kit	Give dist or other I	ances from septic t reference points	ank and house	-						
[] Centrifugal	[]Jet]]Sub	mersil	ble []Tur		⊢						
srsepower	Capacity	/ <u> </u>	G.P.	И	Ľ	Driller's Name:	$\overline{\rho}$	L	11.1-1-1	P	
(Imp Depth	Ft. inta	ake De	pth	_ Ft.		print or type)	<u>_Ke</u>	ger	Hutchic	\mathcal{O}	
								0		•	
										· ··· ··· ····	•
	PLETION REPO	707		in the state into a show				JA M	les Despe	xt Tr	
						DWINER SINAW			Florida U		
[)2040573 **				- v				Irrigation		.
	nultiple wells, indica			ells drilled _/_	- *	Monitor	/- ubik	- DG Limit	ingalon		
	ing wells to be can	celled			ſ			no Linia ntany - I	ed 62-524] Cable Tool [Utner	
	CONTRACTOR'S	\bigcirc	license #(Viala	-		[]Je] Auger Other	[Combination	
	nformation provided in		license #(- r	Measured Static W			Measured Pumpin	a Water Level	
									uring Pt. (Describe):		
Grout	No. of Bags		From (Ft.)	To (Ft.)		Which is Ft.					
Neat Cement:	_				L	Casing: [] Black Steel [] Galv. [XPVC Other					
Bentonite:			· ·		İ	XIOpen Hole		pth t.)	DRILL CUTTING		
	DN: County <u>CC</u>			<u></u>	ŀ	Casing Diameter	<u></u>	1	cuttings every 20 ft. o Note cavities, depth		
1/4 of	1/4 of Section	33	TWD: UBS	Rge: 20E		& Depth (Ft.)	From	То		Type of Mate	rial
	STAMP		n of well location (Diameter <u>4</u> From O	$ \mathcal{O} $	90	Sand	Kock	
UNIE			2^{H}	hippeny A		то <u>48'</u>	 				
\$.]			£		. k	Pennel	 	+			
) .		181			、 ľ	Diameter 84		+			
		9		2	5	From <u>48'</u> To <u>87'</u>				····	
		102	inthin -	IT OF		To <u>87</u>					
	Use Only	elengrange	18th Ave	NGW							
	SIS WHEN REQUIRED	S S		ſ		Liner [] or	ļ	L			
	Sulfate: ppm					Casing [] Diameter			<u> </u>		
·	ppm	F	16th			From		╆	 		
1] Field Test Kit	Giverdi	tances from septic	tank and house		То		+	<u> </u>		
amp Type		or other	reference points		ŀ	<u> </u>	<u> </u>	<u> </u>			
[] Centrifugal	[]Jet []Sul	bmersi	ible []Tur	bine M	ľ			1			
Drsepower	Capacit	y ake Di	G.P. epth	M Ft. 10-410(2) Rev. 6/95	Ē	Driller's Name:	Ro	<u></u>	-H-t-h	repm	لــــــ
	• • • • • • • • • • • • • • • •		Form di	10-410(2) Rev 6/05	((print or type)	CO	-XX	DUTCH	INCOL	

If _emrit is for multiple wells indicate the number of wells drilled	F 3MIT #2020-0-10-1 3 # 10CCOUCIAS DID #MW21A	OWNER'S NAME WERE WALLED CITY OF Naple
Hels Linited		COMPLETION DATE Florida Unique I.D
ITER NULL GENERACEOR JA with solutions in the hard multiple in general is accurate and two intermediates and the intermedia	-	
E NATURE Lister of Subsciences provide in the roof is address and functions rout No. of Bags From (FL) To (FL) rout No. of Bags From rout Sub rout Sub rout rout No. of Bags From rout Sub rout Sub rout Sub rout rout No. of Bags From rout Sub rout Sub rout Sub rout Sub rout rout No. of Bags </td <td></td> <td></td>		
Iout No. of Bays From (F1) To (F1) Jad Cernont:		
Ioud No. of Bags Pom (PL) To (PL) Jad Connect: Bencrotics:	l certurat ine information provided in this report is accurate and true.	
	rout No. of Bags From (Ft.) To (Ft.)	
Borionic: It do Carton. Site Address GA HUC ADE (County) College It do Carton. Site Address GA HUC ADE (County) College It do Carton. Site Address GA HUC ADE (County) College It do Carton. Site Address GA HUC ADE (County) College It do Carton. Site Address GA HUC ADE (County) College It do Carton. Site Address GA HUC ADE (County) College It do Carton. Site Address GA HUC ADE (County) College It do Carton. Site Address GA HUC ADE (County) College It do Carton. Site Address GA HUC ADE (County) College It do Carton. Site Address GA HUC ADE (County) College It do Carton. Site Address GA HUC ADE (County) College It do Carton. Site Address GA HUC ADE (County) College It do Carton. Site Address GA HUC ADE (County) College Indicate Int and States Int and States Int address Huc Address	and Comment:	
ILLUCATION: Site Address 100M The LUE: [Comp) Cittler Composition Co		
IN of		[] Open Hole Depth DRILL CUTTINGS LOG Examine
Introde	V. LL LOCATION: Site Address Rand Ave NE (County) Coller	Creen (Ft.) cuttings every 20 ft. or at formation changes.
Latitude	114 of114 of Section <u>29</u> Twp: <u>485</u> Rge: <u>28</u> E	
DATE STAMP Impact of wells consistence from repering the formation of prepring the formation of the forma		
Official Use Ony Image: Additional of the control	DATE STAMP Sketch of well location on property	From O
Official Use Ony Image: Additional of the control	1 32rai Ale NEO	To
Official Use Ony Official Use Ony Indicat. ANALYSIS WHEN NECURED Owned states () Ped Strest () Indicates () Ped Test () Owned states () Ped Test () I Lot Ret () Ped Test () Owned states () Ped Test () I Lot Ret () Ped Test () Owned states () Ped Test () I Lot Ret () Ped Test () Owned states () Ped Test () I Denning () Owned states () Ped Test () I Denning () Owned states () Ped Test () I Denning () Owned states () Ped Test () I Denning () Owned states () Ped Test () I Denning () Owned states () Ped Test () I Denning () Owned states () Ped Test () I Denning () Denning () I Denning ()		Screened
Ottoat Use Ony Image AnALXYSIS WHEN RECURRED Image AnALXYSIS WHEN RECURRED Open Auch Mage Inter T par Switter open for intermediations from spotio tark and hoses Inter T part Set Test Kit Image Analysis Inter T part Set Test Kit Image Analysis I Controlling I () Joe Capability G.F.M.		Diameter 411
Official Use Only Michael Analy Yes WHEN RECURED More and the second		
TRACL ANALYSS WHEN REQUIRED TO		
TRACL ANALYSS WHEN REQUIRED TO		
Carefing 1 C		Liner [] or
Construction provided in this report is accurate and true Construction provided in this report is accurate and true		
Lab Test 1 Pield Test Kit Committype Comathis acroscale		
Purpe Type I. Jetter (1) Submeable (L3) Purpe Type Capetrix G.P.M. appower Capetrix G.P.M. Depth PL Indice's Name: WELL COMPLETION REPORT (Please complete in black ink or type.) OWNEF'S NAME (1440 CM CASE) (Crocurule "SERMIT #GOOd(H00/H; %C#(C04(072H; bis94; muc 218)) OWNEF'S NAME (1440 CM CASE) (Crocurule f permit is for multiple wells, indicate the number of wells drilled Monitor Indicate remaining wells to be cancelled Monitor WATER WELL CONTRAPTORYS License # ALCOC SIGNATURE Signature Indicate remaining wells to be cancelled Monitor Matter Level I Addres Indicate remaining wells to be cancelled Monitor Indicate remaininitie:	Give distances from septic tank and house	
seponer	Pump Type	
we pepth Pt Intake Depth Pt well COMPLETION REPORT (Please complete in black link or type.) OWNER'S NAME CITUDE NOTED SOLUTION COMPLETION DATE Florida Unique I.D. ************************************] Centrifugal [] Jet [] Submersible [] Turbine	
WELL COMPLETION REPORT (Please complete in black ink or type.) OWNERTS NAME (14 UP NOUPLS) (Counties:	n sepower Capacity G.P.M	
WELL COMPLETION REPORT (Please complete in black ink or type.) OWNERTS NAME (14 UP NOUPLS) (Counties:	المعالم المعالم المعالي المعالم	(print or type)COGER HUTCO SOT
MATER WELL CONTRACTOR'S License #		WELL USE: DEP/Public Irrigation Domestic
SIGNATURE	Indicate remaining wells to be cancelled	
Sider Or Net:	WATER WELL CONTRACTOR'S	
Grout No. of Bags From (Ft.) To (Ft.) Neat Cement:	SIGNATURE	
Grout No. of Bags From (Ft.) To (Ft.) Neat Cement:	I certify that the information provided in this report is accurate and tru .	
Neat Cement:	Grout No. of Bags From (Et.) To (Et.)	
Index Gennent Bentonite: WELL LOCATION: County		
Bentonite: [] Screen (Ft.) outlings every 20 ft. or at formation changes. Note cavities, depth to producing zones. MELL LOCATION: County		
WELL LOCATION: CountyCONTER Control of the producing zones. 1/4 of1/4 of Section 29 Twp: 485_Rge: 2005 DATE STAMP Sketch of well location on property Å	Bentonite:	[] Screen (Ft.) cuttings every 20 ft. or at formation changes.
1/4 of	WELL LOCATION: County COllier	Casing Diameter From To Note cavities, depth to producing zones.
DATE STAMP Sketch of well location on property Å Official Use Only Sketch of well location on property Å Official Use Only Sketch of well location on property Å Official Use Only Sketch of well location on property Å Official Use Only Sketch of well location on property Å Official Use Only Sketch of well location on property Å CHEMICAL ANALYSIS WHEN REQUIRED School Automatic NES Iron:ppm Sulfate:ppm [] Lab Test [] Field Test Kit Give distances from seplic tank and house or other reference points [] Centrifugal [] Jet [] Submersible [] Turbine Turbine Horsepower Capacity	1/4 of 1/4 of Section 29 Twp: 495 Rge: 20E	& Depth (Ft.)
Official Use Only Diameter Official Use Only CHEMICAL ANALYSIS WHEN REQUIRED Diameter Official Use Only Iron:ppm Sulfate:ppm Diameter Official Use Only Chlorides:ppm Diameter Official Use Only [] Lab Test [] Field Test Kit Give distances from septic tank and house or other reference points [] Centrifugal [] Jet [] Submersible [] Turbine Horsepower Capacity		From Diameter 4n Scund, Kock
Official Use Only Diameter Oligitation CHEMICAL ANALYSIS WHEN REQUIRED Diameter Oligitation Iron:ppm Sulfate:ppm Chlorides:ppm Chive distances from septic tank and house [] Lab Test [] Field Test Kit Give distances from septic tank and house [] Centrifugal [] Jet [] Submersible [] Turbine Horsepower Capacity		To_ <u>53</u>
Official Use Only CHEMICAL ANALYSIS WHEN REQUIRED Iron:ppm Sulfate:ppm Chlorides:ppm [] Lab Test [] Field Test Kit Pump Type [] Centrifugal [] Jet [] Submersible [] Turbine Horsepower Capacity	1 Dand ALL NEAD	
Official Use Only CHEMICAL ANALYSIS WHEN REQUIRED Iron:ppm Sulfate:ppm Chlorides:ppm [] Lab Test [] Field Test Kit Pump Type [] Centrifugal [] Jet [] Submersible [] Turbine Horsepower C.P.M.		Chenney
Official Use Only CHEMICAL ANALYSIS WHEN REQUIRED Iron:ppm Sulfate:ppm Chlorides:ppm [] Lab Test [] Field Test Kit Pump Type [] Centrifugal [] Jet [] Submersible [] Turbine Horsepower Capacity		From 53
iron:ppm Sulfate:ppm Chlorides:ppm Give distances from seplic tank and house or other reference points [] Lab Test [] Field Test Kit Give distances from seplic tank and house or other reference points [] Centrifugal [] Jet [] Submersible [] Turbine Horsepower Capacity		
iron:ppm Sulfate:ppm Chlorides:ppm Give distances from seplic tank and house or other reference points [] Lab Test [] Field Test Kit Give distances from seplic tank and house or other reference points [] Centrifugal [] Jet [] Submersible [] Turbine Horsepower Capacity	A .	
iron:ppm Sulfate:ppm Chlorides:ppm Give distances from seplic tank and house or other reference points [] Lab Test [] Field Test Kit Give distances from seplic tank and house or other reference points [] Centrifugal [] Jet [] Submersible [] Turbine Horsepower Capacity		
Chlorides:ppm ppm [] Lab Test [] Field Test Kit Give distances from sepic tank and house or other reference points [] Centrifugal [] Jet [] Submersible [] Turbine Horsepower Capacity	LIND ANTALISIS WHEN HENDINED & THAVE NE	
Chlondes:ppm []Lab Test [] Field Test Kit Pump Type []Centrifugal []Jet []Submersible []Turbine Horsepower Capacity G,P.M.		Diameter
Pump Type or other reference points [] Centrifugal [] Jet [] Submersible [] Turbine Horsepower Capacity		From
[] Centrifugal [] Jet [] Submersible [] Turbine		
Horsepower Capacity G.P.M.		
Pump Depth Ft. intake Depth Ft. Ft. Ft. Ft. Ft. [print or type] Copy Hutchison	[] Centrifugal [] Jet [] Submersible [] Turbine	
Form 41.10-410(2) Rev. 6/95 (Print or type) (OCAL HUTCH 11301)	Pump Dopth Et Intoko Danth Et	Drillada Nama:
		biners Name. Cooper 11:4chiem

ELL COMPLET	<i>UT</i> XYY ^{Q00} #1LX <i>CC</i>		ASA				Contration 1 days from the second	
	e wells indicate the n		· · · · · · · · · · · · · · · · · · ·			Irri	Florida Uniqu	e 1.D Monitor
dicate remaining we	ells to be cancelled	<i>D</i>		HR	S Limited	62	-524 Othe	WOIIIOI
ATER WELL CON	ERACTOR'S (All wells di	rilled need an individual co	ompletion report)				Cable Tool [
GNATURE	that the information provi	License #	# OUTUR				_	ther
				Measured Static			<u> </u>	ping Water Level
Grout	No. of Bags	From (Ft.)	To (Ft.)					
Veat Cement:							elow Land Surface	
Bentonite:				[] Open Hole		pth	<u> </u>	
ELL LOCATION: S	ite Address and A	LE EOPERATICO	unty) Coller	Screen		t.)	DRILL CUTTIN cuttings every 20 ft	
114 of114	of Section 5	Twp: 495 Rge	28E	Casing Diameter & Depth (Ft.)	From	То		or at formation change to producing zones.
atitude	Long	gitude	·	Diameter	0	20	Sand	Size _ Type of Ma
DATE STA	AMP Skel	tch of well location on pr	roperty	From				
	1	Dad Buy	2 1 154	To				
	2	Wand Aut	<u>ne</u>	Screena	<u>)</u>			
	2			Diameter Con From	•			
	9			To <u>201</u>	-	<u> </u>		
	2	þ						
Official Use HEMICAL ANALYSIS W		Gadenba	terd	Liner [] or		<u> </u>		
n: ppm Sul		1		Casing []				
ntoride: ppm ppm	phu	1		Diameter From			<u> </u>	
]Lab Test []F		e distances from septic ta ther reference points	ank and house	То				
туре		the reference points						
] Centrifugal [] Jet [] Submersible	e [] Turbine						
orsepower		G.P.M		Driller's Name:	17-	~ <i>e</i>	Lindal	12000
mp Depth	Ft. Intake Depth.	Et.			- V 0	acr		NACKI
VELL COMPL	ETION REPOR	77 (Please complete	in black ink or type.)		Lit	0 40	FNaf	
		17 (Please complete	in black ink or type.) $1000000000000000000000000000000000000$	OWNER'S NAME COMPLETION DA WELL USE: DEF	 ATE Public	0 प्ट	F NCE Florida U	nique I.D Domestic
PERMIT # 2002	. ETION REPOR	17 (Please complete <u>PCC()40721</u> DID the number of we	in black ink or type.) $1000000000000000000000000000000000000$	OWNER'S NAME COMPLETION DA WELL USE: DEF Monitor	 ATE /Public HRS	U U Limited	F NCE Florida U Irrigation 62-524	nique I.D Domestic Other
PERMIT # 2006 f permit is for mul ndicate remaining WATER WELL CO	ETION REPOR	T (Please complete <u>CC()40721</u> DID the number of we lied	in black ink or type.) #MW23 B ells drilled	OWNER'S NAME COMPLETION DA WELL USE: DEF Monitor A DRILL METHOD	ATE /Public HRS [XRotar	Limited	F NCE Florida U Irrigation Gable Tool [nique I.D Domestic Other
VELL COMPL PERMIT # 2006 f permit is for mul ndicate remaining WATER WELL CO SIGNATURE	ETION REPOR	T (Please complete <u>CC()40</u> 721 the number of we lied	in black ink or type.) #MW23B ells drilled 1	OWNER'S NAME COMPLETION DA WELL USE: DEF Monitor DRILL METHOD	 Public HRS [) Jet	<u>Ч</u> Limited у []	F Norf Florida U Irrigation 62-524 Cable Tool [Auger Other	nique I.D Domestic Other] Combination
VELL COMPL PERMIT # 2006 f permit is for mul indicate remaining WATER WELL CO SIGNATURE	ETION REPOR WP#11 tiple wells, indicate g wells to be cancel	T (Please complete <u>CC()40</u> 721 the number of we lied	in black ink or type.) #MW23B ells drilled 1	OWNER'S NAME COMPLETION DA WELL USE: DEF Monitor DRILL METHOD	ATE Public HRS []Jet rer Level _	U Limited y []	F Naf Florida U Irrigation 62-524 Cable Tool { Auger Other Measured Pumping	nique I.D Domestic Other] Combination
VELL COMPL PERMIT # 2006 f permit is for mul ndicate remaining WATER WELL CO SIGNATURE	ETION REPOR	T (Please complete <u>CC()40</u> 721 the number of we lied	in black ink or type.) ##W23 B ells drilled ells drilled ells drilled	OWNER'S NAME COMPLETION DA WELL USE: DEF Monitor DRILL METHOD	ATE /Public HRS //Rotar []Jet er Level _ G.P.M.	Limited y [] Measurin	F Norf Florida U Irrigation 62-524 Cable Tool { Auger Other Measured Pumping g Pt. (Describe):	nique I.D Domestic Other Combination
VELL COMPL PERMIT # 2006 f permit is for mul ndicate remaining NATER WELL CO SIGNATURE I certify that the info	ETION REPOR	T (Please complete <u>C()40</u> [2] DID the number of we lied Llicense # nis report is accurate	in black ink or type.) ##W23 B ells drilled ells drilled ells drilled	OWNER'S NAME COMPLETION DA WELL USE: DEF Monitor DA DRILL METHOD Measured Static Wat AfterHours at Which isFt. { Casing: [] Black St	ATE Public HRS []Jet []Jet er Level]Above [Limited y [] Measurin [] Below	F Norf Florida U Irrigation 62-524 Cable Tool { Auger Other Measured Pumping g Pt. (Describe): v Land Surface	nique I.D Domestic Other] Combination
VELL COMPL PERMIT # 2006 f permit is for mul ndicate remaining WATER WELL CO SIGNATURE I certify that the info Grout	ETION REPOR	T (Please complete <u>C()40</u> [2] DID the number of we lied Llicense # nis report is accurate	in black ink or type.) ##W23 B ells drilled ells drilled ells drilled	OWNER'S NAME COMPLETION DA WELL USE: DEF Monitor DA DRILL METHOD Measured Static Wat AfterHours at Which isFt. { Casing: [] Black Static Val	ATE /Public /Public HRS /NRotar []Jet er Level G.P.M.]Above [eei []G Depth	Limited y [] Measurin [] Below ialv. []	F VC CUTTINGS	nique I.D Domestic Other Combination Water Level S LOG Examine
VELL COMPL PERMIT # 2006 f permit is for mul ndicate remaining WATER WELL CO SIGNATURE certify that the info Grout Neat Cement: Bentonite:	ETION REPOR WUP # 11 Itiple wells, indicate g wells to be cancel ONTRACTOR'S Intraction provided in the No. of Bags	T (Please complete <u>CC()40</u> [21] DID the number of we lied 	in black ink or type.) ##W23 B ells drilled ells drilled ells drilled	OWNER'S NAME COMPLETION DA WELL USE: DEF Monitor DRILL METHOD Measured Static Wat AfterHours at Which isFt. { Casing: []Black St () Open Hole [] Screen	ATE Public Public HRS VRotar [] Jet er Level _ G.P.M.] Above [Beei [] G Depth (Ft.)	Limited y [] Measurin [] Below ialv. {}	F VC CUTTINGS	nique I.D Domestic Other] Combination Water Level Water Level S LOG Examine or at formation changes
VELL COMPL PERMIT # 2006 f permit is for mul ndicate remaining WATER WELL CO SIGNATURE certify that the info Grout Neat Cement: Bentonite: WELL LOCATION	ETION REPOR	T (Please complete <u>PCC()40[71</u> DID the number of we lied 	in black ink or type.) #MW23 B ells drilled and tru . To (Ft.)	OWNER'S NAME COMPLETION DA WELL USE: DEF Monitor DA DRILL METHOD Measured Static Wat After Hours at Which is Ft. { Casing: [] Black St [] Screen Casing Diameter & Depth (Ft.)	ATE /Public HRS /Rotar []Jet er Level G.P.M.]Above eei []G Depth (Ft.)	Limited y [] Measurin [] Below ialv. ()	Florida U Irrigation 62-524 Cable Tool [Auger Other Measured Pumping Ig Pt. (Describe): V Land Surface JPVC Other DRUL CUTTING: uttings every 20 ft. c lote cavities, depth t Color Grain Size	nique I.D Domestic Other] Combination J Water Level S LOG Examine or at formation change o producing zones. J Type of Material
VELL COMPL PERMIT # 2002 f permit is for mul ndicate remaining NATER WELL CO SIGNATURE certify that the info Grout Neat Cement: Bentonite: WELL LOCATION	ETION REPOR	T (Please complete C()40/21 DID the number of we lied 	in black ink or type.) #MW23 B ells drilled and tru . To (Ft.) Rge: 28E	OWNER'S NAME COMPLETION DA WELL USE: DEF Monitor DA DRILL METHOD Measured Static Wat AfterHours at Which isFt. { Casing:] Black St [] Screen Casing Diameter & Depth (Ft.) Diameter 4 1	ATE Public Public HRS VRotar [] Jet er Level _ G.P.M.] Above [Beei [] G Depth (Ft.)	Limited y [] Measurin [] Below ialv. ()	F Var Florida U Irrigation 62-524 Cable Tool [Auger Other Measured Pumping g Pt. (Describe): v Land Surface JPVC Other PRILL CUTTING: uttings every 20 ft. c lote cavities, depth t	nique I.D Domestic Other] Combination J Water Level S LOG Examine or at formation changes o producing zones. J Type of Material
VELL COMPL PERMIT # 2002 f permit is for mul ndicate remaining NATER WELL CO SIGNATURE certify that the info Grout Neat Cement: Bentonite:	ETION REPOR	T (Please complete <u>PCC()40[71</u> DID the number of we lied 	in black ink or type.) #MW23 B ells drilled and tru . To (Ft.) Rge: 28E	OWNER'S NAME COMPLETION DA WELL USE: DEF Monitor D DRILL METHOD Measured Static Wat AfterHours at Which isFt. { Casing:] Black St X Open Hole [] Screen Casing Diameter & Depth (Ft.) DiameterH From	ATE Public Public HRS VRotar [] Jet er Level _ G.P.M.] Above [Beei [] G Depth (Ft.)	Limited y [] Measurin [] Below ialv. ()	Florida U Irrigation 62-524 Cable Tool [Auger Other Measured Pumping Ig Pt. (Describe): V Land Surface JPVC Other DRUL CUTTING: uttings every 20 ft. c lote cavities, depth t Color Grain Size	nique I.D Domestic Other] Combination J Water Level S LOG Examine or at formation changes o producing zones. J Type of Material
VELL COMPL PERMIT # 2002 f permit is for mul ndicate remaining NATER WELL CO SIGNATURE I certify that the info Grout Neat Cement: Bentonite: WELL LOCATION	ETION REPOR	T (Please complete C()40/21 DID the number of we lied 	in black ink or type.) #MW23 B ells drilled and tru . To (Ft.) Rge: 28E	OWNER'S NAME COMPLETION DA WELL USE: DEF Monitor DRILL METHOD Measured Static Wat AfterHours at Which isFt. { Casing:] Black St M Open Hole [] Screen Casing Diameter & Depth (Ft.) Diameter L M FromT	ATE Public Public HRS VRotar [] Jet er Level _ G.P.M.] Above [Beei [] G Depth (Ft.)	Limited y [] Measurin [] Below ialv. ()	Florida U Irrigation 62-524 Cable Tool [Auger Other Measured Pumping Ig Pt. (Describe): V Land Surface JPVC Other DRUL CUTTING: uttings every 20 ft. c lote cavities, depth t Color Grain Size	nique I.D Domestic Other] Combination J Water Level S LOG Examine or at formation changes o producing zones. J Type of Material
VELL COMPL PERMIT # 2002 f permit is for mul ndicate remaining NATER WELL CO SIGNATURE certify that the info Grout Neat Cement: Bentonite: WELL LOCATION	ETION REPOR	T (Please complete C()40/21 DID the number of we lied 	in black ink or type.) #MW23 B ells drilled and tru . To (Ft.) Rge: 28E	OWNER'S NAME COMPLETION DA WELL USE: DEF Monitor DRILL METHOD Measured Static Wat AfterHours at Which isFt. { Casing: [] Black Static XI Open Hole [] Screen Casing Diameter & Depth (Ft.) Diameter L/1 FromToToTo	ATE Public Public HRS VRotar [] Jet er Level _ G.P.M.] Above [Beei [] G Depth (Ft.)	Limited y [] Measurin [] Below ialv. ()	Florida U Irrigation 62-524 Cable Tool [Auger Other Measured Pumping Ig Pt. (Describe): V Land Surface JPVC Other ORLL CUTTING: uttings every 20 ft. c lote cavities, depth t Color Grain Size	nique I.D Domestic Other] Combination J Water Level S LOG Examine or at formation changes o producing zones. J Type of Material
VELL COMPL PERMIT # 2002 f permit is for mul ndicate remaining NATER WELL CO SIGNATURE certify that the info Grout Neat Cement: Bentonite: WELL LOCATION	ETION REPOR	IT (Please complete DCC()40/21Dip the number of well lied	in black ink or type.) #MW23 B eills drilled and tru . To (Ft.) Rge: 28 E on property Å	OWNER'S NAME COMPLETION D WELL USE: DEF Monitor DRILL METHOD Measured Static Wat AfterHours at Which isFt. { Casing:] Black Static Microsoft Open Hole [] Screen Casing Diameter & Depth (Ft.) Diameter Liff FromT OPEN CLE Diameter Bit FromT	ATE Public Public HRS VRotar [] Jet er Level _ G.P.M.] Above [Beei [] G Depth (Ft.)	Limited y [] Measurin [] Below ialv. ()	Florida U Irrigation 62-524 Cable Tool [Auger Other Measured Pumping Ig Pt. (Describe): V Land Surface JPVC Other ORLL CUTTING: uttings every 20 ft. c lote cavities, depth t Color Grain Size	nique I.D Domestic Other] Combination J Water Level S LOG Examine or at formation changes o producing zones. J Type of Material
VELL COMPL PERMIT # 2002 f permit is for multiplicate remaining indicate remaining WATER WELL CO SIGNATURE I certify that the info Grout Neat Cement: Bentonite: WELL LOCATION1/4 of	ETION REPOR	T (Please complete C()40/21 DID the number of we lied 	in black ink or type.) #MW23 B eills drilled and tru . To (Ft.) Rge: 28 E on property Å	OWNER'S NAME COMPLETION DA WELL USE: DEF Monitor DRILL METHOD Measured Static Wat AfterHours at Which isFt. { Casing:] Black St M Open Hole [] Screen Casing Diameter & Depth (Ft.) Diameter L M FromT	ATE Public Public HRS VRotar [] Jet er Level _ G.P.M.] Above [Beei [] G Depth (Ft.)	Limited y [] Measurin [] Below ialv. ()	Florida U Irrigation 62-524 Cable Tool [Auger Other Measured Pumping Ig Pt. (Describe): V Land Surface JPVC Other ORLL CUTTING: uttings every 20 ft. c lote cavities, depth t Color Grain Size	nique I.D Domestic Other] Combination J Water Level S LOG Examine or at formation changes o producing zones. J Type of Material
WELL COMPL PERMIT # 2002 If permit is for multiplicate remaining Indicate remaining WATER WELL CO SIGNATURE I certify that the info Grout Neat Cement: Bentonite: WELL LOCATION1/4 of	ETION REPOR	IT (Please complete DCC()40/21Dip the number of well lied	in black ink or type.) #MW23 B eills drilled and tru . To (Ft.) Rge: 28 E on property Å	OWNER'S NAME COMPLETION D WELL USE: DEF Monitor DRILL METHOD Measured Static Wat AfterHours at Which isFt. { Casing:] Black Static Microsoft Open Hole [] Screen Casing Diameter & Depth (Ft.) Diameter Liff FromT OPEN CLE Diameter Bit FromT	ATE Public Public HRS VRotar [] Jet er Level _ G.P.M.] Above [Beei [] G Depth (Ft.)	Limited y [] Measurin [] Below ialv. ()	Florida U Irrigation 62-524 Cable Tool [Auger Other Measured Pumping Ig Pt. (Describe): V Land Surface JPVC Other ORLL CUTTING: uttings every 20 ft. c lote cavities, depth t Color Grain Size	nique I.D Domestic Other] Combination J Water Level S LOG Examine or at formation changes o producing zones. J Type of Material
WELL COMPL PERMIT # 2006 If permit is for multi indicate remaining WATER WELL CO SIGNATURE	ETION REPOR	T (Please complete <u>PC()40/ZI</u> DID the number of we lied 	in black ink or type.) #MW23 B eills drilled and tru . To (Ft.) Rge: 28 E on property Å	OWNER'S NAME COMPLETION D WELL USE: DEF Monitor DRILL METHOD Measured Static Wat AfterHours at Which isFt. { Casing:] Black Static Which isFt. { Casing:] Black Static Mi Open Hole [] Screen Casing Diameter & Depth (Ft.) Diameter LI FromT ToT Diameter BI FromT ToT Diameter BI FromT	ATE Public Public HRS VRotar [] Jet er Level _ G.P.M.] Above [Beei [] G Depth (Ft.)	Limited y [] Measurin [] Below ialv. ()	Florida U Irrigation 62-524 Cable Tool [Auger Other Measured Pumping Ig Pt. (Describe): V Land Surface JPVC Other ORLL CUTTING: uttings every 20 ft. c lote cavities, depth t Color Grain Size	nique I.D Domestic Other] Combination J Water Level S LOG Examine or at formation changes o producing zones. J Type of Material
WELL COMPL PERMIT # 2006 If permit is for multi indicate remaining WATER WELL CO SIGNATURE	ETION REPOR	IT (Please complete DCC()40/21Dip the number of well lied	in black ink or type.) #MW23 B eills drilled and tru . To (Ft.) Rge: 28 E on property Å	OWNER'S NAME COMPLETION DA WELL USE: DEF Monitor DRILL METHOD Measured Static Wat AfterHours at Which isFt. { Casing: [] Black Static Which isFt. { Casing: [] Black Static Casing Diameter & Depth (Ft.) Diameter L/1 FromT Diameter B// FromT Diameter B// FromT Diameter B// FromT Diameter B// FromT Diameter B// FromT	ATE Public Public HRS VRotar [] Jet er Level _ G.P.M.] Above [Beei [] G Depth (Ft.)	Limited y [] Measurin [] Below ialv. ()	Florida U Irrigation 62-524 Cable Tool [Auger Other Measured Pumping Ig Pt. (Describe): V Land Surface JPVC Other ORLL CUTTING: uttings every 20 ft. c lote cavities, depth t Color Grain Size	nique I.D Domestic Other] Combination J Water Level S LOG Examine or at formation changes o producing zones. J Type of Material
VELL COMPL PERMIT # 2002 If permit is for mul Indicate remaining WATER WELL CO SIGNATURE I certify that the info Grout Neat Cement: Bentonite: WELL LOCATION 1/4 of DATE ST Official U	ETION REPOR	IT (Please complete DC()40/21 DID the number of well lied	in black ink or type.) #MW23 B ells drilled and tru . To (Ft.) Rge: 28E on property Å Ave	OWNER'S NAME COMPLETION DA WELL USE: DEF Monitor DRILL METHOD Measured Static Wat AfterHours at Which isFt. { Casing:] Black St XI Open Hole [] Screen Casing Diameter & Depth (Ft.) DiameterH FromT DiameterH FromT DiameterH FromT DiameterH	ATE Public Public HRS VRotar [] Jet er Level _ G.P.M.] Above [Beei [] G Depth (Ft.)	Limited y [] Measurin [] Below ialv. ()	Florida U Irrigation 62-524 Cable Tool [Auger Other Measured Pumping Ig Pt. (Describe): V Land Surface JPVC Other ORLL CUTTING: uttings every 20 ft. c lote cavities, depth t Color Grain Size	nique I.D Domestic Other] Combination J Water Level S LOG Examine or at formation changes o producing zones. J Type of Material
WELL COMPL PERMIT # 2002 If permit is for multiplicate remaining Indicate remaining WATER WELL CO SIGNATURE	ETION REPOR XUP # [] XUP # [] Itiple wells, indicate g wells to be cancel ONTRACTOR'S Immation provided in the No. of Bags X: County (T (Please complete <u>PC()40/ZI</u> DID the number of we lied 	in black ink or type.) #MW23B ells drilled autors and tru . To (Ft.) Rge: 28E on property Å Ave	OWNER'S NAME COMPLETION DA WELL USE: DEF Monitor DRILL METHOD Measured Static Wat AfterHours at Which isFt. { Casing: [] Black Static Which isFt. { Casing: [] Black Static Casing Diameter & Depth (Ft.) Diameter L/1 FromT Diameter B// FromT Diameter B// FromT Diameter B// FromT Diameter B// FromT Diameter B// FromT	ATE Public Public HRS VRotar [] Jet er Level _ G.P.M.] Above [Beei [] G Depth (Ft.)	Limited y [] Measurin [] Below ialv. ()	Florida U Irrigation 62-524 Cable Tool [Auger Other Measured Pumping Ig Pt. (Describe): V Land Surface JPVC Other ORLL CUTTING: uttings every 20 ft. c lote cavities, depth t Color Grain Size	nique I.D Domestic Other] Combination J Water Level S LOG Examine or at formation changes o producing zones. J Type of Material
WELL COMPL PERMIT # 2006 If permit is for multiplicate remaining WATER WELL CO SIGNATURE	ETION REPOR COLOCIO CUPY # [] tiple wells, indicate g wells to be cancel ONTRACTOR'S rmation provided in th No. of Bags A: County (CON _ 1/4 of Section S AMP See Only S WHEN REQUIRED Sulfate: ppm m] Field Test Kit ging	T (Please complete <u>PC(/40/ZI</u> DID the number of we lied 	in black ink or type.) #MW23B ells drilled autors autors autors To (Ft.) Rge: 28E on property Å Ave tank and house	OWNER'S NAME COMPLETION DA WELL USE: DEF Monitor D DRILL METHOD Measured Static Wat AfterHours at Which isFt. { Casing: [] Black Static XI Open Hole [] Screen Casing Diameter & Depth (Ft.) Diameter LI FromT ToT Diameter BI FromT ToT DiameterT Diameter FromT	ATE Public Public HRS VRotar [] Jet er Level _ G.P.M.] Above [Beei [] G Depth (Ft.)	Limited y [] Measurin [] Below ialv. ()	Florida U Irrigation 62-524 Cable Tool [Auger Other Measured Pumping Ig Pt. (Describe): V Land Surface JPVC Other ORLL CUTTING: uttings every 20 ft. c lote cavities, depth t Color Grain Size	nique I.D Domestic Other] Combination J Water Level S LOG Examine or at formation changes o producing zones. J Type of Material
WELL COMPL PERMIT # 2006 If permit is for multiplicate remaining WATER WELL CO SIGNATURE	ETION REPOR XUP # [] XUP # [] Itiple wells, indicate g wells to be cancel ONTRACTOR'S Immation provided in the No. of Bags X: County (T (Please complete <u>PC()40/ZI</u> DID the number of we lied 	in black ink or type.) #MW23 B ells drilled autors autors autors To (Ft.) Rge: 28E on property Å Ave Ave tank and house rbine	OWNER'S NAME COMPLETION DA WELL USE: DEF Monitor D DRILL METHOD Measured Static Wat AfterHours at Which isFt. { Casing: [] Black Static XI Open Hole [] Screen Casing Diameter & Depth (Ft.) Diameter LI FromT ToT Diameter BI FromT ToT DiameterT Diameter FromT	ATE Public Public HRS VRotar [] Jet er Level _ G.P.M.] Above [Beei [] G Depth (Ft.)	Limited y [] Measurin [] Below ialv. ()	Florida U Irrigation 62-524 Cable Tool [Auger Other Measured Pumping Ig Pt. (Describe): V Land Surface JPVC Other ORLL CUTTING: uttings every 20 ft. c lote cavities, depth t Color Grain Size	nique I.D Domestic Other] Combination J Water Level S LOG Examine or at formation changes o producing zones. J Type of Material

normit is for mu				* <u>Musze</u>				Florida Ur	
	ultiple wells, indica		~	ells drilled <u>1</u>		-		ed 62-524 _	
	ig wells to be can	celled _			-	•] Cable Tool []	
IGNATURE 🏒	CONTRACTOR'S		Cense #	406				Auger Other	
certify that the infi	ormation provided ir	n this rep	ort is accurate	e and tru .				Measured Pumping	
Grout	No. of Bags			<u> </u>				iring Pt. (Describe):	
	NO. OF BASS		From (Ft.)	To (Ft.)	Which is Ft.			Iow Land Surface	
Neat Cement:				-		T		· · · · · · · · · · · · · · · · · · ·	
Bentonite:					[] Open Hole	Dep (F1		DRILL CUTTINGS cuttings every 20 ft. or Note cavities, depth to	at formation changes.
/ELL LOCATIO	N: County <u>(</u>) 1/4 of Section_	<u>Miñ</u>	1.105	Bandas	Casing Diameter & Depth (Ft.)	From	Το	Color Grain Size	Type of Material
1/4 01					Diameter 41	$\square \bigcirc$	20	Sand,	Korek
DATE S	TAMP	Sketch	of well location of	on property 🔏 📗					
		Gth	ide						
	1	<u>u</u>	NE		Screene	<u> </u>	ļ		
		ł		2	Diameter 411 From 10				
				Q	To <u>70'</u>		ļ		
		UH	NE	and 1		<u> </u>			
Official L								·	
				adas	Liner [] or Casing []				
	Sulfate: ppm	Zrd	A E	12	Diameter	<u> </u>			· · · · · · · · · · · · · · · · · · ·
hlorides: p	•	a	100		From				
- •] Field Test Kit		inces from septic	tank and house	То				
ump Type	* * • • • • • • • •	· · · · · · · · · · · · · · · · · · ·	eference points	<u> </u>	· ·				
] Centrifugal	[]Jet []Su	Ibmersib	ole []Tur	rbine					
umo Denth	Capacit	iy tako Do	G.F. nth	.ivi	Driller's Name:	VA	An	-14uteni	Cen
			Form 41.	Ft. .10-410(2) Rev. 6/95	(print or type)	<u>تىك</u>	YC		0011
∩ \	LETION REPO	•	•	• ·	COMPLETION D	ATE	ι.	FNaple Florida Uni	ique I.D.
	<u>)040575</u> %##	#IXCO	4082Com	# Mw241	S COMPLETION D	ATE P/Public _		Florida Un Irrigation	ique I.D Domestic
ERMIT #2002 permit is for mu	040575 💥 #	# <u>DCCO</u> ate the n	4082Com	# Mw241	S COMPLETION D	ATE P/Public _		Florida Un	ique I.D Domestic
ERMIT #2002 permit is for mu dicate remaining	040575 www. httple wells, indica g wells to be canc	# <u>DCCO</u> ate the n celied	4082CDB	# <u>Mw241</u> ells drilled	COMPLETION D WELL USE: DEI Monitor	ATE P/Public _ Q HR:	S Limite	Florida Un Irrigation	ique I.D Domestic Other
ERMIT #0000 permit is for mu dicate remaining	UUUSTS with httple wells, indica g wells to be cano QNTRACTOR'S	# <u>DCCO</u> ate the n celied	4082CDB	# <u>Mw241</u> ells drilled	3 COMPLETION D WELL USE: DEI Monitor DRILL METHOD	ATE P/Public _ QHR: []Jet	S Limited ary [Florida Un Irrigation d 62-524 Cable Tool [] Auger Other	ique I.D Domestic Other Combination
ERMIT #0000 permit is for mu dicate remainin /ATER WELL C IGNATURE	040575 www. httple wells, indica g wells to be canc	# <u>DCCO</u> ate the n celled	4082 Dia	# <u>Mw241</u> ells drilled _/ 2406	3 COMPLETION D WELL USE: DEI Monitor DRILL METHOD	ATE P/Public _ QHR: []Jet []Jet	S Limited ary [[Florida Un Irrigation d 62-524] Cable Tool []] Auger Other Measured Pumping	ique I.D Domestic Other Combination Water Level
ERMIT #0000 permit is for mu dicate remainin ATER WELL C GNATURE certify that the info	UHOSTS www. Itiple wells, indica g wells to be cano ONTRACTOR'S ONTRACTOR'S Definition provided in	the the n celled	4087 Dia number of we cense #	$\frac{1}{2} \frac{M_W 241}{M_W 241}$	COMPLETION D WELL USE: DEI Monitor DRILL METHOD Measured Static Wa After Hours at	ATE P/Public _ Q HR: [] Jet Iter Level G.P.M	S Limited ary [[. Measu	Florida Un Irrigation d 62-524] Cable Tool []] Auger Other Measured Pumping Pt. (Describe):	ique I.D Domestic Other Combination Water Level
ERMIT #0000 permit is for mu dicate remaining ATER WELL C GONATURE Corrify that the info Grout	UHOSTS with Ittiple wells, indica g wells to be cand ONTRACTOR'S	the the n celled	4082 Dia	$\frac{1}{2} \frac{M_W 241}{M_W 241}$	COMPLETION D WELL USE: DEI Monitor DRILL METHOD Measured Static Wa After Hours at Which is Ft.	ATE P/Public _ Q HR: [] Jet tter Level G.P.M] Above	S Limited ary [[. Measured] Bela	Florida Un Irrigation d 62-524] Cable Tool [] I Auger Other Measured Pumping I ing Pt. (Describe): www.Land Surface	ique I.D Domestic Other Combination Water Level
ERMIT #0000 permit is for mu dicate remaining ATER WELL C GNATURE Contify that the info Grout Neat Cement:	UHOSTS www. Itiple wells, indica g wells to be cano ONTRACTOR'S ONTRACTOR'S Definition provided in	the the n celled	4087 Dia number of we cense #	$\frac{1}{2} \frac{M_W 241}{M_W 241}$	COMPLETION D WELL USE: DEI Monitor DRILL METHOD Measured Static Wa After Hours at Which is Ft. [Casing: [] Black S	ATE P/Public _ ATE P/Public _ Rota [] Jet tter Level G.P.M] Above teel []	S Limiter ary [[. Measur [] Belg Gaiv.	Florida Un Irrigation d 62-524] Cable Tool []] Auger Other Measured Pumping V ing Pt. (Describe): pw Land Surface	ique I.D Domestic Other Combination
ERMIT #0000 permit is for mu dicate remaining ATER WELL C GNATURE Conting that the info Brout Neat Cement:	UHOSTS www. Itiple wells, indica g wells to be cano ONTRACTOR'S ONTRACTOR'S Definition provided in	the the n celled	4087 Dia number of we cense #	$\frac{1}{2} \frac{M_W 241}{M_W 241}$ while drilled	COMPLETION D WELL USE: DEI Monitor DRILL METHOD Measured Static Wa After Hours at Which is Ft.	ATE P/Public _ Q HR: [] Jet tter Level G.P.M] Above	S Limited ary [Measured [] Belo Galv.	Florida Un Irrigation d 62-524] Cable Tool [] Auger Other Measured Pumping V ing Pt. (Describe): pw Land Surface PVC Other DRILL CUTTINGS cuttings every 20 ft. or	Domestic Domestic Other Combination Water Level LOG Examine at formation changes.
ERMIT # 2002 permit is for mu dicate remainin ATER WELL C GNATURE GNATURE GNATURE GNATURE Arout Neat Cement: Bentonite: ELL LOCATION	VIIISIS com g wells to be can ONTRACTOR'S Ontracton provided in No. of Bags	the the n celled this repo	4087 Dia number of we cense # ort is accurate From (Ft.)	# <u>Mu)241</u> ells drilled and tru . To (Ft.)	COMPLETION D WELL USE: DEI Monitor DRILL METHOD Measured Static Wa After Hours at Which is Ft. I Casing: [] Black S T& Open Hole [] Screen Casing Diameter	ATE P/Public _ ATE HR: ARD: I Jet tter Level G.P.M Above teel [] Dep (Ft.	S Limited ary [Measured [] Belo Galv.	Florida Un Irrigation d62-524] Cable Tool []] Auger Other Measured Pumping I ing Pt. (Describe): wu Land Surface PVC Other DRILL CUTTINGS cuttings every 20 ft, or Note cavities, depth to	Domestic Domestic Other Combination Water Level LOG Examine at formation changes. producing zones.
ERMIT #0000 permit is for mu dicate remainin ATER WELL C GNATURE Sentify that the info Grout Neat Cement: Bentonite:	VIIISIS com g wells to be can ONTRACTOR'S Ontracton provided in No. of Bags	the the n celled this repo	4087 Dia number of we cense # ort is accurate From (Ft.)	# <u>Mu)241</u> ells drilled and tru . To (Ft.)	COMPLETION D WELL USE: DEI Monitor DRILL METHOD Measured Static Wa After Hours at Which is Ft. { Casing: [] Black S [] Open Hole [] Screen Casing Diameter & Depth (Ft.)	ATE P/Public _ QHR: N Rot: []Jet iter Level G.P.M]Above teel [] Dep (Ft.	S Limited ary [[. . Measur [] Belo Galv. th	Florida Uni Irrigation d62-524] Cable Tool [] Auger Other Measured Pumping Ving Pt. (Describe): www.Land Surface MPVC Other DRILL CUTTINGS cuttings every 20 ft. or Note cavities, depth to <i>Color</i> Grain Size	Domestic Domestic Other Combination Water Level UOG Examine at formation changes. producing zones.
ERMIT # 2002 permit is for mu dicate remaining ATER WELL C GNATURE 2 GNATURE 2 GRATURE 2 GRATURE 2 GRATURE 2 GRATURE 2 Sentonite: 2 2 ELL LOCATION 2 1/4 of	VIIISIS com g wells to be can on tractor of the one attorn provided in No. of Bags N: County 	the the n celled this report this r	4082 DH2 number of we cense # ort is accurate From (Ft.)	Rge: 28E	COMPLETION D WELL USE: DEI Monitor DRILL METHOD Measured Static Wa After Hours at Which is Ft. I Casing: []Black S T Open Hole [] Screen Casing Diameter & Depth (Ft.) Diameter H	ATE P/Public _ ATE HR: ARD: I Jet tter Level G.P.M Above teel [] Dep (Ft.	S Limited ary [[. . Measur [] Belo Galv. th	Florida Un Irrigation d62-524] Cable Tool []] Auger Other Measured Pumping I ing Pt. (Describe): wu Land Surface PVC Other DRILL CUTTINGS cuttings every 20 ft, or Note cavities, depth to	Domestic Domestic Other Combination Water Level LOG Examine at formation changes. producing zones.
ERMIT #0000 permit is for mu dicate remainin ATER WELL C GNATURE Sentify that the info Grout Neat Cement: Bentonite:	VIIISIS com g wells to be can on tractor of the one attorn provided in No. of Bags N: County 	the the n celled this report this report S Sketch of	4082 Dia umber of we cense # ort is accurate From (Ft.) x wp:495_ of well location o	Rge: 28E	COMPLETION D WELL USE: DEI Monitor DRILL METHOD Measured Static Wa After Hours at Which is Ft. [Casing: [] Black S To Open Hole [] Screen Casing Diameter & Depth (Ft.) Diameter ¹⁴	ATE P/Public _ ATE HR: ARD: I Jet tter Level G.P.M Above teel [] Dep (Ft.	S Limited ary [[. . Measur [] Belo Galv. th	Florida Uni Irrigation d62-524] Cable Tool [] Auger Other Measured Pumping Ving Pt. (Describe): www.Land Surface MPVC Other DRILL CUTTINGS cuttings every 20 ft. or Note cavities, depth to <i>Color</i> Grain Size	Domestic Domestic Other Combination Water Level LOG Examine at formation changes. producing zones. j_Type of Material
ERMIT # 2002 permit is for mu dicate remaining ATER WELL C GNATURE 2 GNATURE 2 GRATURE	VIIISIS com g wells to be can on tractor of the one attorn provided in No. of Bags N: County 	the the n celled this report this r	4082 Dia umber of we cense # ort is accurate From (Ft.) x wp:495_ of well location o	Rge: 28E	COMPLETION D WELL USE: DEI Monitor DRILL METHOD Measured Static Wa AfterHours at Which isFt. Casing: [] Black S T& Open Hole [] Screen Casing Diameter & Depth (Ft.) DiameterH FromO To5 42	ATE P/Public _ ATE HR: ARD: I Jet tter Level G.P.M Above teel [] Dep (Ft.	S Limited ary [[. . Measur [] Belo Galv. th	Florida Uni Irrigation d62-524] Cable Tool [] Auger Other Measured Pumping Ving Pt. (Describe): www.Land Surface MPVC Other DRILL CUTTINGS cuttings every 20 ft. or Note cavities, depth to <i>Color</i> Grain Size	Domestic Domestic Other Combination Water Level UOG Examine at formation changes. producing zones.
ERMIT # 2002 permit is for mu dicate remaining ATER WELL C GNATURE 2 GNATURE 2 GRATURE 2 GRATURE 2 GRATURE 2 GRATURE 2 Sentonite: 2 2 ELL LOCATION 2 1/4 of	N: County <u>C</u>	the the n celled this report this report S Sketch of	4082 Dia umber of we cense # ort is accurate From (Ft.) x wp:495_ of well location o	Rge: 28E	COMPLETION D WELL USE: DEI Monitor DRILL METHOD Measured Static Wa After Hours at Which is Ft. Casing: [] Black S X Open Hole [] Screen Casing Diameter & Depth (Ft.) Diameter H From O To S_{L_1}^{} O P S M M M A	ATE P/Public _ ATE HR: ARD: I Jet tter Level G.P.M Above teel [] Dep (Ft.	S Limited ary [[. . Measur [] Belo Galv. th	Florida Uni Irrigation d62-524] Cable Tool [] Auger Other Measured Pumping Ving Pt. (Describe): www.Land Surface MPVC Other DRILL CUTTINGS cuttings every 20 ft. or Note cavities, depth to <i>Color</i> Grain Size	Domestic Domestic Other Combination Water Level LOG Examine at formation changes. producing zones. j_Type of Material
ERMIT # 2002 permit is for mu dicate remaining ATER WELL C GNATURE 2 GNATURE 2 GRATURE 2 GRATURE 2 GRATURE 2 GRATURE 2 Sentonite: 2 2 ELL LOCATION 2 1/4 of	N: County <u>C</u>	the the n celled this report this report S Sketch of	4082 Dia umber of we cense # ort is accurate From (Ft.) x wp:495_ of well location o	# Mu) 241 ells drilled 2006 and tru . To (Ft.) Rge: 28E m property Å Elle and tru .	COMPLETION D WELL USE: DEI Monitor DRILL METHOD Measured Static Wa AfterHours at Which isFt. Casing: [] Black S T& Open Hole [] Screen Casing Diameter & Depth (Ft.) DiameterH FromO To5 /	ATE P/Public _ ATE HR: ARD: I Jet tter Level G.P.M Above teel [] Dep (Ft.	S Limited ary [[. . Measur [] Belo Galv. th	Florida Uni Irrigation d62-524] Cable Tool [] Auger Other Measured Pumping Ving Pt. (Describe): www.Land Surface MPVC Other DRILL CUTTINGS cuttings every 20 ft. or Note cavities, depth to <i>Color</i> Grain Size	Domestic Domestic Other Combination Water Level LOG Examine at formation changes. producing zones. j_Type of Material
ERMIT # 2002 permit is for mu dicate remaining ATER WELL C GNATURE 2 GNATURE 2 GRATURE	N: County <u>C</u>	the the n celled this report this report S Sketch of Ceth	4082 Dia sumber of we cense # ort is accurate From (Ft.) x xp:495 of well location o NE	# Mu) 241 ells drilled 2006 and tru . To (Ft.) Rge: 28E m property Å Elle and tru .	COMPLETION D WELL USE: DEI Monitor DRILL METHOD Measured Static Wa After Hours at Which is Ft. Casing: [] Black S Two Open Hole [] Screen Casing Diameter & Depth (Ft.) Diameter W From To 5_6 Diameter Diameter	ATE P/Public _ ATE HR: ARD: I Jet tter Level G.P.M Above teel [] Dep (Ft.	S Limited ary [[. . Measur [] Belo Galv. th	Florida Uni Irrigation d62-524] Cable Tool [] Auger Other Measured Pumping Ving Pt. (Describe): www.Land Surface MPVC Other DRILL CUTTINGS cuttings every 20 ft. or Note cavities, depth to <i>Color</i> Grain Size	Domestic Domestic Other Combination Water Level LOG Examine at formation changes. producing zones. j_Type of Material
ERMIT # Dia permit is for mu dicate remaining ATER WELL C GNATURE Contify that the info GNATURE Contify that the info GRATURE Contify that the info Contify that t	N: County <u>CC</u> 1/4 of Section	the the n celled this report this report S Sketch of Ceth	4082 Dia umber of we cense # ort is accurate From (Ft.) x wp:495_ of well location o	# Mu) 241 ells drilled 2006 and tru . To (Ft.) Rge: 28E m property Å Elle and tru .	COMPLETION D WELL USE: DEI Monitor DRILL METHOD Measured Static Wa After Hours at Which is Ft. Casing: [] Black S T& Open Hole [] Screen Casing Diameter & Depth (Ft.) Diameter W From O To 5_6	ATE P/Public _ ATE HR: ARD: I Jet tter Level G.P.M Above teel [] Dep (Ft.	S Limited ary [[. . Measur [] Belo Galv. th	Florida Uni Irrigation d62-524] Cable Tool [] Auger Other Measured Pumping Ving Pt. (Describe): www.Land Surface MPVC Other DRILL CUTTINGS cuttings every 20 ft. or Note cavities, depth to <i>Color</i> Grain Size	Domestic Domestic Other Combination Water Level LOG Examine at formation changes. producing zones. j_Type of Material
ERMIT # Diagonal Content of the information of the	N: County <u>CC</u> 1/4 of Section	the the n celled this report this report S Sketch of Ceth	4082 Dia sumber of we cense # ort is accurate From (Ft.) x xp:495 of well location o NE	# Mu) 241 ells drilled 2406 and tru . To (Ft.) Rge: 28E m property Å Ella (Ft.)	COMPLETION D WELL USE: DEI Monitor DRILL METHOD Measured Static Wa After Hours at Which is Ft. Casing: [] Black S T& Open Hole [] Screen Casing Diameter & Depth (Ft.) Diameter W From O To 5_6	ATE P/Public _ ATE HR: ARD: I Jet tter Level G.P.M Above teel [] Dep (Ft.	S Limited ary [[. . Measur [] Belo Galv. th	Florida Uni Irrigation d62-524] Cable Tool [] Auger Other Measured Pumping Ving Pt. (Describe): www.Land Surface MPVC Other DRILL CUTTINGS cuttings every 20 ft. or Note cavities, depth to <i>Color</i> Grain Size	Domestic Domestic Other Combination Water Level LOG Examine at formation changes. producing zones. j_Type of Material
ERMIT # DDA permit is for mu dicate remaining ATER WELL C IGNATURE Contify that the info Grout Neat Cement: Bentonite: /ELL LOCATION 	N: County 1/4 of Section County TAMP S WHEN REQUIRED	the the n celled this report this report S Sketch of Ceth	4082 Dia sumber of we cense # ort is accurate From (Ft.) x xp:495 of well location o NE	# Mu) 241 ells drilled 2406 and tru . To (Ft.) Rge: 28E m property Å Ella (Ft.)	COMPLETION D WELL USE: DEI Monitor DRILL METHOD Measured Static Wa AfterHours at Which is Ft. Casing: []Black S T& Open Hole [] Screen Casing Diameter & Depth (Ft.) Diameter H From O To Static OPer Hours To Static Diameter ~ From Static To Static Diameter ~ From Static Casing [] or Casing []	ATE P/Public _ ATE HR: ARD: I Jet tter Level G.P.M Above teel [] Dep (Ft.	S Limited ary [[. . Measur [] Belo Galv. th	Florida Uni Irrigation d62-524] Cable Tool [] Auger Other Measured Pumping Ving Pt. (Describe): www.Land Surface MPVC Other DRILL CUTTINGS cuttings every 20 ft. or Note cavities, depth to <i>Color</i> Grain Size	Domestic Domestic Other Combination Water Level LOG Examine at formation changes. producing zones. j_Type of Material
ERMIT #0000 permit is for mu dicate remaining ATER WELL C IGNATURE Certify that the info Grout Neat Cement: Bentonite: /ELL LOCATION 	N: CountyC TAMP	the the n celled this report this report S Sketch of Ceth	4082 Dia sumber of we cense # ort is accurate From (Ft.) x xp:495 of well location o NE	# Mu) 241 ells drilled 2406 and tru . To (Ft.) Rge: 28E m property Å Ella (Ft.)	COMPLETION D WELL USE: DEI Monitor DRILL METHOD Measured Static Wa AfterHours at Which is Ft. Casing: [] Black S T& Open Hole [] Screen Casing Diameter & Depth (Ft.) Diameter Diameter Diameter Diameter Diameter Diameter Casing [] or Casing [] Diameter	ATE P/Public _ ATE HR: ARD: I Jet tter Level G.P.M Above teel [] Dep (Ft.	S Limited ary [[. . Measur [] Belo Galv. th	Florida Uni Irrigation d62-524] Cable Tool [] Auger Other Measured Pumping Ving Pt. (Describe): www.Land Surface MPVC Other DRILL CUTTINGS cuttings every 20 ft. or Note cavities, depth to <i>Color</i> Grain Size	Domestic Domestic Other Combination Water Level LOG Examine at formation changes. producing zones. j_Type of Material
ERMIT #0000 permit is for mu dicate remaining ATER WELL C GNATURE	AND	ALLER	4082 DH2 sumber of we cense # ort is accurate From (Ft.) X wp:495 of well location o NE ME ME	Rge: 25E	COMPLETION D WELL USE: DEI Monitor DRILL METHOD Measured Static Wa AfterHours at Which is Ft. Casing: []Black S T& Open Hole [] Screen Casing Diameter & Depth (Ft.) Diameter H From O To Static OPer Hours To Static Diameter ~ From Static To Static Diameter ~ From Static Casing [] or Casing []	ATE P/Public _ ATE HR: ARD: I Jet tter Level G.P.M Above teel [] Dep (Ft.	S Limited ary [[. . Measur [] Belo Galv. th	Florida Uni Irrigation d62-524] Cable Tool [] Auger Other Measured Pumping Ving Pt. (Describe): www.Land Surface MPVC Other DRILL CUTTINGS cuttings every 20 ft. or Note cavities, depth to <i>Color</i> Grain Size	Domestic Domestic Other Combination Water Level LOG Examine at formation changes. producing zones. j_Type of Material
ERMIT #0000 permit is for mu dicate remaining ATER WELL C IGNATURE Contify that the info Grout Neat Cement: Bentonite: /ELL LOCATION 	AND	ALLER	4082 DH2 number of we cense # ort is accurate From (Ft.) X MP: MP: ME ME ME	Rge: 25E	COMPLETION D WELL USE: DEI Monitor DRILL METHOD Measured Static Wa AfterHours at Which is Ft. Casing: [] Black S XOpen Hole [] Screen Casing Diameter & Depth (Ft.) Diameter From Diameter Diameter From Liner [] or Casing [] Diameter From Casing [] Diameter From	ATE P/Public _ ATE HR: ARD: I Jet tter Level G.P.M Above teel [] Dep (Ft.	S Limited ary [[. . Measur [] Belo Galv. th	Florida Uni Irrigation d62-524] Cable Tool [] Auger Other Measured Pumping Ving Pt. (Describe): www.Land Surface MPVC Other DRILL CUTTINGS cuttings every 20 ft. or Note cavities, depth to <i>Color</i> Grain Size	Domestic Domestic Other Combination Water Level LOG Examine at formation changes. producing zones. j_Type of Material
ERMIT # Diversional Content of the second co	Altiple wells, indica g wells to be cand ONTRACTOR'S Demailon provided in No. of Bags N: County <u>CC</u> 1/4 of Section TAMP SWHEN REQUIRED Sulfate: ppm om] Field Test Kit	ALLEN Sketch of Give dista or other re	4082 DH2 number of we cense # cense # from (Ft.) NE from (Ft.) NE of well location o NE ME ME freence points	# Mu 241 ells drilled Lubb and tru To (Ft.) Rge: DE m property A H B <tr< td=""><td>COMPLETION D WELL USE: DEI Monitor DRILL METHOD Measured Static Wa AfterHours at Which is Ft. Casing: [] Black S XOpen Hole [] Screen Casing Diameter & Depth (Ft.) Diameter From Diameter Diameter From Liner [] or Casing [] Diameter From Casing [] Diameter From</td><td>ATE P/Public _ ATE HR: ARD: I Jet tter Level G.P.M Above teel [] Dep (Ft.</td><td>S Limited ary [[. . Measur [] Belo Galv. th</td><td>Florida Uni Irrigation d62-524] Cable Tool [] Auger Other Measured Pumping Ving Pt. (Describe): www.Land Surface MPVC Other DRILL CUTTINGS cuttings every 20 ft. or Note cavities, depth to <i>Color</i> Grain Size</td><td>Domestic Domestic Other Combination Water Level UOG Examine at formation changes. producing zones.</td></tr<>	COMPLETION D WELL USE: DEI Monitor DRILL METHOD Measured Static Wa AfterHours at Which is Ft. Casing: [] Black S XOpen Hole [] Screen Casing Diameter & Depth (Ft.) Diameter From Diameter Diameter From Liner [] or Casing [] Diameter From Casing [] Diameter From	ATE P/Public _ ATE HR: ARD: I Jet tter Level G.P.M Above teel [] Dep (Ft.	S Limited ary [[. . Measur [] Belo Galv. th	Florida Uni Irrigation d62-524] Cable Tool [] Auger Other Measured Pumping Ving Pt. (Describe): www.Land Surface MPVC Other DRILL CUTTINGS cuttings every 20 ft. or Note cavities, depth to <i>Color</i> Grain Size	Domestic Domestic Other Combination Water Level UOG Examine at formation changes. producing zones.
ERMIT # Diversional Content of the information of t	WHDSPS www.www.www.www.www.www.www.www.www.ww	ALLEN Sketch or Celled This report Sketch or Celled This report Sketch or Celled Stationary Sketch or Celled Stationary Sketch or Celled Sketch or Celled Stationary Sketch or Celled Sketch or Sketch or	4082 DH2 number of we cense # ort is accurate From (Ft.) NE free [] Tur G.P.	To (Ft.) Rge: 25E m property Å He glad tank and house bine	COMPLETION D WELL USE: DEI Monitor DRILL METHOD Measured Static Wa AfterHours at Which is Ft. Casing: [] Black S XOpen Hole [] Screen Casing Diameter & Depth (Ft.) Diameter From Diameter Diameter From Liner [] or Casing [] Diameter From Casing [] Diameter From	ATE P/Public _ ATE HR: ARD: I Jet tter Level G.P.M Above teel [] Dep (Ft.	S Limited ary [[. . Measur [] Belo Galv. th	Florida Uni Irrigation d62-524] Cable Tool [] Auger Other Measured Pumping Ving Pt. (Describe): www.Land Surface MPVC Other DRILL CUTTINGS cuttings every 20 ft. or Note cavities, depth to <i>Color</i> Grain Size	Domestic Domestic Other Combination Water Level LOG Examine at formation changes. producing zones. j_Type of Material

WELL COWFLETION REPORT (Please complete in black ink or ty	De.) Form 25-18 Rev. 4/94
PERMIT NUMBER 200124627	OWNER'S NAME James Weeks 25A
WATER WELL CONTRACTOR'S	LICENSE #
SIGNATURE	
COMPLETION DATES 1217101	DRILL METHOD [] Rotary [] Cable Tool [] Combination
WELL USE: Public Irrigation 17-524 Domestic_	Monitor Cother Other
Neat Cement: No. of Bags From (Ft.) To (Ft.)	Measured Static Water Level
	After Hours at G.P.M.
Bentonite: No. of Bags	Measuring Pt. (Describe):
WELL LOCATION: County CONVEX	Which is Ft. [] Above [] Below Land Surface
Qtr:Qtr:Sec:Twp:Qtr:Qtr:Sec:Twp:Qtr	Casing: [] Black Steel [] Galv. [] PVC Other
\checkmark \checkmark -	[] Casing Depth DRILL CUTTINGS LOG
	[] Screen (Ft.) Examine cuttings every 20 ft. or at formation
6 v2 00 10	Diameter & Depth (Ft.) From To changes. Give color, grain size, and type of material. Note cavities, depth to producing zones.
Real vz Silver	Diameter 41" O ZN Brown and
R R	From O
	To 1 6 1
	Screenal
7	Diameter 4"
Official Use Only	From
CHEMICAL ANALYSIS	To 20
Iron: ppm Sulfate: ppm D	
Chlorides:ppm	Diameter
[] Lab Test [] Field Test Kit Give distances from septic tank and house or	From To
Pump Type other reference points	
[] Centrifugal [] Jet [] Submersible [] Turbine	
Horsepower Capacity G.P.M.	I certify that the information provided in this report is accurate and true. Driller's Name:
Intake/Injection Depth Ft.	(print or type) KOCK HUTCINSON
	\bigcirc
VELL COMPLETION REPORT (Please complete in black ink or type	.) Form 25-18 Rev. 4/94
PERMIT NUMBER 200 1121675	OWNER'S NAME James weeks 25B
	UNITERS NAME SUIVES USEDES 250
	LICENSE #
COMPLETION DATE (12) [7/0]	DRILL METHOD Rotary [] Cable Tool [] Combination
	[]Jet []Auger Other
VELL USE: Public Irrigation 17-524 Domestic	MonitorXOther
Neat Cement: No. of Bags From (Ft.) To (Ft.)	Measured Static Water Level
IN O UN	Measured Pumping Water Level
Bentonite: No. of Bags 7 40 41	After Hours at G.P.M. Measuring Pt. (Describe):
	Which is Ft. [] Above [] Below Land Surface
WELL LOCATION: County County <th< td=""><td>Casing: []Black Steel []Galv. []PVC Other</td></th<>	Casing: []Black Steel []Galv. []PVC Other
	[] Casing Depth DRILL CUTTINGS LOG
DATE STAMP Sketch of well location on property	[] Screen (Ft.) Examine cuttings every 20 ft. or at formation
	Diameter & Depth (Ft.) From To changes. Give color, grain size, and type of material. Note cavities, depth to producing zones.
Contra Torn	
Ca pin Ibir	From Q Sciller Reported Decolor
1 E	To Soi 30 80 Reck (linestone)
Coldenbook)	Scrend
	Diameter 11
Official Use Only	From 50
CHEMICAL ANALYSIS	To 80
ron:ppm Sulfate:ppm	
Chlorides:ppm	Diameter
Liah Test [] Field Test Kit	From
Sump Type	То
[] Centrifugal [] Jet [] Submersible [] Turbine	
Horsepower Capacity G.P.M	I certify that the information provided in this report is accurate and true. Driller's Name:
ntake/Injection Depth Ft.	(print or type) RCCR HUTCHISON
· ·	

	COMPLETION DATEFlorida Unique I.D
ermit is for multiple wells indicate the number of wells drilled	WELL USE: DEP/Public Irrigation Domestic Monitor
icate remaining wells to be cancelled	HRS Limited 62-524 Other
TER WELL CONTRACTORS (All wells drilled need an individual completion report)	
GNATURE License # 24000 License # 24000 License # 24000	DRILL METHOD [] Rotary [] Cable Tool [] Combination [] Jet X Auger Other
r centry that the mormation provided in this report is accorate and role.	Measured Static Water Level Measured Pumping Water Level
rout No. of Bags From (Ft.) To (Ft.)	After Hours at G.P.M. Measuring Pt. (Describe):
	Which is Ft. [] Above [] Below Land Surface
eat Cement:	Casing: [] Black Steel [] Galv. [X] PVC Other
entonite:	[] Open Hole Depth DRILL CUTTINGS LOG Examine
ELL LOCATION: Site Address 44 St. Naples (County) COITER	Screen (Ft.) cuttings every 20 ft. or at formation changes.
114 of114 of Section Twp: 495_ Rge: 27E	Casing Diameter From To Note cavities, depth to producing zones,
Longitude	& Depth (Pt.) Color Grain Size Type of Material
DATE STAMP Sketch of well location on property	Diameter 4" O 20 Sanel, Rock
2) And St. SE N	Cooper d
	Screened
	Diameter 4"
AL MARCE TO	To 20'
131 4. 0. 30 - 21	
Official Use Only	
EMICAL ANALYSIS WHEN REQUIRED	Liner [] or
n: ppm Sulfate: ppm 0 3 c+4.S+SCE	Casing []
loride: ppm	From
] Lab Test [] Field Test Kit Give distances from septic tank and house or other reference points	To
np Type	
) Centrifugal [] Jet [] Submersible [] Turbine	
rsepower Capacity G.P.M	
mp Depth Ft. Intake Depth Ft.	Driller's Name: William Mores
WELL COMPLETION REPORT (Please complete in black ink or type.)	OWNER'S NAME CITY OF Naples / Piley Conne
WELL COMPLETION REPORT (Please complete in black ink or type.) PERMIT # 20204042 ** IDC 54012ED 10# NW2C25	City of the Mark Priles from
WELL COMPLETION REPORT (Please complete in black ink or type.) PERMIT # 2020-100-12 350# 10415-4012-EDID#NIW2 ColD If permit is for multiple wells, indicate the number of wells drilled	OWNER'S NAME <u>City OF Naples</u> / <u>Biley (onne</u> COMPLETION DATE Florida Unique I.D
WELL COMPLETION REPORT (Please complete in black ink or type.) PERMIT # 2020/00/2 % # JDC is 4012 ED 10 # NW2 Co D If permit is for multiple wells, indicate the number of wells drilled Indicate remaining wells to be cancelled	OWNER'S NAME <u>Citu of Naples</u> <u>Piley (onno</u> COMPLETION DATE Florida Unique t.D WELL USE: DEP/Public Irrigation Domestic Monitor HRS Limited 62-524 Other
WELL COMPLETION REPORT (Please complete in black ink or type.) PERMIT # 2020/00/2 % # JDC is 4012 ED 10 # NW2 Co D If permit is for multiple wells, indicate the number of wells drilled Indicate remaining wells to be cancelled	OWNER'S NAME <u>Citu of Naples Piley (onno</u> COMPLETION DATE Florida Unique I.D WELL USE: DEP/Public Irrigation Domestic Monitor HRS Limited 62-524 Other DRILL METHOD WROtary [] Cable Tool [] Combination
WELL COMPLETION REPORT (Please complete in black ink or type.) PERMIT # 2020-00-2 35 # 1000-0012ED to multiple wells, indicate the number of wells drilled Indicate remaining wells to be cancelled WATER WELL CONTRACTOR'S SIGNATUREElicense #	OWNER'S NAME <u>Citu of Naples / Biley (onno</u> COMPLETION DATE Florida Unique I.D WELL USE: DEP/Public Irrigation Domestic Monitor HRS Limited 62-524 Other DRILL METHOD MORetary [] Cable Tool [] Combination [] Jet [] Auger Other
WELL COMPLETION REPORT (Please complete in black ink or type.) PERMIT # 2020/00/2 % # JDC is 4012 ED 10 # NW2 Co D If permit is for multiple wells, indicate the number of wells drilled Indicate remaining wells to be cancelled	OWNER'S NAME Citu of Naples Piley (onno COMPLETION DATE WELL USE: DEP/Public Monitor Irrigation Monitor HRS Limited 62-524 Other DRILL METHOD Montary [] Cable Tool [] Combination [] Jet [] Auger Other Measured Static Water Level Measured Pumping Water Level
WELL COMPLETION REPORT (Please complete in black ink or type.) PERMIT # 2020-00-2 35 # 1000-0012ED to multiple wells, indicate the number of wells drilled Indicate remaining wells to be cancelled WATER WELL CONTRACTOR'S SIGNATUREElicense #	OWNER'S NAME Citu of Naples Piley (onno COMPLETION DATE WELL USE: DEP/Public Monitor HRS Limited DRILL METHOD Montary [] Cable Tool [] Combination [] Jet [] Auger Other Measured Static Water Level Measured Pumping Water Level
WELL COMPLETION REPORT (Please complete in black ink or type.) PERMIT # 2020/00/2 ************************************	OWNER'S NAME Citu of Naples Piley (onno COMPLETION DATE WELL USE: DEP/Public Monitor Irrigation Monitor HRS Limited 62-524 Other DRILL METHOD Miletary [] Cable Tool [] Combination [] Jet [] Auger Other
WELL COMPLETION REPORT (Please complete in black ink or type.) PERMIT # 2020-102 20 # IDC 104012 EDID # NW2 Co D If permit is for multiple wells, indicate the number of wells drilled indicate remaining wells to be cancelled WATER WELL CONTRACTOR'S SIGNATURE I certify that the information provided in this report is accurate and tru.	OWNER'S NAME Citu of Na ples Piley (onno COMPLETION DATE WELL USE: DEP/Public Irrigation Domestic Monitor HRS Limited 62-524 Other DRILL METHOD ORotary [] Cable Tool [] Combination [] Jet [] Auger Other Measured Static Water Level Measured Pumping Water Level After Hours at G.P.M. Measuring Pt. (Describe): Which is Ft. [] Above [] Below Land Surface Casing: [] Black Steel [] Galv. PVC [X] Open Hole Depth DRILL CUTTINGS LOG Examine
WELL COMPLETION REPORT (Please complete in black ink or type.) PERMIT # 2020/00/12 %2# [DAC/5/4012/EDID#NW2CelD] If permit is for multiple wells, indicate the number of wells drilled Indicate remaining wells to be cancelled WATER WELL CONTRACTOR'S SIGNATURE	OWNER'S NAME City of Naples Piley (onno COMPLETION DATE Florida Unique I.D WELL USE: DEP/Public Monitor HRS Limited 62-524 Other Other DRILL METHOD Monitor [] Cable Tool [] Combination [] Jet [] Auger Other Measured Static Water Level Measured Pumping Water Level
WELL COMPLETION REPORT (Please complete in black ink or type.) PERMIT # 2020/02/12 %2# [DAC is 4012 EDID # NW2 Cold If permit is for multiple wells, indicate the number of wells drilled Indicate remaining wells to be cancelled WATER WELL CONTRACTOR'S SIGNATURE Icertify that the information provided in this report is accurate and tru . Grout No. of Bags From (Ft.) To (Ft.) Neat Cement:	OWNER'S NAME Citu of Naples Piley (onno COMPLETION DATE WELL USE: DEP/Public Irrigation Monitor HRS Limited 62-524 Other DRILL METHOD ORotary [] Cable Tool [] Combination [] Jet [] Auger Other Measured Static Water Level Measured Pumping Water Level Measured Static Water Level Measuring Pt. (Describe):
WELL COMPLETION REPORT (Please complete in black ink or type.) PERMIT # 2020H0H2 Wells indicate the number of wells drilled If permit is for multiple wells, indicate the number of wells drilled Indicate remaining wells to be cancelled WATER WELL CONTRACTOR'S SIGNATURE I certify that the information provided in this report is accurate and tru . Grout No. of Bags From (Ft.) To (Ft.) Neat Cement:	OWNER'S NAME Citu of Na ples Piley (onno COMPLETION DATE WELL USE: DEP/Public Irrigation Domestic Monitor HRS Limited 62-524 Other DRILL METHOD ORdary [] Cable Tool [] Combination [] Jet [] Auger Other Measured Static Water Level Measured Pumping Water Level Measured Static Water Level Measuring Pt. (Describe): Which is Ft. {] Above [] Below Land Surface Casing: [] Black Steel [] Galv. PVC [] Open Hole Depth [] Screen (Ft.) [] Casing Diameter From [] Appth (Ft.) From
WELL COMPLETION REPORT (Please complete in black ink or type.) PERMIT # 2020/00/12 %2#]DA(ij4012EDDD#Mw2C4B If permit is for multiple wells, indicate the number of wells drilled Indicate remaining wells to be cancelled WATER WELL CONTRACTOR'S SIGNATURE	OWNER'S NAME Citu of Na ples Piley (onno COMPLETION DATE WELL USE: DEP/Public Monitor HRS Limited 62-524 Other DRILL METHOD ORdary [] Cable Tool [] Combination [] Jet [] Auger Other Measured Static Water Level Measured Pumping Water Level After Measured Static Water Level Measuring Pt. (Desorbe):
WELL COMPLETION REPORT (Please complete in black ink or type.) PERMIT # 2020/00/12 %2#]DA(ij4012EDDD#Mw2C4B If permit is for multiple wells, indicate the number of wells drilled Indicate remaining wells to be cancelled WATER WELL CONTRACTOR'S SIGNATURE	OWNER'S NAME Citu of Na ples Piley (onno COMPLETION DATE WELL USE: DEP/Public Monitor HRS Limited 62-524 Other DRILL METHOD OPotary [] Cable Tool [] Combination [] Jet [] Auger Other Measured Static Water Level Measured Pumping Water Level
WELL COMPLETION REPORT (Please complete in black ink or type.) PERMIT # 2020/02/12 w2# [DA1/5/4012/EDID#INW2C4]5 If permit is for multiple wells, indicate the number of wells drilled Indicate remaining wells to be cancelled WATER WELL CONTRACTOR'S SIGNATURE	OWNER'S NAME City of Naples Piley (onno COMPLETION DATE Florida Unique I.D WELL USE: DEP/Public Irrigation Domestic Monitor HRS Limited 62-524 Other DRILL METHOD Monitor IRRight () Combination [] Cable Tool [] Combination [] Jet [] Auger Other
WELL COMPLETION REPORT (Please complete in black ink or type.) PERMIT # 2020/02/12 w2# [DA1/5/4012/EDID#INW2C4]5 If permit is for multiple wells, indicate the number of wells drilled Indicate remaining wells to be cancelled WATER WELL CONTRACTOR'S SIGNATURE	OWNER'S NAME City of Naples Piley (onno COMPLETION DATE Florida Unique I.D WELL USE: DEP/Public Irrigation Domestic Monitor HRS Limited 62-524 Other DRILL METHOD Montary [] Cable Tool [] Combination [] Jet [] Auger Other
WELL COMPLETION REPORT (Please complete in black ink or type.) PERMIT # 2020/02/12 w2# [DATis/HolZEDID#INW2C4B] If permit is for multiple wells, indicate the number of wells drilled Indicate remaining wells to be cancelled WATER WELL CONTRACTOR'S SIGNATURE	OWNER'S NAME City of Naples Piley (onno COMPLETION DATE
WELL COMPLETION REPORT (Please complete in black ink or type.) PERMIT # 2020/02/2 ************************************	OWNER'S NAME City of Naples Piley (onnotesting) COMPLETION DATE Florida Unique I.D WELL USE: DEP/Public Irrigation Domestic Monitor HRS Limited 62-524 Other DRILL METHOD Montor [] Cable Tool [] Combination [] Jet [] Auger Other Measured Static Water Level Measured Pumping Water Level
WELL COMPLETION REPORT (Please complete in black ink or type.) PERMIT # 2024/0942 Water in the information of the end of the	OWNER'S NAME City of Naples Piley (onno COMPLETION DATE
WELL COMPLETION REPORT (Please complete in black ink or type.) PERMIT # 2020-00-12 % 10012EDup#nw20.B If permit is for multiple wells, indicate the number of wells drilled	OWNER'S NAME City of Naples Piley (onno COMPLETION DATE
WELL COMPLETION REPORT (Please complete in black ink or type.) PERMIT # 2020/00/2 >>>>>>>>>>>>>>>>>>>>>>>>>>>>>>	OWNER'S NAME City of Naples / Piley (onno COMPLETION DATE
WELL COMPLETION REPORT (Please complete in black ink or type.) PERMIT # 2020/00/2 %2#]DC/54012EDtp#nw2GB If permit is for multiple wells, indicate the number of wells drilled	OWNER'S NAME City of Na plest Play Connor COMPLETION DATE
WELL COMPLETION REPORT (Please complete in black ink or type.) PERMIT # 2020/00/2 >>>>>>>>>>>>>>>>>>>>>>>>>>>>>>	OWNER'S NAME City of Na ples Piley (onno COMPLETION DATE
WELL COMPLETION REPORT (Please complete in black ink or type.) PERMIT # 2020/00/2 %3# 100/3/0012EDhp#Nw2CeB If permit is for multiple wells, indicate the number of wells drilled	OWNER'S NAME City of Na plest / Biley (onno COMPLETION DATE WELL USE: DEP/Public Monitor HRS Limited 62-524 Other DRILL METHOD Openation [] Jet [] Cable Tool [] Combination [] Ift [] Auger Other Measured Static Water Level Measured Pumping Water Level After Hours at G.P.M. Measuring Pt. (Describe):
WELL COMPLETION REPORT (Please complete in black ink or type.) PERMIT # 2020-00-12 %3#]DC/54012 EDID#TW-2CaB If permit is for multiple wells, indicate the number of wells drilled	OWNER'S NAME City of Naples Piley (onno COMPLETION DATE
WELL COMPLETION REPORT (Please complete in black ink or type.) PERMIT # 00000000 Set 1000000000000000000000000000000000000	OWNER'S NAME City of Naples Piley (onne COMPLETION DATE
WELL COMPLETION REPORT (Please complete in black ink or type.) PERMIT # 2020/00/2 35#]DC/5/012 EDD #TW-2C4B If permit is for multiple wells, indicate the number of wells drilled	OWNER'S NAME City of Naples Piley (onne COMPLETION DATE

	ETION REPORT (PIE	ase complete in black ink	or type.)					<u>L'HUTNOP</u>
. permit is for mu	Itiple wells indicate the gwells to be cancelled	e number of wells di		WELL USE: DEP	/Public	_ Irrigati	on Domes	tic Monitor 🗶
			l completion report)				1	
GNATURE	ONTRACTOR'S AII WE		* # 24CC	DRILL METHOD	[]Hotary []Jet	4		Combination
` I c	ertify that the information p	rovided in this report is a	ccurate and true.	Measured Static V				g Water Level
Grout	No. of Bags	From (Ft.)	To (Ft.)	After Hours a	at G.P.M	. Measurir	g Pt. (Describe):	
leat Cement:				Which isF Casing: [] Black				
Bentonite:				[] Open Hole	Depti	<u> </u>		
	V: Site Address			Screen	(Ft.)			at formation changes.
	1l4 of Section <u>3C</u>		ge: <u>d-fE</u>	Casing Diameter & Depth (Ft.)	From			producing zones. ze <u>Type</u> of Material
		ongitude Sketch of well location or	property	Diameter	03	20	Sand,	ROCK
2,2		4		From To IO'				
		20	N	Screened	» ······ ·		·····	·····
		4		Diameter 4				
		Smith		From 10				
	_				·			
	Use Only	max	reyAve	Liner [] or				<u> </u>
	IS WHEN REQUIRED Sulfate: ppm		J	Casing []				
70n ppm ?hloride: p				Diameter From				
J Lab Test [Give distances from sept or other reference points		То				
-ump Type	L	· .						
] Centrifugal	[] Jet [] Subme	rsible [] Turbine G.P.M						
	Capacity Ft. Intake De			Driller's Name: (print or type)	11511	GM	MARIS	
permit is for m ndicate remaini	nultiple wells, indicating wells to be canc	te the number of w	•		² ublic _ HRS Limi	Irrig	ation 62-524	Domestic
IGNATURE	CONTRACTOR'S	Elicense #	2406] Jet	[] Auge	r Other	······································
certify that the in	nformation provided in	this report is accura	e and tru .	Measured Static Water				
Grout	No. of Bags	From (Ft.)	To (Ft.)	After Hours at Which is Ft. []				
Neat Cement:				Casing: [] Black Stee				
Bentonite:	······································			Open Hote	Depth (Ft.)		CUTTINGS LO	
ELL LOCATIO	DN: County <u>Co</u>	liter		O	rom To	Note ca	s every 20 ft. or at a avities, depth to pro Grain Size	
	1/4 of Section			Diameter 41	0 30	Sa	nd, RC	CK
DATE	STAMP	Sketch of well location	on property 👗	From O				
		\	ł	Openhole				
		Δ		Diameter 8"		-		
		2		$ From \leq O $				
	t	NE MA	arbour	To_ <u>1(21'</u>)
	<u> </u>	evol ma	rkley					
	SIS WHEN REQUIRED	1		Liner [] or Casing []		+		
Chlorides:		1		Diameter				
		Give distances from septie	tank and house	From				
-ump Type	·	or other reference points						
] Centrifugal	[]Jet []Sub	mersible []Tu	rbine					
ump Depth	Capacity Ft. Inta	G.F	.w Ft.	Driller's Name:	2000	- 11.	d a la la	
		ke Depth	10-410(2) Rev. 6/95	(print or type)	UGKI	14	utchi	2011

V :LL COMPL		Please com <u>plate in</u> black ink or	(voe.)		2015/105	10 LL	·
F RMIT # 200		DCCODECH DI) #	COMPLETION DAT			D
		the number of wells drill	led	WELL USE: DEP/Pu			
	g wells to be cancell					524Other	
	$\sim dt$	reprovided in this report is acc	# Hitle] Jet 🛛 🕅	Auger Other	ſ
rout	No. of Bags		To (Ft.)	Measured Static Wate After Hours at	G.P.M. Meası	uring Pt. (Describe):	
Neat Cement:				Which is Ft. (Casing: [] Black Ste	i Adove [] Bei eel [] Galv.	[X PVC Other _	
Tentonite:	00	1.1.7 HARING AT	Coller	[] Open Hole [V]Screen	Depth (Ft.)	DRILL CUTTINGS	LOG Examine
VLL LOCATION 1 4 of	N: Site Address 38	414#Ave NE(Co 5	e: 28E	Casing Diameter & Depth (Ft.)	From To	cuttings every 20 ft. or a Note cavities, depth to p Color Grain Size	at formation changes. producing zones. e Type of Material
L^+itude		L'ongitude		Diameter	0 20		orele
	E STAMP	Sketch of well tocation on p		From O		·	
				Screened	i		
{		Lith Ave NE	18	Diameter 4			
t .							
ſ			TA				
				Liner [] or		· · · · · · · · · · · · · · · · · · ·	· · · · · · · · · · · · · · · · · · ·
	SIS WHEN REQUIRED		200	Casing []		····	
1 1	ppm	DudiAL N	EB	Diameter From			
{Lab Test] Field Test Kit	Give distances from septic or other reference points	tank and horse	To			
Pump Type		ųi					
[f Centrifugal		nersible []Turbine			<u></u>		
epower		G.P.M Depth Ft.		Driller's Name:	loger '	Hutchi	SON
(·				v	0		
							· .
ι.		•					
(

7 |___

. 3 SHALLON

, ,

ELL COMPLETION BEPORT (Please complete in black ink or type.) RMIT #QUALS BMIT #QUALS If permit is for multiple wells indicate the number of wells drilled	OWNER'S NAMEFlorida Unique I.D COMPLETION DATEFlorida Unique I.D WELL USE: DEP/PublicIrrigationDomesticMonitor _X HRS Limited62-524Other DRILL METHOD [X Rotary [] Cable Tool [] Combination [] Jet [] Auger Other
rout No. of Bags From (Ft.) To (Ft.) Neat Cement:	Measured Static Water Level Measured Pumping Water Level After Hours at G.P.M. Measuring Pt. (Describe): Which is Ft. {] Above {] Below Land Surface Casing: [] Black Steel [] Galv. _ PVC Other
entonite: ILL LOCATION: Site Address 38 at L/PAC DE (County) (allue	Casing Diameter From To Note cavities, depth to producing zones. & Depth (Ft.) From To Color Grain Size Type of Material Diameter Image: Color Grain Size Type of Material Image: Color Grain Size Type of Material From Image: Color Grain Size Type of Material Image: Color Grain Size Type of Material To Image: Color Grain Size Type of Material Image: Color Grain Size Type of Material To Image: Color Grain Size Type of Material Image: Color Grain Size Type of Material To Image: Color Grain Size Type of Material Image: Color Grain Size Type of Material To Image: Color Grain Size Type of Material Image: Color Grain Size Type of Material To Image: Color Grain Size Type of Material Image: Color Grain Size Type of Material Image: Color Grain Size Type of Material Image: Color Grain Size Type of Material Image: Color Grain Size Type of Material Image: Color Grain Size Type Type of Material Type T
CHEMICAL ANALYSIS WHEN REQUIRED fron:ppm Sulfate:ppm onde:ppm Li Lab Test [] Field Test Kit Pump Type Centrifugal [] Jet [] Submersible [] Turbine	Liner [] or Casing [] Diameter From To
Sepower Capacity G.P.M, Pump Depth Ft. Intake Depth Ft.	Driller's Name: DINTAM MOSES

{

7, Orel

ŧ

APPENDIX B

APPENDIX B LITHOLOGIC LOGS

, . . .

GOLDEN GATE WELL FIELD EXPLORATORY BORING PROGRAM LITHOLOGIC LOG FOR SOIL BORING B-1

SAMPLE DATE:	April 8, 2002
COLLECTED BY:	Dale Claytor
DESCRIBED BY:	Charles Makinde
WATER DEPTH:	

APPRO .

DEF	PTH	ELEV.		Sample	Blow	Cour	nt/ 6		
FROM	то	(MSL)	SOIL DESCRIPTION	No.	1st	2nd	3rd	4th	N
0	4		SAND, Fine Grained, Large Shells, Rock Fragments, Dark-Gray	1					
4.0	6		SAND, Fine Grained, Compacted, Orange to Tan	2	6	7	7	9	14
6	9		SAND, Fine Grained, Compacted, Orange	3	7	6	6	7	12
9	10		SILT, Minor Clay, Limestone Fragments, Yellowish-Gray	4	7	8	8	- 9	16
10	12		SILT, Trace Clay, Trace Limestone, Dark Gray	5	7	12	13	9	25
12	17		LIMESTONE, Trace Silt, Minor Sand, Gray	6	22	28			
17			LIMESTONE, Trace Sand, Shell Fragments, Gray	7					
							1		
			· · · · · · · · · · · · · · · · · · ·						
		İ							

SAMPLE DATE:May 18, 2002COLLECTED BY:Dale ClaytorDESCRIBED BY:Lauren MoyerWATER DEPTH:Content of the second secon

APPRO .

DEPTH ELEV.

Sample Blow Count/ 6

. . .

DEP	тн	ELEV.		Sample					
FROM	то	(MSL)	SOIL DESCRIPTION	No.	1st	2nd	3rd	4th	N
0	1		SAND, Fine Grained, Limestone Rock and Shell Fragments, Tan-Brown	1					
1.0	2		SAND, Fine Grained, Limestone Rock Fragments, Plant Debris, Rust-Brown	2					
2	6		SAND, Fine Grained, Yellow-Orange	3					
6	8		SAND, Fine to Medium Grained, Trace Limestone, Shell Fragments, Tan	4					
8	12		SAND, Fine to Medium Grained, Trace Limestone, Limestone Rock Fragments, Tan	5					
12	14		LIMESTONE, Fine to Medium Grained, Trace Sand, Rock and Shell Fragments, Tan-Gray	6					
14	15		LIMESTONE, Fine to Medium Grained, Trace Sand, Shell Fragments, Gray-Yellow	7					
15	20		LIMESTONE, Fine to Medium Grained, Trace Sand, Shell Fragments, Tan-Gray	8					
			· · · · · · · · · · · · · · · · · · ·						
L				, I					10000030000000

n:\hydro\Naples\Ggate\BORING B-3E

SAMPLE DATE: April 10, 2002 COLLECTED BY: Dale Claytor **DESCRIBED BY:** Charles Makinde WATER DEPTH:

APPRO .

DEPTH ELE				Sampl Blow Count/ 6					
FROM	то	(MSL)	SOIL DESCRIPTION	No.	1st	2nd	3rd	4th	N
0	5		SAND, Very Fine to Fine Grained, Large Shells, Limestone Rock Fragments, Tan-Gray	1	9	10	12	12	22
5.0	7		SAND, Very Fine to Fine Grained, White-Gray	2	10	29	50		79
7	7.5		SAND, Very Fine to Fine Grained, Minor Silt, Rusty Dark Brown	3	50				50R
7.5	20		LIMESTONE, Fine to Medium Grained, Gray	4	50				50R
								•••	
							{		
	· ·								
	··			ŀ					

n:\hydro\Naples\Ggate\Boring B-23

SAMPLE DATE:December 20 2001COLLECTED BY:Dale ClaytorDESCRIBED BY:Charles MakindeWATER DEPTH:______

APPRO .

DEPTH ELEV. Sample Blow Count/ 6 1st 2nd 3rd 4th No. FROM то (MSL) SOIL DESCRIPTION Ň SAND, Very Fine to Fine Grained, Limestone, Rock Fragments, Root Debris, Dark Bro SAND, Very Fine to Fine Grained, Limestone, dark-yellow. 5.5 SAND, Fine to Medium grained, Rock Fragments, Pale-Yellow. 5,75 5.5 5.75 LIMESTONE, Medium Grained Size, Shell Mold, Gray. LIMESTONE, Sand, Very Fine to Fine Grained, Silt, Trace Clay, Gray-Pile Yellow. 15 28 LIMESTONE, Minor Sand, Minor Silt, Gray. LIMESTONE, Fine to Medium Grained, Trace Sand, Fossil Fragments, Gray. 9 32 LIMESTONE, Fine to Medium Grained, Shell Fragments, Gray. 22 17 LIMESTONE, Fine to Medium Grained, Shell Fragments, Gray-Tan. LIMESTONE, Fine to Medium Grained, Shells, Shell Fragments, Gray-Tan, 17 33 LIMESTONE, Fine to Medium Grained, Abundant Shell Fragments, Dark Gray, LIMESTONE, Fine to Medium grained, Fossil Fragments, Gray. LIMESTONE, Fine to Medium Grained, Grav, LIMESTONE, Fine to Medium Grained, Gray to Tan. LIMESTONE, Fine to Medium Grained, Fossil Fragments, Gray. No Sample LIMESTONE, Fine to Medium Grained, Trace Fossil, Gray. LIMESTONE, Fine to Medium Grained, Gray, LIMESTONE, Fine to Medium Grained, Gray. LIMESTONE, Fine to Medium Grained, Fossil Fragments, Gray. LIMESTONE, Fine to Medium Grained, Fossil Fragments, Gray. LIMESTONE, Crystallized, Fossil Molds and Fragments, Porous, Gray. LIMESTONE, Calcite, Trace Fossil, Gray. LIMESTONE, Fine to Medium Grained, Calcite, Shell Fragments, Gray.

SAMPLE DATE: December 19, 2001 **COLLECTED BY:** Dale Claytor **DESCRIBED BY:** Charles Makinde WATER DEPTH:

APPRO .

	DEPTH ELE			Sampie	Blow Count/ 6 1st 2nd 3rd		ut/ o		
FROM	то	(MSL)	SOIL DESCRIPTION	No.	1st	2nd	3rd	4th	Ν
0	1		SAND, Very Fine to Fine Grained, Abundant Roots, Limestone Fragments, Dark Brown.	1					
1.0	3		SAND, Fine to Very Fine Grained, Limestone Fragments, Pale-Yellow.	2					
3	5		LIMESTONE, Fine to Medium Grained, Trace Sand, Gray-Pale Yellow.	3	6	7	4	8	11
5	8		LIMESTONE, Fine to Medium Grained, Trace Sand, Pile Yellow.	4	8	12	21	26	33
8	13		LIMESTONE, Fine to Medium Grained, Minor Sand, Fossil Fragments, Light Gray.	5	22	13	12	10	25
13	15		LIMESTONE, Fine to Medium Grained, Gray	6	18	15	21	23	36
15	20		LIMESTONE, Fine to Medium Grained, Gray	7	28	29			29
			\ \\ \ \ \ \\ \ \ \\ \ \\ \ \\	tl					
				·					

SAMPLE DATE: COLLECTED BY: DESCRIBED BY: WATER DEPTH:

L IL I		
BY:	Dale Claytor	
BY:	Charles Makinde	
FH:		

		APPRO		G	101	.			
DEP FROM	TH TO	ELEV. (MSL)	SOIL DESCRIPTION	Sample No.		2nd		4th	Ν
15	20		LIMESTONE, Medium Grained Size, Shell Fragments, Gray	1					
20.0	51		LIMESTONE, Medium Grained Size, Shell Fragments, Gray	2					
51	54		LIMESTONE, Medium Grained Size, Shell Fragments, Gray	3					
54	55		LIMESTONE, Medium Grained Size, Shell Fragments, Gray	4					
55	60		LIMESTONE, Medium Grained Size, Shell Fragments, Gray	5					
60	65		LIMESTONE, Medium Grained Size, Shell Fragments, Gray	6					
65	70		LIMESTONE, Medium Grained Size, Shell Fragments, Gray	7					
70	75		LIMESTONE, Medium Grained Size, Shell Fragments, Gray	8					
		-							
		1							
		1							
		1							
		-							
		+				<u> </u>			
								1	
		1				ŀ			
		1							
		<u> </u>				1	1		

SAMPLE DATE:	December 17 2001
COLLECTED BY:	Dale Claytor
DESCRIBED BY:	Charles Makinde
WATER DEPTH:	

APPRO .

1~

DEF	PTH	ELEV.		Sampl	Blow	v Cou	nt/ 6		
FROM	ТО	(MSL)	SOIL DESCRIPTION	No.	1st	2nd	3rd	4th	N
0	3.5		SAND, Fine to Very Fine grained, Roots, Minor Limestone, Dark Brown.						0
3.5	4		SAND, Fine to Very Fine, Limestone, big Shell Fragments, Gray to Tan.	2	6	5	7	7	12
4	5		SAND, Fine to Very Fine, Minor Limestone, Shell, Medium Size, Dark Brown.	3	21	25	27	24	52
5	7		SAND, Fine to Very Fine, Yellow, Minor Limestone, Gray.	4	12	10	17	5	27
7	10		LIMESTONE, Medium to Fine Grained, Minor Sand, Fossil Fragments, Light Gray.	5	5	6	6	7	12
10	16		LIMESTONE, Medium to Fine Grained, Trace Sand, Big shell, Light-Gray	6	6	7	7	8	14
16	20		LIMESTONE, Medium to Fine Grained, Trace Sand, Fossil Fragments, Gray	7	7	7	8	21	15
	:								
			· · · · · ·						
		1							
						Ì			
		1				İ –			

t

÷

n:\hydro\Napples\Ggate\Boring B-16ab

SAMPLE DATE: December 18, 2001 **COLLECTED BY:** Dale Claytor **DESCRIBED BY:** Charles Makinde WATER DEPTH:

APPRO .

DEP	TH	ELEV.		Sample	Blow	7 Cou	nt/ 6		
FROM	TO	(MSL)	SOIL DESCRIPTION	No.	1st	2nd	3rd	4th	N
0	3.5		SAND, Very Fine to Fine Grained, Wet, Limestone Fragments, Roots, Dark Brown.	1					
3.5	5		SILT, Abundant Roots, Pale-Dark Brown	2					
5	10		SAND, Very Fine to Fine Grained, Minor Limestone, Fossil Fragments, Gray-Yellow.	3					
10	15		SAND, Very Fine to Fine Grained, Fossil Fragments, Gray-Yellow.	4					
15	20		SAND, Very Fine Grained, Minor Limestone, Gray.	5					
20	25		CLAY, Trace Sand, Minor Limestone, Light Gray.	6					
25	30		SAND, Very Fine to Fine Grained, Silt, Trace Clay, Roots, Fossil Fragments, Dark-Gray.	7					
30	40		SAND, Fine to Medium Grained, Trace Silt, Trace Limestone, Light-Gray.	8					
						1			
l									

n:\hydro\Naples\Ggate\File

SAMPLE DATE:April 16, 2002COLLECTED BY:Dale ClaytorDESCRIBED BY:Charles MakindeWATER DEPTH:Charles Makinde

APPRO .

DEF	PTH	ELEV.		Sample	Blov	Blow Count/ 6		w Count/ 6			
FROM	то	(MSL)	SOIL DESCRIPTION	No.	1st	2nd	3rd	4th	Ň		
p	1		SAND, Very Fine to Fine Grained, Roots, Gray	1							
1.0	2		SILT, Trace Sand, Dark-Yellow	2							
2	3		SAND, Very Fine to Fine Grained, Light Gray	3							
3	4.5		SAND, Very Fine to Fine Grained, Dark Brown	4							
4.5	5.5		SAND, Very Fine Grained, Dark-Yellow	5				1			
5.5	6		SILT, Limestone Rock Fragments, Dark-Yellow	6							
6	8		CLAY, Tan-Yellow	7							
8	9		CLAY, Trace Silt, Gray	8							
9	12		CLAY, Trace Silt, Dark Brown to Gray	9							
		· · · · · · · · · · · · · · · · · · ·									
		.									
		····									
			· · · · · · · · · · · · · · · · · · ·								
		·····									
							-				
		····			<u> </u>						
[<u> </u>						
					<u> </u>						
				(I	1						

1.5

SAMPLE DATE:April 1, 2002COLLECTED BY:Dale ClaytorDESCRIBED BY:Charles MakindeWATER DEPTH:Charles Makinde

APPRO .

DEP	тн	ELEV.		Sample	Blow	v Cou	nt/ 6		
FROM	то	(MSL)	SOIL DESCRIPTION	No.	1st	2nd	3rd	4th	N
0	1		SAND, Very Fine to Fine Grain, Silty, Roots, Dark-Brown	1				Ċ	
1	4		SAND, Very Fine to Fine Grain, Light Gray	2					
4	6		SAND, Very Fine to Fine Grain, Slightly Silty, Reddish-Brown	3					
6	8		SAND, Very Fine to Fine Grain, Dark Brown	4					
8	9		SAND, Very Fine to Fine Grain, Minor Silt, Pale-Brown	5					
9	10		SILT, Slightly Clayey, Dark Brown to Gray	6					
10	12		CLAY, Trace Sand, Dark Brown to Gray	7					
12	14		CLAY, Minor Sand, Shell Fragments, Gray	8					
14	17		CLAY, Trace Silt, Shell Fragments, Rock Fragments, Gray	9					
17	20		SILT, Trace Clay, Shell Fragments, Trace Limestone, Gray	10					
20	26		SHELL. Minor Silt, Minor Sand, Gray	11					
26	30		SAND, Shelly, Gray-Tan	12					
30	35		CLAY, Shelly, Gray-Tan	13					
35	40		SHELL, Slightly Clayey, Gray-White	14					
40	45		SHELL, Slightly Clayey, Gray-White	15					
45	50		SHELL, Slightly Clayey, Gray-White	16					
50	53		SHELL, Minor-Trace Clay, pale Gray-White	17					
53	60		LIMESTONE, Minor Shell, Light Gray	18		[
60	65		LIMESTONE, Slight Shell, Light Gray	19					
65	70		LIMESTONE, Shelly, Light Gray to White	20					
70	75		LIMESTONE, Shelly, Light Gray to White	21		<u> </u>			
75	80		LIMESTONE, Shelly, Light Gray to White	22					
					 	<u> </u>			

 SAMPLE DATE:

 COLLECTED BY:
 Dale Claytor

 DESCRIBED BY:
 Charles Makinde

 WATER DEPTH:

APPRO .

DEP	тн	ELEV.		Sample Blow Count/ 6 No. 1st 2nd 3rd					
FROM	то	(MSL)	SOIL DESCRIPTION	No.	1st	2nd	3rd	4th	N
0	3		SAND, Very Fine to Fine Grained, Roots, Gray-Brown	1					
3.0	4		SAND, Very Fine to Find Grained Size, Orange to Gray	2	10	15	20	45	35
4	6		SAND, Very Fine Grained, Limestone Rock Fragments, Yellowish-Gray	3	15	17	17	18	34
6	13		LIMESTONE, Fine to Medium Grained, Gray.	4	10	12	12	13	24
14	16		LIMESTONE, Fine to Medium Grained, Shell Fragments, Gray.	5	10	15	17	20	32
16	18		LIMESTONE, Fine to Medium Grained, Shell Fragments, Gray.	6	8	7	4	4	11
			· · · · · · · · · · · · · · · · · · ·						
						<u> </u>			
		** ***							
			· · · · · · · · · · · · · · · · · · ·						
								·	
			······································						
						<u> </u>		·•-	
		1							
			۶ <u>ــــــــــــــــــــــــــــــــــــ</u>						
			1						

n:\hydro\Naples\Ggate\Boring B-24

SAMPLE DATE: December 27, 2001 COLLECTED BY: **DESCRIBED BY:** WATER DEPTH:

Dale Claytor Charles Makinde

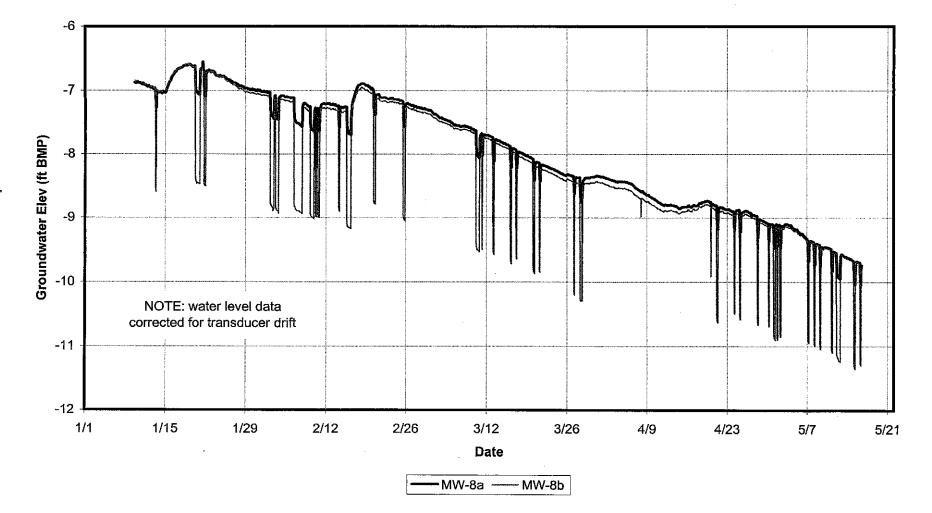
APPRO .

DEP	TH	ELEV.		Sample	Blow	v Cou	nt/ 6		
FROM	то	(MSL)	SOIL DESCRIPTION	No.	1st	2nd	3rd	4th	N
0	3.5		SILT, Minor Clay, Organics, Dark-Brown.	1					
3.5	4		SILT, Trace Clay, Sand, Rock Fragments, Gray	2					
4	5		SAND, Very Fine to Fine Grained, Dark Brown.	3					
5	10		SAND, Very Fine to Medium Grained, Minor Limestone and Shell Fragments, Dense, Trace Clay, Gray	4					
10	15		SAND, Very Fine to Medium Grained, Minor Limestone, Shell Fragments, Gray,	5					
15	18		SAND, Medium Grained, Minor Limestone, Shell Fragments, Trace Clay, Gray	6					
18	20		SAND, Medium Grained, Minor Limestone, Shell Fragments, Trace Clay, Gray	7					
25	30		SAND, Fine to Medium Grained, Trace Limestone, Shell Fragments, Gray.	8					
30	35		SAND, Fine to Medium Grained, Minor Limestone, Shell Fragments, Light Gray	9					
35	40		SAND, Minor Limestone, Clay, Light to Dark Gray.	10					
40	45		LIMESTONE, Partially Crystallized, Minor Sand, Shell Fragments, Gray.	11					
45	50		LIMESTONE, Partially Crystallized, Dark Gray.	12					
50	55		LIMESTONE, Fine to Medium Grained, Trace Sand, Light Gray.	13					
55	60		LIMESTONE, Fine to Medium Grained, Trace Sand, Light Gray	14					
60	70		LIMESTONE, Fine to Medium Grained, Trace Sand, Light Gray	15					
					1				
							1		

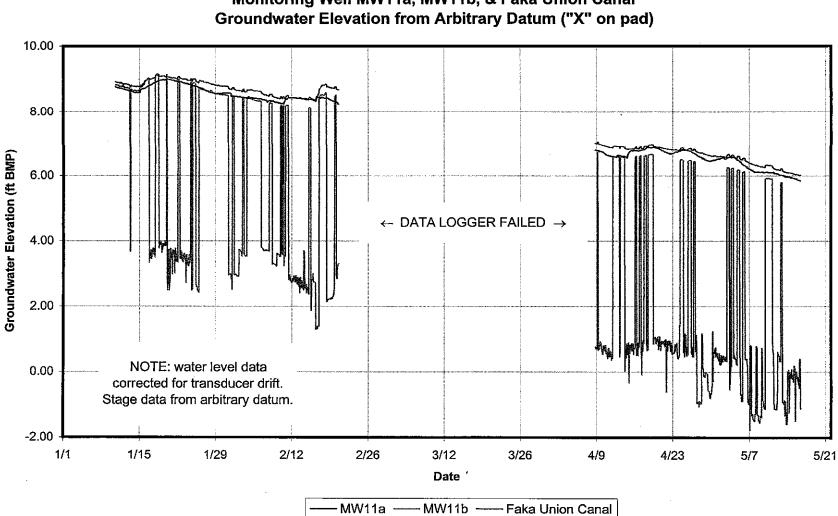
APPENDIX C

APPENDIX C BACKGROUND HYDROLOGIC DATA

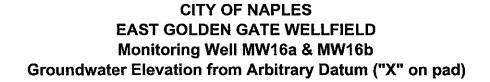


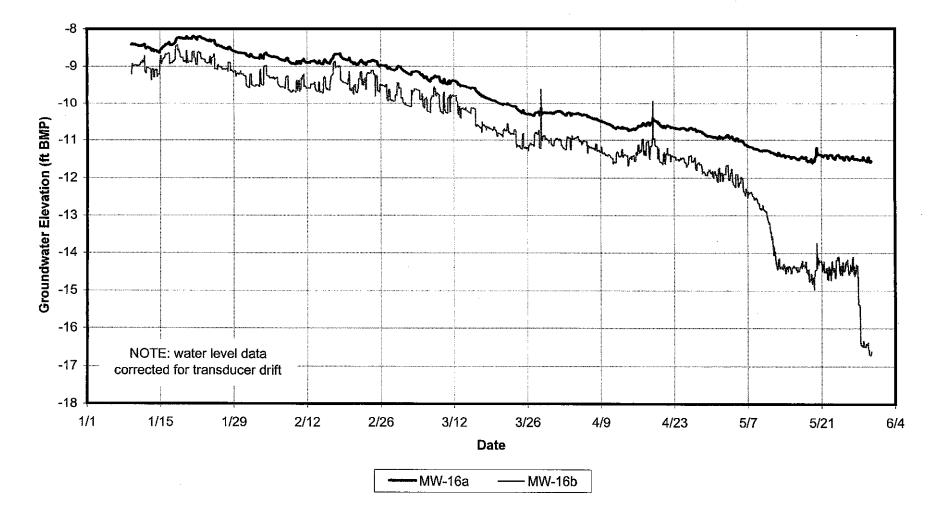


N:\HYDRO\NAPLES\GGATE 99.0010.007\APT Report\Appendices\App C\MW8.XLS / MW8.XLS / 5-16 corrected

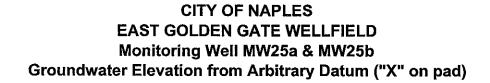


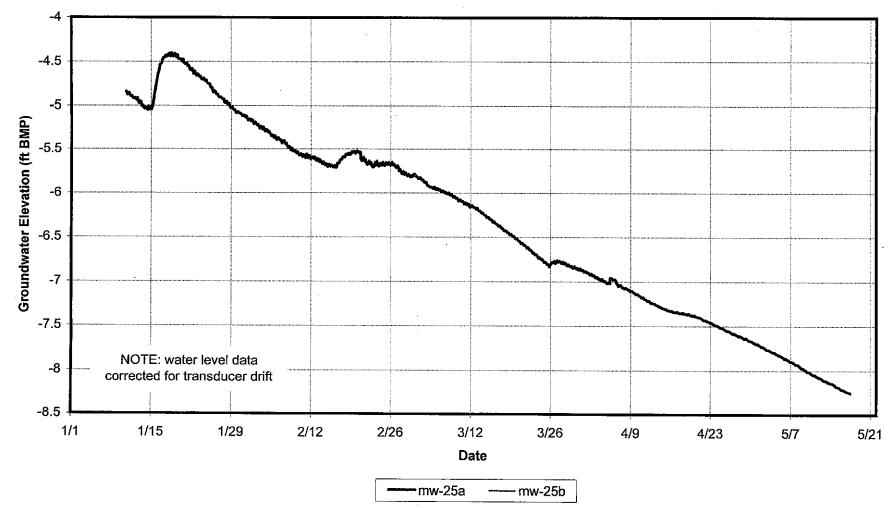
CITY OF NAPLES EAST GOLDEN GATE WELLFIELD Monitoring Well MW11a, MW11b, & Faka Union Canal Groundwater Elevation from Arbitrary Datum ("X" on pad





N:\HYDRO\NAPLES\GGATE 99.0010.007\APT Report\Appendices\App C\MW16.XLS / MW16.XLS / Chart1





1

N:\HYDRO\NAPLES\GGATE 99.0010.007\Monitor Well Data\MW25.XLS / MW25.XLS / Chart1

APPENDIX D

APPENDIX D CRDT DATA - WELL #3

CRDT Well #3
RAW DATA

Date	mw3a	mugh		mw3d	mw3e	mw3f	canal rair	0.000
7/16/02 12:23:08	11.13	mw3b 32.83	mw3c 10.81	16.28	7.61	15.7	canarian 5	i gauge 0
7/16/02 12:23:10	11.13	32.83	10.81	16.25	7.62	15.7	4.99	ŏ
7/16/02 12:23:11	11.12	32.83	10.81	16.25	7.61	15.7	4.99	õ
7/16/02 12:23:13	11.13	32.85	10.81	16.25	7.61	15.7	5	Ō
7/16/02 12:23:14	11.13	32.83	10.81	16.24	7.61	15.7	5	0
7/16/02 12:23:15	11.13	32.83	10.81	16.24	7.61	15.7	5	0
7/16/02 12:23:17	11.12	32.83	10.81	16.25	7.61	15,7	5	0
7/16/02 12:23:18	11.12	32.83	10.81	16.25	7.61	15.7	5	0
7/16/02 12:23:20	11.12	32.85	10,81	16.25	7.61	15.7	4.99	0
7/16/02 12:23:21	11.12	32.83	10.81	16.25	7.61	15.7	4.99	0
7/16/02 12:23:22	11.12	32.81	10.81	16.24	7.61	15.7	4.99	0
7/16/02 12:23:24	11.12	32.83	10.81	16.24	7.61	15.7	4.98	0
7/16/02 12:23:25	11.13	32.83	10.81	16.23	7,61	15.7	4.99	0
7/16/02 12:23:27	11.13	32.83	10.81	16.24	7.61	15.7	4.99	0
7/16/02 12:23:28	11.13	32.83	10.81	16.25	7,61	15,7	4,99	0
7/16/02 12:23:29	11.13	32.83	10.81	16.25	7.61	15.69 15.7	4.99 4.99	0 0
7/16/02 12:23:31 7/16/02 12:23:32	11.12 11.13	32.81 32.83	10.81 10.81	16.25 16.25	7.61 7.61	15.7	4.99	0
7/16/02 12:23:32	11.13	32.83	10.81	16.25	7.61	15.7	4.99	0
7/16/02 12:23:35	11.13	32.83	10.81	16.25	7.61	15.7	4.98	Ő
7/16/02 12:23:36	11.12	32.85	10.81	16.24	7.61	15.69	4,98	ŏ
7/16/02 12:23:38	11.12	32.83	10.81	16.24	7.61	15.7	4,98	ŏ
7/16/02 12:23:39	11.12	32.83	10.81	16.25	7.61	15.7	4.98	Ő
7/16/02 12:23:41	11.12	32.83	10.81	16.24	7.61	15.7	4.98	Ō
7/16/02 12:23:42	11.13	32.83	10.81	16.25	7.61	15.7	4,98	Ō
7/16/02 12:23:43	11.12	32.81	10.81	16.25	7.61	15.7	4.98	0
7/16/02 12:23:45	11.13	32.83	10.81	16.25	7.61	15.7	4.98	0
7/16/02 12:23:48	11.12	32.83	10.81	16.25	7.61	15.7	4.98	0
7/16/02 12:23:49	11.12	32.83	10.81	16.24	7.61	15.7	4.98	0
7/16/02 12:23:51	11.12	32.83	10.81	16.24	7.61	15.7	4.98	0
7/16/02 12:23:52	11.12	32.81	10.81	16.25	7.61	15.7	4.98	0
7/16/02 12:23:53	11.13	32.83	10.81	16.24	7.61	15.7	4.98	0
7/16/02 12:23:55	11.12	32.83	10.81	16.23	7.61	15.7	4.98	0
7/16/02 12:23:56	11.13	32.83	10.81	16.25	7.61	15.7	4.98	0
7/16/02 12:23:58	11.13	32.83	10.81	16.25	7.61	15.7	4.98	0
7/16/02 12:23:59	11.12	32.83	10.81	16.25	7.61	15.7	4.98	0
7/16/02 12:24:01	11.13	32.83	10.81	16.24	7.61	15.7	4.98	0
7/16/02 12:24:02 7/16/02 12:24:03	11.12 11.13	32.83 32.83	10.81 10.81	16.25 16.25	7.61 7.61	15.7 15.7	4.98 4.98	0 0
7/16/02 12:24:03	11.13	32.83	10.81	16.25	7.61	15.69	4.98	0
7/16/02 12:24:04	11.13	32.83	10.81	16.25	7.61	15.09	4.90	0
7/16/02 12:24:00	11.12	32,83	10.81	16.24	7.61	15.7	4.97	ŏ
7/16/02 12:24:08	11.13	32.83	10.81	16.25	7.61	15.7	4.97	ŏ
7/16/02 12:24:09	11.12	32,83	10,81	16.25	7.61	15.7	4.97	õ
7/16/02 12:24:11	11.12	32.83	10.81	16.24	7.61	15.7	4,97	Ō
7/16/02 12:24:12	11.12	32.83	10.81	16.25	7.61	15.7	4.98	Ó
7/16/02 12:24:13	11.13	32.85	10.81	16.24	7.61	15.7	4.97	0
7/16/02 12:24:14	11.13	32.83	10.81	16.25	7.61	15.7	4.97	0
7/16/02 12:24:16	11.12	32.83	10.81	16.25	7.61	15.7	4.97	0
7/16/02 12:24:17	11.13	32.83	10.81	16.24	7.61	15.7	4.97	0
7/16/02 12:24:18	11.13	32,85	10.81	16.24	7.61	15.7	4.97	0
7/16/02 12:24:19	11,13	32.14	10.81	16.24	7.61	15.7	4.97	0
7/16/02 12:24:21	11.12	32,98	10.81	16.24	7.61	15.7	4.97	0
7/16/02 12:24:22	11.13	31.94	10.81	16.23	7,61	15.7	4.97	0
7/16/02 12:24:23	11.13	31.88 32.2	10.81 10.81	16.21	7.61	15.7	4.97	0
7/16/02 12:24:26 7/16/02 12:24:27	11.13 11.12	32.2	10.81	16.15 16.12	7.61 7.61	15.7 15.7	4.97 4.97	0
7/16/02 12:24:29	11.12	32.38	10.81	16.1	7.61	15.7	4.97	0
7/16/02 12:24:29	11.13	32.40	10.81	16.1	7.61	15.7	4.97	0 0
7/16/02 12:24:31	11.13	32.48	10.81	16.11	7.61	15.7	4.97	ō
7/16/02 12:24:31	11.13	32.46	10.81	16.1	7.61	15.7	4.97	0
7/16/02 12:24:32	11.13	32.48	10.81	16.11	7.61	15.7	4.97	0
7/16/02 12:24:35	11.12	32.57	10.81	16.11	7.61	15.7	4.97	Ö
7/16/02 12:24:36	11.13	32.64	10.81	16.12	7.61	15.7	4.97	Ő
7/16/02 12:24:37	11.12	32.66	10.81	16.11	7.61	15.7	4.97	ŏ
7/16/02 12:24:39	11.13	32.64	10.81	16.12	7.61	15.71	4.97	Ō
7/16/02 12:24:40	11.12	32.61	10.81	16.13	7.61	15.7	4:97	Ó
7/16/02 12:24:41	11.12	32.64	10.81	16.13	7.61	15.7	4.97	0
7/16/02 12:24:42	11.12	32.66	10.81	16.15	7.61	15.7	4.96	0
7/16/02 12:24:44	11.12	32.7	10.81	16.15	7.61	15.69	4.96	0
7/16/02 12:24:45	11.13	32.7	10.81	16,15	7.61	15.7	4.96	0

Date	mw3a	mw3b	mw3c	mw3d	mw3e	mw3f	canal lair	gauge
7/16/02 12:24:46	11.13	32.7	10.81	16.17	7.61	15.69	4.97	0
7/16/02 12:24:47	11.12	32.72	10.81	16.17	7.61	15.7 15.7	4.96 4.96	0
7/16/02 12:24:49 7/16/02 12:24:50	11.13 11.13	32.18 32.46	10.81 10.81	16.17 16.17	7.61 7.61	15.7	4.96	0 0
7/16/02 12:24:51	11.12	31.99	10.81	16,17	7.61	15.7	4.96	ŏ
7/16/02 12:24:52	11.13	31.77	10.81	16.15	7.61	15,69	4.96	Ō
7/16/02 12:24:54	11.13	31.94	10.81	16.1	7.61	15.7 1	4.96	0
7/16/02 12:24:55	11.13	32.07	10.81	16,09	7,61	15.69	4.96	0
7/16/02 12:24:56	11.13	32.2	10.81	16.07	7.61	15.69	4.96	0
7/16/02 12:24:57	11.13 11.13	32.35	10.81	16.06	7.61 7.61	15.7 15.69	4.96 4.96	0 0
7/16/02 12:24:59 7/16/02 12:25:01	11.13	32.42 32.44	10.81 10.81	16.06 16.06	7.61	15.69	4,96	0
7/16/02 12:25:03	11.13	32.44	10.81	16.07	7.61	15.7	4.96	õ
7/16/02 12:25:04	11.12	32.48	10.81	16.07	7.61	15.7	4.96	0
7/16/02 12:25:05	11.13	32,57	10.81	16.08	7.62	15.7	4.96	0
7/16/02 12:25:06	11.13	32.59	10.81	16.08	7.61	15.69	4.96	0
7/16/02 12:25:08	11.13	32.59	10.81	16.09	7.61	15.69	4.96	0
7/16/02 12:25:09 7/16/02 12:25:10	11.13 11.13	32.59 32.57	10.81 10.81	16.08 16.1	7.61 7.61	15.69 15.69	4.96 4.96	0
7/16/02 12:25:11	11.13	32.61	10.81	16.1	7.61	15.69	4.96	ő
7/16/02 12:25:13	11.13	32.64	10.81	16.1	7.61	15.69	4.96	ŏ
7/16/02 12:25:14	11,13	32.68	10.81	16.1	7.61	15.68	4.96	0
7/16/02 12:25:15	1 1 .13	32.68	10.81	16.1	7.61	15,68	4,96	0
7/16/02 12:25:16	11.13	32.68	10.81	16.13	7.61	15.69	4.96	0
7/16/02 12:25:18	11.12 11.13	32.66	10.81 10.81	16.12 16.12	7.61 7.61	15.68 15.69	4.96 4.96	0 0
7/16/02 12:25:19 7/16/02 12:25:20	11.13	32.68 32.68	10.81	16.12	7.61	15.68	4.96	0
7/16/02 12:25:22	11.13	32.7	10.81	16.15	7.61	15.7	4.96	ŏ
7/16/02 12:25:23	11.12	32.74	10.81	16.15	7.61	15.69	4.95	ō
7/16/02 12:25:24	11.13	32.74	10.81	16.16	7.61	15.7	4.96	0
7/16/02 12:25:25	11.12	32.72	10.81	16.18	7.61	15.69	4.95	0
7/16/02 12:25:27	11.13	32.72	10.81	16.17	7,61	15.69	4.96	0
7/16/02 12:25:28 7/16/02 12:25:29	11.13 11.13	32.72 32.72	10.81 10.81	16.17 16.18	7.61 7.61	15.69 15.68	4.96 4.96	0 0
7/16/02 12:25:30	11.13	32.72	10.81	16,18	7.61	15.69	4.90	0
7/16/02 12:25:32	11.12	32.74	10.81	16.18	7.61	15.69	4.95	õ
7/16/02 12:25:33	1 1 .13	32.77	10.81	16.18	7.61	15.69	4.96	0
7/16/02 12:25:34	11.12	32.74	10.81	16.18	7.61	15.69	4.95	0
7/16/02 12:25:37	11.13	32.74	10.81	16.19	7.61	15.69	4.95	0
7/16/02 12:25:38	11.13	32.77	10.81	16.2	7.61	15.69	4.95	0
7/16/02 12:25:39 7/16/02 12:25:41	11.12 11.12	32.77 32.79	10.81 10.81	16.2 16.2	7.61 7.61	15.69 15.68	4.95 4.95	0 0
7/16/02 12:25:42	11.13	32.77	10.81	16.2	7.61	15.7	4.95	Ö
7/16/02 12:25:43	11.13	32.79	10.81	16.2	7.61	15.7	4.95	Ő
7/16/02 12:25:44	11.13	32.79	10.81	16.21	7.61	15.69	4.95	0
7/16/02 12:25:46	11.13	32.79	10.81	16.21	7.61	15.69	4.95	0
7/16/02 12:25:47	11.13	32,79	10.81	16.2	7.62	15.69	4.95	0
7/16/02 12:25:48 7/16/02 12:25:49	11.13 11.13	32.79 32.79	10.81 10.81	16.21 16.21	7.61 7.61	15.68 15.7	4.94 4.95	0 0
7/16/02 12:25:51	11.13	32.79	10.81	16.21	7.61	15.69	4.95	ŏ
7/16/02 12:25:52	11.13	32.77	10.81	16.22	7.61	15.69	4,95	ō
7/16/02 12:25:53	11.13	32,79	10.81	16.21	7.61	15.69	4.95	0
7/16/02 12:25:55	11.13	32.79	10.81	16.22	7.61	15.7	4.95	0
7/16/02 12:25:56	11.13	32.79	10.81	16.22	7.61	15.68	4.94	0
7/16/02 12:25:57 7/16/02 12:25:58	11.13 11.12	31.97 31.53	10.81 10.81	16.22 16.22	7.61 7.61	15.69 15,7	4.95 4.95	0 0
7/16/02 12:26:00	11.13	30.54	10.81	16.19	7.61	15.7	4.95	õ
7/16/02 12:26:01	11.13	29.5	10.81	16.15	7.61	15.69	4.95	õ
7/16/02 12:26:02	11.13	28.52	10.81	16.08	7.62	15.69	4.94	0
7/16/02 12:26:03	11.13	27.57	10.81	16	7.61	15.7	4.95	0
7/16/02 12:26:05	11.13	26.72	10.81	15.92	7.61	15.69	4.95	0
7/16/02 12:26:06 7/16/02 12:26:07	11.13 11.13	25.9 25.19	10.81 10.81	15.84 15.74	7.61 7.61	15.69 15.69	4.95	0
7/16/02 12:26:07	11.13	25,19	10.81	15.74	7.61	15.69	4.94 4.94	0 0
7/16/02 12:26:10	11.13	23.89	10.81	15.54	7.61	15.69	4.94	0
7/16/02 12:26:11	11.13	23.26	10.82	15.43	7.61	15.69	4.94	õ
7/16/02 12:26:14	11.13	22.05	10. 81	15.18	7.62	15.69	4.95	Ō
7/16/02 12:26:15	11.13	21.57	10.81	15.07	7.61	15.68	4.94	0
7/16/02 12:26:16	11.13	21.12	10.81	14.96	7.61	15.68	4.94	0
7/16/02 12:26:17 7/16/02 12:26:19	11.12 11.13	20.7 20.31	10.81 10.81	14.85 14.74	7.61 7.61	15.68	4.94	0
7/16/02 12:26:19	11.13	20.31	10.81	14.74	7.61	15.68 15.68	4,95 4,94	0 0
7/16/02 12:26:21	11.13	19.56	10.81	14,55	7.61	15.68	4.95	0
7/16/02 12:26:23	11.13	19.21	10.81	14.43	7.61	15.67	4.94	õ

 $\int_{-\infty}^{\infty}$

į.

Date	mw3a	mw3b	mw3c	mw3d	mw3e	mw3f	canal a in	gauge
7/16/02 12:26:24	11,13	18.86	10.81	14.33	7.61	15.67	4.94	0
7/16/02 12:26:25	11.13	18.56	10.81	14.23	7.61	15.67	4.94	0
7/16/02 12:26:26	11.13	18.26	10.81	14.14	7.61	15,65	4.94	0
7/16/02 12:26:28	11.13	18	10.81	14.06	7,61	15.66	4.94	0
7/16/02 12:26:29 7/16/02 12:26:30	11.13 11.13	17.72	10.81	13.95	7.61 7.61	15.65 15.66	4,94 4.94	0
7/16/02 12:26:30	11.13	17.46 17.2	10.81 10.81	13,87 13,78	7.61	15.65	4.94 4.94	0
7/16/02 12:26:33	11.13	16.96	10.81	13.69	7.61	15.64	4.94	ő
7/16/02 12:26:33	11.13	16.74	10.81	13.61	7.61	15.63	4.94	Ö
7/16/02 12:26:35	11.13	16.5	10.81	13.52	7.61	15.61	4.94	õ
7/16/02 12:28:36	11.13	16.29	10.81	13.45	7.61	15.63	4.94	Ō
7/16/02 12:26:38	11.13	16.09	10,81	13.38	7.61	15.61	4.94	0
7/16/02 12:26:39	11.13	15.92	10.81	13.3	7.61	15.61	4.94	0
7/16/02 12:26:40	11.13	15.72	10.81	13.23	7.61	15.59	4.94	0
7/16/02 12:26:41	11.13	15.55	10.81	13.16	7.61	15.59	4.94	0
7/16/02 12:26:42	11.13	15.4	10.81	13.08	7.61	15.59	4.94	0
7/16/02 12:26:44	11.13	15.22	10.81	13.03	7.61	15.58	4.94	0
7/16/02 12:26:45	11.13	15.07	10.81	12.94	7.61	15.57	4.94	0
7/16/02 12:26:46	11.13	14.9	10.81	12.88	7.61	15.57	4.94	0
7/16/02 12:26:49	11.13	14.6	10.82	12.73	7.62	15.55	4.94	0
7/16/02 12:26:50	11.13	14.45	10.81	12.68	7.61	15.55	4.94	0 0
7/16/02 12:26:52	11.13 11.13	14.32	10.81	12.62	7.61 7.61	15.55 15.54	4.94 4.94	0
7/16/02 12:26:53 7/16/02 12:26:54	11.13	14.21 14.08	10.81 10.81	12.56 12.52	7.62	15.53	4.94	0
7/16/02 12:26:56	11.13	13.93	10.81	12.32	7.61	15,53	4.94	0 0
7/16/02 12:26:57	11.13	13.82	10.81	12.41	7.61	15.52	4.94	ō
7/16/02 12:26:58	11.12	13.67	10.81	12.36	7.61	15.5	4.94	Ō
7/16/02 12:26:59	11.13	13.51	10.81	12.29	7.61	15.5	4.94	0
7/16/02 12:27:01	11.13	13.41	10.81	12.26	7.62	15.51	4.94	0
7/16/02 12:27:02	11.12	13.28	10.81	12.21	7.62	15.51	4.94	0
7/16/02 12:27:03	11.13	13.19	10.81	12.16	7.61	15.48	4.94	0
7/16/02 12:27:04	11.13	13.06	10.81	12.11	7.62	15.47	4.94	0
7/16/02 12:27:06	11.13	12.95	10.81	12.07	7.61	15.47	4.94	0
7/16/02 12:27:07	11.13	12.84	10.81	12.03	7.61	15.47	4.94	0
7/16/02 12:27:08	11.13	12.71	10.81	11.99	7.61	15.46	4.94	0
7/16/02 12:27:09	11.13	12.63	10.81	11.94	7.61	15.44	4.94	0
7/16/02 12:27:11	11.13	12.54	10.81	11.9	7.62	15.44	4.94	0
7/16/02 12:27:12	11.13	12.43	10.81	11.87	7.62	15.44	4.94	0
7/16/02 12:27:13	11.13	12.34	10.81	11.84	7.62	15.41	4.94	0
7/16/02 12:27:14	11.13	12.24	10.81	11.8	7.61	15.41	4.94	0 0
7/16/02 12:27:15 7/16/02 12:27:17	11.13 11.13	12.17 12.06	10.81 10.81	11.76 11.72	7.61 7.62	15.41 15.41	4.94 4.94	0
7/16/02 12:27:18	11.13	12.00	10.81	11.68	7.61	15.41	4.94	ō
7/16/02 12:27:19	11.13	11.93	10.81	11.65	7.61	15.4	4.94	ŏ
7/16/02 12:27:20	11.13	11.89	10.81	11.6	7.62	15.39	4.94	ő
7/16/02 12:27:22	11.13	11.78	10.81	11.58	7.62	15.39	4.94	ō
7/16/02 12:27:25	11.13	11.65	10.81	11.5	7.61	15.37	4.94	Ō
7/16/02 12:27:26	11.13	11.61	10.81	11.48	7.62	15.35	4.94	0
7/16/02 12:27:27	11.12	11.54	10.81	11.44	7.61	15.35	4.94	0
7/16/02 12:27:29	11.13	11.48	10.81	11.41	7.61	15.35	4.94	0
7/16/02 12:27:30	11.12	11.44	10.81	11.39	7.61	15.34	4.94	0
7/16/02 12:27:31	11.13	11.39	10.81	11.36	7.61	15.34	4.94	0
7/16/02 12:27:32	11.12	11.37	10.81	11.34	7.62	15,34	4.93	0
7/16/02 12:27:34	11.13	11.35	10.81	11.32	7.62	15.32	4.94	0
7/16/02 12:27:35	11.13	11.31	10.81	11.28	7.61	15.32	4.94	0
7/16/02 12:27:36	11.13	11.28	10.81	11.25	7.61	15.32	4.94	0
7/16/02 12:27:37	11.13	11.26	10.81	11.24	7.61 7.61	15.3	4.94	0
7/16/02 12:27:39	11.13 11.12	11.24 11.24	10.81 10.81	11.2 11.2	7.61	15.3 15.3	4.94 4.94	0 0
7/16/02 12:27:40 7/16/02 12:27:41	11.12	11.24	10.81	11.16	7.61	15.29	4.94 4.94	0
7/16/02 12:27:41	11.12	11.24	10.81	11.15	7.61	15.28	4.93	0
7/16/02 12:27:42	11.12	11.22	10.81	11.12	7.61	15.29	4,94	Ő
7/16/02 12:27:45	11.13	11.2	10.81	11.11	7.61	15.27	4.93	ō
7/16/02 12:27:46	11.12	11.22	10.81	11.09	7.62	15.27	4.93	Ő
7/16/02 12:27:47	11.13	11.22	10.81	11.08	7.61	15.27	4.94	õ
7/16/02 12:27:48	11.12	11.24	10.81	11.07	7.61	15.27	4.93	Õ
7/16/02 12:27:50	11.12	11.26	10.81	11.05	7.61	15.25	4.94	0
7/16/02 12:27:51	11.13	11.28	1 0.81	11.02	7.61	15.25	4.94	0
7/16/02 12:27:52	11.12	11.31	10.81	11.01	7.62	15.25	4.93	0
7/16/02 12:27:53	11.13	11.35	10.81	10.99	7.61	15.25	4.93	0
7/16/02 12:27:55	11.13	11.39	10.81	10.98	7.61	15.24	4.93	0
7/16/02 12:27:56	11.13	11.44	10.81	10.97	7.62	15.24	4.94	0
7/16/02 12:27:57	11.13	11.5	10.81	10.96	7.61	15.22	4.94	0
7/16/02 12:27:58	11.13	11.56	10.81	10.94	7.62	15.22	4.94	0

ſ

Date	mw3a	mw3b	mw3c	mw3d	mw3e	mw3f	canal lain	
7/16/02 12:28:02	11.13	11.76	10.81	10.93	7.61	15.2	4.93	0
7/16/02 12:28:03 7/16/02 12:28:04	11.13 11.13	11.85 11.93	10.81 10.81	10.92 10.9	7.62 7.61	15.2 15.19	4.93 4.94	0 0
7/16/02 12:28:05	11.13	12.02	10.81	10.9	7.61	15.19	4.93	ő
7/16/02 12:28:07	11.13	12.11	10.81	10.9	7.61	15.18	4.93	ŏ
7/16/02 12:28:08	11.13	12.19	10.81	10.89	7.62	15.18	4,93	ō
7/16/02 12:28:09	11.13	12.26	10.81	10.89	7.61	15.18	4.93	0
7/16/02 12:28:10	11.13	12.34	10.81	10.9	7.61	15.18	4.93	0
7/16/02 12:28:12	11.13	12.43	10.81	10.89	7.61	15.18	4.93	0
7/16/02 12:28:13	11.13	12.5	10.81	10.89	7.62	15.17	4.93	0
7/16/02 12:28:14	11.13	12.54	10.81	10.9	7.62	15.17	4.93	0
7/16/02 12:28:15	11.13	12.6	10.81	10.89	7.62	15.17	4.93	0
7/16/02 12:28:16 7/16/02 12:28:18	11.13 11.13	12.67 12.71	10.81 10.81	10.9 10.9	7.61 7.61	15.16 15.16	4.93 4.93	0 0
7/16/02 12:28:18	11.13	12.78	10.81	10.9	7.62	15.15	4.93	ŏ
7/16/02 12:28:20	11.13	12.8	10.81	10.92	7.61	15,15	4.93	õ
7/16/02 12:28:21	11.12	12.86	10.81	10.92	7.62	15.15	4.93	0
7/16/02 12:28:23	11.12	12.91	10.81	10.92	7.61	15.14	4.93	0
7/16/02 12:28:24	11.12	12.95	10.81	10.93	7.61	15.14	4.93	0
7/16/02 12:28:25	11.13	12.99	10.81	10.92	7.61	15.14	4.93	0
7/16/02 12:28:26	11.13	13.04	10.81	10.94	7.62	15.14	4.93	0
7/16/02 12:28:28	11.12	13.06	10.81	10.94	7.61	15.13	4.93	0
7/16/02 12:28:29	11.12 11.13	13.08	10.81	10.94	7.62 7.61	15.13 15.13	4.93 4.93	0 0
7/16/02 12:28:30 7/16/02 12:28:31	11.12	13.12 13.15	10.81 10.81	10.95 10.95	7.62	15.13	4.93	ŏ
7/16/02 12:28:33	11.13	13.17	10.81	10.96	7.61	15.13	4.93	ő
7/16/02 12:28:34	11.13	13.21	10.81	10.96	7.61	15.12	4,93	õ
7/16/02 12:28:37	11.13	13.32	10.81	10.97	7.62	15.11	4.93	0
7/16/02 12:28:38	11.13	13.32	10.81	10.98	7.61	15.12	4.93	0
7/16/02 12:28:40	11.13	13.36	10.81	10.99	7.61	15.11	4.93	0
7/16/02 12:28:41	11.13	13.38	10.81	10,99	7.62	15.09	4.93	0
7/16/02 12:28:42	11.13	13.41	10.81	11	7.61	15.09	4.93	0
7/16/02 12:28:43	11.12	13.43	10.81	11	7.61	15.09	4.93	0
7/16/02 12:28:44	11.13	13.47	10.81	10.99	7,61	15.11	4.93	0
7/16/02 12:28:46 7/16/02 12:28:47	11.13 11.12	13.49 13.49	10.81 10.81	11 10.99	7.61 7.61	15.09 15.08	4.93 4.93	0 0
7/16/02 12:28:48	11.12	13.56	10.81	11.01	7.61	15.09	4.93	0
7/16/02 12:28:49	11.12	13.56	10.81	11.01	7.61	15.09	4.93	Ö
7/16/02 12:28:51	11.13	13.56	10.81	11.02	7.62	15.08	4,93	õ
7/16/02 12:28:52	11.12	13.56	10.81	11.01	7.61	15.08	4.93	0
7/16/02 12:28:53	11.13	13.58	10.81	11.02	7.61	15.08	4.93	0
7/16/02 12:28:54	11.12	13.58	10.81	11.02	7.61	15.08	4.93	0
7/16/02 12:28:56	11.13	13.6	10.81	11.02	7.61	15.07	4.93	0
7/16/02 12:28:57	11.13	13.62	10.81	11.03	7.61	15.08	4.93	0
7/16/02 12:28:58 7/16/02 12:28:59	11.12	13.62 13.64	10.81	11.02	7.61 7.61	15.08 15.07	4.92 4.93	0 0
7/16/02 12:29:01	11.13 11.13	13.67	10.81 10.81	11.05 11.03	7.62	15.07	4.93	0
7/16/02 12:29:02	11.13	13.69	10.81	11.03	7.61	15.07	4.92	ŏ
7/16/02 12:29:03	11.12	13.69	10.81	11.05	7.61	15.07	4.93	ŏ
7/16/02 12:29:05	11.12	13.71	10.81	11.06	7.61	15.06	4.92	0
7/16/02 12:29:06	11.12	13.67	10.81	11.05	7.61	15.07	4.93	0
7/16/02 12:29:07	11.13	12.63	10.81	11.06	7.61	15.07	4.93	0
7/16/02 12:29:08	11.13	12.58	10.81	11.07	7.61	15.07	4.93	0
7/16/02 12:29:10	11.13	12.58	10.81	11.06	7.61	15.07	4.92	0
7/16/02 12:29:13 7/16/02 12:29:14	11.12 11.13	12.58 12.47	10.81 10.81	11.07 11.08	7.61 7.61	15.07 15.06	4.93 4.92	0
7/16/02 12:29:14	11.13	12.43	10.81	11.03	7.61	15.06	4.92	ŏ
7/16/02 12:29:16	11.13	12.41	10.81	11.07	7.61	15.06	4.93	ŏ
7/16/02 12:29:17	11.12	12.39	10.81	11.07	7.61	15.06	4.93	0
7/16/02 12:29:19	11.12	12.34	10.81	11.07	7.61	15.06	4.92	0
7/16/02 12:29:20	11.13	12.32	10.81	11.07	7.62	15.06	4.92	0
7/16/02 12:29:21	11.12	12.3	10.81	11.07	7.61	15.06	4.92	0
7/16/02 12:29:22	11.12	12.26	10.81	11.08	7.61	15.06	4.92	0
7/16/02 12:29:24	11.13	12.21	10.81	11.07	7.61	15.06	4.92	0
7/16/02 12:29:25	11.13	12.21	10.81	11.07	7.61	15.05	4.92	0
7/16/02 12:29:26 7/16/02 12:29:27	11.12 11.13	12.17 12.17	10.81 10.81	11.08 11.07	7.61 7.61	15.05 15.06	4.92 4.92	0
7/16/02 12:29:27	11.13	12.17	10.81	11.07	7.61	15.05	4.92 4.92	0
7/16/02 12:29:30	11.13	12.10	10.81	11.07	7.61	15.05	4.92	0
7/16/02 12:29:31	11.13	12.08	10.81	11.05	7.61	15.05	4.92	õ
7/16/02 12:29:32	11.12	12.06	10.81	11.06	7.61	15.05	4.92	ů
7/16/02 12:29:34	11.12	12.04	10.81	11.03	7.61	15.05	4.92	0
7/16/02 12:29:35	11.12	12.04	10.81	11.03	7.61	15.05	4.92	0
7/16/02 12:29:36	11.12	12.02	10.81	11.03	7.61	15.05	4.92	0

•

Date	mw3a	mw3b	mw3c	mw3d	mw3e	mw3f	canal lain	
7/16/02 12:29:38	11.12	12.02	10.81	11.03	7.61	15.05	4.92	0
7/16/02 12:29:39 7/16/02 12:29:40	11.12 11.12	12.02 12.02	10,81 10.81	11.03 11.02	7.61 7.62	15.05 15.05	4.92 4.92	0 0
7/16/02 12:29:40	11.12	12.02	10.81	11.02	7.61	15.05	4.92	ŏ
7/16/02 12:29:43	11.12	12.11	10,81	11.02	7.61	15.05	4,92	õ
7/16/02 12:29:44	11.12	12.06	10.81	11.02	7.61	15.05	4.92	0
7/16/02 12:29:45	11.12	12.08	10.81	11.02	7.61	15.05	4.92	0
7/16/02 12:29:46	11.12	12.08	10.81	11.01	7.61	15. 05	4.92	0
7/16/02 12:29:49	11.13	12.24	10.81	11.01	7.61	15.04	4.92	0
7/16/02 12:29:50	11.12	12.21	10.81	11.01	7.61	15.04	4.92	0
7/16/02 12:29:52 7/16/02 12:29:53	11.13 11.12	12.24 12.26	10.81 10.81	11 11.01	7.61 7.61	15.04 15.04	4.92 4.92	0 0
7/16/02 12:29:54	11.12	12.20	10.81	11.01	7.61	15.04	4.92	0 0
7/16/02 12:29:55	11.12	12.34	10.81	11	7.61	15.03	4.92	ō
7/16/02 12:29:57	11.12	12.39	10.81	11.01	7.61	15.04	4.92	0
7/16/02 12:29:58	11.13	12.43	10.81	11	7.61	15.04	4.92	0
7/16/02 12:29:59	11.13	12.45	10.81	11.01	7,61	15.04	4.92	0
7/16/02 12:30:00	11,12	12.45	10.81	11.01	7.61	15.04	4.92	0
7/16/02 12:30:02 7/16/02 12:30:03	11.12 11.12	12.47 12.5	10.81 10.81	11.01 11.01	7.61 7.61	15.04 15.03	4,92 4,92	0 0
7/16/02 12:30:03	11.12	12.5	10.81	11.01	7.61	15.03	4.92	ŏ
7/16/02 12:30:06	11.12	12.5	10.81	11.02	7.61	15.02	4.92	õ
7/16/02 12:30:07	11.12	12.54	10.81	11.01	7.61	15.03	4.92	0
7/16/02 12:30:08	11.12	12.54	10.81	11.02	7.61	15.03	4.92	0
7/16/02 12:30:09	11.12	12.56	10.81	11.02	7.61	15.03	4.91	0
7/16/02 12:30:11	11.12	12.56	10.81	11.02	7.61	15.03	4.92	0
7/16/02 12:30:12	11.12	12.56	10.81	11.02	7.61	15.03	4.92	0
7/16/02 12:30:13 7/16/02 12:30:14	11.12 11.12	12.6 12.6	10.81 10.81	11.03 11.02	7.61 7.61	15.03 15.03	4.92 4.92	0 0
7/16/02 12:30:14	11.12	12.63	10.81	11.02	7.61	15.03	4.92	Ö
7/16/02 12:30:17	11.12	12.6	10.81	11.03	7.61	15.03	4.92	ō
7/16/02 12:30:18	11.12	12.6	10.81	11.03	7.61	15.02	4.92	0
7/16/02 12:30:19	11.12	12.63	10.81	11.03	7.61	15.03	4.92	0
7/16/02 12:30:21	11.12	12.65	10.81	11.03	7.61	15.02	4.92	0
7/16/02 12:30:22	11.12	12.67	10.81	11.03	7.61	15.03	4.91	0
7/16/02 12:30:25	11.13 11.13	12.82 12.78	10.81	11.05	7.61 7.61	15.02 15.02	4.91 4.91	0 0
7/16/02 12:30:26 7/16/02 12:30:27	11.13	12.76	10.81 10.81	11.06 11.06	7.61	15.02	4.91	0
7/16/02 12:30:28	11.13	12.73	10.81	11.06	7.61	15.02	4.91	Ő
7/16/02 12:30:30	11.13	12.73	10.81	11.06	7.61	15.02	4.91	ō
7/16/02 12:30:31	11.12	12.69	10.81	11.06	7.61	15.02	4.91	0
7/16/02 12:30:32	11.13	12.67	10.81	11.07	7.61	15.02	4.91	0
7/16/02 12:30:33	11.12	12.63	10.81	11.06	7.61	15.02	4.91	0
7/16/02 12:30:35 7/16/02 12:30:36	11.12 11.12	12.58	10.81	11.07	7.61	15.02 15.02	4.91	0 0
7/16/02 12:30:36	11.12	12.52 12.47	10.81 10.81	11.07 11.07	7.61 7.61	15.02	4.91 4.91	0
7/16/02 12:30:39	11.12	12.45	10.81	11.07	7.61	15.02	4.91	ŏ
7/16/02 12:30:40	11.12	12.39	10.81	11.07	7.61	15.02	4.91	ō
7/16/02 12:30:41	11.12	12.37	10.81	11.07	7.61	15.02	4.91	0
7/16/02 12:30:42	11.12	12.3	10.81	11.06	7.61	15.02	4.91	0
7/16/02 12:30:44	11.12	12.26	10.81	11.06	7.61	15.02	4.91	0
7/16/02 12:30:45	11.12 11.12	12.21 12.17	10.81 10.81	11.06 11.05	7.61 7.61	15.02 15.02	4.91	0
7/16/02 12:30:46 7/16/02 12:30:47	11.12	12.17	10.81	11.03	7.61	15.02	4.91 4.91	0 0
7/16/02 12:30:49	11.12	12.08	10.81	11.05	7.61	15.02	4.91	ŏ
7/16/02 12:30:50	11.12	12.04	10.81	11.03	7.61	15.01	4.91	ō
7/16/02 12:30:51	11.12	12	10.81	11.03	7.61	15.01	4.91	0
7/16/02 12:30:52	11.12	12	10.81	11.02	7.61	15.01	4.91	0
7/16/02 12:30:54	11.12	11.93	10.81	11.02	7.61	15.02	4.91	0
7/16/02 12:30:55	11.12	11.91	10.81	11.01	7.61	15.01	4.91	0
7/16/02 12:30:56 7/16/02 12:30:57	11.12 11.12	11.87 11.85	10.81 10.81	11.02 11	7.61 7.61	15.01 15.01	4.91 4.91	0 0
7/16/02 12:30:57	11.12	11.82	10.81	10.99	7.61	15.01	4.91	0
7/16/02 12:31:01	11.12	11.72	10.81	10.99	7.61	15.01	4.91	ŏ
7/16/02 12:31:03	11.12	11.65	10.81	10.98	7.61	15.01	4.91	ŏ
7/16/02 12:31:04	11.12	11.63	10.81	10.97	7.61	15.01	4.91	Ó
7/16/02 12:31:05	11.12	11.59	10.81	10.97	7.61	15.01	4.91	0
7/16/02 12:31:06	11.12	11.56	10.81	10.96	7.61	15.01	4.91	0
7/16/02 12:31:08	11.12	11.52	10.81	10.96	7.61	15.01	4.91	0
7/16/02 12:31:09 7/16/02 12:31:10	11.12 11.12	11.5 11.48	10.81 10.81	10.94 10.93	7.61 7.61	15.01 15	4.91 4.91	0 0
7/16/02 12:31:10	11.12	11.46	10.81	10.93	7.61	15.01	4.91	0
7/16/02 12:31:13	11.12	11.44	10,81	10.92	7.61	15.01	4.9	ŏ
7/16/02 12:31:14	11.12	11.39	10.81	10.92	7.61	15.01	4.9	ō

		1						
Date	mw3a	mw3b	mw3c	mw3d	mw3e	mw3f	canal iain	gauge
7/16/02 12:31:15	11.12	11.37	10.81	10.9	7.61	15.01	4.91	0
7/16/02 12:31:17	11.12	11.35	10.81	10.9	7.61	15	4.91	0
7/16/02 12:31:18	11.12	11.33	10.81	10.89	7.61	15	4.91	0
7/16/02 12:31:19	11.12	11.31	10.81	10.89	7.61	15.01	4.91	0
7/16/02 12:31:20	11.12	11.28	10.81	10.88	7.61	15.01	4.9	0 0
7/16/02 12:31:22	11.12 11.12	11.24	10.81	10.87	7.61	15 15	4.91 4.9	0
7/16/02 12:31:23 7/16/02 12:31:24	11.12	11.22 11.18	10.81 10.81	10.87 10.86	7.61 7.61	15.01	4.9	0
7/16/02 12:31:25	11.12	11.10	10.81	10.86	7.61	14.99	4.9	0
7/16/02 12:31:26	11.12	11.18	10.81	10.85	7.61	15	4.9	0 0
7/16/02 12:31:28	11.12	11.15	10.81	10.85	7.61	15	4.9	Õ
7/16/02 12:31:29	11.12	11.13	10.81	10.84	7.61	15	4.9	ō
7/16/02 12:31:30	11.12	11.11	10.81	10.84	7.61	15	4.9	Ō
7/16/02 12:31:31	11.12	11.09	10.81	10.83	7.61	15	4.9	0
7/16/02 12:31:33	11.12	11.07	10.81	10.83	7.61	15	4.9	0
7/16/02 12:31:34	11 12	11.05	10.81	10.82	7.61	15	4.9	0
7/16/02 12:31:37	11.12	11.15	10.81	10.81	7.61	14.99	4.9	0
7/16/02 12:31:38	11.12	11.07	10.81	10.8	7.61	14.99	4.9	0
7/16/02 12:31:39	11.12	11.07	10.81	10.8	7.61	14.99	4.89	0
7/16/02 12:31:41	11.12	11.07	10.81	10.79	7.61	14.99	4.9	0
7/16/02 12:31:42	11.12	11.05	10.81	10.79	7.61	14.99	4.89	0
7/16/02 12:31:43 7/16/02 12:31:44	11.12	11.05	10.81 10.81	10.77	7.61	14.99 15	4.9 4.9	0 0
7/16/02 12:31:44	11.12 11.12	11.02 11.05	10.81	10.77 10.77	7.61 7.61	14.99	4.9	0
7/16/02 12:31:40	11.12	11.05	10.81	10.76	7.61	14.99	4.9	0
7/16/02 12:31:48	11.12	11.02	10.81	10.76	7.61	14.99	4.89	ŏ
7/16/02 12:31:49	11.12	11	10.81	10.76	7.61	14,99	4.9	ő
7/16/02 12:31:51	11.12	10.98	10.81	10.75	7.61	14.99	4.89	ō
7/16/02 12:31:52	11 12	10.98	10.81	10.75	7.61	14,99	4.9	0
7/16/02 12:31:53	11.12	11	10.81	10.74	7.61	14.99	4.9	0
7/16/02 12:31:54	11.12	11.02	10.81	10.73	7.61	14.98	4,89	0
7/16/02 12:31:56	11.12	11.02	10.81	10.74	7.61	14.98	4.9	0
7/16/02 12:31:57	11.12	11.05	10.81	10.73	7.61	14.98	4.9	0
7/16/02 12:31:58	11.12	11.07	10.81	10.73	7.61	14.98	4.9	0
7/16/02 12:31:59	11.12	11.09	10.81	10.73	7.61	14.98	4.89	0
7/16/02 12:32:01	11.12	11.11	10.81	10.73	7.61	14.98	4.89	0
7/16/02 12:32:02	11.12 11.12	11.13	10.81 10.81	10.73	7.61 7.61	14.98 14.98	4.89 4.89	0 0
7/16/02 12:32:03 7/16/02 12:32:04	11.12	11.11 11.15	10.81	10.72 10.72	7.61	14.90	4.89	0
7/16/02 12:32:04	11.12	11.13	10.81	10.72	7.61	14.98	4,89	0 0
7/16/02 12:32:07	11.12	11.15	10.81	10.72	7.61	14.98	4.89	õ
7/16/02 12:32:08	11.12	11.15	10.81	10.72	7.61	14.98	4.89	ō
7/16/02 12:32:09	11.12	11.18	10.81	10.73	7.61	14.98	4.89	0
7/16/02 12:32:12	11.12	11.31	10.81	10.72	7.61	14.98	4.89	0
7/16/02 12:32:14	11.12	11.26	10.81	10.72	7.61	14.98	4.89	0
7/16/02 12:32:15	11.12	11.28	10.81	10.72	7.61	14.98	4.89	0
7/16/02 12:32:16	11.12	11.28	10.81	10.72	7.61	14.98	4.89	0
7/16/02 12:32:17	11.12	11.31	10.81	10.72	7.61	14.98	4.89	0
7/16/02 12:32:19	11.12	11.33	10.81	10.73	7.61	14.96	4.89	0
7/16/02 12:32:20	11.12	11.37	10.81	10.72	7.61 7.61	14.98	4.89	0
7/16/02 12:32:21 7/16/02 12:32:22	11.12 11.12	11.37 11.41	10.81 10.81	10.73 10.73	7.61	14.96 14.96	4.89 4.89	0
7/16/02 12:32:22	11.12	11.41	10.81	10.73	7.61	14.96	4.89	0
7/16/02 12:32:25	11.12	11.46	10.81	10.73	7.61	14.96	4.89	0
7/16/02 12:32:26	11.12	11.48	10.81	10.73	7.61	14.96	4.89	õ
7/16/02 12:32:27	11.12	11.52	10.81	10.73	7.61	14.96	4.89	ŏ
7/16/02 12:32:29	11.12	11.54	10.81	10.73	7.61	14.96	4.89	Ō
7/16/02 12:32:30	11.12	11.56	10.81	10.74	7.61	14.98	4,89	0
7/16/02 12:32:31	11.12	11.59	10.8	10,74	7.61	14.96	4.89	0
7/16/02 12:32:32	11.12	11.65	10.81	10.74	7.61	14.96	4.89	0
7/16/02 12:32:34	11.12	11.67	10.81	10.74	7.61	14.96	4.89	0
7/16/02 12:32:35	11.12	11.72	10.81	10,75	7.61	14.96	4.8 9	0
7/16/02 12:32:36	11.12	11.74	10.81	10.75	7.61	14.96	4.89	0
7/16/02 12:32:37	11.12	11.78	10.81	10.76	7.61	14.96	4.89	0
7/16/02 12:32:39	11.12	11.82	10.81	10.76	7.61	14.96	4.89	0
7/16/02 12:32:40	11.12	11.87	10.81	10.77	7.61	14.96	4.89	0
7/16/02 12:32:41 7/16/02 12:32:42	11.12 11.12	11.91 11.93	10.81 10.81	10.77 10.77	7.61 7.61	14.96 14.95	4.89 4.89	0
7/16/02 12:32:42	11.12	12	10.01	10.77	7.61	14.95	4.89	0 0
7/16/02 12:32:44	11.12	12.02	10.81	10.79	7.61	14.95	4.88	0
7/16/02 12:32:48	11.12	12.26	10.81	10.81	7.61	14.95	4.89	0
7/16/02 12:32:49	11.12	12.26	10.81	10.81	7.61	14.95	4.89	ŏ
7/16/02 12:32:50	11.12	12.28	10.81	10.82	7.61	14.95	4.89	Ō
7/16/02 12:32:52	11.12	12.32	10.81	10.82	7.61	14.95	4.89	0

.

N,

Date	mw3a	mw3b	mw3c	mw3d	mw3e	mw3f	canal rair	
7/16/02 12:32:53	11.12	12.32	10.81	10.83	7.61	14,96	4.89	0
7/16/02 12:32:54 7/16/02 12:32:55	11.12 11.12	12.37 12.37	10.81 10.81	10.83 10.84	7.61 7.61	14.95 14.95	4.89 4.88	0 0
7/16/02 12:32:55	11.12	12.37	10.81	10.84	7.61	14.95	4.89	0
7/16/02 12:32:58	11.12	12.37	10.81	10.85	7.6	14.95	4.89	0 0
7/16/02 12:32:59	11.12	12.34	10.81	10.86	7.61	14.95	4.88	ŏ
7/16/02 12:33:00	11.12	12.3	10.81	10.86	7.6	14.95	4.89	ŏ
7/16/02 12:33:02	11.12	12.28	10.81	10.86	7.61	14.95	4.89	õ
7/16/02 12:33:03	11.12	12.24	10.81	10,87	7.61	14.95	4.88	Ō
7/16/02 12:33:04	11.12	12.15	10.81	10.87	7.6	14.95	4.88	0
7/16/02 12:33:05	11.12	12.08	10.81	10.87	7.61	14,96	4.88	0
7/16/02 12:33:07	11.12	12.04	10.81	10.87	7.61	14,95	4.88	0
7/16/02 12:33:08	11.12	12.02	10,81	10.88	7.61	14.95	4.88	0
7/16/02 12:33:09	11.12	11.95	10.81	10.88	7.6	14.95	4.89	0
7/16/02 12:33:10	11.12	11.89	10.81	10.88	7.61	14.94	4.88	0
7/16/02 12:33:12	11.12	11.82	10.81	10.88	7.61	14,95	4.88	0
7/16/02 12:33:13 7/16/02 12:33:14	11.12 11.12	11.82 11.76	10.81 10.81	10.88	7.61 7.61	14.94 14.95	4.88 4.88	0 0
7/16/02 12:33:14	11.12	11.78	10.81	10.88 10.87	7.6	14.95	4.88	0
7/16/02 12:33:17	11.12	11.65	10.81	10.88	7.61	14.95	4.89	ŏ
7/16/02 12:33:18	11.12	11.59	10.81	10.87	7.61	14.94	4.89	ŏ
7/16/02 12:33:19	11.12	11.54	10.81	10.87	7.61	14.94	4.89	ŏ
7/16/02 12:33:20	11.12	11.48	10.81	10.86	7.6	14.94	4.89	õ
7/16/02 12:33:22	11.12	11.44	10.81	10.86	7.61	14.95	4.89	0
7/16/02 12:33:25	11.12	11.33	10.81	10.85	7.61	14.95	4.89	0
7/16/02 12:33:26	11.12	11.22	10.81	10.83	7.61	14.95	4.89	0
7/16/02 12:33:27	11.12	11.15	10.81	10.84	7.6	14.95	4.89	0
7/16/02 12:33:28	11.12	11.11	10.81	10.83	7.61	14,95	4.89	0
7/16/02 12:33:30	11.12	11.07	10.81	10.82	7.61	14.95	4.89	0
7/16/02 12:33:31	11.12	11.02	10.81	10.82	7.61	14.95	4.89	0
7/16/02 12:33:32	11.12	10.98	10.81	10.81	7.61	14,95	4.89	0
7/16/02 12:33:33	11.12	10.96	10.81	10.8	7.61	14.95	4,89	0
7/16/02 12:33:35 7/16/02 12:33:36	11.12 11.12	10.92 10.89	10.81 10.81	10.79 10.77	7.61 7.6	14.95 14.95	4.89 4.89	0
7/16/02 12:33:37	11.12	10.85	10.81	10.77	7.6	14.95	4.89	0
7/16/02 12:33:38	11.12	10.83	10.81	10.76	7.6	14.95	4.89	ŏ
7/16/02 12:33:40	11.12	10.79	10.81	10.75	7.6	14.94	4.89	ŏ
7/16/02 12:33:41	11.12	10.76	10.81	10.74	7.6	14,94	4.89	Ő
7/16/02 12:33:42	11.12	10.74	10.81	10.73	7.6	14.94	4.89	0
7/16/02 12:33:43	11.12	10.72	10.8	10.73	7.6	14.94	4.89	0
7/16/02 12:33:45	11.12	10.7	10.81	10,73	7.61	14.94	4.89	۵
7/16/02 12:33:46	11.12	10.68	10.81	10.72	7.6	14.94	4.89	. 0
7/16/02 12:33:47	11.12	10.68	10.81	10.71	7.61	14.94	4.89	0
7/16/02 12:33:48	11.12	10.63	10.8	10,71	7.6	14.94	4.89	0
7/16/02 12:33:50 7/16/02 12:33:51	11.12 11.12	10.63 10.61	10.81 10.8	10.7 10.69	7.61 7.61	14.94	4.88	0
7/16/02 12:33:52	11.12	10.59	10.81	10.69	7.6	14.94 14.94	4.89 4.89	0 0
7/16/02 12:33:53	11.12	10.59	10.81	10.69	7.6	14.94	4.89	ŏ
7/16/02 12:33:55	11.12	10.57	10.81	10.68	7.61	14.94	4.89	ŏ
7/16/02 12:33:56	11.12	10.57	10.81	10.68	7.6	14.94	4.88	õ
7/16/02 12:33:57	11.12	10.59	10.81	10.67	7.6	14.94	4.88	0
7/16/02 12:34:00	11.12	10.66	10.81	10.67	7.6	14.93	4.88	0
7/16/02 12:34:01	11.12	10.57	10.81	10.64	7.61	14.94	4.88	0
7/16/02 12:34:03	11.12	10.57	10.81	10.64	7.6	14.93	4.88	0
7/16/02 12:34:04	11.12	10.55	10.81	10.64	7.61	14.94	4.88	0
7/16/02 12:34:05	11.12	10.55	10.81	10.64	7.61	14.93	4.88	0
7/16/02 12:34:06	11.12	10.5	10.81	10.63	7.61	14.93	4.88	0
7/16/02 12:34:08	11.12	10.53	10.8	10.63	7.6	14.94	4.88	0
7/16/02 12:34:09 7/16/02 12:34:10	11.12 11.12	10.48 10.48	10.81 10.8	10.63 10.61	7.6 7,6	14.93 14.93	4.88	0
7/16/02 12:34:10	11.12	10.48	10.81	10.61	7.6	14.93	4.88 4.88	0 0
7/16/02 12:34:13	11.12	10.48	10.8	10.61	7.6	14.93	4.88	0
7/16/02 12:34:14	11.12	10.48	10.81	10.61	7.6	14.93	4.88	0
7/16/02 12:34:15	11.12	10.48	10.81	10.6	7.6	14.93	4.88	0
7/16/02 12:34:16	11.11	10.48	10.81	10.6	7.6	14.93	4.88	Ő
7/16/02 12:34:18	11.12	10.48	10.81	10.6	7.6	14.93	4.88	õ
7/16/02 12:34:19	11.12	10.5	10.8	10.6	7.6	14.93	4.88	0
7/16/02 12:34:20	11.12	10.53	10.81	10,59	7.6	14.93	4.88	0
7/16/02 12:34:21	11.12	10.55	10.81	10.59	7.6	14,93	4.88	0
7/16/02 12:34:23	11.12	10.55	10.8	10.59	7.6	14.93	4.88	0
7/16/02 12:34:24	11.12	10.57	10.81	10.59	7.6	14.93	4.88	0
7/16/02 12:34:25	11.12	10.57	10.81	10.58	7.6	14.93	4.88	0
7/16/02 12:34:26	11.12	10.57	10.81	10.58	7.6	14.93	4.88	0
7/16/02 12:34:28	11.11	10.59	10.81	10.58	7,6	14.92	4.88	0

Date	mw3a	mw3b	mw3c	mw3d	mw3e	mw3f	canal rain	
7/16/02 12:34:29	11.12	10.61	10.81	10.58	7.6	14.92	4.88	0
7/16/02 12:34:30	11.12	10.66	10.81	10.58	7.6	14.92	4.88	0
7/16/02 12:34:31	11.12	10.66	10.81	10,58	7.6	14.92	4.88	0
7/16/02 12:34:33	11.12	10.68	10.81	10.58	7.6	14.93	4.88	0
7/16/02 12:34:36	11.12	10.76	10.81	10.58	7.6	14.92	4.88	0
7/16/02 12:34:37	11.12	10.72	10.81	10.57	7.6	14.92	4.88	0
7/16/02 12:34:38	11.12	10.79	10.81	10.58	7.6	14,92	4.88	0
7/16/02 12:34:39	11.12	10.79	10.81	10.58	7.6	14.93 14.92	4.88	0 0
7/16/02 12:34:41 7/16/02 12:34:42	11.12 11.12	10.81	10.81	10.58 10.58	7.6 7.6	14.92	4.88 4.88	0
7/16/02 12:34:42	11.12	10.83 10.83	10.81 10.8	10.58	7.6	14.92	4.88	0
7/16/02 12:34:44	11.12	10.83	10.8	10.58	7.6	14.92	4.88	ŏ
7/16/02 12:34:46	11.12	10.83	10.81	10.58	7.6	14.92	4.88	ŏ
7/16/02 12:34:47	11.12	10.83	10.81	10.58	7.6	14.92	4.88	0
7/16/02 12:34:48	11.12	10.89	10.81	10.58	7.6	14.92	4.88	ŏ
7/16/02 12:34:49	11.12	10.92	10.81	10.58	7.6	14.92	4.88	õ
7/16/02 12:34:51	11.12	10.98	10.8	10.59	7.6	14.92	4.88	Ð
7/16/02 12:34:52	11.12	11	10.8	10.6	7.6	14.92	4.88	ŏ
7/16/02 12:34:53	11.12	11.02	10.81	10.6	7.6	14,92	4,88	ŏ
7/16/02 12:34:54	11.11	11.05	10.81	10.6	7.6	14.92	4.88	ō
7/16/02 12:34:56	11.12	11.11	10.8	10,59	7.6	14.91	4.88	ō
7/16/02 12:34:57	11.12	11.13	10.8	10.6	7.6	14.92	4.88	ō
7/16/02 12:34:58	11.11	11.18	10.8	10.6	7.6	14.92	4.88	ō
7/16/02 12:34:59	11.12	11.22	10.81	10.61	7.6	14.91	4.88	Ō
7/16/02 12:35:01	11.11	11.28	10.8	10.61	7.6	14.91	4.88	Ō
7/16/02 12:35:02	11.12	11.28	10.8	10.61	7.6	14.91	4.88	0
7/16/02 12:35:03	11.11	11.33	10.8	10.62	7,6	14.91	4.88	0
7/16/02 12:35:04	11.11	11.39	10.81	10.62	7.6	14.91	4.88	0
7/16/02 12:35:06	11.12	11.44	10.8	10.63	7.6	14.91	4.88	0
7/16/02 12:35:07	11.12	11.46	10.81	10.63	7.6	14.91	4.88	0
7/16/02 12:35:08	11.12	11.54	10.8	10.63	7.6	14.91	4.88	0
7/16/02 12:35:09	11.12	11.56	10.81	10.64	7.6	14.91	4.88	0
7/16/02 12:35:12	11.11	11.8	10.8	10.67	7.6	14.91	4.88	0
7/16/02 12:35:14	11.12	11.8	10.81	10.67	7.6	14.91	4.88	0
7/16/02 12:35:15	11.11	11.82	10.8	10.68	7.6	14.92	4.88	0
7/16/02 12:35:16	11.12	11.89	10.8	10.68	7.6	14.91	4.88	0
7/16/02 12:35:17	11.12	11.93	10.8	10.69	7.6	14.91	4.88	0
7/16/02 12:35:19	11.11	11.98	10.8	10.69	7.6	14.91	4.88	0
7/16/02 12:35:20	11.12	12	10.8	10.7	7.6	14.91	4.88	0
7/16/02 12:35:21	11.11	12.04	10.81	10.72	7.6	14,92	4.88	0
7/16/02 12:35:22	11.12	12.06	10.8	10.72	7.6	14.91	4.88	0
7/16/02 12:35:24	11.11	12.08	10.81	10.72	7.6	14.91	4.88	0
7/16/02 12:35:25	11.11	12.15	10.8	10.73	7.6	14.91	4.88	0
7/16/02 12:35:26	11.11	12.15	10.8	10.73	7.6	14.91	4.88	0
7/16/02 12:35:27	11.11	12.19	10.8	10.74	7.6	14.92	4.88	0
7/16/02 12:35:29	11.11	12.19	10.8	10.75	7.6	14.91	4.88	0
7/16/02 12:35:30	11.11	12.21	10.8	10.76	7.6	14.91	4.88	0
7/16/02 12:35:31	11.11	12.24 12.28	10.8 10.81	10.76	7.6	14.91	4.88	0
7/16/02 12:35:32 7/16/02 12:35:34	11.11			10.77	7.6	14.91	4.88	0
7/16/02 12:35:35	11.11 11.12	12.3 12.32	10.8 10.8	10.79 10.79	7.6 7.6	14.91 14.92	4.88 4.88	0
7/16/02 12:35:36	11.12	12.32	10.8	10.75	7.6	14.92	4.87	0
7/16/02 12:35:37	11.12	12.41	10.8	10.81	7.6	14,91	4.88	0
7/16/02 12:35:39	11.11	12.43	10.8	10.81	7.6	14.92	4.88	ŏ
7/16/02 12:35:40	11.12	12.45	10.8	10.82	7.6	14.91	4.88	ŏ
7/16/02 12:35:41	11.12	12.47	10.8	10.82	7.6	14.91	4.88	ŏ
7/16/02 12:35:42	11,12	12.5	10.8	10.83	7,6	14.92	4.88	õ
7/16/02 12:35:44	11.11	12.52	10.81	10.83	7.6	14.92	4.87	ō
7/16/02 12:35:45	11.11	12.54	10.8	10.84	7.59	14.91	4.88	ō
7/16/02 12:35:48	11,11	12.58	10.81	10.85	7.6	14,92	4.88	0
7/16/02 12:35:49	11.12	12.54	10.8	10.86	7.6	14.92	4.88	0
7/16/02 12:35:50	11.11	12.54	10.8	10.86	7.6	14.91	4.88	Ó
7/16/02 12:35:52	11,12	12.56	10.8	10.86	7.6	14.92	4.88	0
7/16/02 12:35:53	11.12	12.54	10.8	10.86	7.6	14.92	4.88	0
7/16/02 12:35:54	11.11	12,54	10,8	10.87	7.6	14.91	4.88	0
7/16/02 12:35:55	11.12	12.54	10.8	10,88	7.59	14.91	4.87	0
7/16/02 12:35:57	11.12	12.52	10.8	10.88	7,6	14.9 1	4.87	0
7/16/02 12:35:58	11.12	12.52	10.8	10.89	7.6	14.91	4.88	0
7/16/02 12:35:59	11.11	12.5	10.8	10.89	7.6	14,92	4.87	0
7/16/02 12:36:00	11.12	12.47	10.8	10.89	7.6	14.91	4.87	0
7/16/02 12:36:02	11.11	12.43	10.8	10.89	7.6	14.92	4.87	0
7/16/02 12:36:03	11.11	12.43	10.8	10.89	7.59	14.92	4.88	0
7/16/02 12:36:04	11.11	12.43	10.8	10.9	7.6	14.92	4.88	0
7/16/02 12:36:05	11.11	12.43	10,8	10.9	7.6	14.92	4.87	0

1

2 N 2 N

ι

с : к

1 1

Date	mw3a	mw3b	mw3c	mw3d	mw3e	mw3f	canal pain	
7/16/02 12:36:07	11.11	12.41	10.8	10.9	7.59	14.92	4.87 4.88	0 0
7/16/02 12:36:08 7/16/02 12:36:09	11.11 11.11	12.41 12.41	10.8 10.8	10.9 10.9	7.6 7.6	14.92 14.92	4.87	0
7/16/02 12:36:10	11.11	12.41	10.8	10.9	7.59	14.92	4.87	õ
7/16/02 12:36:12	11.11	12.41	10.8	10.9	7.6	14.92	4.87	0
7/16/02 12:36:13	11.11	12.41	10.8	10.9	7.59	14.92	4.87	0
7/16/02 12:36:14	11.11	12.41	10.8	10.9	7.6	14.92	4.87	0
7/16/02 12:36:15	11.11	12.39	10.8	10.92	7.59	14.92	4.87	0
7/16/02 12:36:17	11.11	12.39	10.8	10.92	7.6	14.92	4.88	0 0
7/16/02 12:36:18 7/16/02 12:36:19	11.11 11.11	12.41 12.39	10.8 10.8	10.92 10.9	7.6 7.59	14.92 14.92	4.87 4.87	0
7/16/02 12:36:20	11.11	12.39	10.8	10.92	7.59	14.92	4.87	ō
7/16/02 12:36:23	11,12	12.54	10.8	10.93	7.6	14.92	4.87	õ
7/16/02 12:36:25	11.11	12.47	10.8	10.93	7.59	14.92	4.87	0
7/16/02 12:36:26	11.12	12.45	10.8	10.92	7.59	14.92	4.87	0
7/16/02 12:36:27	11.11	12.45	10.8	10.93	7.59	14.92	4.87	0
7/16/02 12:36:28	11.11	12.47	10.8	10.93	7,59	14.92	4.87	0
7/16/02 12:36:29 7/16/02 12:36:31	11.11 11.11	12.47 12.47	10.8 10.8	10.93 10.93	7.59 7.6	14.93 14.92	4.87 4.87	0
7/16/02 12:36:32	11.11	12.47	10.8	10.93	7.59	14.92	4.87	ő
7/16/02 12:36:33	11.11	12.5	10.8	10.93	7.59	14.92	4.87	ō
7/16/02 12:36:34	11.12	12.52	10.8	10.94	7.59	14.92	4.87	0
7/16/02 12:36:36	11.11	12.5	10.8	10.93	7.59	14.92	4.87	0
7/16/02 12:36:37	11.11	12.52	10.8	10.93	7.59	14.92	4.87	0
7/16/02 12:36:38	11.11	12.47	10.8	10.93	7.6	14.92	4.87	0
7/16/02 12:36:39	11.11	12.5	10.8	10.93	7.59	14.93	4.87	0 0
7/16/02 12:36:41	11.11 11.11	12.52 12.54	10.8 10.8	10.93 10.94	7.59 7.59	14.93 14.92	4.87 4.87	0
7/16/02 12:36:42 7/16/02 12:36:43	11.11	12.54	10.8	10.93	7.59	14.92	4.87	Ö
7/16/02 12:36:44	11.11	12.58	10.8	10.94	7.59	14.93	4.86	ō
7/16/02 12:36:46	11.11	12.58	10.8	10.94	7.59	14.92	4.87	0
7/16/02 12:36:47	11.11	12.6	10.8	10.94	7.59	14.93	4,87	0
7/16/02 12:36:48	11.11	12.67	10.8	10.94	7,59	14.92	4.87	0
7/16/02 12:36:50	11.11	12.67	10.8	10.95	7.59	14.93	4.86	0
7/16/02 12:36:51	11.11	12.71	10.8	10.95	7.59	14.93	4.87 4.86	0 0
7/16/02 12:36:52 7/16/02 12:36:53	11.11 11.11	12.69 12.71	10.8 10.8	10.94 10.95	7.59 7.6	14.92 14.93	4.66	0
7/16/02 12:36:55	11.11	12.69	10.8	10.95	7.59	14.93	4.86	ŏ
7/16/02 12:36:56	11.11	12.69	10.8	10.96	7.6	14.93	4.87	ō
7/16/02 12:36:57	11.11	12.69	10,8	10.95	7.59	14.92	4.87	0
7/16/02 12:37:00	11.11	12.71	10.8	10.95	7.59	14.93	4.87	0
7/16/02 12:37:01	11.11	12.63	10.8	10.96	7.59	14.92	4.86	0
7/16/02 12:37:02	11.11	12.6	10.8	10.96	7.59	14.92	4.87	0
7/16/02 12:37:04	11.11	12.6	10.8	10,96	7.59	14.93	4.87	0 0
7/16/02 12:37:05 7/16/02 12:37:06	11.11 11.11	12.63 12.6	10.8 10.8	10.96 10.97	7.59 7.59	14.93 14.93	4.86 4.86	0
7/16/02 12:37:07	11.11	12.6	10.8	10.96	7.59	14.93	4.86	ŏ
7/16/02 12:37:09	11.11	12,52	10.8	10.96	7.59	14.93	4.87	ō
7/16/02 12:37:10	11.11	12.52	10.8	10.95	7.59	14.93	4.86	0
7/16/02 12:37:11	11.11	12.5	10.8	10.97	7.6	14.93	4.87	0
7/16/02 12:37:13	11.11	12.5	10.8	10.96	7.59	14.93	4.86	0
7/16/02 12:37:14	11.11	12.5	10.8	10.96	7.59	14.93	4.86	0
7/16/02 12:37:15	11.11	12.52 12.54	10.8 10.8	10.96 10.96	7.59 7.59	14.93 14.93	4.86 4.87	0 0
7/16/02 12:37:16 7/16/02 12:37:18	11.11 11.11	12.54	10.8	10.90	7.59	14.93	4.86	0
7/16/02 12:37:19	11.11	12.47	10.8	10.96	7.59	14.92	4.86	ŏ
7/16/02 12:37:20	11.11	12.47	10.8	10,96	7.59	14.93	4.86	ō
7/16/02 12:37:21	11.11	12.45	10.8	10.96	7.59	14.93	4.86	0
7/16/02 12:37:23	11.11	12.45	10.8	10.96	7.59	14.93	4.86	0
7/16/02 12:37:24	11.11	12.43	10.8	10.95	7.59	14.92	4.86	0
7/16/02 12:37:25	11.11	12.43	10.8	10.95	7.59	14.93	4.86	0
7/16/02 12:37:26	11.11	12.43	10.8	10.95	7.59	14.93	4.86	0
7/16/02 12:37:28 7/16/02 12:37:29	11.11 11.11	12.41 12.43	10,8 10.8	10.96 10.96	7.59 7.59	14.93 14.93	4.86 4.86	0 0
7/16/02 12:37:30	11.11	12.43	10.8	10.96	7.59	14.93	4.86	Ő
7/16/02 12:37:31	11.11	12.43	10.8	10.95	7.59	14,93	4.86	õ
7/16/02 12:37:33	11.11	12.43	10.8	10.95	7.59	14.93	4.86	Ō
7/16/02 12:37:36	11.11	12.5	10.8	10.95	7.59	14.93	4.86	0
7/16/02 12:37:37	11.11	12.41	10.8	10.95	7.59	14.93	4.86	0
7/16/02 12:37:38	11.11	12.41	10.8	10.95	7.59	14.93	4.86	0
7/16/02 12:37:39	11.11	12.43	10.8	10.95	7.59	14.93	4.86	0
7/16/02 12:37:41 7/16/02 12:37:42	11.11 11.11	12.45 12.45	10.8 10.8	10.95 10.95	7.59 7.59	14.93 14.93	4.86 4.86	0 0
7/16/02 12:37:42	11.11	12.45	10.8	10.95	7.59	14.93	4.00 4.86	0
								Ū

(

£

Date	mw3a	mw3b	mw3c	mw3d	mw3e	mw3f	canal ain	
7/16/02 12:37:44	11.11	12.47	10.8	10.95	7.59	14.93	4.86	0
7/16/02 12:37:46 7/16/02 12:37:47	11.11 11.11	12.5 12.52	10.8 10.8	10.95 10.95	7.59 7.59	14.93 14.93	4.86 4.86	0 0
7/16/02 12:37:48	11.11	12.52	10.8	10.95	7.59	14.93	4.86	ŏ
7/16/02 12:37:49	11.11	12.58	10.8	10.95	7.59	14.93	4.86	ŏ
7/16/02 12:37:51	11.11	12.63	10.8	10.95	7.59	14.93	4.86	ō
7/16/02 12:37:52	11.11	12.65	10.8	10.95	7.59	14.93	4.86	0
7/16/02 12:37:53	11.11	12.69	10.8	10,95	7.59	14,93	4.86	0
7/16/02 12:37:54	11.11	12.73	10.8	10.95	7.59	14.93	4.86	0
7/16/02 12:37:56	11.11	12.76	10.8	10.96	7.59	14.93	4.86	0
7/16/02 12:37:57	11.11	12.78	10.8	10.96	7.59	14.93	4.86	0
7/16/02 12:37:58	11.11	12.76	10.8	10.96	7,59	14.93	4.86	. 0
7/16/02 12:37:59 7/16/02 12:38:01	11.11 11.11	12.78 12.76	10.8 10.8	10.96 10.96	7.59 7.59	14.93 14.93	4.86 4.86	· 0 0
7/16/02 12:38:02	11.11	12.73	10.8	10.97	7.59	14.93	4.86	0
7/18/02 12:38:03	11.11	12.69	10.8	10.96	7.59	14.93	4.86	ŏ
7/16/02 12:38:04	11.11	12.65	10.8	10.96	7.59	14.93	4.86	Ō
7/16/02 12:38:06	11.11	12.65	10.8	10.98	7.59	14.92	4.86	0
7/16/02 12:38:07	11.11	12.6	10.8	10,98	7.59	14.93	4.86	0
7/16/02 12:38:08	11.11	12.58	10.8	10.98	7.59	14.93	4.86	0
7/16/02 12:38:11	11.11	12.5	10.8	10.98	7.6	14.93	4.86	0
7/16/02 12:38:12	11.11	12.39	10.8	10.98	7.59	14.93	4.86	0
7/16/02 12:38:14	11.11	12.32	10.8	10.98	7.59	14.93	4.86	0
7/16/02 12:38:15	11.1	12.28	10.8	10.98	7,59	14.93	4.86	0 0
7/16/02 12:38:16 7/16/02 12:38:17	11.11 11.11	12.21 12.17	10.8 10.8	10.98 10.96	7.59 7.59	14.93 14.93	4.85 4.86	0
7/16/02 12:38:19	11.11	12.15	10.8	10.97	7.59	14.93	4.86	ŏ
7/16/02 12:38:20	11 11	12.11	10.8	10.96	7.59	14.93	4.86	õ
7/16/02 12:38;21	11.11	12.04	10.8	10.96	7.59	14.93	4.86	ō
7/16/02 12:38:22	11.11	12	10.8	10.95	7.59	14.93	4.86	0
7/16/02 12:38:24	11.11	11.93	10.8	10.95	7.59	14.93	4.86	0
7/16/02 12:38:25	11.11	11.89	10.8	10.95	7.59	14.93	4.86	0
7/16/02 12:38:26	11.11	11.87	10.8	10.94	7.59	14.93	4.86	0
7/16/02 12:38:27	11.11	11.87	10.8	10.93	7.59	14.93	4.86	0
7/16/02 12:38:29	11.11 11.11	11.82	10.8	10.93	7.59	14.93 14.93	4.86	0
7/16/02 12:38:30 7/16/02 12:38:31	11.11	11.76 11.76	10.8 10.8	10.93 10.92	7,59 7.59	14.93	4.86 4.86	0 0
7/16/02 12:38:31	11.11	11.74	10.8	10.92	7.59	14.93	4.86	0
7/16/02 12:38:34	11.11	11.69	10.8	10.9	7.59	14.93	4.86	ŏ
7/16/02 12:38:35	11.11	11.65	10.8	10.89	7.59	14.93	4.86	ō
7/16/02 12:38:36	11.11	11.61	10.8	10.89	7,59	14.92	4.86	0
7/16/02 12:38:37	11,11	11.61	10,8	10.89	7,59	14.93	4.86	0
7/16/02 12:38:39	11.11	11.56	10.8	10.88	7.59	14.92	4.86	0
7/16/02 12:38:40	11.11	11.52	10.8	10.88	7.59	14.93	4.86	0
7/16/02 12:38:41	11.11	11.5	10.8	10.86	7.59	14.92	4.86	0
7/16/02 12:38:42	11.11	11.44	10.8	10.86	7.59	14.93	4.86	0
7/16/02 12:38:44 7/16/02 12:38:45	11.11 11.11	11.41 11.39	10.8 10.8	10.86 10.85	7.59	14.93 14.93	4.86 4.86	0 0
7/16/02 12:38:48	11.11	11.33	10.8	10.83	7.59	14.93	4.86	ō
7/16/02 12:38:49	11.11	11.24	10.8	10.82	7.59	14.93	4.86	ŏ
7/16/02 12:38:50	11.1	11.2	10.8	10.82	7.59	14.93	4.86	Ō
7/16/02 12:38:52	11.11	11.15	10.8	10.82	7.59	14.92	4.86	0
7/16/02 12:38:53	11.11	11.13	10.8	10.81	7.59	14.93	4.86	0
7/16/02 12:38:54	11.1	11.11	10.8	10.81	7.59	14.93	4.86	0
7/16/02 12:38:55	11.11	11.11	10.8	10.79	7.59	14.92	4.86	0
7/16/02 12:38:57	11.1	11.07	10.8	10.77	7.59	14.93	4.86	0
7/16/02 12:38:58 7/16/02 12:38:59	11.1 1 1. 1	11.07 11.05	10.8 10.8	10.77 10.77	7.59 7.59	14.92 14.93	4.86 4.86	0 0
7/16/02 12:39:00	11.11	11.02	10.8	10.77	7.59	14.92	4.86	0
7/16/02 12:39:02	11.1	11.02	10.8	10.75	7.59	14.92	4.86	0
7/16/02 12:39:03	11.11	11	10.8	10.75	7.59	14.92	4.86	ŏ
7/16/02 12:39:04	11.11	10.98	10.8	10.74	7.59	14.92	4.86	ō
7/16/02 12:39:05	. 11.11	11	10.8	10.74	7.59	14.92	4.86	0
7/16/02 12:39:07	11.11	11	10.8	10.73	7,59	14.92	4.86	0
7/16/02 12:39:08	11.11	10.98	10.8	10.73	7.59	14.92	4.86	0
7/16/02 12:39:09	11.11	10.96	10.8	10.72	7.59	14.93	4.86	0
7/16/02 12:39:10	11.11	10.94	10.8	10.72	7.59	14.92	4.86	0
7/16/02 12:39:11 7/16/02 12:39:13	11.1 11.1	10.94 10.87	10.8 10.8	10.72 10.72	7.59 7.59	14.92 14.92	4.86 4.86	0
7/16/02 12:39:13	11.11	10.87	10.8	10.72	7.59	14.92	4.86	0 0
7/16/02 12:39:14	11.1	10.85	10.8	10.71	7.59	14.92	4.86	0
7/16/02 12:39:16	11.1	10.85	10.8	10.7	7.59	14.92	4.86	0
7/16/02 12:39:18	11.1	10.83	10.8	10.69	7.59	14.91	4.86	õ
7/16/02 12:39:19	11.1	10.85	10.8	10.69	7.59	14.92	4.86	Ō

1 X - 2 -

Date	mw3a	mw3b	mw3c	mw3d	mw3e	mw3f	canal ain	
7/16/02 12:39:20 7/16/02 12:39:23	11.1	10.83	10.8	10.69	7,59 7.59	14.92 14.91	4.86 4.86	0 0
7/16/02 12:39:25	11.11 11.1	10.98 10.89	10.8 10.8	10.68 10.68	7.59	14.91	4.86	0
7/16/02 12:39:26	11.11	10.87	10.8	10.68	7.59	14.91	4.86	õ
7/16/02 12:39:27	11.11	10.87	10.8	10.67	7.59	14.91	4.86	ŏ
7/16/02 12:39:28	11.11	10.87	10.8	10.67	7.59	14.91	4.86	Ō
7/16/02 12:39:30	11.1	10.87	10.8	10.66	7.59	14.91	4.86	0
7/16/02 12:39:31	11.11	10.87	10.8	10.66	7.59	14.91	4.85	0
7/16/02 12:39:32	11.11	10.87	10.8	10.66	7.59	14.91	4.85	0
7/16/02 12:39:33	11.11	10.87	10.8	10.64	7.59	14.91	4.85	0
7/16/02 12:39:35	11.1	10.8 9	10.8	10.66	7.59	14.91	4.86	0
7/16/02 12:39:36	11.11	10.87	10.8	10.64	7.59	14.91	4,86	0
7/16/02 12:39:37	11.11	10.87	10.8	10.66	7.59	14.91	4.86	0
7/16/02 12:39:38	11.1	10.92	10.8	10.64	7.59	14.91 14.91	4,86 4,86	0
7/16/02 12:39:40 7/16/02 12:39:41	11,11 11,1	10.89 10.92	10.8 10.8	10.64 10.64	`7.59 7.59	14.91	4.86	0
7/16/02 12:39:41	11.11	10.92	10.8	10.64	7.59	14.91	4.86	ŏ
7/16/02 12:39:42	11.11	10.94	10.8	10.64	7.59	14.91	4.86	ŏ
7/16/02 12:39:44	11.11	10.96	10.8	10.64	7.59	14.91	4.85	ō
7/16/02 12:39:46	11.1	10.94	10.8	10.64	7.59	14.91	4.86	Ó
7/16/02 12:39:47	11.1	10.96	10.8	10.64	7.59	14.9	4.86	0
7/16/02 12:39:48	11.11	10.96	10.8	10.63	7.59	14.9	4.86	0
7/16/02 12:39:49	11.1	10.98	10,8	10,63	7.58	14.9	4.86	0
7/16/02 12:39:51	11.11	11	10.8	10.63	7.59	14.9	4.85	0
7/16/02 12:39:52	11.1	11 -	10.8	10.63	7.59	14.9	4.86	0
7/16/02 12:39:53	11.1	11	10.8	10.63	7.58	14.9	4.85	0
7/16/02 12:39:54	11.1	11.02	10.8	10.63	7,59	14.91	4.85	0
7/16/02 12:39:56 7/16/02 12:39:59	11.1 11.11	11.05	10.8	10.63	7.59 7.59	14.9 14.9	4.85 4.85	0 0
7/16/02 12:39:59	11.1	11.2 11.13	10.8 10.8	10.63 10.63	7.59	14.91	4.85	0
7/16/02 12:40:00	11.1	11.15	10.8	10.63	7.59	14.89	4.85	Ő
7/16/02 12:40:03	11.1	11.18	10.8	10.63	7.59	14.9	4.86	õ
7/16/02 12:40:04	11.1	11.18	10,8	10.63	7.59	14.9	4.86	Ō
7/16/02 12:40:05	11.1	11.22	10.8	10.64	7.59	14.9	4,85	0
7/16/02 12:40:06	11.1	11.24	10.8	10.64	7.59	14.9	4.86	0
7/16/02 12:40:08	11.1	11.26	10,8	10.64	7.58	14.9	4.86	0
7/16/02 12:40:09	11.1	11.31	10.8	10.64	7.59	14.9	4.86	0
7/16/02 12:40:10	11.1	11.31	10.8	10.64	7.59	14.9	4.85	0
7/16/02 12:40:11	11.1	11.35	10.8	10.64	7,59	14.9	4.86	0
7/16/02 12:40:12	11.1	11.41	10.8	10.64	7.59	14.89	4.86	0 0
7/16/02 12:40:14 7/16/02 12:40:15	11.1 11.1	11.46 11.48	10.8 10.8	10.66 10.66	7.59 7.59	14,89 14.9	4.85 4.85	0
7/16/02 12:40:15	11.1	11.52	10,8	10.66	7.58	14.9	4.85	ő
7/16/02 12:40:17	11.11	11.56	10.8	10.66	7.58	14.9	4.85	ŏ
7/16/02 12:40:19	11.1	11.59	10.8	10.67	7.59	14.9	4.85	ō
7/16/02 12:40:20	11.1	11.65	10.8	10.68	7.59	14.9	4.85	0
7/16/02 12:40:21	11.1	11.69	10.8	10.67	7.58	14,9	4.85	0
7/16/02 12:40:22	11.1	11.74	10.8	10.68	7.59	14.9	4.85	0
7/16/02 12:40:24	11.1	11.78	10.8	10.69	7.59	14.9	4.85	0
7/16/02 12:40:25	11.1	11.82	10.8	10.69	7.59	14.9	4.85	0
7/16/02 12:40:26	11.1	11.85	10.8	10.7	7.58	14.9	4.85	0
7/16/02 12:40:27	11.1 11.1	11.91 11.95	10.8 10.8	10.71 10.7	7.59 7.59	14.89 14.9	4.85 4.85	0 0
7/16/02 12:40:29 7/16/02 12:40:30	11.1	11.98	10.8	10.71	7.59	14.9	4.85	0
7/16/02 12:40:30	11.1	12.02	10.8	10.71	7.58	14.89	4,85	0
7/16/02 12:40:33	11.1	12.04	10.8	10.72	7.59	14.9	4.85	õ
7/16/02 12:40:36	11.1	12.32	10.8	10.73	7,59	14.9	4.85	ō
7/16/02 12:40:37	11.1	12.3	10,8	10.73	7.58	14.9	4,85	0
7/16/02 12:40:38	11.1	12.32	10.8	10,74	7.58	14.89	4,85	0
7/16/02 12:40:39	11.1	12.34	10.8	10.75	7.58	14.9	4.85	0
7/16/02 12:40:41	11.1	12.37	10,8	10.76	7.59	14.89	4.85	0
7/16/02 12:40:42	11.1	12.37	10.8	10.77	7.59	14.9	4.85	0
7/16/02 12:40:43	11.1	12.37	10.8	10.79	7.58	14.89	4.85	0
7/16/02 12:40:44	11.1	12.39	10.8	10.8	7.59	14.89	4.85	0
7/16/02 12:40:45	11.1	12.39 12.39	10.8 10.8	10.8 10.81	7.58 7.58	14.9 14.9	4.85	0
7/16/02 12:40:47 7/16/02 12:40:48	11.1 11.1	12.39	10.8	10.81	7.58	14. 9 14.89	4.85 4.85	0 0
7/16/02 12:40:48	11.1	12.34	10.8	10.82	7.58	14.09	4.85	0
7/16/02 12:40:49	11.1	12.34	10.8	10.82	7,59	14.9	4.85	0
7/16/02 12:40:52	11.1	12.32	10.8	10.83	7.58	14.9	4.85	ő
7/16/02 12:40:53	11.1	12.32	10.8	10.83	7.58	14.89	4.85	ō
7/16/02 12:40:54	11.1	12.3	10.8	10.84	7.58	14.89	4.85	Ō
7/16/02 12:40:55	11.1	12.28	10.8	10.84	7.58	14.89	4,85	0
7/16/02 12:40:57	11.1	12.28	10.8	10.85	7.59	14.9	4.85	0

,

Date	mw3a	mw3b	mw3c	mw3d	mw3e	mw3f	canal laii	
7/16/02 12:40:58 7/16/02 12:40:59	11.1 11.1	12.26 12.26	10.8 10.8	10.85 10.85	7.59 7.59	14.9 14.9	4.85 4.85	0
7/16/02 12:40:08	11.1	12.26	10.8	10.85	7.59	14.9	4.85	0 0
7/16/02 12:41:02	11.1	12.24	10.8	10.85	7.58	14.89	4.85	0
7/16/02 12:41:03	11.1	12.17	10.8	10.85	7.58	14.9	4.85	ō
7/16/02 12:41:04	11.1	12.19	10.8	10.85	7.58	14.89	4.85	Ō
7/16/02 12:41:06	11.1	12.17	10.8	10.8 6	7.58	14.9	4.85	0
7/16/02 12:41:07	11.1	12.17	10.8	10.86	7.58	14.9	4.85	0
7/16/02 12:41:08	11.1	12.17	10.8	10.86	7.58	14.9	4.85	0
7/16/02 12:41:11 7/16/02 12:41:12	11.1 11.1	12.28 12.19	10.79 10.8	10.86 10.86	7.58 7.59	14.9 14.9	4.85 4.85	0
7/16/02 12:41:13	11.1	12.13	10.8	10.86	7.58	14.91	4.85	0 0
7/16/02 12:41:15	11.1	12.15	10.8	10.86	7.58	14.9	4.85	õ
7/16/02 12:41:16	11.1	12.17	10.8	10.86	7,58	14.9	4.85	ō
7/16/02 12:41:17	1 1 .1	12.15	10.79	10.86	7.58	14.89	4.85	0
7/16/02 12:41:18	11.1	12.17	10.8	10.86	7.58	14.9	4.85	0
7/16/02 12:41:20	11.1	12.17	10.8	10.86	7.58	14.9	4.85	0
7/16/02 12:41:21 7/16/02 12:41:22	11.1 11.1	12.19 12.19	10.8 10.8	10.86 10.86	7.58 7.58	14.9 14.9	4.85	0
7/16/02 12:41:23	11.1	12.19	10.8	10.86	7.58	14.9	4.85 4.85	0 0
7/16/02 12:41:25	11.1	12.21	10.8	10.86	7.58	14.9	4.85	ő
7/16/02 12:41:26	11.1	12.21	10.8	10.86	7.58	14.9	4.85	õ
7/16/02 12:41:27	11.1	12.21	10.8	10.86	7.58	14.9	4.85	Ó
7/16/02 12:41:28	11.1	12.24	10.8	10.86	7.58	14.9	4.85	΄O
7/16/02 12:41:30	11.1	12.26	10.8	10.86	7.58	14.9	4.85	0
7/16/02 12:41:31 7/16/02 12:41:32	11.1	12.26	10.8	10.86	7,58	14.9	4.85	0
7/16/02 12:41:32	11.1 11.1	12.28 12.3	10.8 10.79	10.87 10.88	7.58 7.58	14.9 14.91	4.85	0 0
7/16/02 12:41:35	11.1	12.32	10.79	10.87	7.58	14.9	4.85 4,85	0
7/16/02 12:41:36	11.1	12.32	10.79	10.87	7.58	14.9	4.85	ŏ
7/16/02 12:41:37	11.1	12.37	10.8	10.87	7.58	14.9	4.85	Ō
7/16/02 12:41:39	11.1	12.37	10,79	10.88	7.58	14.9	4.85	0
7/16/02 12:41:40	11.1	12.39	10.79	10.87	7.58	14.9	4.85	0
7/16/02 12:41:41	11.1	12.41	10.8	10.88	7.58	14.91	4.85	0
7/16/02 12:41:42 7/16/02 12:41:44	11.1 11.1	12.43 12.5	10.8 10.8	10.88 10.89	7.58 7.58	14.91 14.9	4.84 4.85	0 0
7/16/02 12:41:46	11.1	12.67	10.8	10.89	7.58	14.9	4.85	0
7/16/02 12:41:48	11.1	12.63	10.8	10.9	7.58	14.9	4.85	0
7/16/02 12:41:49	11.1	12.65	10.8	10.89	7.58	14.9	4.85	õ
7/16/02 12:41:50	11.1	12.67	10.8	10.89	7.58	14,91	4.85	0
7/16/02 12:41:51	11.1	12.67	10.8	10.9	7.58	14.9	4.85	0
7/16/02 12:41:53	11.1	12.69	10.8	10.9	7.58	14.91	4.85	0
7/16/02 12:41:54 7/16/02 12:41:55	11.1 11.1	12.69 12.67	10.8 10.79	10.92 10.9	7.58 7.58	14.91	4.85	0
7/16/02 12:41:56	11.1	12.67	10.78	10.93	7.58	14.91 14.9	4.84 4.85	0 0
7/16/02 12:41:58	11.1	12.67	10.8	10.93	7.58	14.9	4.85	ö
7/16/02 12:41:59	11.1	12.65	10.79	10.93	7.58	14.91	4.85	õ
7/16/02 12:42:00	11.1	12.63	10.79	10.93	7.58	14.91	4.85	0
7/16/02 12:42:01	11.1	12.6	10.8	10.94	7.58	14.9	4.85	0
7/16/02 12:42:03	11.1	12,6	10.8	10.94	7.58	14.91	4.84	0
7/16/02 12:42:04 7/16/02 12:42:05	11.1 11.1	12.56 12.47	10.79 10.8	10.94 10.95	7.58 7.58	14.91 14.91	4.84 4.84	0
7/16/02 12:42:07	11.1	12.45	10.8	10.95	7.58	14.91	4.84	0 0
7/16/02 12:42:08	11.1	12.41	10.79	10.94	7.58	14.91	4.84	ŏ
7/16/02 12:42:09	11.1	12.37	10.8	10.95	7.58	14.91	4.85	Ō
7/16/02 12:42:10	11.1	12,32	10.79	10.95	7.58	14.91	4.85	0
7/16/02 12:42:12	11.1	12.28	10.79	10.95	7.58	14.91	4.85	0
7/16/02 12:42:13	11.1	12.24	10.79	10.95	7.58	14.91	4.84	0
7/16/02 12:42:14 7/16/02 12:42:15	11.1 11.1	12.19 12.17	10.8 10.8	10.94 10. 9 4	7.58	14.91 14.91	4.85	0
7/16/02 12:42:17	11.1	12.17	10.79	10.94	7.58 7.58	14.91	4.85 4.85	0 0
7/16/02 12:42:18	11.1	12.06	10.79	10.93	7.58	14.9	4.85	0
7/16/02 12:42:19	11.1	12.04	10.79	10.93	7.58	14.91	4.84	õ
7/16/02 12:42:20	11.1	11.98	10.79	10.93	7.58	14.91	4.84	ŏ
7/16/02 12:42:23	11.1	12.04	10.79	10.92	7.58	14.91	4.85	0
7/16/02 12:42:24	11.1	11.91	10.8	10.92	7.58	14.91	4.85	0
7/16/02 12:42:26	11.1	11.82	10.79	10.9	7.58	14.91	4.84	0
7/16/02 12:42:27 7/16/02 12:42:28	11.1 11.1	11.78 11.74	10.8 10.8	10.9 10.9	7.58 7.58	14.91	4.85	0
7/16/02 12:42:29	11.09	11.69	10.8	10.89	7.58 7.58	14.91 14.91	4.84 4.84	0
7/16/02 12:42:31	11.1	11.67	10.8	10.89	7.58	14.91	4.84	0
7/16/02 12:42:32	11.1	11.63	10.8	10.88	7.58	14.91	4.85	0
7/16/02 12:42:33	11.09	11.59	10.8	10.87	7.58	14.91	4.84	ō
7/16/02 12:42:35	11.1	11.56	10.8	10.87	7.58	14.91	4.85	0

_								
Date	mw3a	mw3b	mw3c	mw3d	mw3e	mw3f	canal main	
7/16/02 12:42:36 7/16/02 12:42:37	11.1 11.0 9	11.54 11.52	10.79 10.79	10.86 10.86	7.58 7.58	14.91 14.91	4.85 4.85	0 0
7/16/02 12:42:38	11.1	11.5	10.75	10.86	7.58	14.91	4.85	0
7/16/02 12:42:40	11.09	11.48	10.79	10.85	7.58	14.9	4.85	õ
7/16/02 12:42:41	11.1	11.46	10.79	10.85	7.58	14.91	4.85	0
7/16/02 12:42:42	11.1	11.44	10.79	10.83	7.58	14.91	4.85	0
7/16/02 12:42:43	11.1	11.41	10.8	10.83	7.58	14.91	4.85	0
7/16/02 12:42:45	11.1	11.39	10.79	10.83	7.58	14.91	4.85	0
7/16/02 12:42:46 7/16/02 12:42:47	11.1	11.37	10.79	10.83	7.58	14,9	4.85	0
7/16/02 12:42:48	11.1 11.1	11.35 11.33	10.79 10.79	10.82 10.81	7.58 7.58	14.91 14.91	4.85 4.85	0 0
7/16/02 12:42:50	11.09	11.31	10.79	10.8	7.58	14.91	4.85	ŏ
7/16/02 12:42:51	11.1	11.31	10.79	10.8	7.58	14,91	4.85	õ
7/16/02 12:42:52	11.1	11.28	10,79	10.79	7,58	14.91	4.84	0
7/16/02 12:42:53	11.1	11.26	10.79	10.79	7.58	14.91	4.85	0
7/16/02 12:42:54	11.1	11.24	10.79	10.77	7.58	14.91	4.85	0
7/16/02 12:42:56	11.1	11.24	10.8	10.77	7.58	14.9	4.85	0
7/16/02 12:42:59 7/16/02 12:43:00	11.1 11.1	11.31 11.24	10.79 10.79	10.76	7,58	14.91 14.91	4.85	0
7/16/02 12:43:00	11.1	11.24	10.79	10.75 10.74	7.58 7.58	14.91	4.84 4.85	0 0
7/16/02 12:43:02	11.1	11.22	10.79	10.75	7.58	14.9	4.85	ŏ
7/16/02 12:43:04	11.1	11.2	10.79	10.74	7.58	14.91	4.85	ŏ
7/16/02 12:43:05	11.1	11.2	10.79	10.74	7.58	14.9	4.85	Ō
7/16/02 12:43:06	11.1	11.18	10.79	10.73	7.58	14.91	4.84	0
7/16/02 12:43:07	11.1	11.18	10.79	10.73	7.58	14.9	4.85	0
7/16/02 12:43:09	11.09	11.18	10.79	10.73	7.58	14.91	4.84	0
7/16/02 12:43:10	11.1	11.18	10.79	10.72	7,58	14.91	4.85	0
7/16/02 12:43:12	11.1	11.22	10.8	10.72	7.58	14.91	4.84	0
7/16/02 12:43:14	11.1	11.22 11.24	10.8	10.72 10.72	7.58	14.91	4.85	0
7/16/02 12:43:16 7/16/02 12:43:18	11.1 11.09	11.24	10.79 10.8	10.72	7.58 7.58	14.9 14.91	4.85 4.85	0 0
7/16/02 12:43:20	11.1	11.26	10.8	10.71	7.58	14.91	4.85	0
7/16/02 12:43:22	11.1	11.24	10.79	10.71	7.58	14.9	4.85	ŏ
7/16/02 12:43:24	11.1	11.28	10.8	10.71	7.58	14.91	4.85	Ō
7/16/02 12:43:26	11.1	11.35	10.8	10.7	7.58	14.9	4,85	0
7/16/02 12:43:28	11.1	11.33	10.79	10.7	7.58	14.9	4.85	0
7/16/02 12:43:30	11.1	11.39	10.79	10.7	7.58	14.9	4.85	0
7/16/02 12:43:32	11.09	11.37	10.79	10.7	7.58	14.9	4.85	0
7/16/02 12:43:34 7/16/02 12:43:36	11.1	11.44	10.79	10.7	7.58	14.9	4.85	0
7/16/02 12:43:38	11.1 11.1	11.48 11.52	10.8 10.7 9	10.7 10.7	7.58 7.58	14.9 14.9	4.85 4.85	0 0
7/16/02 12:43:40	11.1	11.54	10.75	10.7	7.58	14.89	4.85	0
7/16/02 12:43:42	11.1	11.59	10.8	10.7	7.58	14.89	4.85	õ
7/16/02 12:43:44	11.1	11.63	10.8	10.7	7.58	14.89	4.85	Ō
7/16/02 12:43:46	11,1	11.67	10.8	10.71	7.58	14.9	4.85	0
7/16/02 12:43:48	11.1	11.72	10.79	10,71	7.58	14.89	4.85	0
7/16/02 12:43:50	11.1	11.78	10.8	10.72	7.58	14.89	4.85	0
7/16/02 12:43:52	11.1	11.8	10.79	10,71	7.58	14.9	4.84	0
7/16/02 12:43:54 7/16/02 12:43:56	11.1 11.1	11.87 11.87	10.79 10.79	10.72 10.72	7.58 7.58	14.89 14.9	4.84	0
7/16/02 12:43:58	11.1	11.91	10.79	10.72	7.58	14.9	4.84 4.84	0 0
7/16/02 12:44:00	11.1	12.04	10.8	10.73	7.58	14.00	4.85	ŏ
7/16/02 12:44:07	11.09	12.28	10.79	10.75	7.58	14.9	4.84	ŏ
7/16/02 12:44:13	11.09	12.56	10.79	10.79	7.58	14.9	4.85	Ó
7/16/02 12:44:18	11.09	12.67	10.79	10.82	7.57	14.89	4.84	. 0
7/16/02 12:44:24	11.1	12.82	10.79	10.85	7.58	14.89	4.84	0
7/16/02 12:44:28	11.09	12.86	10.79	10.86	7.57	14.89	4.84	0
7/16/02 12:44:35	11.09	12,84	10.79	10.89	7.57	14.89	4.84	0
7/16/02 12:44:39 7/16/02 12:44:46	11.09 11.09	12.84 12.76	10.79 10.79	10.9 10.93	7.57 7.57	14.89	4.85	0
7/16/02 12:44:52	11.09	12.69	10.79	10.93	7.57	14.89 14.9	4.84 4.85	0 0
7/16/02 12:44:57	11.09	12.67	10.79	10.93	7.57	14.9	4,85	0
7/16/02 12:45:03	11.09	12.65	10.79	10.94	7.57	14.9	4.85	ŏ
7/16/02 12:45:07	11.09	12.63	10.79	10,93	7.57	14.9	4.85	õ
7/16/02 12:45:14	11.09	12.67	10.79	10.92	7.57	14.91	4.85	Õ
7/16/02 12:45:18	11.09	12.65	10.79	10,93	7.57	14.9	4.85	0
7/16/02 12:45:25	11.09	12.71	10.79	10.92	7.57	14.91	4.85	0
7/16/02 12:45:29	11.09	12,71	10.79	10.93	7.57	14.9	4.85	0
7/16/02 12:45:36 7/16/02 12:45:42	11.09	12.76 12.93	10.79 10.79	10.92	7.57	14.9	4.85	0
7/16/02 12:45:46	11.09 11.08	12.93	10.79	10.94 10.94	7.57 7.57	14.91 14.91	4.85 4.85	0
7/16/02 12:45:53	11.09	13.19	10.79	10.94	7.57	14.91	4.85	0
7/16/02 12:45:57	11.09	13.1	10.79	10.97	7.57	14.9	4.85	0
7/16/02 12:46:04	11.09	12.86	10.79	10.98	7.57	14.9	4.85	õ

Date	тwЗа	mw3b	mw3c	mw3d	mw3e	mw3f	canal lair	gauge
7/16/02 12:46:08	11.09	12.39	10.79	10.98	7.57	14.91	4.85	0
7/16/02 12:46:14	11.08	12.06	10.79	10.95	7.57	14.9	4.85	0
7/16/02 12:46:21 7/16/02 12:46:25	11.09 11.08	11.67 11.28	10.79 10.79	10.9 10.86	7.57 7.57	14.91 14.91	4.85 4.85	0 0
7/16/02 12:46:32	11.08	11.11	10.79	10.80	7.57	14.9	4.85	0
7/16/02 12:46:36	11.08	10.98	10.79	10.76	7.57	14.9	4.85	ŏ
7/16/02 12:46:42	11.09	11	10.79	10.71	7.57	14.9	4.85	ō
7/16/02 12:46:47	11.08	10.76	10.79	10.68	7.57	14.9	4.85	0
7/16/02 12:46:53	11.08	10.92	10.79	10.64	7.57	14.9	4.85	Ð
7/16/02 12:46:58	11.08	10.79	10.79	10.63	7.57	14.9	4,84	0
7/16/02 12:47:04	11.09	10.96	10,79	10.59	7.57	14.9	4.85	0
7/16/02 12:47:11	11.08	11.11	10.79	10.57	7.57	14.89	4.85	0
7/16/02 12:47:15 7/16/02 12:47:22	11.08 11.08	10.89	10.79 10.79	10.57 10.56	7.57 7.57	14.88 14.89	4.85 4.85	0 0
7/16/02 12:47:26	11.08	11.05 11.13	10.79	10.56	7.57	14.88	4.85	0
7/16/02 12:47:32	11.08	11.41	10.79	10.57	7.57	14.88	4.85	ŏ
7/16/02 12:47:37	11.08	11.46	10.79	10.58	7.57	14.88	4.84	0
7/16/02 12:47:43	11.08	11.93	10.79	10.59	7.57	14.87	4.84	0
7/16/02 12:47:50	11.08	12,24	10.79	10.62	7.57	14.88	4.85	0
7/16/02 12:47:54	11.08	12.15	10.79	10.64	7.57	14.87	4.85	0
7/16/02 12:48:00	11.08	12.28	10.79	10.69	7.57	14.88	4.85	0
7/16/02 12:48:05	11.08	12.39	10.79	10.71	7.56	14.87	4.85	0
7/16/02 12:48:11	11.08	12.54	10.79	10.73	7.56	14.88	4.84	0
7/16/02 12:48:16 7/16/02 12:48:22	11.08 11.08	12.56 12.69	10.79 10.79	10.76 10.8	7.56 7.56	14.88 14.87	4.85 4.84	0 0
7/16/02 12:48:27	11.08	12.73	10.79	10.82	7.57	14.87	4.84	0
7/16/02 12:48:33	11.08	12.78	10.79	10.83	7.56	14.88	4.84	ŏ
7/16/02 12:48:39	11.08	12.84	10.79	10.85	7.56	14.88	4.84	õ
7/16/02 12:48:44	11.08	12.8	10.79	10.86	7.56	14.88	4.84	0
7/16/02 12:48:50	11.08	12.95	10.79	10.87	7.56	14.88	4.84	0
7/16/02 12:48:55	11.08	12.91	10.79	10.88	7.56	14.88	4.84	0
7/16/02 12:49:01	11.08	13.02	10.79	10.89	7.56	14.88	4.84	0
7/16/02 12:49:06	11.08	12.93	10.78	10.9	7.56	14.88	4.84	0
7/16/02 12:49:12 7/16/02 12:49:18	11.07 11.08	12.91 12.95	10.79 10.79	10.92 10.92	7.56 7,56	14.89 14.88	4.84 4.84	0 0
7/16/02 12:49:18	11.08 11.07	12.93	10.79	10.92	7,56	14.80	4.84	0
7/16/02 12:49:29	11.08	13.1	10.79	10.93	7.56	14.89	4.84	0
7/16/02 12:49:34	11.08	13.02	10.78	10.94	7.56	14.89	4.84	õ
7/16/02 12:49:40	11.08	12.99	10.79	10.94	7.56	14.89	4.84	0
7/16/02 12:49:45	11.08	12.99	10.79	10.95	7.56	14.89	4.84	0
7/16/02 12:49:51	11.07	13.23	10.79	10.94	7.56	14.89	4.84	0
7/16/02 12:49:57	11.07	12.93	10.78	10.94	7.56	14.89	4.84	0
7/16/02 12:50:02	11.07	12.78	10.78	10.94	7.56	14.89	4.84	0
7/16/02 12:50:08 7/16/02 12:50:13	11.07 11.08	12.69 12.69	10.78 10.78	10.94 10.93	7.56 7.56	14.89 14.9	4.84 4.84	0 0
7/16/02 12:50:19	11.07	12.63	10.78	10.92	7.56	14.9	4.84	0
7/16/02 12:50:24	11.07	12.67	10.78	10.92	7.56	14.89	4.84	ŏ
7/16/02 12:50:30	11.07	12.73	10.78	10.92	7.56	14.9	4.84	ō
7/16/02 12:50:36	11.07	13.32	10.78	10.9	7.56	14,89	4.84	0
7/16/02 12:50:41	11.07	12.97	10.78	10.9	7.56	14.89	4.84	0
7/16/02 12:50:47	11.07	13.77	10.78	10.92	7.56	14.9	4.84	0
7/16/02 12:50:52 7/16/02 12:50:58	11.07 11.07	13.25 13.1	10.78 10.78	10.93 10.93	7.56 7.56	14.89	4.84	0
7/16/02 12:51:03	11.07	13.02	10.78	10.93	7.56	14.9 14.89	4.84 4.84	0 0
7/16/02 12:51:09	11.07	13.17	10.78	10.94	7.56	14.9	4.84	0
7/16/02 12:51:15	11.07	13.02	10.78	10.94	7.56	14.9	4.84	ō
7/16/02 12:51:20	11.07	12.95	10.78	10.94	7.56	14.89	4.84	0
7/16/02 12:51:26	11.07	13.12	10.78	10.93	7.55	14.9	4.84	0
7/16/02 12:51:31	11.07	12.65	10.78	10.92	7.55	14.89	4,84	0
7/16/02 12:51:37	11.07	12.43	10.78	10.89	7.55	14.9	4.84	0
7/16/02 12:51:42	11.07	12.37	10.78	10.88	7.55	14.89	4.83	0
7/16/02 12:51:48 7/16/02 12:51:55	11.07 11.07	12.02 11.78	10.78 10.78	10.86 10.83	7.55 7.55	14.89 14.89	4.84 4.84	0
7/16/02 12:51:55	11.07	11,65	10.78	10.81	7.55	14.89	4.64 4.84	0 0
7/16/02 12:52:06	11.07	11.46	10.78	10.76	7.55	14.89	4.83	0
7/16/02 12:52:10	11.07	11.31	10.78	10.73	7.55	14.89	4.84	õ
7/16/02 12:52:16	11.07	11.31	10.78	10.71	7.55	14.89	4.83	õ
7/16/02 12:52:21	11.07	11.35	10.78	10.69	7.55	14.89	4.84	0
7/16/02 12:52:27	11.07	11.31	10.78	10.68	7.55	14.88	4.84	0
7/16/02 12:52:34	11.07	11.44	10,78	10.66	7.55	14.89	4.84	0
7/16/02 12:52:38	11.07	11.59 11.89	10.78 10.78	10.66 10.66	7.55 7.55	14.88 14.88	4.84	0
7/16/02 12:52:44 7/16/02 12:52:49	11.06 11.07	12.13	10.78	10.66	7.55	14.88 14.88	4.83 4.83	0
7/16/02 12:52:55	11.07	12.39	10.78	10.69	7.55	14.87	4.83	0
					,,		.,	v

1

Date	mw3a	mw3b	mw3c	mw3d	mw3e	mw3f	canal iain	
7/16/02 12:53:00	11.06	12.47	10.78	10.72	7.55	14.87 14.88	4.84 4.84	0
7/16/02 12:53:06 7/16/02 12:53:13	11.07 11.06	12.69 12.78	10,78 10,78	10.75 10.79	7.55 7.55	14.87	4.84	ő
7/16/02 12:53:17	11.06	12.95	10.78	10.81	7.55	14.88	4.84	ŏ
7/16/02 12:53:23	11.06	12.86	10.78	10.83	7.55	14.87	4.83	0
7/16/02 12:53:28	11.07	12.82	10.78	10.84	7.55	14.87	4.83	0
7/16/02 12:53:34	11.06	12.86	10.78	10.85	7.55	14.88	4.83	0
7/16/02 12:53:39	11.06	12.99	10.78	10.86	7.55	14.87	4.83	0
7/16/02 12:53:45	11.06	13.02	10.78	10.87 10.88	7.55	14.88 14.88	4.83 4.83	0
7/16/02 12:53:50 7/16/02 12:53:56	11.06 11.06	13.15 13.1	10.78 10.77	10.88	7.55 7.55	14.88	4.83	0
7/16/02 12:54:03	11.06	13.1	10.77	10.9	7.55	14.88	4.83	õ
7/16/02 12:54:07	11.06	12.95	10.78	10.93	7.55	14.88	4.83	0
7/16/02 12:54:13	11.06	12.89	10.77	10.93	7.55	14.88	4.83	0
7/16/02 12:54:18	11.06	12.73	10.77	10.92	7.55	14.89	4.83	0
7/16/02 12:54:24	11.06	12.69	10.77	10.92	7.55	14.88	4.83	0
7/16/02 12:54:29	11.06	12.65	10.78	10.9	7.55 7.65	14.89 14.89	4.83 4.83	0 0
7/16/02 12:54:35 7/16/02 12:54:41	11.06 11.06	12.58 12.47	10.77 10.77	10.89 10.89	7.55	14.88	4.83	ō
7/16/02 12:54:46	11.06	12.47	10.77	10.88	7.55	14.88	4.83	ŏ
7/16/02 12:54:52	11.06	12.5	10.78	10.87	7.55	14.89	4.82	0
7/16/02 12:54:57	11,06	12.45	10.77	10.86	7,55	14.88	4.83	0
7/16/02 12:55:03	11.06	12.43	10.77	10.85	7.55	14.89	4.83	0
7/16/02 12:55:08	11.06	12.43	10.77	10.85	7.55	14.88	4.83	0
7/16/02 12:55:14	11.06	12,52	10.77	10.84	7.55	14.89	4.83	0 0
7/16/02 12:55:19 7/16/02 12:55:25	11.06 11.06	12.52 12.65	10.77 10.77	10.84 10.85	7.54 7.55	14.89 14.88	4.83 4.83	0
7/16/02 12:55:31	11.00	12.05	10.77	10.86	7.55	14.89	4.83	ŏ
7/16/02 12:55:36	11.06	12.93	10.77	10.86	7.55	14.88	4.83	õ
7/16/02 12:55:42	11,06	12.99	10.77	10.88	7.55	14.89	4.83	0
7/16/02 12:55:47	11.06	13.08	10.77	10.9	7.54	14.88	4.83	0
7/16/02 12:55:53	11.06	13.1	10.77	10.92	7.54	14.89	4.83	0
7/16/02 12:55:58	11.06	12.93	10.77	10.93	7.54	14.88	4.83	0
7/16/02 12:56:04	11.06	12.89	10.77	10.93	7.55	14.89	4.83	0
7/16/02 12:56:10 7/16/02 12:56:15	11.06 11.06	12.91 12.89	10.77 10. 77	10.94 10.94	7.54 7.54	14.89 14.89	4.83 4.83	0 0
7/16/02 12:56:21	11.06	12.03	10.77	10.93	7.54	14,89	4.83	õ
7/16/02 12:56:26	11.06	12.8	10.77	10.93	7.54	14.88	4.82	0
7/16/02 12:56:32	11.06	12.82	10,77	10.93	7.54	14.89	4.83	0
7/16/02 12:56:40	11.06	12.82	10.77	10.92	7.54	14.88	4.82	0
7/16/02 12:56:50	11.06	12.97	10.77	10.92	7.54	14.89	4.83	0
7/16/02 12:57:00	11.05	13.21	10.77	10.93	7.54	14.89	4.82	0 0
7/16/02 12:57:10 7/16/02 12:57:20	11.05 11.06	13.28 13.17	10.77 10.77	10.96 10.97	7.54 7.54	14.89 14.89	4.83 4.82	0
7/16/02 12:57:30	11.05	13.02	10.77	10.98	7.54	14.89	4.82	õ
7/16/02 12:57:40	11.05	12.86	10.77	10.95	7.54	14.89	4.82	ō
7/16/02 12:57:50	11.05	12.73	10,77	10.94	7.54	14.89	4.82	0
7/16/02 12:58:00	11.05	12.67	10.77	10.92	7.54	14.89	4.82	0
7/16/02 12:58:10	11.05	12.58	10.77	10.89	7.54	14.89	4.81	0
7/16/02 12:58:20	11.05	12.47	10.77	10.87	7.54	14.89	4.81	0
7/16/02 12:58:30 7/16/02 12:58:40	11.05 11.05	12.43 12.45	10.77 10.77	10.85 10.84	7.54 7.54	14.89 14.89	4.81 4.81	0 0
7/16/02 12:58:50	11.05	12.43	10.77	10.83	7.54	14.88	4.81	ő
7/16/02 12:59:00	11.05	12.52	10.77	10.82	7.54	14.88	4.81	Ō
7/16/02 12:59:10	11.05	12.67	10.77	10.82	7.54	14.87	4.81	0
7/16/02 12:59:20	11.05	12.82	10.77	10.83	7.54	14.88	4.81	0
7/16/02 12:59:30	11.05	13.08	10.77	10.85	7.54	14.89	4.81	0
7/16/02 12:59:40	11.05	13.3	10.77	10.89	7.54	14.88	4.81	0
7/16/02 12:59:50	11.05 11.05	13.23 13.04	10.77 10.77	10.92 10.93	7.54 7.54	14.88 14.88	4.81 4.81	0 0
7/16/02 13:00:00 7/16/02 13:00:10	11.05	12,78	10.77	10.93	7.54	14.89	4.81	0 0
7/16/02 13:00:20	11.00	12.5	10.76	10.89	7.54	14.88	4.81	õ
7/16/02 13:00:30	11.05	12.32	10.77	10.85	7.54	14.88	4.81	Ō
7/16/02 13:00:40	11.04	12.08	10.77	10.82	7.54	14.88	4.81	0
7/16/02 13:00:50	11.05	12.08	10,76	10.79	7.53	14.88	4.81	0
7/16/02 13:01:00	11.04	11.95	10.77	10.74	7.54	14.88	4.81	0
7/16/02 13:01:10	11.05	12.02	10.76	10.72	7.54	14.87	4.81	0
7/16/02 13:01:20	11.05 11.04	12.02 12.08	10.76 10.76	10.71 10.71	7.53 7.53	14.87 14.87	4.81 4.8	0 0
7/16/02 13:01:30 7/16/02 13:01:40	11.04 11.04	12.08	10.76	10.71	7.53	14.87	4.8 4.81	0
7/16/02 13:01:50	11.04	12.45	10.76	10.72	7.53	14.87	4.81	Ő
7/16/02 13:02:00	11.04	12.67	10.76	10.74	7.53	14.87	4.81	õ
7/16/02 13:02:10	11.04	12.86	10.76	10.79	7.53	14.87	4.8	0
7/16/02 13:02:20	11.04	13.15	10.76	10.83	7.53	14.86	4.8	0

1

Date	mw3a	mw3b	тw3c	mw3d	mw3e	mw3f	canal lai	
7/16/02 13:02:30	11.04	13.28	10,76	10.86	7.53	14.87	4.8	0
7/16/02 13:02:40	11.04	13.54	10.76	10.9	7.53 7.53	14.87	4.8 4.8	0
7/16/02 13:02:50 7/16/02 13:03:00	11.04 11.04	13.62 13.43	10.76 10.76	10.94 10.96	7.53	14.86 14.87	4.81	0
7/16/02 13:03:10	11.03	13.12	10.76	10.96	7,53	14.87	4.81	ō
7/16/02 13:03:20	11.03	12.84	10.76	10.94	7.53	14.87	4.8	0
7/16/02 13:03:30	11.03	12.58	10.76	10.9	7.53	14.87	4.81	0
7/16/02 13:03:40	11.03	12.37	10.76	10.87	7.53	14.87	4.81	0
7/16/02 13:03:50	11.03	12.11	10.76	10.83	7.53	14.88	4.81	0
7/16/02 13:04:00	11.03	12.02	10.76	10.79	7.53 7,53	14.88	4.81 4.8	0 0
7/16/02 13:04:10 7/16/02 13:04:20	11.03 11.03	11.91 11.82	10.76 10.76	10.74 10.72	7.53	14.87 14.87	4.0	0
7/16/02 13:04:30	11.03	11.78	10.76	10.69	7.53	14.87	4.8	õ
7/16/02 13:04:40	11.03	11.69	10.76	10.67	7.53	14.86	4.8	Ō
7/16/02 13:04:50	11.03	11.69	10,76	10.66	7.53	14.86	4.8	0
7/16/02 13:05:00	11,03	11.74	10.76	10.64	7.53	14.86	4.8	0
7/16/02 13:05:10	11.03	11.76	10.76	10.64	7.53	14.86	4.8	0
7/16/02 13:05:20	11.03	11.8	10.76	10.63	7.53	14.85	4.81	0
7/16/02 13:05:30	11.03 11.03	11.89 11.95	10.76 10.76	10.63	7.53 7.53	14.85 14.86	4.81 4.8	0
7/16/02 13:05:40 7/16/02 13:05:50	11.03	12.13	10.76	10.64 10.6 6	7.52	14.85	4.8	0
7/16/02 13:06:00	11.03	12.21	10.76	10.68	7.52	14.85	4.81	ō
7/16/02 13:06:10	11.03	12.37	10.76	10.69	7.52	14.85	4.8	Ō
7/16/02 13:06:20	11.03	12.63	10,75	10.72	7.53	14.85	4.8	0
7/16/02 13:06:30	11.03	12.84	10.76	10.74	7.52	14.85	4.79	0
7/16/02 13:06:40	11.03	13.15	10.76	10.79	7.52	14.85	4.8	0
7/16/02 13:06:50	11.03	13.43	10.75	10.84	7.52	14.85	4.8	0
7/16/02 13:07:00 7/16/02 13:07:10	11.02 11.02	13.45 13.25	10.75 10.75	10.88 10.9	7.52 7.52	14.86 14.86	4.8 4.79	0
7/16/02 13:07:10	11.02	13.04	10.75	10.92	7.52	14.86	4.8	0
7/16/02 13:07:30	11.03	12.82	10.75	10.9	7.53	14.87	4.8	ō
7/16/02 13:07:40	11.02	12.67	10.75	10.88	7.52	14.87	4.8	0
7/16/02 13:07:50	11.02	12.54	10.75	10.86	7.52	14.86	4.8	0
7/16/02 13:08:00	11.02	12.39	10.75	10.82	7.52	14.86	4.8	0
7/16/02 13:08:10	11.02	12.34	10.75	10.8	7.52	14.87	4.8	0
7/16/02 13:08:20	11.02	12.3	10.76	10.77	7.52	14.86	4.8	0
7/16/02 13:08:30 7/16/02 13:08:40	11.02 11.02	12.3 12.32	10.75 10.75	10.76 10.74	7.52 7.52	14.86 14.87	4.8 4.8	0 0
7/16/02 13:08:50	11.02	12.3	10.75	10.74	7.52	14.86	4,79	ŏ
7/16/02 13:09:00	11.02	12.43	10.75	10.74	7.52	14.86	4.79	ō
7/16/02 13:09:30	11.02	12.76	10.75	10.77	7.52	14.85	4.8	0
7/16/02 13:10:00	11.02	13.25	10.75	10.84	7.52	14.86	4.8	0
7/16/02 13:10:30	11.02	13.67	10.75	10.94	7.52	14.86	4.8	-0
7/16/02 13:11:00	11.01	12.21	10.75	10.83	7.52	14.86	4.8	0
7/16/02 13:11:30 7/16/02 13:12:00	11.02	11.93	10.75 10.75	10.69 10.67	7.51 7.52	14.86 14.85	4.8 4.81	0
7/16/02 13:12:30	11.01 11.01	12.41 13.23	10.75	10.07	7.52	14.86	4.8	0 0
7/16/02 13:13:00	11.01	13.77	10.74	10.92	7.51	14.84	4.8	õ
7/16/02 13:13:30	11.01	13.49	10.75	10,96	7.51	14.87	4.8	Ō
7/16/02 13:14:00	11.01	13.3	10.75	10.93	7.51	14.87	4.81	0
7/16/02 13:14:30	11.01	13.49	10.74	10,92	7.51	14.87	4.81	0
7/16/02 13:15:00	11.01	13.88	10.74	10.97	7.51	14.86	4.81	0
7/16/02 13:15:30	11.01	13.02	10.74	10.96	7.51	14.87	4.8	0
7/16/02 13:16:00 7/16/02 13:16:30	11 11.01	12,34 12.17	10.74 10.74	10.81 10.71	7.51 7.51	14.87 14.87	4.8 4.8	0 0
7/16/02 13:17:00	11	12.19	10.74	10.67	7.51	14.85	4.8	ŏ
7/16/02 13:17:30	11	12.8	10.74	10.72	7.5	14.85	4.8	ō
7/16/02 13:18:00	11	13.69	10.73	10.85	7.5	14.85	4.79	0
7/16/02 13:18:30	11	13.08	10.74	10.9	7.5	14.86	4,79	0
7/16/02 13:19:00	10.99	12.5	10.73	10.81	7.5	14.86	4.79	0
7/16/02 13:19:30	11	12.15	10.73	10.71	7.5	14.85	4.79	0
7/16/02 13:20:00 7/16/02 13:20:30	10.99	12.24 12.86	10.73	10.68 10.71	7.5 7.5	14.85	4.79 4.8	0
7/16/02 13:20:30	10,99 11	13.71	10.73 10.74	10.85	7.5	14.85 14.85	4.83	0
7/16/02 13:21:30	10.99	12.93	10.74	10.89	7.5	14.86	4.83	0
7/16/02 13:22:00	10.99	12.11	10.73	10.75	7.5	14.85	4.87	ŏ
7/16/02 13:22:30	10.99	12.21	10.73	10.66	7.5	14.85	4.89	Ō
7/16/02 13:23:00	10.99	12.65	10.73	10.68	7.5	14.84	4.9	0
7/16/02 13:23:30	10.99	13.47	10.73	10.77	7.5	14.84	4.91	0
7/16/02 13:24:00	10.98	12.65	10.73	10.85	7.5	14.85	4,9	0
7/16/02 13:25:00	10.98	12.06 13.64	10.73 10.73	10.62 10.84	7.5 7.49	14.84	4.88	0 0
7/16/02 13:26:00 7/16/02 13:27:00	10.98 10.98	13.64	10.73	10.84	7.49	14.82 14.85	4.86 4.85	0
7/16/02 13:28:00	10.98	13.97	10.72	10.98	7.49	14.86	4.83	ŏ
							. – -	- 1

Date	mw3a	mw3b	mw3c	mw3d	mw3e	mw3f	canal ain	gauge
7/16/02 13:29:00	10.97	13.45	10.72	10.96	7.49	14.87	4.83	0
7/16/02 13:30:00	10.97	14.1	10.72	10.98	7.49	14.86	4.81	0
7/16/02 13:31:00	10.97	12.58	10.72	10.85	7.49	14.87	4.81	0
7/16/02 13:32:00	10.97	12.19	10.71	10.67	7.48	14.85	4.8	0
7/16/02 13:33:00	10.97	13.58	10.71	10.79	7.48	14.82	4.79	0
7/16/02 13:34:00	10.96	13.82	10.71	10.97	7.49	14.86	4.79	0
7/16/02 13:35:00	10.96	14.03	10.71	11.05	7.48	14.86	4.81	0
7/16/02 13:36:00	10.96	13.58	10.71	10.97	7.48	14.86	4.85	0 0
7/16/02 13:37:00	10.96	14.47	10.71	11.02	7.48	14.86 14.87	4.88 4.91	0
7/16/02 13:38:00 7/16/02 13:39:00	10.96 10.95	13.62 13.86	10.71 10.71	10.97 10.96	7.48 7.48	14.86	4.91	0
7/16/02 13:40:00	10.95	14.32	10.71	11.05	7.48	14.87	4.95	ŏ
7/16/02 13:41:00	10.95	12.47	10.7	10.89	7.48	14.87	4.96	õ
7/16/02 13:42:00	10,95	12.21	10.7	10.67	7.48	14.85	4.96	Õ
7/16/02 13:43:00	10.95	13.06	10.7	10.75	7.48	14.82	4.93	0
7/16/02 13:44:00	10.94	14.06	10.7	10.97	7.48	14.84	4.9	0
7/16/02 13:45:00	10.94	14.27	10.7	11.07	7.47	14.86	4.88	0
7/16/02 13:46:00	10.94	12.8	10.7	10.88	7.47	14.86	4.85	0
7/16/02 13:47:00	10.94	12.28	10,69	10.64	7.47	14.84	4.83	0
7/16/02 13:48:00	10.94	13.69	10.69	10.81	7.46	14.81	4.83	0
7/16/02 13:49:00	10.94	14.06	10.7	11.01	7.47	14.84	4.82	0
7/16/02 13:50:00	10.94	13.28	10.69	10.9	7.46	14.85	4.81	0
7/16/02 13:51:00	10.94	13.99	10.69	10.93	7.46	14.85	4.81	0
7/16/02 13:52:00	10,93	13.45	10.69	10.96	7.46	14.85 14.84	4.8 4.81	0 0
7/16/02 13:53:00	10.93 10.93	13.02 13.73	10.68 10.68	10.83 10.89	7.46 7.46	14.84	4.81	0
7/16/02 13:54:00 7/16/02 13:55:00	10.93	12.65	10.68	10.89	7.40	14.85	4.79	ő
7/16/02 13:56:00	10.92	12.19	10.68	10.64	7.46	14,81	4.79	ŏ
7/16/02 13:57:00	10.93	13.17	10.68	10.72	7.46	14.81	4.81	õ
7/16/02 13:58:00	10.92	14.03	10.68	10.97	7.46	14.82	4.84	õ
7/16/02 13:59:00	10.92	13.71	10.68	10,95	7.45	14.85	4.83	0
7/16/02 14:00:00	10.92	13.84	10.68	10.95	7.45	14.82	4.82	0
7/16/02 14:01:00	10.92	14.01	10.67	11.05	7.45	14.84	4.82	0
7/16/02 14:02:00	10.92	12,58	10.67	10.81	7.45	14.84	4.81	0
7/16/02 14:03:00	10.92	12.52	10.67	10.67	7.45	14.82	4.83	0
7/16/02 14:04:00	10.91	13.32	10.67	10.75	7.45	14.8	4.84	0
7/16/02 14:05:00	10.91	12.8	10.67	10.89	7.45	14.81	4.88	0
7/16/02 14:06:00	10,91	12.17	10.67	10.62	7.45	14.8	4.9	0
7/16/02 14:07:00	10.91 10.9	13.88 14.32	10.67 10.66	10.77 10.98	7.45 7.45	14.79 14.81	4.89 4.88	0 0
7/16/02 14:08:00 7/16/02 14:09:00	10.9	13.56	10.66	10.98	7.45	14.82	4.85	0
7/16/02 14:10:00	10.9	13.45	10.66	10.85	7.44	14.81	4.85	Ö
7/16/02 14:11:00	10.9	14.4	10.66	10.95	7.44	14.81	4.85	õ
7/16/02 14:12:00	10.9	13.34	10.65	10.92	7.44	14.82	4.83	õ
7/16/02 14:13:00	10.9	12.6	10.66	10.69	7.44	14.81	4.83	0
7/16/02 14:14:00	10.9	13.19	10.65	10.7	7.44	14.79	4.82	0
7/16/02 14:15:00	10.89	14.32	10.65	10.92	7.43	14.8	4.82	0
7/16/02 14:16:00	10.89	13.43	10.65	10.86	7.43	14.8	4.82	0
7/16/02 14:17:00	10.89	13.08	10.64	10. 76	7.43	14.81	4.81	0
7/16/02 14:18:00	10.89	13.45	10.65	10.77	7.43	14.79	4.81	0
7/16/02 14:19:00	10.89	14.51	10.64	10.95	7.43	14.79	4.81	0
7/16/02 14:20:00	10.89	13.97	10.64 10.64	10.96	7.43	14.81 14.82	4.81	0
7/16/02 14:21:00	10.89	14.4 12.8	10.64	10.97 10.88	7.43 7.43	14.82	4.81 4.81	0 0
7/16/02 14:22:00 7/16/02 14:23:00	10.89 10.88	12.65	10.64	10.62	7.43	14.62	4.81	0
7/16/02 14:24:00	10.89	14.06	10.64	10.82	7.42	14.79	4.81	ŏ
7/16/02 14:29:00	10.88	13.6	10.63	10.81	7.42	14.8	4.8	ŏ
7/16/02 14:34:00	10.87	12.67	10.63	10.66	7.42	14,79	4.79	õ
7/16/02 14:39:00	10.86	13.17	10.62	10.7	7.41	14.78	4.79	ŏ
7/16/02 14:44:00	10.86	13.88	10.61	10.93	7.41	14.8	4.81	0
7/16/02 14:49:00	10,86	13.36	10.61	10.75	7.41	14.78	4.8	0
7/16/02 14:54:00	10.85	14.16	10.6	10.97	7.41	14.8	4.8	0
7/16/02 14:59:00	10.85	14.23	10.6	10.98	7.4	14.79	4.8	0
7/16/02 15:04:00	10.85	13.71	10.59	10.8	7.4	14.77	4.79	0
7/16/02 15:09:00	10.84	13.71	10.59	11.01	7.4	14.81	4.81	0
7/16/02 15:14:00	10.83	12.45	10.58	10.64	7.39	14.77	4.82	0
7/16/02 15:19:00	10,83	12.6	10.58	10.68	7.38	14.78	4.87	0
7/16/02 15:24:00	10.83	13.54	10.58	10.86	7.38	14.79	4.85	0
7/16/02 15:29:00	10.83	12.8 12.69	10.57 10.57	10.69	7.38	14.78	4.85	0
7/16/02 15:34:00 7/16/02 15:39:00	10.82 10.81	12.69	10.57	10.75 10.67	7.38 7.37	14.78 14.76	4.87 4.89	0 0
7/16/02 15:39:00	10.81	14.23	10.56	10.99	7.37	14.78	4.89	0
7/16/02 15:49:00	10.81	12.95	10.55	10.83	7.37	14.78	4.9	0
7/16/02 15:54:00	10.8	13.19	10.55	10.95	7.37	14.78	4.91	õ
								÷

Date	mw3a	mw3b	mw3c	mw3d	mw3e	mw3f	canal iair	n gauge
7/16/02 15:59:00	10.8	12.6	10.54	10.68	7.36	14.76	4.89	0
7/16/02 16:04:00	10.8	13.82	10.54	10.88	7.36	14.76	4.89	0
7/16/02 16:09:00	10.79	14.27	10.54	10.99	7.36	14.77	4.91	0
7/16/02 16:14:00 7/16/02 16:19:00	10.79 10.78	13.25 13.41	10.53 10.53	10.81 10.75	7.36 7.35	14.76 14.75	5.01 5.06	0 0
7/16/02 16:24:00	10.78	14.32	10.53	10.75	7.35	14.75	5.1	0
7/16/02 16:29:00	10.78	12.69	10.52	10.83	7.35	14.78	5.09	Ő
7/16/02 16:34:00	10,78	14.21	10.51	11.05	7.34	14.77	5.09	ŏ
7/16/02 16:39:00	10.77	14.58	10.51	11.05	7.34	14.77	5.12	Ō
7/16/02 16:44:00	10.77	13.54	10.5	10.94	7.34	14.75	5.11	Ó
7/16/02 16:49:00	10.76	13.19	10.5	10.86	7.33	14.76	5.06	0
7/16/02 16:54:00	10.76	13.82	10.5	10.94	7.33	14.76	5.06	0
7/16/02 16:59:00	10.76	12.99	10.5	10.83	7.33	14.77	5.07	0
7/16/02 17:04:00	10.76	12.69	10.49	10.75	7.33	14.75	5.15	0
7/16/02 17:09:00	10.75	14.34	10.49	11.03	7.32	14.75	5.19	0
7/16/02 17:14:00	10.75	13.9	10.48	10.94	7.32	14.75	5.18	0
7/16/02 17:19:00	10.75	13.23	10.48	10.72	7.32	14.73	5.15	0 0
7/16/02 17:24:00 7/16/02 17:29:00	10.74 10.74	13.69 14.27	10.47 10.47	10.96 10.99	7.31 7.31	14.77 14.74	5.13 5.14	0
7/16/02 17:34:00	10.74	14.21	10.47	10.99	7.31	14.75	5.14	0
7/16/02 17:39:00	10.73	14.47	10.46	11.02	7.31	14.74	5.15	Ő
7/16/02 17:44:00	10.73	12.82	10.46	10.81	7.31	14.76	5.16	Ő
7/16/02 17:49:00	10.73	14.19	10.46	10.99	7.31	14.75	5.18	Ō
7/16/02 17:54:00	10.72	13.75	10.46	10,97	7.3	14.76	5.19	0
7/16/02 17:59:00	10.73	13.93	10.45	10.84	7.3	14.73	5.2	0
7/16/02 18:04:00	10.73	13.15	10.45	10.71	7.3	14.72	5.21	0
7/16/02 18:09:00	10.72	14.06	10,45	10,99	7.3	14.75	5.22	0
7/16/02 18:14:00	10.72	12.89	10.44	10.82	7.3	14.74	5.24	0
7/16/02 18:19:00	10.72	13.34	10.44	10.93	7.29	14.75	5.26	0
7/16/02 18:24:00	10.71	13.64	10.44	10.94	7.29	14.74	5.27	0
7/16/02 18:29:00	10.71	14.45	10.44	10.94	7.29	14.72	5.3	0
7/16/02 18:34:00 7/16/02 18:39:00	10.71 10.71	13.75 14.73	10.43 10.42	10.97 11.05	7.29 7.28	14,74 14.73	5.31 5.32	0
7/16/02 18:39:00	10.7	12.47	10.42	10.67	7.28	14.73	5.34	0
7/16/02 18:49:00	10.7	13.97	10.42	10.93	7.28	14.73	5.37	Õ
7/16/02 18:54:00	10.7	12.89	10.42	10.66	7.28	14.69	5.39	õ
7/16/02 18:59:00	10.7	14.53	10.41	11.01	7.28	14.73	5.41	Ō
7/16/02 19:04:00	10,7	13.38	10.41	10.71	7.27	14.69	5.42	0
7/16/02 19:09:00	10.7	13.99	10.41	10.85	7.27	14.72	5.43	0
7/16/02 19:14:00	10.69	14.1	10.4	10.82	7.27	14.69	5.44	0
7/16/02 19:19:00	10.69	12.47	10.4	10.71	7.27	14.73	5.45	0
7/16/02 19:24:00	10.69	13.95	10.4	10.85	7.27	14.71	5.46	0
7/16/02 19:29:00	10.69	14.38	10.4	10.9	7,26	14.71	5.47	0
7/16/02 19:34:00	10.68	13.71	10.39	10.86	7.26	14.72	5.48	0
7/16/02 19:39:00 7/16/02 19:44:00	10.68 10.68	13.56 13.75	10.39 10.39	10.73 10.82	7.26 7.25	14.68 14.69	5.49 5.49	0 0
7/16/02 19:49:00	10.67	12.63	10.39	10.72	7.25	14.72	5.5	o
7/16/02 19:54:00	10.67	13.62	10.38	10.88	7.25	14.71	5.5	ő
7/16/02 19:59:00	10.67	14.49	10.38	10.97	7.24	14.69	5.52	ŏ
7/16/02 20:04:00	10.67	13.73	10.38	10.76	7.24	14.67	5.53	Ō
7/16/02 20:09:00	10.67	14.08	10.37	10.89	7.24	14.69	5.54	0
7/16/02 20:14:00	10.67	14.4	10.37	11.02	7.24	14.72	5.55	0
7/16/02 20:19:00	10.66	14.27	10.37	10.97	7.24	14.72	5.55	0
7/16/02 20:24:00	10.66	13.41	10.37	10.72	7.24	14.67	5.55	0
7/16/02 20:29:00	10.67	14.27	10.37	10.92	7.24	14.69	5.57	0
7/16/02 20:34:00	10.66	13.06	10.36	10.68	7.24	14.67	5.57	0
7/16/02 20:39:00	10.66	13.32 13.75	10.36 10.36	10.71	7.24	14.68	5.57	0
7/16/02 20:44:00 7/16/02 20:49:00	10.66 10.66	13.25	10.36	10.9 10.88	7.24 7.24	14,71 14.69	5.58 5.59	0 0
7/16/02 20:54:00	10.66	13.97	10.36	10.88	7.23	14.69	5.59	0
7/16/02 20:59:00	10.66	13.56	10.36	10.79	7.23	14.69	5.6	ő
7/16/02 21:04:00	10.65	13.56	10.35	10.72	7.23	14.65	5.61	ő
7/16/02 21:09:00	10.65	14.03	10.35	10.95	7.23	14.71	5.61	Ō
7/16/02 21:14:00	10.65	13.41	10.35	10.87	7.23	14.71	5.62	0
7/16/02 21:19:00	10.65	13.54	10.35	10.73	7.23	14.66	5.63	0
7/16/02 21:24:00	10.65	13.8	10.34	10.75	7.22	14.66	5.63	0
7/16/02 21:29:00	10.64	14.21	10.34	10.88	7.22	14.66	5.62	0
7/16/02 21:34:00	10.65	13.99	10.34	10.84	7.22	14.67	5.63	0
7/16/02 21:39:00	10.64	13.47	10.34	10.72	7.22	14.65	5.63	0
7/16/02 21:44:00	10.64	13.43	10.34	10.76	7.22	14.67	5.64	0
7/16/02 21:49:00 7/16/02 21:54:00	10.64 10.64	13.88 12.78	10.33 10.33	10.75 10.64	7.21 7.22	14.64 14.66	5.65 5.65	0
7/16/02 21:54:00	10.64	13.3	10.33	10.64	7.22	14.66	5.65 5.66	0 0
7/16/02 22:04:00	10.63	13.67	10.33	10.73	7.21	14.65	5.66	ő
							2.20	v

Date	mw3a	mw3b	mw3c	mw3d	mw3e	mw3f	canal ain	
7/16/02 22:09:00	10.63	13.73	10.33	10.79	7.21	14.67	5.66	0
7/16/02 22:14:00	10.63	14.14	10.32	10.8	7.2	14.65	5.67	0
7/16/02 22:19:00 7/16/02 22:24:00	10.63 10.63	13.41 13.54	10.32 10.32	10.74 10.81	7.2 7.2	14.66 14.67	5.68 5.68	0 0
7/16/02 22:29:00	10.63	13.54	10.32	10.81	7.2	14.68	5.68	0
7/16/02 22:34:00	10.63	14.45	10.32	10.96	7.2	14.60	5.69	0
7/16/02 22:39:00	10.63	13.43	10.32	10.68	7.2	14.64	5.68	õ
7/16/02 22:44:00	10.63	13.15	10.31	10.7	7.2	14.67	5.69	ō
7/16/02 22:49:00	10.63	12.67	10.31	10.58	7.2	14.65	5.69	Ō
7/16/02 22:54:00	10.62	14.19	10.31	10.88	7.2	14.66	5.7	0
7/16/02 22:59:00	10.62	13.86	10.31	10.84	7.2	14.64	5.71	0
7/16/02 23:04:00	10.62	13.3	10.31	10.64	7.19	14.63	5.71	0
7/16/02 23:09:00	10.62	12.95	10.31	10.61	7.2	14.64	5.71	0
7/16/02 23:14:00	10.62	13.58	10.31	10.7	7.19	14.63	5.72	0
7/16/02 23:19:00	10.62	12.63	10.3	10.69	7.19	14.66	5.71	0
7/16/02 23:24:00	10.62	14.34	10.31	10.88	7.19	14.65	5.72	0 0
7/16/02 23:29:00 7/16/02 23:34:00	10.62 10.62	13.99 12.63	10.3 10.3	10.92 10.62	7.19 7.19	14.68 14.65	5.72 5.72	0
7/16/02 23:39:00	10.02	12.56	10.3	10.56	7.19	14.64	5.72	Ö
7/16/02 23:44:00	10.62	13.69	10.3	10.77	7.19	14.64	5.73	ő
7/16/02 23:49:00	10.61	13.82	10.3	10.72	7.19	14.63	5.73	õ
7/16/02 23:54:00	10.61	14.27	10.29	10.84	7.18	14.64	5.72	Ō
7/16/02 23:59:00	10.61	14.27	10.29	10.95	7.18	14.65	5.73	0
7/17/02 0:04:00	10.61	14.6	10.29	10.95	7.18	14.65	5.73	0
7/17/02 0:09:00	10.6	14.12	10.29	10.79	7.18	14.63	5.73	0
7/17/02 0:14:00	10.6	13.41	10.29	10.82	7.18	14.65	5.74	0
7/17/02 0:19:00	10.61	13.15	10.29	10,73	7.18	14.64	5.73	0
7/17/02 0:24:00	10.6	12.8	10.29	10.58	7.18	14.63	5.73	0
7/17/02 0:29:00	10.6	13.43	10.28	10.68	7.18	14.63	5.73	0
7/17/02 0:34:00	10.6	13.9	10.28	10.84	7.18	14.63	5.72	0
7/17/02 0:39:00 7/17/02 0:44:00	10.6 10.6	12.91 14.12	10.28 10.28	10.6 10.86	7.17 7.18	14.62 14.65	5.72 5.73	0 0
7/17/02 0:49:00	10.6	13.93	10.28	10.74	7.18	14.63	5.73	ŏ
7/17/02 0:54:00	10.6	13.19	10.28	10,67	7.18	14.63	5.72	õ
7/17/02 0:59:00	10.6	12.43	10.28	10.53	7.18	14.63	5.72	0
7/17/02 1:04:00	10.6	14.06	10.28	10.88	7.18	14.67	5.71	0
7/17/02 1:09:00	10.6	13.88	10.28	10.79	7.18	14.65	5.71	0
7/17/02 1:14:00	10.6	14. 1	10.28	10.81	7.18	14.64	5.72	0
7/17/02 1:19:00	10.6	14.55	10.28	10.98	7.18	14.68	5.72	0
7/17/02 1:24:00	10.6	14.14	10.27	10.88	7.18	14.65	5.72	0
7/17/02 1:29:00	10.6	13.1	10.28	10.67	7.18	14.63	5.72	0
7/17/02 1:34:00	10.6 10.6	12.52 14.45	10.28 10.27	10.54 10.92	7.18 7.17	14.62 14.66	5.71 5.71	0 0
7/17/02 1:39:00 7/17/02 1:44:00	10.6	13,93	10.27	10.92	7.17	14.65	5.71	0
7/17/02 1:49:00	10.6	13.77	10.28	10.88	7,18	14.67	5.71	o
7/17/02 1:54:00	10.6	14.21	10.27	10.88	7.18	14.66	5.72	ŏ
7/17/02 1:59:00	10.6	13.62	10.27	10.7	7.18	14.63	5.72	ō
7/17/02 2:04:00	10.6	12.52	10.27	10.62	7.18	14.65	5.72	0
7/17/02 2:09:00	10.6	13.04	10.27	10.7	7.18	14.65	5.72	0
7/17/02 2:14:00	10.6	12.47	10.27	10.55	7.17	14.63	5.71	0
7/17/02 2:19:00	10.6	12.89	10.27	10.63	7.18	14.64	5.72	0
7/17/02 2:24:00	10.6	12.69	10.27	10.58	7.18	14.64	5.72	0
7/17/02 2:29:00	10.6	12.65	10.27	10.69	7.18	14.66	5,72	0
7/17/02 2:34:00 7/17/02 2:39:00	10.6 10.6	14.34 14.01	10.27 10.27	10.95 10.84	7.17 7.17	14.67 14.64	5.72 5.72	0
7/17/02 2:44:00	10.6	14.25	10.27	10.85	7.17	14.64	5.72	ŏ
7/17/02 2:49:00	10.6	13.19	10.27	10.7	7.17	14.64	5.71	ŏ
7/17/02 2:54:00	10.6	11.95	10.27	10.43	7.17	14.62	5.71	ŏ
7/17/02 2:59:00	10,6	14.01	10.27	10.86	7.17	14.65	5.71	Ō
7/17/02 3:04:00	10.6	13.47	10.26	10.8	7.17	14.65	5.71	0
7/17/02 3:09:00	10.6	12.58	10.26	10.66	7.16	14.64	5.72	0
7/17/02 3:14:00	10,6	13.86	10.26	10,82	7.16	14.65	5.72	0
7/17/02 3:19:00	10.6	12.3	10.26	10.45	7.17	14.61	5.71	0
7/17/02 3:24:00	10.59	13.86	10.26	10.79	7.16	14.64	5.71	0
7/17/02 3:29:00	10.59	13.88	10.26	10.77	7.16	14.63	5.71	0
7/17/02 3:34:00	10.6	14.14	10.26	10.86	7.16	14.64	5.7	0
7/17/02 3:39:00 7/17/02 3:44:00	10.59 10.59	13.45 14.25	10.25 10.25	10.64 10.92	7.16 7.16	14.62 14.65	5.7 5.71	0
7/17/02 3:49:00	10.59	13.58	10.25	10.92	7.16	14.60	5.71	0 0
7/17/02 3:54:00	10.59	12.54	10.25	10.49	7.16	14.62	5.71	0
7/17/02 3:59:00	10.59	12.84	10.25	10.64	7.16	14,64	5.7	0 0
7/17/02 4:04:00	10.59	13.58	10.25	10,82	7,16	14.64	5.7	õ
7/17/02 4:09:00	10.59	13.12	10,25	10.76	7.16	14,63	5.7	ō
7/17/02 4:14:00	10.59	13.64	10.25	10.76	7.16	14.63	5.71	0

Date	mw3a	mw3b	mw3c	mw3d	mw3e	mw3f	canal iair	
7/17/02 4:19:00	10.59	13.86	10.25	10.83	7.16	14.65	5.71	0
7/17/02 4:24:00	10.59	13.62	10.25	10.81	7.16	14.64	5.72	0
7/17/02 4:29:00	10.59	12.67	10.25	10.63	7.16	14.63	5.71	0
7/17/02 4:34:00 7/17/02 4:39:00	10.59 10.59	13.51 13.82	10.25 10.25	10.79 10.73	7.16 7.16	14.63 14.62	5.71 5.72	0 0
7/17/02 4:44:00	10.59	12.69	10.25	10.73	7.10	14.62	5.72	0
7/17/02 4:49:00	10.59	14.27	10.25	10.87	7.15	14.65	5.72	0
7/17/02 4:54:00	10.59	12.86	10.24	10.57	7.16	14.62	5.72	ŏ
7/17/02 4:59:00	10.59	12.78	10.25	10.62	7.15	14.63	5.72	õ
7/17/02 5:04:00	10.59	13.67	10.24	10.73	7.15	14.63	5.72	ō
7/17/02 5:09:00	10.58	12.73	10.24	10.56	7.15	14.62	5.72	Ō
7/17/02 5:14:00	10.59	12.45	10.24	10.55	7.15	14.62	5.72	0
7/17/02 5:19:00	10,58	13.82	10.24	10.74	7.15	14.63	5.72	0
7/17/02 5:24:00	10.59	12,73	10.24	10,48	7.15	14.61	5.72	0
7/17/02 5:29:00	10.58	14.25	10.24	10.85	7.15	14.64	5.74	0
7/17/02 5:34:00	10.58	12.56	10.24	10.55	7.15	14.62	5.74	0
7/17/02 5:39:00	10.58	14.03	10.24	10.8	7.15	14.63	5.73	0
7/17/02 5:44:00	10,58	13.06	10.24	10.57	7.15	14.6 1	5.73	0
7/17/02 5:49:00	10.58	14.34	10.24	10.87	7.15	14.64	5.73	0
7/17/02 5:54:00	10.58	13.06	10.24	10.61	7.15	14.62	5.73	0
7/17/02 5:59:00	10.58	12.6	10.24	10.68	7.15	14.64	5.74	0
7/17/02 6:04:00	10.58	13.82	10.24	10.71	7.15	14.62	5.74	0
7/17/02 6:09:00	10.58	13.1	10.24	10,71	7.15	14.64	5.74 5.74	0
7/17/02 6:14:00	10.58	12.84	10.24	10.56	7.15	14.61		0
7/17/02 6:19:00 7/17/02 6:24:00	10.58 10.58	12.17 14.38	10.24	10.49	7.15 7.15	14.63 14.63	5.74 5.74	0 0
7/17/02 6:29:00	10.58	14.56	10.24 10.24	10.88 10.59	7.13	14.63	5.74	0
7/17/02 6:34:00	10.58	13.77	10.24	10.59	7.14	14.63	5.74	0
7/17/02 6:39:00	10.58	13.69	10.24	10.71	7.14	14.63	5.74	0
7/17/02 6:44:00	10.58	12.6	10.24	10.49	7.14	14.02	5.74	0
7/17/02 6:49:00	10.58	13.51	10.23	10.73	7.14	14.62	5.74	ŏ
7/17/02 6:54:00	10.58	13.49	10.23	10.67	7.14	14.62	5.74	ŏ
7/17/02 6:59:00	10.58	12.21	10.23	10.46	7.14	14.61	5.74	ŏ
7/17/02 7:04:00	10.58	13.51	10.23	10.74	7.14	14.63	5.74	ŏ
7/17/02 7:09:00	10.58	14.4	10.23	10,86	7.14	14.62	5.74	ō
7/17/02 7:14:00	10.57	13.45	10.23	10.68	7.13	14.62	5.74	0
7/17/02 7:19:00	10.58	13.02	10.23	10.74	7.13	14.63	5.74	0
7/17/02 7:24:00	10.57	14.01	10.23	10.73	7.13	14.61	5.74	0
7/17/02 7:29:00	10,57	12.41	10.23	10.47	7.13	14.61	5.74	0
7/17/02 7:34:00	10.57	13.58	10.23	10.67	7.13	14.61	5.74	0
7/17/02 7:39:00	10.57	12.47	10.23	10.44	7.13	14.59	5,74	0
7/17/02 7:44:00	10.57	13.64	10.23	10.81	7.12	14.63	5.74	0
7/17/02 7:49:00	10.57	13.86	10,23	10.69	7.12	14.6	5.73	0
7/17/02 7:54:00	10.57	14.4	10.22	10.85	7.12	14.63	5.73	0
7/17/02 7:59:00	10,57	12.78	10.22	10.49	7.12	14.59	5.72	0
7/17/02 8:04:00	10.57	14.12 14.47	10.22	10.84	7.12 7.12	14.63	5.71	0
7/17/02 8:09:00 7/17/02 8:14:00	10.57 10.57	14.47	10.22 10.22	10,9 10,44	7.12	14.63	5.71	0
7/17/02 8:19:00	10.57	13.1	10.22	10.44	7.12	14.59 14.61	5.71 5.7	0 0
7/17/02 8:24:00	10.57	13,19	10.22	10.6	7.12	14.61	5.68	0
7/17/02 8:29:00	10.57	14.12	10.22	10.9	7.12	14.63	5.68	0
7/17/02 8:34:00	10.57	13.19	10.22	10.58	7.12	14.6	5.67	ŏ
7/17/02 8:39:00	10.57	13.9	10.22	10.77	7.12	14.63	5.66	ŏ
7/17/02 8:44:00	10.57	12.56	10.22	10.55	7.12	14.61	5.65	ō
7/17/02 8:49:00	10.57	14.29	10.22	10.86	7.12	14.62	5.64	Ō
7/17/02 8:54:00	10.57	12.45	10.22	10.44	7.12	14,6	5.62	Ō
7/17/02 8:59:00	10.57	13.8	10.22	10.74	7.12	14.62	5.61	0
7/17/02 9:04:00	10.57	12.58	10.22	10.53	7.12	14.61	5.6	0
7/17/02 9:09:00	10.57	12.93	10.22	10.54	7.12	14.59	5,59	0
7/17/02 9:14:00	10.57	13.82	10.22	10.74	7.12	14.61	5,58	0
7/17/02 9:19:00	10.57	14.49	10.22	10.89	7.12	14.63	5.57	0
7/17/02 9:24:00	10.57	13.32	10.22	10.58	7.12	14.59	5.56	0
7/17/02 9:29:00	10.56	14.27	10.22	10.87	7.12	14.63	5.54	0
7/17/02 9:34:00	10.57	13.3	10.22	10.64	7.12	14.6	5.53	0
7/17/02 9:39:00	10.56	13.02	10.22	10.63	7.12	14.61	5.53	0
7/17/02 9:44:00	10.57	12.84	10.22	10.61	7.12	14.6	5,51	0
7/17/02 9:49:00	10.56	13.86	10.22	10.7	7.12	14.61	5.49	0
7/17/02 9:54:00	10.56	12.89	10.22	10,69	7.12	14.61	5.46	0
7/17/02 9:59:00	10.57	13.02	10.21	10.55	7.11	14.6	5.45	0
7/17/02 10:04:00 7/17/02 10:09:00	10.57	12.43 12.37	10.22	10.5	7.12	14.61	5.42	0
7/17/02 10:09:00	10.56 10.56	12.37	10.21 10.21	10.42 10.7	7.11 7.11	14.59 14.61	5.42	0
7/17/02 10:19:00	10.56	13.73	10.21	10.72	7.11	14.61	5.4 5.39	0
7/17/02 10:24:00	10.56	13.84	10.21	10.72	7.12	14.6	5.39	0
		• .					0.00	0

,

Date	mw3a	тwЗb	mw3c	mw3d	mw3e	mw3f	canal rain	gauge
7/17/02 10:29:00	10.56	12.82	10.21	10.57	7.12	14.6	5.39	0
7/17/02 10:34:00	10.56	12.8	10.21	10.44	7.11	14.58	5.37	0
7/17/02 10:39:00	10.56	12.82	10.21	10.57	7.11	14.6	5.36	0
7/17/02 10:44:00	10.56	12.99	10,21	10.51	7.11	14.59	5.33	0
7/17/02 10:49:00	10.56	12.43	10.21	10.45	7.11	14.59	5.31	0 0
7/17/02 10:54:00	10,56 10.56	13.56	10.21	10.56	7.11 7.11	14.58 14.6	5.3 5.27	0
7/17/02 10:59:00 7/17/02 11:04:00	10.56	13.12 13.36	10.21 10.21	10.53 10.71	7.11	14.0	5.3	0
7/17/02 11:09:00	10.56	13.50	10.21	10.79	7.11	14.61	5.27	ŏ
7/17/02 11:14:00	10.56	12.5	10.21	10.49	7.11	14.6	5.25	ŏ
7/17/02 11:19:00	10.56	13.77	10.21	10.61	7.11	14,59	5.26	õ
7/17/02 11:24:00	10.56	12.58	10.21	10.53	7.11	14.59	5.32	0
7/17/02 11:29:00	10,56	13.93	10.21	10.75	7.11	14.61	5.37	0
7/17/02 11:34:00	10.56	13.69	10.2	10.62	7.11	14.6	5.37	0
7/17/02 11:39:00	10,56	13.95	10.21	10,71	7.11	14.61	5.36	0
7/17/02 11:44:00	10.56	13.32	10.21	10.67	7.11	14.61	5.35	0
7/17/02 11:49:00	10.56	12.41	10.21	10.46	7.11	14.6	5.37	0
7/17/02 11:54:00	10.56	12.86	10.2	10.53	7.11	14.6	5.37	0
7/17/02 11:59:00	10.56	13.88	10.21	10.71	7.11	14.6	5.34	0
7/17/02 12:04:00	10.56	12.71	10.21	10.56	7.1	14.6	5,35	0
7/17/02 12:09:00	10.55	13,58	10.2	10.66	7.1	14.59 14.6	5.32 5.31	0 0
7/17/02 12:14:00 7/17/02 12:19:00	10.56 10.56	13.9 13.08	10.21 10.21	10.72 10.49	7.11 7.1	14.0	5.26	0
7/17/02 12:24:00	10.55	12.56	10.21	10.49	7.1	14.6	5.19	ŏ
7/17/02 12:29:00	10.55	12.30	10.21	10.58	7.1	14.59	5.28	ő
7/17/02 12:34:00	10.56	12.67	10.21	10.46	7.1	14.58	5.32	õ
7/17/02 12:39:00	10.56	13.99	10.2	10.66	7.1	14.6	5.32	ō
7/17/02 12:44:00	10.55	14.4	10.2	10.8	7.1	14.61	5.22	0
7/17/02 12:49:00	10.55	13.23	10.2	10.53	7.1	14.58	5.23	0
7/17/02 12:54:00	10.56	13.02	10.2	10.68	7.1	14.6	5.19	0
7/17/02 12:59:00	10.56	13.19	10.2	10.5	7.1	14.58	5.16	0
7/17/02 13:04:00	10.56	12.69	10.2	10.53	7.1	14.59	5.14	0
7/17/02 13:09:00	10.55	13,73	10.21	10.59	7.1	14.58	5,24	0
7/17/02 13:14:00	10.56	13.8	10.2	10.6	7.1	14.59	5.28	0
7/17/02 13:19:00	10.55	13,08	10.2	10.55	7.1	14.6	5.17	0
7/17/02 13:24:00	10.56	13.8	10.2	10.57	7.1	14.59 14.59	5.14 5.14	0 0
7/17/02 13:29:00 7/17/02 13:34:00	10.55 10.55	13.21 13.08	10.2 10.2	10.64 10.63	7.1 7.1	14.59	5.14	0
7/17/02 13:39:00	10.55	12.91	10.2	10.55	7.1	14.6	5,23	0
7/17/02 13:44:00	10.55	12.95	10.2	10.56	7.1	14.6	5.19	õ
7/17/02 13:49:00	10.56	13.47	10.2	10.56	7.1	14.6	5.11	ō
7/17/02 13:54:00	10,56	13.36	10.2	10.66	7.1	14.61	5.18	0
7/17/02 13:59:00	10.56	13.6	10.2	10.58	7.1	14.59	5.22	0
7/17/02 14:04:00	10.55	13.86	10.2	10.66	7.1	14.6	5.16	0
7/17/02 14:09:00	10,55	13.28	10.2	10.57	7.1	14.59	5.2	0
7/17/02 14:14:00	10.56	12.99	10.2	10,51	7.1	14.6	5.16	0
7/17/02 14:19:00	10.56	13.82	10.2	10.76	7.1	14.62	5.21	0
7/17/02 14:24:00	10.56	13.12	10.2	10.56	7.1	14.6	5,25	0
7/17/02 14:29:00	10.56	12.93	10.2	10.57	7.1	14.6	5.26	0
7/17/02 14:34:00 7/17/02 14:39:00	10.56	14.08 13.75	10.2 10.2	10.76 10.6	7.1 7.1	14.62 14.61	5.27 5.23	0 0
7/17/02 14:39:00	10.56 10.56	12.76	10.2	10.56	7.1	14.61	5.23	0
7/17/02 14:49:00	10.56	14.29	10.2	10.00	7.1	14.62	5.23	ŏ
7/17/02 14:54:00	10.56	12.45	10.2	10.45	7.1	14.6	5.27	ō
7/17/02 14:59:00	10.56	13.67	10.2	10.56	7.11	14.59	5.3	Ō
7/17/02 15:04:00	10.56	12.39	10.2	10.44	7.1	14.58	5,35	Ō
7/17/02 15:09:00	10.55	13.1	10.2	10.54	7.1	14.59	5.36	0
7/17/02 15:14:00	10.55	12.58	10.2	10.44	7.1	14.58	5.39	0
7/17/02 15:19:00	10.55	12.86	10.2	10.47	7.1	14.58	5.41	0
7/17/02 15:24:00	10.55	13.06	10.2	10.46	7.09	14.56	5.41	· 0
7/17/02 15:29:00	10.55	13.49	10.2	10.57	7.09	14.58	5.41	0
7/17/02 15:34:00	10.55	12.82	10.2	10.4	7.09	14.58	5.4	0
7/17/02 15:39:00	10.55	13.73	10.2	10.56	7.1	14.58	5.45	0
7/17/02 15:44:00	10.55	12.69	10.19	10.38	7.09	14.55	5.46	0
7/17/02 15:49:00	10.55	12.6	10.2	10.37	7.09	14.55	5.48	0
7/17/02 15:54:00 7/17/02 15:59:00	10.55 10.55	13.15 12.54	10.2 10.2	10.47 10.46	7.09 7.09	14.56 14.59	5.46 5.47	0 0
7/17/02 16:04:00	10.55	12.54	10.2	10.46	7.09	14.59	5.47 5.47	0
7/17/02 16:09:00	10.55	12.86	10.19	10.45	7.09	14.59	5.37	0
7/17/02 16:14:00	10.55	14.21	10.19	10.68	7.09	14.6	5.31	ŏ
7/17/02 16:19:00	10.55	12.91	10.19	10.48	7.1	14.59	5.31	õ
7/17/02 16:24:00	10.55	12.63	10.19	10.4	7.1	14.59	5.4	õ
7/17/02 16:29:00	10.55	12.97	10,19	10,4	7.1	14.56	5.42	0
7/17/02 16:34:00	10.55	13.25	10.19	10.47	7.1	14.56	5.45	0

ί.

Date	mw3a	mw3b	mw3c	mw3d	mw3e	mw3f	canal iai	n gauge
7/17/02 16:39:00	10.55	13.12	10.19	10.44	7.1	14.59	5.44	0
7/17/02 16:44:00	10.55	13.49	10.2	10.64	7.1	14.61	5.46	0
7/17/02 16:49:00	10.55	13.1	10.2	10.43	7.09	14.54	5,49	0
7/17/02 16:54:00	10.55	12.37	10.19	10.29	7.08	14.52	5.52	0
7/17/02 16:59:00	10.54	13.67	10.19	10.53	7.07	14.54	5.53	0
7/17/02 17:04:00	10.54	13.19	10.19	10.42	7.07	14.54	5.52	0
7/17/02 17:09:00	10.54	12.65	10.19	10.35	7.07	14.54	5.54	0
7/17/02 17:14:00	10.54	14.03	10.19	10.62	7.07	14.58	5.54	0
7/17/02 17:19:00	10,54	14.06	10.19	10.6	7.08	14.56	5.54	0
7/17/02 17:24:00	10.54	12.73	10.19	10.46	7.08	14.58	5.54	0
7/17/02 17:29:00 7/17/02 17:34:00	10.54 10.54	13.06	10.19	10.55	7.08	14.59	5.53	0
7/17/02 17:39:00	10.54	13.49 13.02	10.19 10.19	10.57 10.44	7.08 7.09	14.59 14.58	5.52 5.53	0
7/17/02 17:44:00	10.54	13.02	10.19	10.44	7.09	14.55	5.53 5.54	0
7/17/02 17:49:00	10.54	13.93	10.19	10.4	7.08	14.55	5.55	0
7/17/02 17:54:00	10.54	13,28	10.18	10.45	7.08	14.55	5.56	0
7/17/02 17:59:00	10.54	12.91	10.19	10.38	7.08	14.56	5.55	0 0
7/17/02 18:04:00	10.54	13.3	10.18	10.5	7.08	14.58	5.57	ŏ
7/17/02 18:09:00	10.54	13.58	10.18	10.67	7.08	14.6	5.56	0
7/17/02 18:14:00	10.54	13.95	10.18	10.63	7.08	14.61	5.55	ŏ
7/17/02 18:19:00	10.55	12.69	10.19	10.4	7.09	14.59	5.56	ŏ
7/17/02 18:24:00	10.54	14.27	10.19	10.67	7.08	14.59	5.58	0
7/17/02 18:29:00	10.54	13.8	10.18	10.5	7.08	14.55	5.6	Ő
7/17/02 18:34:00	10.54	14.1	10,19	10.61	7.07	14.58	5.59	ŏ
7/17/02 18:39:00	10.54	13.38	10.18	10.58	7.08	14.58	5.6	õ
7/17/02 18:44:00	10.54	12.69	10.18	10.44	7.07	14,58	5.61	õ
7/17/02 18:49:00	10.54	13.3	10.18	10.54	7.07	14.58	5.62	ŏ
7/17/02 18:54:00	10,54	12.69	10.18	10.4	7.07	14.55	5.62	õ
7/17/02 18:59:00	10.54	12.67	10,18	10.34	7.06	14.53	5.65	ō
7/17/02 19:04:00	10,53	13.15	10.18	10.45	7.06	14.54	5.66	Õ
7/17/02 19:09:00	10.53	14.38	10.18	10.64	7.06	14.55	5.66	ō
7/17/02 19:14:00	10.53	14.19	10.18	10.59	7.06	14.54	5.66	0
7/17/02 19:19:00	10.53	13.51	10.18	10.47	7.06	14.54	5.66	0
7/17/02 19:24:00	10.53	13.43	10.17	10.44	7.06	14.54	5.66	0
7/17/02 19:29:00	10.53	13.25	10.17	10.43	7.06	14.55	5.66	0
7/17/02 19:34:00	10.53	13.34	10.17	10.38	7.06	14.53	5.66	0
7/17/02 19:39:00	10.53	13.88	10.17	10.62	7.06	14.56	5.67	0
7/17/02 19:44:00	10,53	13.36	10.17	10.55	7.06	14.58	5.67	0
7/17/02 19:49:00	10.53	12.54	10.18	10.33	7.06	14,55	5.67	0
7/17/02 19:54:00	10.53	13.17	10.18	10.48	7.06	14.58	5.68	0
7/17/02 19:59:00	10.53	13.64	10.17	10.47	7.06	14.54	5.66	0
7/17/02 20:04:00	10,53	13.23	10.17	10.37	7.06	14.54	5.67	0
7/17/02 20:09:00	10.53	13.69	10.17	10.37	7.06	14.54	5.67	·0
7/17/02 20:14:00	10,53	13.93	10.17	10.55	7.06	14.55	5.67	0
7/17/02 20:19:00	10.53	13.71	10.17	10.45	7.07	14.55	5.66	0
7/17/02 20:24:00	10.53	13.64	10.17	10.44	7.07	14.55	5.66	0
7/17/02 20:29:00	10.54	13.1	10.17	10.36	7.07	14.55	5.66	0
7/17/02 20:34:00	10.53	13.21	10.17	10.46	7.07	14.55	5.66	0
7/17/02 20:39:00	10.53	13.97	10.17	10.49	7.07	14.55	5.66	0
7/17/02 20:44:00	10.53	13.93	10.18	10.5	7.07	14.56	5.66	0
7/17/02 20:49:00	10.53	13.34	10.17	10.44	7.07	14.55	5.66	0
7/17/02 20:54:00	10.53	12.91 13.73	10.17	10.3	7.07	14.54	5.67	0
7/17/02 20:59:00 7/17/02 21:04:00	10.54 10.53		10.17 10.17	10.48	7.07	14.56	5.67	0
		12.89		10.42	7.06	14.54	5.67	0
7/17/02 21:09:00 7/17/02 21:14:00	10.53 10.53	13.25 12.71	10.17	10.44	7.06 7.06	14.54	5.68	0
7/17/02 21:19:00	10.53	12.91	10.16 10.17	10.29		14.53	5.69	0
7/17/02 21:24:00	10.53	13.64	10.17	10.3 10.47	7.06 7.06	14.54	5.69	0
7/17/02 21:29:00	10.53	12.91	10.16	10.47	7.06	14.54	5.69	0
7/17/02 21:34:00	10.53	13.41	10.16	10.47	7.06	14.56 14.54	5.68	0
7/17/02 21:39:00	10.52	13.58	10.16	10.50	7.06	14.56	5.69 5.7	0
7/17/02 21:44:00	10.53	12.54	10.16	10.3	7.06	14.55	5.7	0 0
7/17/02 21:49:00	10.53	12.67	10.16	10.3	7.06	14.54	5.7	0
7/17/02 21:54:00	10.53	12.82	10.16	10.3	7.06	14.54	5.7	0
7/17/02 21:59:00	10.53	13.6	10.16	10.45	7.06	14.55	5.7	o
7/17/02 22:04:00	10.52	13.25	10.16	10.46	7.06	14.55	5.71	ő
7/17/02 22:09:00	10.52	13.56	10.16	10.34	7.06	14.53	5.7	ő
7/17/02 22:14:00	10.53	13.71	10.16	10.38	7.06	14.54	5.7	0
7/17/02 22:19:00	10.53	13.54	10.16	10.38	7.06	14.55	5.7	Ő
7/17/02 22:24:00	10,52	13.71	10,16	10.44	7.06	14.55	5.7	Ő
7/17/02 22:29:00	10.53	13.34	10.16	10.43	7.06	14.54	5.72	0
7/17/02 22:34:00	10.52	13.06	10.16	10.31	7.05	14.53	5.72	Ő
7/17/02 22:39:00	10.52	12.8	10.16	10,3	7.05	14.54	5.72	ŏ
7/17/02 22:44:00	10.52	12.91	10.16	10.29	7.05	14.53	5.71	ŏ
								-

ţ

• •

Date	mw3a	mw3b	mw3c	mw3d	mw3e	mw3f	canal lain	
7/17/02 22:49:00	10.52	13.47	10,16	10.35	7.05	14.54	5.72	0
7/17/02 22:54:00	10.52	13.47	10.16	10.34	7.05	14.54	5.72	0
7/17/02 22:59:00	10,52	12.67	10.16	10.28	7.05	14.53	5.73	0
7/17/02 23:04:00	10.52	13.64	10.16	10.44	7.05	14.54	5.72	0
7/17/02 23:09:00	10.52	13.19	10.16	10.29	7.05	14.53	5.72	0
7/17/02 23:14:00	10.52	12.65	10.16	10.34	7.05	14.54	5.72 5.72	0
7/17/02 23:19:00	10.52	13.73	10.16	10.43	7.05	14,54 14,53		0 0
7/17/02 23:24:00	10.52	13.38	10.16	10.31	7.05 7.05	14.55	5.72 5.72	0
7/17/02 23:29:00 7/17/02 23:34:00	10.52 10.52	12.82	10.16	10.34	7.05	14.54	5.72	ő
7/17/02 23:39:00	10.52	13.75 13.04	10.16 10.16	10.42 10.46	7.05	14.56	5.72	ő
7/17/02 23:44:00	10.52	13.04	10.16	10.40	7.05	14.56	5.7	ŏ
7/17/02 23:49:00	10.52	13.71	10.16	10.27	7.06	14.56	5.7	ŏ
7/17/02 23:54:00	10.53	13.1	10.16	10.28	7.06	14.54	5.7	ŏ
7/17/02 23:59:00	10.52	12.69	10.16	10.28	7,06	14.54	5.71	ŏ
7/18/02 0:04:00	10.52	12.47	10.16	10.27	7.06	14.54	5.7	õ
7/18/02 0:09:00	10.53	13.02	10.16	10.41	7.06	14.55	5.7	ō
7/18/02 0:14:00	10.52	13.54	10.16	10.35	7.06	14.54	5.71	Ō
7/18/02 0:19:00	10.52	13.56	10.16	10.43	7.06	14.54	5.7	Ō
7/18/02 0:24:00	10,52	12.71	10.16	10.27	7.05	14.54	5,71	Ō
7/18/02 0:29:00	10.52	13.34	10.16	10.4	7.05	14.55	5.71	Ō
7/18/02 0:34:00	10.52	13.1	10.16	10.45	7.05	14.55	5.71	0
7/18/02 0:39:00	10,52	12.54	10.16	10.22	7.05	14.54	5.7	0
7/18/02 0:44:00	10.52	13.45	10.16	10.4	7.05	14.54	5.71	0
7/18/02 0:49:00	10,52	12.6	10.16	10.22	7.05	14.54	5.7	0
7/18/02 0:54:00	10.52	13.82	10.16	10.43	7.05	14.54	5.71	0
7/18/02 0:59:00	10.52	12.84	10,16	10.31	7.05	14.54	5.7	0
7/18/02 1:04:00	10.52	12.52	10.16	10.18	7.05	14.53	5.7	0
7/18/02 1:09:00	10.52	13.88	10.15	10,5	7,05	14.56	5.7	0
7/18/02 1:14:00	10,52	13.69	10.16	10.41	7.05	14.55	5.7	0
7/18/02 1:19:00	10.52	12.58	10.15	10.27	7.05	14.54	5.7	0
7/18/02 1:24:00	10.52	13.69	10.16	10.38	7.05	14.54	5.68	0
7/18/02 1:29:00	10,52	13.28	10,16	10.45	7.05	14.56	5.7	0
7/18/02 1:34:00	10.52	13.12	10.15	10.24	7.05	14.54	5.68	0
7/18/02 1:39:00	10.52	12.52	10.16	10.22	7.06	14.55	5.69	0
7/18/02 1:44:00	10.53	12.71	10.16	10.25	7.06	14.54	5.69	0
7/18/02 1:49:00	10.52	13.49	10.16	10.42	7.06	14.55	5.69	0
7/18/02 1:54:00	10.52	13.23	10.16	10.34	7.06	14.55	5.69	0
7/18/02 1:59:00	10.52	12.69	10.16	10.31	7.06	14.55	5.68	0 0
7/18/02 2:04:00	10.53	13.51 13.51	10.16 10.16	10.37 10.37	7.06 7.06	14.54 14.55	5.68 5.68	0
7/18/02 2:09:00 7/18/02 2:14:00	10.53 10.53	12.65	10.16	10.37	7.06	14.55	5.68	0
7/18/02 2:19:00	10.53	12.55	10.10	10.22	7.06	14.55	5.68	0
7/18/02 2:24:00	10.53	12.93	10.16	10.2	7.06	14.55	5.68	o
7/18/02 2:29:00	10.53	13.69	10.16	10.41	7.06	14.55	5.68	ŏ
7/18/02 2:34:00	10.53	12.82	10.16	10.23	7.06	14.54	5.68	ŏ
7/18/02 2:39:00	10.53	12.8	10.16	10.36	7.06	14.55	5.68	ŏ
7/18/02 2:44:00	10.53	12.73	10.16	10.22	7.06	14.54	5.68	Ō
7/18/02 2:49:00	10.53	12.39	10.16	10.22	7.06	14.55	5.68	Ō
7/18/02 2:54:00	10.53	13.25	10.16	10.36	7.06	14.55	5.68	0
7/18/02 2:59:00	10.53	12.58	10.16	10.3	7.06	14.55	5.67	0
7/18/02 3:04:00	10.53	12.95	10.16	10.33	7.06	14.55	5.67	0
7/18/02 3:09:00	10.53	12.19	10.16	10.15	7.06	14.54	5.67	0
7/18/02 3:14:00	10.53	12.37	10.16	10.19	7.06	14.55	5.67	0
7/18/02 3:19:00	10.53	13.34	10.16	10.28	7.06	14.54	5.67	0
7/18/02 3:24:00	10.53	12.6	10.16	10.21	7.06	14.54	5.67	0
7/18/02 3:29:00	10.53	13.21	10.16	10.25	7.06	14.54	5.67	0
7/18/02 3:34:00	10.53	12.26	10.16	10.18	7.06	14.55	5.68	0
7/18/02 3:39:00	10.53	13,56	10.16	10.37	7.06	14.54	5.67	0
7/18/02 3:44:00	10.53	12.91	10.16	10.23	7.06	14.54	5.67	0
7/18/02 3:49:00	10.53	13.54	10.16	10.35	7.06	14.54	5.67	0
7/18/02 3:54:00	10.53	13.23	10.16	10.34	7.06	14.54	5.68	0
7/18/02 3:59:00	10.53	12.82	10.16	10.2	7.06	14.54 14.54	5.68	0
7/18/02 4:04:00 7/18/02 4:09:00	10.53 10.53	12.43 13.82	10.16 10.16	10.17 10.42	7.06 7.06	14.54 14.55	5.68 5.67	0 0
7/18/02 4:09:00	10.53	13.62	10.16	10.42	7.06	14.55 14.54	5.68	0
7/18/02 4:14:00	10.53	12.0	10.16	10.2 10.17	7.06	14.54	5.68	0
7/18/02 4:19:00	10.53	12.5	10.16	10.17	7.06	14.54	5.67 5.67	0
7/18/02 4:29:00	10.53	13.04	10.16	10.38	7.05	14.55	5.68	0
7/18/02 4:34:00	10.53	12.8	10.16	10.22	7.05	14.54	5.68	0
7/18/02 4:39:00	10.53	13.1	10.16	10.24	7.06	14.52	5.68	0
7/18/02 4:44:00	10.53	12.13	10.16	10.1	7.06	14.53	5.68	ő
7/18/02 4:49:00	10.53	13.02	10.16	10.16	7.05	14.52	5.68	ŏ
7/18/02 4:54:00	10.52	12.52	10.16	10.21	7.05	14.53	5.68	õ
	, 				-			-

Date	mw3a	mw3b	mw3c	mw3d	mw3e	mw3f	canal ıai	n gauge
7/18/02 4:59:00	10.52	12.69	10.15	10.17	7.05	14.53	5.68	0
7/18/02 5:04:00	10.52	13.43	10.15	10.25	7.05 7.05	14.52	5.69 5.69	0
7/18/02 5:09:00 7/18/02 5:14:00	10.52 10.52	13.32 12	10,15 10.15	10.37 10.12	7.05	14.54 14.53	5.69	0 0
7/18/02 5:19:00	10.52	13.12	10.15	10.12	7.05	14.53	5,69	Ö
7/18/02 5:24:00	10.52	12.91	10.16	10.29	7.05	14.53	5.69	õ
7/18/02 5:29:00	10.52	13.34	10.16	10.38	7.05	14.54	5.69	Ō
7/18/02 5:34:00	10.52	13.23	10.15	10.35	7,05	14.53	5.69	0
7/18/02 5:39:00	10.52	13.34	10.15	10.33	7.05	14.53	5.7	0
7/18/02 5:44:00	10.52	13.15	10.15	10.32	7.05	14.54	5.7	0
7/18/02 5:49:00	10.52 10.52	12.91 12.08	10.15	10.2 10.09	7.05 7.05	14.52 14.52	5.7 5.7	0 0
7/18/02 5:54:00 7/18/02 5:59:00	10.52	12.06	10.15 10.15	10.09	7.05	14.52	5.7 5.7	0
7/18/02 6:04:00	10.52	13,3	10.15	10.32	7.04	14.53	5.7	Ő
7/18/02 6:09:00	10.51	13.84	10.15	10.43	7.05	14.55	5.7	Ō
7/18/02 6:14:00	10.51	13.15	10.15	10.22	7.05	14.52	5.7	0
7/18/02 6:19:00	10.51	12.26	10.15	10.11	7.05	14.52	5.7	0
7/18/02 6:24:00	10.51	13.32	10.15	10.38	7.04	14.55	5,7	0
7/18/02 6:29:00	10.51	13.86	10.15	10.37	7.05	14.54	5.7	0
7/18/02 6:34:00 7/18/02 6:39:00	10.51 10.51	13.23 12.26	10.15 10.15	10.34 10.17	7.04 7.04	14.54 14.54	5.71 5.7	0
7/18/02 6:39:00	10.51	12.26	10.15	10.17	7.04	14.54	5.71	0
7/18/02 6:49:00	10.51	12.24	10.15	10.09	7.04	14.52	5.71	Ő
7/18/02 6:54:00	10.51	12.52	10.15	10.11	7.04	14.52	5.71	ŏ
7/18/02 6:59:00	10.51	12.91	10.15	10.22	7.04	14.52	5.71	0
7/18/02 7:04:00	10.51	13.9	10.15	10.45	7.04	14.54	5.71	0
7/18/02 7:09:00	10.51	12.5	10.15	10.12	7.04	14.51	5.72	0
7/18/02 7:14:00	10.51	13.51	10.15	10.44	7.04	14.55	5.71	0
7/18/02 7:19:00 7/18/02 7:24:00	10.51 10.51	13.8 12.37	10.15 10.15	10.41 10.23	7,04 7.03	14.54 14.54	5,71 5,72	0 0
7/18/02 7:29:00	10.51	12.28	10.15	10.1	7.03	14.52	5.71	õ
7/18/02 7:34:00	10.51	12,99	10.15	10.25	7:03	14.53	5,71	õ
7/18/02 7:39:00	10.51	12.63	10.15	10.12	7.03	14.52	5.71	0
7/18/02 7:44:00	10.51	12.54	10.15	10.14	7.03	14.52	5.7	0
7/18/02 7:49:00	10.51	12.69	10.15	10.32	7.03	14.54	5,7	0
7/18/02 7:54:00	10.51	13.1	10.15	10.27	7.03	14.51	5.7	0
7/18/02 7:59:00 7/18/02 8:04:00	10.51 10.51	12.26 13.64	10.15 10.15	9.95 10,35	7.03 7.03	14.5 14.53	5.69 5.68	0
7/18/02 8:09:00	10.51	13.04	10.15	10.33	7.03	14.53	5.68	0 0
7/18/02 8:14:00	10.51	12.06	10.15	10.19	7.03	14.53	5.67	0
7/18/02 8:19:00	10.51	13,51	10.14	10.3	7.03	14.52	5.67	Ó
7/18/02 8:24:00	10.51	12.04	10.14	10.15	7.03	14.52	5.66	0
7/18/02 8:29:00	10.51	13.34	10.14	10.33	7.03	14.53	5.66	0
7/18/02 8:34:00	10.51	12.99	10.14	10.23	7.03	14.52	5.66	0
7/18/02 8:39:00 7/18/02 8:44:00	10.51 10.51	12.26 13.23	10.14 10.14	10.22 10.17	7.03 7.03	14.52 14.5	5.65 5.64	0 0
7/18/02 8:49:00	10.51	13.21	10.14	10.14	7.03	14.51	5.63	0
7/18/02 8:54:00	10.51	13.82	10.14	10.35	7.03	14.53	5.62	õ
7/18/02 8:59:00	10.51	13.19	10.14	10.29	7.03	14.53	5,6	0
7/18/02 9:04:00	10.51	12.45	10.14	10.23	7.03	14.53	5.59	0
7/18/02 9:09:00	10,51	13.3	10.14	10.3	7.03	14.52	5.57	0
7/18/02 9:14:00	10.51	11.95	10.14	10.02	7.03	14.51	5.56	0
7/18/02 9:19:00 7/18/02 9:24:00	10.51	13.49 13.02	10.14 10.14	10.31 10.22	7.03 7,03	14.52 14.52	5.55	0
7/18/02 9:29:00	10.5 10.51	12.21	10.14	10.08	7.03	14.52	5.54 5.53	0
7/18/02 9:34:00	10.51	12.86	10.14	10.21	7.03	14.52	5.52	Ő
7/18/02 9:39:00	10.51	13.69	10.14	10.4	7.03	14.53	5.52	ō
7/18/02 9:44:00	10,51	13.77	10.14	10.35	7.03	14.53	5.5	0
7/18/02 9:49:00	10.51	12.39	10.14	10.21	7.03	14.54	5.49	0
7/18/02 9:54:00	10.51	13.21	10.14	10.16	7.03	14.52	5.48	0
7/18/02 9:59:00	10.51	12.6	10.14	10.09 10.07	7.03	14.51	5.46	0
7/18/02 10:04:00 7/18/02 10:09:00	10.51 10.51	12.5 12.69	10.14 10.14	10.07	7.03 7.03	14.51 14.5	5.45 5.43	0
7/18/02 10:09:00	10.51	14.01	10.14	10.08	7.03	14.5	5.39	0 0
7/18/02 10:19:00	10.51	12.69	10.14	10.08	7.03	14.51	5.37	õ
7/18/02 10:24:00	10.51	13.21	10.14	10.15	7.03	14.51	5.36	õ
7/18/02 10:29:00	10.51	12,56	10.14	10.08	7.03	14.51	5.39	Ó
7/18/02 10:34:00	10.51	13.08	10.14	10.14	7.02	14.51	5.41	0
7/18/02 10:39:00	10.5	12.24	10.14	10.03	7.02	14.51	5.38	0
7/18/02 10:44:00	10.5	12.97	10.14	10.23	7.02	14.52	5.37	0
7/18/02 10:49:00 7/18/02 10:54:00	10.51 10.51	13.56 12.6	10.14 10.14	10.24 10.12	7.02 7.02	14.52 14.52	5.39 5.37	0
7/18/02 10:59:00	10.51	13.15	10.14	10.12	7.02	14.52	5.37	0
7/18/02 11:04:00	10.5	12.78	10.14	10.18	7.02	14.53	5.36	Ö
								-

					1			
Date	mw3a	mw3b	mw3c	mw3d	mw3e	mw3f	canal rair	i gauge
7/18/02 11:09:00	10.5	13.54	10.14	10.21	7.02	14.51	5.38	0
7/18/02 11:14:00	10.5	12.63	10.14	10.15	7.02	14.52	5.39	0
7/18/02 11:19:00	10.51	13.75	10.14	10.28	7.02	14.52	5.39	0
7/18/02 11:24:00	10.5	13.15	10.14	10.18	7.02	14.51	5.35	0
7/18/02 11:29:00	10.5	12.97	10.14	10.21	7.02	14.52	5.27	0
7/18/02 11:34:00	10.5	13.67	10.14	10.28	7.02	14.52	5.23	0
7/18/02 11:39:00	10.5	13.69	10.14	10.27	7.02	14.52	5.24	0
7/18/02 11:44:00	10.5	8.27	10,13	10.2	7.02	14.51	5.28	0
7/18/02 11:49:00	10.5	13.8	10.14	10.3	7.02	14.51	5.26	0
7/18/02 11:54:00	10.5	13.71	10.14	10.28	7.01	14.52	5.21	0
7/18/02 11:59:00	10.5	13.02	10.13	10.22	7.01	14.51	5.18	0
7/18/02 12:04:00	10,5	12.82	10.13	10.24	7.01	14.52	5.15	0
7/18/02 12:09:00	10.5	13.49	10.13	10.22	7.01	14.52	5.12	0
7/18/02 12:14:00	10.5	12.93	10.13	10.22	7.01	14.52	5.1	0
7/18/02 12:19:00	10.5	13.51	10.13	10.2	7.01	14.51	5.07	0
7/18/02 12:24:00	10.5	13.95	10.14	10.34	7.01	14.52	5.05	0
7/18/02 12:29:00	10.5	13.1	10.14	10.21	7.02	14.52	5.1	0
7/18/02 12:34:00	10,5	13.06	10.14	10.23	7.02	14.52	5.15	0
7/18/02 12:39:00	10.51	12.58	10.14	10.12	7.02	14.52	5.22	0
7/18/02 12:44:00	10.5	13.21	10.14	10.11	7.02	14.51	5.26	0
7/18/02 12:49:00	10.5	12.97	10.14	10.11	7.02	14.51	5.26	0
7/18/02 12:54:00	10.5	13.15	10.14	10.24	7.02	14.52	5.25	0
7/18/02 12:59:00	10.5	12.91	10.14	10.15	7.02	14.52	5.21	0
7/18/02 13:04:00	10.51	13.95	10.14	10.31	7.02	14.52	5.23	0
7/18/02 13:09:00	10.51	14.03	10.14	10.33	7.02	14.52	5.26	0
7/18/02 13:14:00	10.5	13.71	10.13	10.31	7.02	14.53	5.27	0
7/18/02 13:19:00	10,51	12.89	10.14	10.09	7.02	14.51	5,26	0
7/18/02 13:24:00	10.5	13.88	10,13	10.25	7.02	14.52	5.25	0
7/18/02 13:29:00	10.51	12.93	10.14	10.1	7.02	14.52	5.21	0
7/18/02 13:34:00	10.51	14.23	10.14	10.38	7.02	14.53	5.21	0
7/18/02 13:39:00	10.51	13.75	10.14	10.21	7.02	14.52	5.18	0
7/18/02 13:44:00	10.51	12.91	10.14	10.21	7.02	14.53	5.22	0
7/18/02 13:49:00	10.51	14.12	10,13	10,34	7.02	14.53	5.11	0
7/18/02 13:54:00	10.51	12.95	10.13	10.22	7.02	14.53	5.03	0
7/18/02 13:59:00	10,51	13,9	10.14	10.23	7.02	14.52	5.07	0
7/18/02 14:04:00	10.51	12.69	10.14	10.05	7.02	14.51	5	0
7/18/02 14:09:00	10.51	13.56	10.14	10.19	7,02	14.52	4.96	0
7/18/02 14:14:00	10.51	13.73	10.14	10.29	7.02	14.53	. 5.01	0
7/18/02 14:19:00	10.51	13.06	10.14	10.09	7.02	14.51	5.12	0
7/18/02 14:24:00	10.51	12.97	10.14	10.06	7.02	14.5	5.16	0
7/18/02 14:29:00	10.51	13.8	10.14	10.21	7.02	14.52	5.19	0
7/18/02 14:34:00	10,51	12.71	10.14	10.07	7.02	14.52	5.2	0
7/18/02 14:39:00	10.51	13.28	10.14	10.15	7.02	14.52	5.22	0
7/18/02 14:44:00	10.51	13.19	10.14	10.21	7.02	14.52	5.23	0
7/18/02 14:49:00	10.51	13.82	10.14	10.3	7.02	14.52	5.25	0
7/18/02 14:54:00	10.5	12.8	10.14	10.08	7.02 7.02	14.52	5.27	0
7/18/02 14:59:00 7/18/02 15:04:00	10.5 10.51	12.71 13.8	10.14 10.14	10.07 10.23	7.02	14.52	5.29	0 0
7/18/02 15:09:00	10.5	13.04	10.14	10.23	7.02	14.52 14.52	5.31 5.38	4
7/18/02 15:14:00	10.5	13.04	10.14	10.23	7.02	14.52	5.43	4 14
7/18/02 15:19:00	10.5	13.8	10.76	10.1	7.02	14.31	5.48	21
7/18/02 15:24:00	10.51	13.6	11.63	10.15	7.02	14.51	5.49	16
7/18/02 15:29:00	10.5	12.63	11.58	10.07	7.02	14.52	5.49	1
7/18/02 15:34:00	10.51	13.71	11.5	10.23	7.04	14.53	5.49	ò
7/18/02 15:39:00	10.51	13.04	11.42	10.28	7.04	14.53	5.5	ŏ
7/18/02 15:44:00	10.51	14.01	11,34	10.28	7.04	14.53	5.52	ŏ
7/18/02 15:49:00	10.51	10.59	11.28	9.95	7.03	14.53	5.55	Ő
7/18/02 15:54:00	10.51	12.21	11.21	10.03	7.03	14.50	5.53	1
7/18/02 15:59:00	10.51	12,13	11.15	9.96	7.02	14.49	5.54	o
7/18/02 16:04:00	10.5	10.27	11.1	9.23	7.02	14.42	5.54	õ
7/18/02 16:09:00	10.5	11.69	11.05	9.89	7.02	14,49	5.53	õ
7/18/02 16:14:00	10.5	12.43	11.01	9.95	7.02	14.49	5.55	õ
7/18/02 16:19:00	10.51	12.39	10.96	9.91	7.02	14.48	5,53	0
7/18/02 16:24:00	10.5	11.8	10.92	9.8	7.02	14.46	5.55	ő
7/18/02 16:29:00	10.5	11.54	10.88	9.8	7.01	14.48	5,56	õ
7/18/02 16:34:00	10.5	12.67	10.85	9.95	7.01	14.48	5.54	ŏ
7/18/02 16:39:00	10.51	12.26	10.82	9.86	7.02	14.48	5.53	0
7/18/02 16:44:00	10.5	12.19	10.79	9.89	7.01	14.48	5,55	Ő
7/18/02 16:49:00	10.5	11.78	10.76	9.78	7.02	14.47	5.55	ŏ
7/18/02 16:54:00	10.5	12.21	10.73	9.89	7.02	14.48	5.56	0
7/18/02 16:59:00	10.5	11.63	10.71	9.75	7.01	14.48	5,56	ů ů
7/18/02 17:04:00	10.5	12	10.68	9.85	7.01	14.49	5.56	õ
7/18/02 17:09:00	10.5	12.5	10.66	9.95	7.01	14.49	5,57	ŏ
7/18/02 17:14:00	10.5	11.63	10.64	9.75	7.01	14.46	5.58	ō
		-		-	-			-

ł

Date mw3b mw3b mw3c mw3c <th< th=""><th></th><th></th><th></th><th>-</th><th></th><th></th><th></th><th></th><th></th></th<>				-					
TH802233400 10.48 11.5 10.16 9.51 7 14.44 5.74 0 TH802234400 10.47 11.46 10.15 9.65 7 14.44 5.74 0 TH802234500 10.47 11.5 10.15 9.65 7 14.44 5.74 0 TH802235500 10.48 11.89 10.15 9.55 7 14.44 5.74 0 TH80220500 10.47 11.11 10.15 9.51 7 14.44 5.74 0 TH80220500 10.47 11.46 10.15 9.53 7 14.44 5.74 0 TH80220500 10.47 12.20 10.16 9.57 7 14.44 5.74 0 TH80220500 10.47 12.20 10.16 9.57 7 14.44 5.74 0 TH80220500 10.47 12.80 10.44 9.57 7 14.44 5.74 0 TH80220500 10.4	Date	mw3a	mw3b	mw3c	mw3d	mw3e	mw3f		
Tribio 22:3:8:00 10.47 11.52 10.16 0.5 7 14.48 5.74 0 T/1802 23:4:00 10.47 12.5 10.15 9.65 7 14.44 5.74 0 T/1802 23:5:00 10.47 11.5 10.15 9.56 7 14.44 5.74 0 T/1802 23:5:00 10.47 11.46 10.15 9.57 14.44 5.74 0 T/1902 01:00 10.47 11.46 10.15 9.57 14.47 5.74 0 T/1902 01:00 10.47 11.48 10.15 9.57 14.47 5.74 0 T/1902 02:00 10.47 12.01 9.53 7 14.44 5.74 0 T/1902 02:00 10.47 12.37 10.16 9.53 7 14.44 5.74 0 T/1902 02:000 10.47 12.37 10.14 9.55 7 14.46 5.74 0 T/1902 01:040 10.47 12.47 10.14									
TH302234400 10.47 11.46 10.15 9.65 7 14.44 5.74 0 TM302235400 10.47 11.5 10.15 9.65 7 14.44 5.74 0 TM30220400 10.47 11.89 10.15 9.55 7 14.44 5.74 0 TM30220400 10.47 11.11 10.15 9.55 7 14.44 5.74 0 TM30220400 10.47 11.46 10.15 9.55 7 14.44 5.74 0 TM30220400 10.47 12.2 10.15 9.65 7 14.44 5.74 0 TM30220400 10.47 12.25 10.14 9.55 7 14.44 5.74 0 TM30220500 10.47 12.26 10.14 9.55 7 14.46 5.74 0 TM30220500 10.47 12.83 10.14 9.55 7 14.47 5.74 0 TM302210500 10.47									
THAD2 23:54:00 10.47 11.5 10.15 9.52 7 14.46 5.74 0 TYIB02 23:50:00 10.47 11.18 10.15 9.56 7 14.48 5.74 0 TYIB02 04:00 10.47 11.48 10.15 9.55 7 14.47 5.74 0 TYIB02 02:00 10.47 11.48 10.15 9.58 7 14.47 5.74 0 TYIB02 02:00 10.47 12.52 10.15 9.66 7 14.48 5.74 0 TYIB02 02:00 10.47 12.52 10.14 9.58 7 14.48 5.74 0 TYIB02 02:00 10.47 11.48 10.14 9.55 7 14.46 5.74 0 TYIB02 02:00 10.47 11.58 10.14 9.55 7 14.46 5.74 0 TYIB02 02:00 10.47 11.58 10.14 9.55 7 14.46 5.74 0 TYIB02 02:00									
7/H802 02:05:00 10.48 11.89 10.15 9.56 7 14.48 5.74 0 7/H902 04:00 10.47 11.41 10.15 9.55 7 14.47 5.74 0 7/H902 01:900 10.47 11.46 10.15 9.55 7 14.47 5.74 0 7/H902 02:900 10.47 12.23 10.15 9.56 7 14.47 5.74 0 7/H902 02:900 10.47 12.23 10.15 9.65 7 14.46 5.74 0 7/H902 02:9300 10.47 12.13 10.14 9.55 7 14.46 5.74 0 7/H902 02:9300 10.47 11.46 10.14 9.45 7 14.46 5.74 0 7/H902 01:900 10.47 11.86 10.14 9.45 7 14.46 5.74 0 7/H902 11:900 10.47 11.86 10.14 9.45 7 14.46 5.74 0 7/H9	7/18/02 23:49:00	10.47	12.5	10.15	9.65		14.47		
7/19/02 00:00 10.47 11.14 10.15 9.51 7 14.48 5.74 0 7/19/02 00:00 10.47 11.48 10.15 9.68 7 14.47 5.74 0 7/19/02 0:2400 10.47 11.28 10.15 9.68 7 14.47 5.74 0 7/19/02 0:2400 10.47 12.52 10.15 9.66 7 14.47 5.74 0 7/19/02 0:3400 10.47 12.52 10.15 9.66 7 14.48 5.74 0 7/19/02 0:400 10.47 12.28 10.14 9.58 7 14.48 5.74 0 7/19/02 0:400 10.47 11.85 10.14 9.55 7 14.46 5.74 0 7/19/02 1:400 10.47 11.86 10.14 9.55 7 14.46 5.74 0 7/19/02 1:400 10.47 12.28 10.13 9.57 7 14.47 5.74 0 7/19/02 1:3400 10.47 12.24 10.13 9.54 7 14.47 5.74 <td></td> <td></td> <td></td> <td></td> <td></td> <td></td> <td></td> <td></td> <td></td>									
7/190204000 10.47 11.48 10.15 9.55 7 14.47 5.74 0 7/19020400 10.47 11.48 10.15 9.55 7 14.47 5.74 0 7/19020420 10.47 12.20 10.15 9.55 7 14.47 5.74 0 7/19020420 10.47 12.23 10.15 9.65 7 14.48 5.74 0 7/190204300 10.47 12.12 10.14 9.55 7 14.48 5.74 0 7/190204300 10.47 12.12 10.14 9.55 7 14.46 5.74 0 7/190204300 10.47 11.46 10.14 9.45 7 14.46 5.74 0 7/190214900 10.47 11.56 10.14 9.45 7 14.46 5.74 0 7/190214900 10.47 12.24 10.13 9.57 7 14.47 5.74 0 7/190214900 10.47 12.24 10.13 9.57 7 14.47 5.74 0 <td></td> <td></td> <td></td> <td></td> <td></td> <td></td> <td></td> <td></td> <td></td>									
7/190201900 10.48 11.80 10.15 9.68 7 14.47 5.74 0 7/1902023400 10.47 12.2 10.15 9.66 7 14.47 5.74 0 7/1902023400 10.47 12.27 10.15 9.66 7 14.48 5.74 0 7/190203400 10.47 12.28 10.14 9.53 7 14.48 5.74 0 7/190204400 10.47 12.17 10.14 9.56 7 14.48 5.74 0 7/1902015600 10.47 12.16 10.14 9.55 7 14.46 5.74 0 7/1902114200 10.47 12.16 10.14 9.55 7 14.46 5.74 0 7/1902114200 10.47 12.28 10.13 9.54 7 14.47 5.74 0 7/1902114200 10.47 12.28 10.13 9.54 7 14.47 5.74 0 7/1902114200 10.47 12.29 10.13 9.54 7 14.47 5.74 0 <td></td> <td></td> <td></td> <td></td> <td></td> <td></td> <td></td> <td></td> <td></td>									
7/H9022-015-00 10.47 11.48 10.15 9.53 7 11.47 5.74 0 7/H9022-023-00 10.47 12.23 10.15 9.66 7 11.48 5.74 0 7/H9022-03-00 10.47 12.32 10.15 9.62 7 11.44 5.74 0 7/H9022-03-00 10.47 12.48 10.14 9.55 7 11.44 5.74 0 7/H9022-03-00 10.47 12.16 10.14 9.55 7 11.44 5.74 0 7/H9022-05-00 10.47 11.65 10.14 9.45 7 11.44 5.74 0 7/H9022-05-00 10.47 12.24 10.14 9.45 7 11.44 5.74 0 7/H9022-13-00 10.47 12.24 10.13 9.57 7 14.47 5.74 0 7/H9022-13-00 10.47 12.29 10.13 9.57 7 14.46 5.73 0 7/H90									
7/1902.2:2:400 10.47 12 10.15 9.66 7 14.47 5.74 0 7/1902.0:3:400 10.47 12.52 10.15 9.62 7 14.48 5.74 0 7/1902.0:3:400 10.47 12.37 10.16 9.62 7 14.48 5.74 0 7/1902.0:4:400 10.47 12.46 10.14 9.56 7 14.48 5.74 0 7/1902.0:4:400 10.47 12.13 10.14 9.56 7 14.46 5.74 0 7/1902.0:5:00 10.47 11.45 10.14 9.55 7 14.46 5.74 0 7/1902.1:4:00 10.47 11.58 10.14 9.55 7 14.47 5.74 0 7/1902.1:4:00 10.47 12.23 10.14 9.55 7 14.47 5.74 0 7/1902.1:4:00 10.47 12.24 10.13 9.57 7 14.47 5.74 0 7/1902.1:4:00 10.47 12.89 10.13 9.44 7 14.47 5.74									
7/1902.02500 10.47 12.52 10.15 9.66 7 14.48 5.74 0 7/1902.03800 10.47 11.43 10.14 9.53 7 14.48 5.74 0 7/1902.04800 10.47 12.06 10.14 9.58 7 14.48 5.74 0 7/1902.04800 10.47 12.17 10.14 9.55 7 14.46 5.74 0 7/1902.058:00 10.47 11.45 10.14 9.45 7 14.46 5.74 0 7/1902.058:00 10.47 11.80 10.14 9.45 7 14.46 5.74 0 7/1902.124:00 10.47 11.89 10.14 9.45 7 14.47 5.74 0 7/1902.124:00 10.47 11.89 10.13 9.44 7 14.47 5.74 0 7/1902.134:00 10.47 11.89 10.13 9.44 7 14.47 5.74 0 7/1902.134:00 10.47 11.86 10.13 9.49 7 14.47 5.74									
7/190203800 10.47 11.48 10.14 9.53 7 14.48 5.74 0 7/190204800 10.47 12.06 10.14 9.56 7 14.47 5.74 0 7/19020500 10.47 11.85 10.14 9.56 7 14.46 5.74 0 7/190205600 10.47 11.43 10.14 9.45 7 14.46 5.74 0 7/1902160600 10.47 11.59 10.14 9.45 7 14.46 5.74 0 7/190212600 10.47 11.89 10.14 9.45 7 14.47 5.74 0 7/190212500 10.47 11.89 10.13 9.44 7 14.47 5.74 0 7/190213500 10.47 11.89 10.13 9.44 7 14.46 5.73 0 7/190213500 10.47 11.86 10.13 9.45 7 14.47 5.74 0 7/190213500 10.47 11.86 10.13 9.45 7 14.48 5.73 0									0
7/190204400 10.47 12.06 10.14 9.56 7 14.47 5.74 0 7/190205400 10.47 11.45 10.14 9.56 7 14.46 5.74 0 7/190205500 10.47 11.45 10.14 9.45 7 14.46 5.74 0 7/19021500 10.47 11.56 10.14 9.55 7 14.46 5.74 0 7/19021500 10.47 11.58 10.14 9.54 7 14.47 5.74 0 7/190215200 10.47 12.26 10.13 9.57 7 14.47 5.74 0 7/190215300 10.47 12.29 10.13 9.56 7 14.47 5.74 0 7/190215400 10.47 11.65 10.13 9.54 7 14.47 5.74 0 7/190214400 10.47 11.65 10.13 9.44 7 14.48 5.73 0 7/190214500 10.47 11.65 10.13 9.45 7 14.48 5.73 0 </td <td>7/19/02 0:34:00</td> <td>10.47</td> <td>12.37</td> <td>10.15</td> <td>9.62</td> <td></td> <td>14.46</td> <td>5.74</td> <td></td>	7/19/02 0:34:00	10.47	12.37	10.15	9.62		14.46	5.74	
7/1902249.00 10.47 12.17 10.14 9.56 7 14.47 5.74 0 7/190225620 10.47 11.45 10.14 9.45 7 14.46 5.74 0 7/190225620 10.47 11.43 10.14 9.45 7 14.46 5.74 0 7/190212000 10.47 11.89 10.14 9.45 7 14.46 5.74 0 7/1902123200 10.47 12.26 10.13 9.44 7 14.47 5.74 0 7/1902123200 10.47 12.28 10.13 9.44 7 14.47 5.74 0 7/190213500 10.47 12.28 10.13 9.44 7 14.46 5.73 0 7/190214400 10.47 11.66 10.13 9.49 7 14.48 5.73 0 7/190215800 10.47 12.59 10.13 9.42 7 14.48 5.73 0 7/190224600 10.47 12.39 10.13 9.42 7 14.48 5.73 0									
$\begin{array}{c} 7.1902 0.5400 & 10.47 & 11.86 & 10.14 & 9.5 & 7 & 14.46 & 5.74 & 0 \\ 7.1902 1.9600 & 10.47 & 11.43 & 10.14 & 9.45 & 7 & 14.46 & 5.74 & 0 \\ 7.1902 1.9000 & 10.47 & 11.56 & 10.14 & 9.45 & 7 & 14.46 & 5.74 & 0 \\ 7.1902 1.1600 & 10.47 & 11.58 & 10.14 & 9.54 & 7 & 14.47 & 5.74 & 0 \\ 7.1902 1.1600 & 10.47 & 12.26 & 10.13 & 9.54 & 7 & 14.47 & 5.74 & 0 \\ 7.1902 1.200 & 10.47 & 12.28 & 10.13 & 9.44 & 7 & 14.47 & 5.74 & 0 \\ 7.1902 1.200 & 10.47 & 12.28 & 10.13 & 9.54 & 7 & 14.47 & 5.74 & 0 \\ 7.1902 1.2300 & 10.47 & 12.29 & 10.13 & 9.54 & 7 & 14.47 & 5.74 & 0 \\ 7.1902 1.3600 & 10.47 & 12.29 & 10.13 & 9.54 & 7 & 14.47 & 5.74 & 0 \\ 7.1902 1.3600 & 10.47 & 11.56 & 10.13 & 9.44 & 7 & 14.46 & 5.73 & 0 \\ 7.1902 1.5800 & 10.47 & 11.56 & 10.13 & 9.49 & 7 & 14.48 & 5.73 & 0 \\ 7.1902 1.5800 & 10.47 & 11.56 & 10.13 & 9.49 & 7 & 14.48 & 5.73 & 0 \\ 7.1902 1.5800 & 10.47 & 12.29 & 10.13 & 9.55 & 7 & 14.46 & 5.73 & 0 \\ 7.1902 2.15800 & 10.47 & 12.29 & 10.13 & 9.45 & 7 & 14.48 & 5.73 & 0 \\ 7.1902 2.1600 & 10.48 & 11.76 & 10.13 & 9.45 & 7 & 14.46 & 5.73 & 0 \\ 7.1902 2.1600 & 10.47 & 12.29 & 10.12 & 9.52 & 7 & 14.48 & 5.73 & 0 \\ 7.1902 2.2400 & 10.48 & 11.65 & 10.12 & 9.52 & 7 & 14.48 & 5.73 & 0 \\ 7.1902 2.2400 & 10.47 & 12.29 & 10.12 & 9.54 & 7 & 14.47 & 5.72 & 0 \\ 7.1902 2.2400 & 10.48 & 12.43 & 10.12 & 9.53 & 7 & 14.48 & 5.72 & 0 \\ 7.1902 2.3400 & 10.48 & 12.43 & 10.12 & 9.53 & 7 & 14.48 & 5.72 & 0 \\ 7.1902 2.3400 & 10.48 & 12.43 & 10.12 & 9.53 & 7 & 14.48 & 5.72 & 0 \\ 7.1902 2.3400 & 10.48 & 12.43 & 10.12 & 9.53 & 7 & 14.48 & 5.72 & 0 \\ 7.1902 2.3400 & 10.47 & 11.52 & 10.12 & 9.43 & 7 & 14.47 & 5.72 & 0 \\ 7.1902 2.3400 & 10.47 & 11.56 & 10.12 & 9.53 & 7 & 14.48 & 5.73 & 0 \\ 7.1902 2.3400 & 10.47 & 11.56 & 10.12 & 9.53 & 7 & 14.48 & 5.73 & 0 \\ 7.1902 2.3400 & 10.47 & 11.56 & 10.12 & 9.53 & 7 & 14.48 & 5.73 & 0 \\ 7.1902 2.3400 & 10.47 & 11.56 & 10.12 & 9.53 & 7 & 14.46 & 5.73 & 0 \\ 7.1902 2.3600 & 10.47 & 11.56 & 10.12 & 9.53 & 7 & 14.46 & 5.73 & 0 \\ 7.1902 2.3600 & 10.47 & 11.56 & 10.12 & 9.53 & 7 & 14.46 & 5.73 & 0 \\ 7.1902 2.36$									
$\begin{array}{c} 7.1902 0.56:00 & 10.47 & 11.44 & 10.14 & 9.45 & 7 & 14.46 & 5.74 & 0 \\ 7.1902 0.109.00 & 10.47 & 11.56 & 10.14 & 9.55 & 7 & 14.46 & 5.74 & 0 \\ 7.1902 1.19.00 & 10.47 & 11.59 & 10.14 & 9.55 & 7 & 14.46 & 5.74 & 0 \\ 7.1902 1.19.00 & 10.47 & 12.41 & 10.14 & 9.59 & 7 & 14.47 & 5.74 & 0 \\ 7.1902 1.24:00 & 10.47 & 12.24 & 10.13 & 9.57 & 7 & 14.47 & 5.74 & 0 \\ 7.1902 1.24:00 & 10.47 & 12.28 & 10.13 & 9.59 & 7 & 14.47 & 5.74 & 0 \\ 7.1902 1.34:00 & 10.47 & 12.29 & 10.13 & 9.59 & 7 & 14.47 & 5.74 & 0 \\ 7.1902 1.34:00 & 10.47 & 12.29 & 10.13 & 9.54 & 7 & 14.47 & 5.74 & 0 \\ 7.1902 1.34:00 & 10.47 & 12.29 & 10.13 & 9.54 & 7 & 14.46 & 5.73 & 0 \\ 7.1902 1.34:00 & 10.47 & 11.65 & 10.13 & 9.49 & 7 & 14.46 & 5.73 & 0 \\ 7.1902 1.54:00 & 10.47 & 11.66 & 10.13 & 9.49 & 7 & 14.46 & 5.73 & 0 \\ 7.1902 2.16:00 & 10.47 & 11.66 & 10.13 & 9.45 & 7 & 14.46 & 5.73 & 0 \\ 7.1902 2.16:00 & 10.47 & 12.39 & 10.13 & 9.55 & 7 & 14.46 & 5.73 & 0 \\ 7.1902 2.16:00 & 10.47 & 12.39 & 10.13 & 9.45 & 7 & 14.46 & 5.73 & 0 \\ 7.1902 2.16:00 & 10.47 & 12.19 & 10.12 & 9.53 & 7 & 14.46 & 5.73 & 0 \\ 7.1902 2.16:00 & 10.47 & 12.39 & 10.12 & 9.54 & 7 & 14.46 & 5.73 & 0 \\ 7.1902 2.16:00 & 10.47 & 12.32 & 10.12 & 9.54 & 7 & 14.46 & 5.73 & 0 \\ 7.1902 2.16:00 & 10.47 & 12.32 & 10.12 & 9.54 & 7 & 14.47 & 5.72 & 0 \\ 7.1902 2.26:00 & 10.47 & 12.32 & 10.12 & 9.54 & 7 & 14.47 & 5.72 & 0 \\ 7.1902 2.26:00 & 10.47 & 11.52 & 10.12 & 9.47 & 14.47 & 5.72 & 0 \\ 7.1902 2.26:00 & 10.47 & 11.52 & 10.12 & 9.43 & 7 & 14.48 & 5.72 & 0 \\ 7.1902 2.36:00 & 10.47 & 11.52 & 10.12 & 9.43 & 7 & 14.46 & 5.73 & 0 \\ 7.1902 2.36:00 & 10.47 & 11.56 & 10.12 & 9.43 & 7 & 14.46 & 5.73 & 0 \\ 7.1902 2.36:00 & 10.47 & 11.56 & 10.12 & 9.51 & 7 & 14.48 & 5.72 & 0 \\ 7.1902 2.36:00 & 10.47 & 11.56 & 10.12 & 9.53 & 7 & 14.48 & 5.73 & 0 \\ 7.1902 2.36:00 & 10.47 & 11.56 & 10.12 & 9.51 & 7 & 14.46 & 5.73 & 0 \\ 7.1902 2.36:00 & 10.47 & 11.56 & 10.12 & 9.53 & 7 & 14.46 & 5.73 & 0 \\ 7.1902 2.36:00 & 10.47 & 11.56 & 10.12 & 9.51 & 7 & 14.46 & 5.73 & 0 \\ 7.1902 2.36:00 & 10.47 & 11.56 & 10.12 & 9.42 & 7 & 14$									
$\begin{array}{c} 7.1902 1:04:00 & 10.47 & 12.13 & 10.14 & 9.55 & 7 & 14.46 & 5.74 & 0 \\ 7.1902 1:09:00 & 10.47 & 11.56 & 10.14 & 9.54 & 7 & 14.47 & 5.74 & 0 \\ 7.1902 1:14:00 & 10.47 & 12.28 & 10.13 & 9.57 & 7 & 14.47 & 5.74 & 0 \\ 7.1902 1:29:00 & 10.47 & 12.28 & 10.13 & 9.44 & 7 & 14.46 & 5.74 & 0 \\ 7.1902 1:29:00 & 10.47 & 12.28 & 10.13 & 9.54 & 7 & 14.47 & 5.74 & 0 \\ 7.1902 1:29:00 & 10.47 & 12.28 & 10.13 & 9.59 & 7 & 14.47 & 5.74 & 0 \\ 7.1902 1:39:00 & 10.47 & 12.28 & 10.13 & 9.59 & 7 & 14.47 & 5.74 & 0 \\ 7.1902 1:39:00 & 10.47 & 12.29 & 10.13 & 9.59 & 7 & 14.47 & 5.74 & 0 \\ 7.1902 1:49:00 & 10.47 & 11.56 & 10.13 & 9.44 & 7 & 14.46 & 5.73 & 0 \\ 7.1902 1:49:00 & 10.47 & 11.56 & 10.13 & 9.49 & 7 & 14.46 & 5.73 & 0 \\ 7.1902 1:49:00 & 10.47 & 11.56 & 10.13 & 9.45 & 7 & 14.46 & 5.73 & 0 \\ 7.1902 2:14:00 & 10.47 & 12.29 & 10.13 & 9.57 & 7 & 14.46 & 5.73 & 0 \\ 7.1902 2:04:00 & 10.47 & 12.29 & 10.13 & 9.45 & 7 & 14.46 & 5.73 & 0 \\ 7.1902 2:00 & 10.47 & 12.29 & 10.12 & 9.54 & 7 & 14.46 & 5.73 & 0 \\ 7.1902 2:14:00 & 10.48 & 11.76 & 10.12 & 9.42 & 7 & 14.46 & 5.73 & 0 \\ 7.1902 2:20:00 & 10.47 & 12.29 & 10.12 & 9.54 & 7 & 14.47 & 5.73 & 0 \\ 7.1902 2:20:00 & 10.47 & 12.29 & 10.12 & 9.54 & 7 & 14.47 & 5.73 & 0 \\ 7.1902 2:20:00 & 10.47 & 12.29 & 10.12 & 9.54 & 7 & 14.47 & 5.72 & 0 \\ 7.1902 2:24:00 & 10.48 & 11.63 & 10.12 & 9.42 & 7 & 14.47 & 5.72 & 0 \\ 7.1902 2:24:00 & 10.47 & 11.52 & 10.12 & 9.54 & 7 & 14.47 & 5.72 & 0 \\ 7.1902 2:44:00 & 10.48 & 11.63 & 10.12 & 9.42 & 7 & 14.47 & 5.72 & 0 \\ 7.1902 2:54:00 & 10.47 & 11.52 & 10.12 & 9.53 & 7 & 14.48 & 5.73 & 0 \\ 7.1902 2:54:00 & 10.47 & 11.52 & 10.12 & 9.54 & 7 & 14.47 & 5.72 & 0 \\ 7.1902 2:54:00 & 10.47 & 11.52 & 10.12 & 9.51 & 7 & 14.46 & 5.73 & 0 \\ 7.1902 2:54:00 & 10.47 & 11.52 & 10.12 & 9.51 & 7 & 14.46 & 5.73 & 0 \\ 7.1902 2:54:00 & 10.47 & 11.52 & 10.12 & 9.53 & 7 & 14.46 & 5.73 & 0 \\ 7.1902 2:54:00 & 10.47 & 11.52 & 10.12 & 9.54 & 7 & 14.46 & 5.73 & 0 \\ 7.1902 2:54:00 & 10.47 & 11.56 & 10.12 & 9.51 & 7 & 14.46 & 5.73 & 0 \\ 7.1902 2:54:00 & 10.47 & 11.56 & 10.12 & 9.34 & 7 & 14$									
$\begin{array}{cccccccccccccccccccccccccccccccccccc$									
7/1902 114:00 10.47 11.89 10.14 9.59 7 14.47 5.74 0 7/1902 12:200 10.47 12:26 10.13 9.57 7 14.47 5.74 0 7/1902 12:200 10.47 11:59 10.13 9.54 7 14.47 5.74 0 7/1902 13:30:00 10.47 12:21 10.13 9.54 7 14.47 5.74 0 7/1902 14:400 10.47 11:56 10.13 9.44 7 14.48 5.73 0 7/1902 1:56:00 10.47 12:38 10.13 9.45 7 14.46 5.73 0 7/1902 1:60:00 10.47 12:39 10.13 9.45 7 14.46 5.73 0 7/1902 1:60:00 10.47 12:19 10.12 9.52 7 14.46 5.73 0 7/1902 10.40 11:29 10.12 <									
$\begin{array}{cccccccccccccccccccccccccccccccccccc$	7/19/02 1:14:00	10.47	11.89	10.14	9,54		14.47	5.74	0
$\begin{array}{cccccccccccccccccccccccccccccccccccc$									
$\begin{array}{cccccccccccccccccccccccccccccccccccc$									
$\begin{array}{cccccccccccccccccccccccccccccccccccc$									
$\begin{array}{cccccccccccccccccccccccccccccccccccc$									
$\begin{array}{cccccccccccccccccccccccccccccccccccc$									
$\begin{array}{cccccccccccccccccccccccccccccccccccc$									
$\begin{array}{cccccccccccccccccccccccccccccccccccc$									
$\begin{array}{cccccccccccccccccccccccccccccccccccc$				10.13	9.57	7	14.48	5.74	0
$\begin{array}{c ccccccccccccccccccccccccccccccccccc$	7/19/02 2:04:00	10.48	11.76	10.13	9.45				
$\begin{array}{c ccccccccccccccccccccccccccccccccccc$									
$\begin{array}{c ccccccccccccccccccccccccccccccccccc$									
$\begin{array}{cccccccccccccccccccccccccccccccccccc$									
$\begin{array}{cccccccccccccccccccccccccccccccccccc$									
$\begin{array}{c ccccccccccccccccccccccccccccccccccc$									
$\begin{array}{cccccccccccccccccccccccccccccccccccc$						7	14.47	5.72	D
$\begin{array}{cccccccccccccccccccccccccccccccccccc$	7/19/02 2:44:00	10.48	12.43	10.12	9.53				
$\begin{array}{cccccccccccccccccccccccccccccccccccc$									
$\begin{array}{cccccccccccccccccccccccccccccccccccc$									
$\begin{array}{cccccccccccccccccccccccccccccccccccc$									
$\begin{array}{c ccccccccccccccccccccccccccccccccccc$									
$\begin{array}{c ccccccccccccccccccccccccccccccccccc$									
$\begin{array}{cccccccccccccccccccccccccccccccccccc$									
$\begin{array}{cccccccccccccccccccccccccccccccccccc$	7/19/02 3:24:00	10.47							
$\begin{array}{cccccccccccccccccccccccccccccccccccc$									
$\begin{array}{c ccccccccccccccccccccccccccccccccccc$									
$\begin{array}{c ccccccccccccccccccccccccccccccccccc$									-
$\begin{array}{c ccccccccccccccccccccccccccccccccccc$									
$\begin{array}{c ccccccccccccccccccccccccccccccccccc$									
$\begin{array}{c ccccccccccccccccccccccccccccccccccc$	7/19/02 3:59:00		12.19	10.12	9.44	6.99	14.48	5.73	0
$\begin{array}{cccccccccccccccccccccccccccccccccccc$									
$\begin{array}{c ccccccccccccccccccccccccccccccccccc$									
$\begin{array}{c ccccccccccccccccccccccccccccccccccc$									
$\begin{array}{c ccccccccccccccccccccccccccccccccccc$									
$\begin{array}{c ccccccccccccccccccccccccccccccccccc$									
$\begin{array}{c ccccccccccccccccccccccccccccccccccc$									
$\begin{array}{c ccccccccccccccccccccccccccccccccccc$									
7/19/02 4:54:00 10.47 12.24 10.12 9.29 6.99 14.46 5.73 0 7/19/02 4:59:00 10.47 12.67 10.11 9.34 6.99 14.46 5.73 0 7/19/02 5:04:00 10.47 11.95 10.11 9.19 6.99 14.46 5.74 0 7/19/02 5:09:00 10.47 11.39 10.11 9.1 6.99 14.46 5.74 0 7/19/02 5:09:00 10.47 11.221 10.11 9.13 6.99 14.46 5.74 0 7/19/02 5:14:00 10.47 11.29 10.11 9.14 6.99 14.46 5.74 0 7/19/02 5:14:00 10.46 11.59 10.11 9.14 6.99 14.46 5.74 0 7/19/02 5:24:00 10.47 11.33 10.11 9.04 6.99 14.45 5.74 0 7/19/02 5:29:00 10.46 12.06 10.11 9.14 6.99 14.46 5.74 0					9.21			5.73	0
7/19/02 4:59:00 10.47 12.67 10.11 9.34 6.99 14.48 5.73 0 7/19/02 5:04:00 10.47 11.95 10.11 9.19 6.99 14.48 5.73 0 7/19/02 5:04:00 10.47 11.95 10.11 9.19 6.99 14.46 5.74 0 7/19/02 5:04:00 10.47 11.39 10.11 9.1 6.99 14.46 5.74 0 7/19/02 5:14:00 10.47 12.21 10.11 9.14 6.99 14.46 5.74 0 7/19/02 5:19:00 10.46 11.59 10.11 9.14 6.99 14.46 5.74 0 7/19/02 5:24:00 10.47 11.33 10.11 9.04 6.99 14.45 5.74 0 7/19/02 5:29:00 10.46 12.06 10.11 9.14 6.99 14.46 5.74 0									
7/19/02 5:04:0010.4711.9510.119.196.9914.465.7407/19/02 5:09:0010.4711.3910.119.16.9914.465.7407/19/02 5:14:0010.4712.2110.119.236.9914.465.7407/19/02 5:19:0010.4611.5910.119.146.9914.465.7407/19/02 5:24:0010.4611.5910.119.146.9914.455.7407/19/02 5:29:0010.4612.0610.119.146.9914.465.740									
7/19/02 5:09:00 10.47 11.39 10.11 9.1 6.99 14.46 5.74 0 7/19/02 5:14:00 10.47 12.21 10.11 9.23 6.99 14.46 5.74 0 7/19/02 5:19:00 10.46 11.59 10.11 9.14 6.99 14.46 5.74 0 7/19/02 5:24:00 10.47 11.33 10.11 9.04 6.99 14.45 5.74 0 7/19/02 5:29:00 10.46 12.06 10.11 9.14 6.99 14.45 5.74 0									
7/19/02 5:14:00 10.47 12.21 10.11 9.23 6.99 14.46 5.74 0 7/19/02 5:19:00 10.46 11.59 10.11 9.14 6.99 14.46 5.74 0 7/19/02 5:24:00 10.47 11.33 10.11 9.04 6.99 14.45 5.74 0 7/19/02 5:29:00 10.47 11.33 10.11 9.04 6.99 14.45 5.74 0									
7/19/02 5:19:00 10.46 11.59 10.11 9.14 6.99 14.46 5.74 0 7/19/02 5:24:00 10.47 11.33 10.11 9.04 6.99 14.45 5.74 0 7/19/02 5:29:00 10.46 12.06 10.11 9.14 6.99 14.45 5.74 0									
7/19/02 5:24:00 10.47 11.33 10.11 9.04 6.99 14.45 5.74 0 7/19/02 5:29:00 10.46 12.06 10.11 9.14 6.99 14.46 5.74 0									
7/19/02 5:29:00 10.46 12.06 10.11 9.14 6.99 14.46 5.74 0									
7/19/02 5:34:00 10.46 12.32 10.11 9.19 6.99 14.47 5.74 0	7/19/02 5:29:00	10.46							
	7/19/02 5:34:00	10.46	12.32	10.11	9.19	6.99	14.47	5.74	0

: :

Date	mw3a	mw3b	mw3c	mw3d	mw3e	mw3f	canal rain	
7/19/02 5:39:00	10.47	11.82	10.11	8.93 8.93	6.98 6.99	14.45 14.45	5.74 5.75	0 0
7/19/02 5:44:00 7/19/02 5:49:00	10.46 10.46	12.04 11.52	10.11 10.11	8.91	6,98	14.46	5.75	Ő
7/19/02 5:54:00	10.46	12.11	10.11	9.01	6.98	14.45	5.75	õ
7/19/02 5:59:00	10.46	12.28	10.11	9.03	6.98	14.46	5.75	0
7/19/02 6:04:00	10.46	11.67	10.11	9	6.98	14.46	5.75	0
7/19/02 6:09:00	10.46	12.5	10.11	9.03	6.98	14.46	5.75	0
7/19/02 6:14:00	10.46	12.47	10.11	9.03	6.98	14.47	5.75	0
7/19/02 6:19:00	10,46	11.8	10.1	8.99	6.98	14.46	5.76	0 0
7/19/02 6:24:00 7/19/02 6:29:00	10.46 10.46	11,74 12.43	10.1 10.1	8.94 8.98	6.98 6.98	14.46 14.46	5.75 5.76	0
7/19/02 6:34:00	10.46	11.82	10.11	8.94	6.98	14.46	5.75	ŏ
7/19/02 6:39:00	10.46	12.08	10.1	8.88	6.98	14.46	5.75	ō
7/19/02 6:44:00	10.46	12.52	10.1	8.95	6.98	14.46	5,76	0
7/19/02 6:49:00	10,46	12.37	10.1	8.97	6.98	14.46	5.76	0
7/19/02 6:54:00	10.46	11.69	10.1	8.85	6.98	14.46	5.76	0
7/19/02 6:59:00	10.46	11.74	10.1	8.84	6.98	14.46	5.76	0
7/19/02 7:04:00	10.46 10.46	12.24 12.02	10.1 10.1	8.84 8.85	6.98 6.98	14.43 14,46	5.76 5.76	0 0
7/19/02 7:09:00 7/19/02 7:14:00	10.46	12.02	10.1	8.77	6.97	14.40	5.75	0
7/19/02 7:19:00	10.46	11.63	10.1	8.82	6.98	14.46	5.75	õ
7/19/02 7:24:00	10.46	11.87	10.1	8,8	6.97	14.45	5,75	0
7/19/02 7:29:00	10.45	12.41	10.1	8.86	6,98	14.45	5.75	0
7/19/02 7:34:00	10.45	12.43	10.1	8.84	6.98	14.45	5.75	0
7/19/02 7:39:00	10.46	12.04	10.1	8.86	6.98	14.46	5.74	0
7/19/02 7:44:00	10.45	11.74	10.1	8.85	6,97	14.45	5.74 5.74	0 0
7/19/02 7:49:00 7/19/02 7:54:00	10.45 10,45	11.67 11.74	10.1 10.1	8.81 8.87	6.97 6.97	14.45 14.45	5.74	0
7/19/02 7:59:00	10.45	12.45	10.1	8.92	6.97	14.46	5.73	ŏ
7/19/02 8:04:00	10.45	12.54	10.1	8.92	6.97	14.45	5.72	Õ
7/19/02 8:09:00	10.45	11.91	10.1	8.86	6,97	14.45	5.72	0
7/19/02 8:14:00	10.45	12.17	10.1	8.87	6.97	14.46	5.71	0
7/19/02 8:19:00	10.45	12.13	10.09	8.94	6.97	14.45	5.7	0
7/19/02 8:24:00	10.45	12	10.09	8.82	6.97	14.45	5.7	0 0
7/19/02 8:29:00 7/19/02 8:34:00	10.45 10.45	12 11.72	10.09 10.09	8.91 8.82	6.97 6.97	14.46 14.45	5.69 5.68	0
7/19/02 8:39:00	10.45	11.98	10.09	8,91	6.97	14.46	5.67	ő
7/19/02 8:44:00	10.45	12,45	10.09	8.88	6.97	14,45	5.66	õ
7/19/02 8:49:00	10.45	11.95	10.09	8,79	6.97	14,45	5.65	0
7/19/02 8:54:00	10.45	12.11	10.09	8.79	6.97	14.43	5.64	0
7/19/02 8:59:00	10.45	12.78	10.09	8.95	6.97	14.46	5.63	0
7/19/02 9:04:00	10.45	12.71	10.09	8.86	6.97	14.46	5.62	0
7/19/02 9:09:00 7/19/02 9:14:00	10.45 10.45	12.11 11.69	10.09 10.09	8.82 8.79	6.97 6.97	14.43 14.45	5.61 5.6	0 0
7/19/02 9:19:00	10.45	12.45	10.09	8.85	6.96	14.45	5.58	ŏ
7/19/02 9:24:00	10.45	12.58	10.09	8.87	6.97	14.45	5.57	0
7/19/02 9:29:00	10.45	12.32	10.09	8.84	6.97	14.45	5.56	0
7/19/02 9:34:00	10.45	12.63	10.09	8.82	6.97	14.45	5.54	0
7/19/02 9:39:00	10.45	12.02	10.09	8.75	6.96	14.46	5.53	0
7/19/02 9:44:00	10.45	12.34	10.09	8.82	6.97	14.45	5.52	· 0
7/19/02 9:49:00 7/19/02 9:54:00	10.45 10.45	12.5 12.63	10.09 10.09	8.82 8.79	6.97 6.96	14.46 14.45	5.5 5.49	0 0
7/19/02 9:59:00	10.45	11.65	10.09	8.65	6.96	14.45	5.48	ŏ
7/19/02 10:04:00	10,45	12.24	10.09	8.74	6.97	14.46	5.45	Ō
7/19/02 10:09:00	10.45	12.13	10.09	8.68	6.96	14.43	5.44	0
7/19/02 10:14:00	10.45	12.45	10.09	8.73	6.96	14.43	5.42	0
7/19/02 10:19:00	10.45	11.95	10.09	8.65	6.96	14.45	5.4	0
7/19/02 10:24:00	10.45	12.13	10.08	8.73	6.97 6.06	14.46	5.41	0
7/19/02 10:29:00 7/19/02 10:34:00	10.45 10.45	12.11 12.73	10.09 10.09	8.68 8.74	6.96 6.97	14.43 14.46	5.41 5.37	0
7/19/02 10:34:00	10.45	12.15	10.09	8.64	6.96	14.45	5.35	0
7/19/02 10:44:00	10.45	12.34	10.09	8.65	6,96	14.43	5.34	Õ
7/19/02 10:49:00	10.45	12.56	10.09	8.71	6.96	14.45	5.32	0
7/19/02 10:54:00	10.45	12.6	10.09	8.7	6.97	14,43	5.31	0
7/19/02 10:59:00	10.45	12.65	10.09	8.71	6.96	14.45	5.3	0
7/19/02 11:04:00	10.45	12,45	10.08	8.7	6.96	14.45	5.28	0
7/19/02 11:09:00	10.45	11.89	10.09	8.61	· 6.96	14.46	5.28	0
7/19/02 11:14:00 7/19/02 11:19:00	10,45 10.45	11.82 12.06	10.09 10.09	8.55 8.51	6.96 6.97	14.45 14.43	5.26 5.32	0 0
7/19/02 11:19:00	10.45	12.00	10.09	8.55	6.96	14.43	5.32	0
7/19/02 11:29:00	10.45	12.58	10.09	8.68	6.96	14.45	5.24	ŏ
7/19/02 11:34:00	10.45	12.15	10.09	8.63	6.96	14.45	5.23	õ
7/19/02 11:39:00	10.45	12.43	10.09	8.65	6,96	14.45	5.22	0
7/19/02 11:44:00	10.45	12.6	10.09	8.65	6.96	14.46	5.2	0

Date	mw3a	mw3b	mw3c	mw3d	mw3e	mw3f	canal iain	
7/19/02 11:49:00	10.45	12.17	10.09	8.57	6.96	14.45	5.2	0
7/19/02 11:54:00	10.45	12.78	10.09	8.66	6.96	14.46	5.23	0
7/19/02 11:59:00	10.45	12.67	10.08 10.09	8.65 8,7	6.96 6.96	14.45 14.45	5.3 5.22	0 0
7/19/02 12:04:00 7/19/02 12:09:00	10.45 10.45	12.8 4.89	10.09	8.67	6.96	14.45	5.15	ŏ
7/19/02 12:14:00	10.45	4.09	10.03	8.54	6,96	14.43	5.12	ŏ
7/19/02 12:19:00	10.45	12.06	10.08	8,55	6.96	14,45	5.11	õ
7/19/02 12:24:00	10.45	12.71	10.09	8.7	6.96	14.46	5.21	ō
7/19/02 12:29:00	10.45	12.21	10.09	8.57	6.96	14.45	5.26	0
7/19/02 12:34:00	10.45	12.34	10.08	8.57	6.96	14.46	5.24	0
7/19/02 12:39:00	10.45	12.47	10.09	8.62	6.96	14.46	5.3	0
7/19/02 12:44:00	10.45	12.43	10.09	8.53	6.96	14.45	5.32	0
7/19/02 12:49:00	10.45	12.43	10.09	8,7	6.96	14.46	5.3	0
7/19/02 12:54:00	10.45	12.67	10.08	8.59	6.95	14.46	5,19	0
7/19/02 12:59:00	10.45	12.54	10.09	8.58	6.96	14.47 14.46	5.2 5.1	0 0
7/19/02 13:04:00	10.45	12.45 11.91	10.09 10.09	8.52 8.35	6.95 6.96	14.40	5.07	0
7/19/02 13:09:00 7/19/02 13:14:00	10.45 10.45	12.45	10.08	8.33	6.96	14.45	5.16	ŏ
7/19/02 13:14:00	10.45	11.91	10.00	8.28	6.96	14.43	5.13	ő
7/19/02 13:24:00	10.45	12.32	10.09	8.2	6.95	14.45	5.05	ō
7/19/02 13:29:00	10.45	12,58	10.09	8.23	6.96	14.45	5.1	Ő
7/19/02 13:34:00	10.45	12.24	10.09	8.12	6.96	14.42	5,04	0
7/19/02 13:39:00	10.45	12.45	10.09	8.18	6.96	14.45	5.04	0
7/19/02 13:44:00	10.45	12.76	10.09	8.06	6.96	14.43	5.17	0
7/19/02 13:49:00	10.45	12.6	10.09	8.1	6.96	14,45	5.22	0
7/19/02 13:54:00	10.45	11,8	10.09	8.07	6.96	14.43	5.26	0
7/19/02 13:59:00	10.45	12.99	10.09	7.77	6,96	14.45	5.26	0
7/19/02 14:04:00	10.45	12.8	10.09	7.08	6.96	14.45	5,3	0
7/19/02 14:09:00	10.45	11.8 11.78	10.09 10.09	6.7 6.11	6.96 6.96	14.43 14.43	5.32 5.36	0
7/19/02 14:14:00 7/19/02 14:19:00	10.45 10.45	11.78	10.09	6.27	6.96	14.43	5.38	0 0
7/19/02 14:24:00	10.45	11.8	10.09	6.74	6.96	14.42	5.39	ō
7/19/02 14:29:00	10.45	12.06	10.08	6.81	6.96	14.43	5.39	ō
7/19/02 14:34:00	10.45	12.17	10.08	6.43	6.96	14,43	5.39	0
7/19/02 14:39:00	10.45	12.21	10.08	6.41	6.95	14.42	5.41	0
7/19/02 14:44:00	10,45	11.87	10.08	5.21	6.95	14.42	5.42	0
7/19/02 14:49:00	10.45	12.11	10.08	5.34	6.95	14.42	5.45	1
7/19/02 14:54:00	10.45	12.13	10.08	5.6	6.95	14.43	5.53	3
7/19/02 14:59:00	10.44	11.89	10.09	5.57	6.96	14.43	5.53	10
7/19/02 15:04:00	10.45	12.32	10.1	5.75	6.95	14.43	5,52	1
7/19/02 15:09:00	10.44	11.98	10.11	5.66	6.95 6 05	14.43 14.42	5.54 5.53	3 2
7/19/02 15:14:00 7/19/02 15:19:00	10.45 10.44	11.98 12.63	10.12 10.13	5.41 5.5	6.95 6,95	14.42	5,53	0
7/19/02 15:24:00	10.44	12.58	10.13	4.56	6.95	14.45	5.54	ŏ
7/19/02 15:29:00	10.45	12.45	10.14	4.39	6.95	14.46	5.56	1
7/19/02 15:34:00	10.45	11.59	10.14	5.3	6,95	14.45	5,56	1
7/19/02 15:39:00	10.45	11.85	10.15	4.26	6.96	14.45	5.55	0
7/19/02 15:44:00	10.45	12.45	10.14	3.5	6.96	14.45	5.54	0
7/19/02 15:49:00	10.45	12.6	10,14	3,79	6.96	14.46	5.52	0
7/19/02 15:54:00	10.45	12.34	10.14	3.68	6.96	14.47	5.52	0
7/19/02 15:59:00	10.45	12.71	10.13	4.11	6.96	14.46	5.52 5.51	0
7/19/02 16:04:00 7/19/02 16:09:00	10.45 10.45	12.73 12.34	10.13 10.13	4.4 3.92	6.96 6.96	14.47 14.46	5.49	0 0
7/19/02 16:14:00	10.45	12.94	10.13	2.41	6.96	14.40	5.48	ő
7/19/02 16:19:00	10.45	11.65	10.13	3.17	6,96	14.45	5.46	ŏ
7/19/02 16:24:00	10.45	12.34	10.12	3.27	6.96	14.46	5.44	õ
7/19/02 16:29:00	10.45	12.28	10.12	2.45	6,96	14.46	5.43	0
7/19/02 16:34:00	10.45	12.26	10,12	2,58	6.96	14.47	5.41	0
7/19/02 16:39:00	10.45	12.73	10.12	2.21	6.96	14.46	5.4	0
7/19/02 16:44:00	10.45	12.78	10.12	1.8	6.96	14.46	5.4	0
7/19/02 16:49:00	10.46	11.67	10.11	1.91	6.96	14.46	5.39	0
7/19/02 16:54:00	10.45	12.78	10.12	2.43	6.96	14.46	5.35	0
7/19/02 16:59:00	10.45	12.52	10.11	2.13	6.96	14.47	5.36	0
7/19/02 17:04:00 7/19/02 17:09:00	10.45 10.46	12.63 12.69	10.11 10.11	2.07 2.7	6.96 6.96	14.46 14.48	5.33 5.31	0 0
7/19/02 17:09:00	10.46	12.09	10.11	2.63	6.96	14.45	5.33	0
7/19/02 17:19:00	10.46	12.13	10.11	2.48	6.96	14.47	5.35	0
7/19/02 17:24:00	10.46	11.74	10.11	2.18	6.96	14.43	5.36	ŏ
7/19/02 17:29:00	10.46	12.76	10.11	2.2	6.96	14,46	5.34	ō
7/19/02 17:34:00	10.46	13.08	10.11	2.09	6.97	14.48	5.32	ō
7/19/02 17:39:00	10.46	12.32	10.11	2.08	6.96	14.47	5.33	0
7/19/02 17:44:00	10.46	11.89	10.11	2.01	6.97	14.46	5.32	0
7/19/02 17:49:00	10.46	12.13	10.11	2.05	6.97	14.45	5.33	0
7/19/02 17:54:00	10.46	12.58	10,11	1.91	6.97	14.46	5.35	0

		:						
Date	mw3a	mw3b	mw3c	mw3d	mw3e	mw3f	canal iain	
7/19/02 17:59:00	10,46	13.06	10.11	1.27	6.96	14,48	5.33	0
7/19/02 18:04:00	10.46	12.63	10.11	1.33	6.96	14.45	5.35	0
7/19/02 18:09:00	10.46	11.93	10.1	1.07	6.96	14.45	5.35	0
7/19/02 18:14:00	10.46	11.82	10.1	1.26	6.96	14.43	5.37	0
7/19/02 18:19:00	10.46	12.47	10.1	1.4	6,96	14.45	5.39	0
7/19/02 18:24:00	10.46	13.02	10.1	1.31	6.96	14.47 14.43	5.42 5.44	0 0
7/19/02 18:29:00	10.46	11.78 11.91	10.1 10.1	1.25 1.32	6.96 6.96	14.43	5.44	ŏ
7/19/02 18:34:00 7/19/02 18:39:00	10.45 10.45	12.47	10.1	1.32	6.96	14.45	5,44	Ö
7/19/02 18:39:00	10.45	13.02	10.1	1.56	6.96	14,46	5.45	0
7/19/02 18:49:00	10.45	13.02	10.1	1.50	6.96	14.47	5.46	ŏ
7/19/02 18:54:00	10.45	12.15	10.1	1.6	6.96	14.45	5.47	ŏ
7/19/02 18:59:00	10.45	12.28	10.1	1.74	6.96	14.43	5.48	ŏ
7/19/02 19:04:00	10.45	12.78	10.1	1.57	6.95	14.45	5.49	ō
7/19/02 19:09:00	10.45	13.25	10.1	1.61	6.95	14.46	5,49	Ō
7/19/02 19:14:00	10.45	11.93	10.1	1.62	6,95	14.43	5.51	0
7/19/02 19:19:00	10.45	13.1	10.09	1.28	6.94	14.45	5.53	0
7/19/02 19:24:00	10.45	12.13	10.09	1.25	6.94	14.42	5.53	0
7/19/02 19:29:00	10.45	12.71	10.09	1.25	6.94	14.43	5,54	0
7/19/02 19:34:00	10.45	11.85	10.09	1.54	6.94	14.43	5.54	0
7/19/02 19:39:00	10.45	12.95	10.09	1.3	6.94	14.43	5.56	0
7/19/02 19:44:00	10.44	12.52	10.09	1.51	6.94	14.43	5.56	0
7/19/02 19:49:00	10.45	12.47	10.09	1.6	6.94	14.46	5,56	0
7/19/02 19:54:00	10.44	11.56	10.09	1.34	6.94	14.4	5.57	0
7/19/02 19:59:00	10.45	12.86	10.09	1.4	6.94	14.42	5,57	0
7/19/02 20:04:00	10.44	11.67	10.09	1.35	6.94	14.42	5.57	0
7/19/02 20:09:00	10.44	12.26	10.08	1.09	6.94	14.42	5.58	0
7/19/02 20:14:00	10.44	13.1	10.08	1.27	6.94	14.45	5.59	0
7/19/02 20:19:00	10.44	12.17	10.08	1.22	6.94	14.43	5.59	0
7/19/02 20:24:00	10.44	12	10.08	1.25	6.94	14.41	5.6	0
7/19/02 20:29:00	10.44	12.28	10.08	1.12	6.94	14.42	5.61	0
7/19/02 20:34:00	10.44	13.04	10.08	1.19	6.93	14.43	5.61	0
7/19/02 20:39:00	10.44	11.8	10.08	1.31	6.93	14.42	5.62	0
7/19/02 20:44:00	10.44	12.91	10.08	1.18	6.93 6.93	14.43 14.43	5.63 5.63	0 0
7/19/02 20:49:00	10.44	13.08 11.91	10.07 10.07	1.06 1.14	6.93	14.43	5.64	ŏ
7/19/02 20:54:00 7/19/02 20:59:00	10.43 10.43	11.67	10.07	1.14	6.93	14.42	5,65	0
7/19/02 20:59:00	10.43	12.21	10.07	1.22	6.93	14.41	5.65	0
7/19/02 21:09:00	10.43	12.8	10.07	1.13	6.93	14.42	5.66	õ
7/19/02 21:14:00	10.43	12.89	10.07	1.14	6.93	14,43	5,66	õ
7/19/02 21:19:00	10.43	12.65	10.07	1.18	6.94	14.45	5.65	Ō
7/19/02 21:24:00	10.44	12.93	10.07	1.21	6.94	14.45	5.65	0
7/19/02 21:29:00	10.44	12.71	10.07	1.14	6.94	14.46	5.65	0
7/19/02 21:34:00	10.44	11.78	10.07	1,12	6.94	14.41	5,66	0
7/19/02 21:39:00	10.43	12.76	10.07	1.3	6.94	14.43	5.66	0
7/19/02 21:44:00	10.44	11.87	10.07	1.34	6.94	14.43	5.66	0
7/19/02 21:49:00	10.44	12.58	10.07	1.33	6.94	14.42	5,66	0
7/19/02 21:54:00	10,43	12.56	10.07	1.48	6.94	14.43	5.67	0
7/19/02 21:59:00	10.44	12.04	10.07	1.32	6.93	14.43	5.67	0
7/19/02 22:04:00	10.43	12.34	10.07	1.23	6.93	14.42	5.67	0
7/19/02 22:09:00	10.43	12.86	10.07	1.28	6.93	14.42	5.68	0
7/19/02 22:14:00	10,44	12.69	10.07	1.29	6.93	14.45	5.68	0
7/19/02 22:19:00	10.43	11.72	10.07	1.48	6.93	14.41	5.68	0
7/19/02 22:24:00	10.43	11.89	10.07	1.54	6.93	14.41	5,68	0
7/19/02 22:29:00	10.43	12.41	10.07	1.08 1.08	6.93	14.42	5.68	0
7/19/02 22:34:00 7/19/02 22:39:00	10.43	13.08	10.07 10.07	1.08	6.93 6.93	14.43 14.45	5.68 5.7	0
7/19/02 22:39:00	10.43 10.43	12.97 13.06	10.07	1.03	6.93	14.45	5.7	ō
7/19/02 22:49:00	10.43	13.32	10.07	1.06	6.93	14.45	5.7	õ
7/19/02 22:54:00	10.43	11.95	10.07	1.00	6.93	14.45	5.69	ŏ
7/19/02 22:59:00	10.44	12.54	10.07	1.12	6.93	14.42	5.69	0
7/19/02 23:04:00	10.43	12.26	10.07	1.04	6.93	14.42	5.7	õ
7/19/02 23:09:00	10.43	12,37	10,07	1.08	6.93	14.42	5.7	ō
7/19/02 23:14:00	10.43	13.06	10.06	1.05	6.93	14.43	5.7	0
7/19/02 23:19:00	10.43	11.69	10.06	1.13	6.93	14.41	5.71	0
7/19/02 23:24:00	10.43	12.67	10.07	0.89	6.93	14.42	5.71	0
7/19/02 23:29:00	10.43	12.21	10.07	1.18	6.93	14.42	5.7	0
7/19/02 23:34:00	10.43	12.17	10.07	1.08	6.93	14.42	5.7	0
7/19/02 23:39:00	10.43	12,67	10.07	1.34	6.93	14.43	5,71	0
7/19/02 23:44:00	10.43	12.06	10.06	1.23	6.93	14.43	5.71	0
7/19/02 23:49:00	10.43	11.48	10.07	1.08	6.93	14.4	5.71	0
7/19/02 23:54:00	10.43	11.72	10.06	1.05	6.93	14.4	5.7	0
7/19/02 23:59:00	10.43	12.5	10.06	0.97	6.93	14.42	5.7	0
7/20/02 0:04:00	10.43	12.93	10.06	1.27	6.93	14.45	5.7	0

1

Date	mw3a	mw3b	mw3c	mw3d	mw3e	mw3f	canal iai	
7/20/02 0:09:00	10.43	11.59	10.06	1.2 0.75	6.93 6.93	14.41 14.42	5.7 5.7	0 0
7/20/02 0:14:00 7/20/02 0:19:00	10.43 10.44	12.39 13.06	10.06 10.06	0.75	6,93	14.42	5,7	0
7/20/02 0:24:00	10.43	12,67	10.06	0.82	6.93	14.45	5.71	Ō
7/20/02 0:29:00	10.43	12.71	10.06	0.71	6.93	14.43	5.71	0
7/20/02 0:34:00	10.43	12.91	10.06	0.68	6.94	14.45	5.7	0
7/20/02 0:39:00	10.43	12.32	10.06	0.79	6.94	14.46	5.7	0
7/20/02 0:44:00	10.43	12.02	10.06	0.81	6.94	14.41	5.7	0
7/20/02 0:49:00	10.43	12.15	10.06	0.87	6.94	14.43 14.41	5.71 5.71	0
7/20/02 0:54:00	10.44 10.43	11.72 12.71	10.06 10.06	0.83 0.75	6.94 6.94	14.41	5.71	0
7/20/02 0:59:00 7/20/02 1:04:00	10.43	12.52	10.06	0.83	6,94	14.45	5,71	õ
7/20/02 1:09:00	10.43	12.32	10.06	0.78	6.94	14.43	5.7	Ō
7/20/02 1:14.00	10.43	12.65	10.06	1.08	6.94	14.43	5.71	0
7/20/02 1:19:00	10.43	13,12	10.06	0.95	6.94	14.45	5.71	0
7/20/02 1:24:00	10.43	11.48	10.06	0.99	6.94	14.42	5,71	0
7/20/02 1:29:00	10.44	12.17	10.06	0.83	6.94	14.42	5.71	0
7/20/02 1:34:00	10.43	12.73	10.06	1.01	6.94	14.45 14.42	5.71 5.7	0 0
7/20/02 1:39:00	10.44 10.44	11.56 11.91	10.06 10.06	0.77 0.74	6.94 6.94	14.42	5.7	0
7/20/02 1:44:00 7/20/02 1:49:00	10.44	12.54	10.06	0.89	6.94	14.43	5.7	ŏ
7/20/02 1:54:00	10.43	12.67	10.07	0.8	6,94	14.46	5,7	Ō
7/20/02 1:59:00	10.44	11.44	10.06	0.88	6.94	14.41	5.7	0
7/20/02 2:04:00	10.43	12.15	10.07	0.96	6.94	14.42	5.7	0
7/20/02 2:09:00	10.43	12.67	10.06	0.73	6.94	14.46	5.7	0
7/20/02 2:14:00	10.44	11.65	10.06	0.68	6.94	14.43	5.68	0
7/20/02 2:19:00	10.44	11.74	10.06	0.83	6.94	14.42	5.69	0
7/20/02 2:24:00	10.44	12.37	10.06	0.8	6.94	14.43	5.69	0 0
7/20/02 2:29:00	10.44	13.15	10.06 10.06	0.79 0.76	6.94 6.94	14.46 14.42	5.69 5.69	0
7/20/02 2:34:00 7/20/02 2:39:00	10.44 10.44	11.74 12.82	10.06	0.76	6.94	14.45	5.69	ŏ
7/20/02 2:44:00	10.44	12.19	10.07	0.79	6.94	14.45	5.69	ō
7/20/02 2:49:00	10.44	11.93	10.06	0.66	6.94	14.42	5,69	0
7/20/02 2:54:00	10.43	12.47	10.06	0.67	6.94	14.43	5.7	0
7/20/02 2:59:00	10.43	12.39	10.07	0.68	6.94	14.46	5:69	0
7/20/02 3:04:00	10.43	11.5	10.06	0.8	6.94	14.42	5.7	0
7/20/02 3:09:00	10.44	11.48	10.06	0.66	6.94	14.41	5.69	0
7/20/02 3:14:00	10.43	11,89	10.06	0.68 0.68	6.94 6.94	14.41 14.42	. 5,7 5,69	0 0
7/20/02 3:19:00 7/20/02 3:24:00	10.43 10.43	12.43 12.86	10.06 10.07	0.89	0.94 6.94	14.42	5.7	0
7/20/02 3:29:00	10.43	12.82	10.06	0.86	6,94	14.45	5.7	ŏ
7/20/02 3:34:00	10.43	12.02	10.06	0.76	6.94	14.43	5.7	0
7/20/02 3:39:00	10.43	12	10.06	0.73	6,94	14.43	5.69	0
7/20/02 3:44:00	10.43	12.06	10.06	0.67	6.94	14.43	5.69	0
7/20/02 3:49:00	10.43	12.21	10.06	0.78	6.94	14.42	5.69	0
7/20/02 3:54:00	10.43	12.6	10.06	0.75	6.94 6.04	14.43 14.46	5.69 5.69	0 0
7/20/02 3:59:00 7/20/02 4:04:00	10.43 10.43	12.99 12.71	10.06 10.06	0.71 0.71	6.94 6.94	14.46	5,7	0
7/20/02 4:09:00	10.43	12,06	10.06	0.71	6.94	14.42	5.69	õ
7/20/02 4:14:00	10.43	12.21	10.06	0.83	6.94	14.43	5,7	Ō
7/20/02 4:19:00	10.43	11.46	10.06	0.75	6.94	14.41	5.69	0
7/20/02 4:24:00	10.43	11.61	10.06	0.68	6.94	14.41	5.69	0
7/20/02 4:29:00	10.43	12.24	10.06	0.75	6.94	14.42	5.69	0
7/20/02 4:34:00	10.43	13.04	10.06	0.77	6.94	14.45	5.69	0
7/20/02 4:39:00	10.43	11.35	10.06	0.82	6.94 6.93	14.41 14.41	5.69 5.7	0 0
7/20/02 4:44:00	10.43 10.43	11.8 12.82	10.06 10.06	0.96 0.91	6,94	14.41	5.7	0
7/20/02 4:49:00 7/20/02 4:54:00	10.43	12.69	10.06	0.82	6.94	14.45	5.69	Ő
7/20/02 4:59:00	10.43	12,95	10.06	0.87	6.93	14.45	5.69	Ő
7/20/02 5:04:00	10,43	11.44	10.06	0.92	6,93	14.42	5.7	0
7/20/02 5:09:00	10.43	12.41	10.06	0.87	6.93	14.42	5.71	0
7/20/02 5:14:00	10.43	12.63	10.06	0.78	6.93	14.45	5.71	0
7/20/02 5:19:00	10.43	12.24	10.06	0.78	6.93	14.42	5.7	0
7/20/02 5:24:00	10.42	12.54	10.06	0.87	6.93	14.43	5.71	0
7/20/02 5:29:00	10.42	12.73	10.06 10.06	0.8	6.93 6.93	14.43 14.43	5.71 5.71	0 0
7/20/02 5:34:00 7/20/02 5:39:00	10,42 10,42	12.28 11.76	10.06	0.84 0.74	6.93 6.93	14.43	5.71 5.71	0
7/20/02 5:39:00	10.42	12.06	10.06	0.74	6.93	14.41	5.72	0
7/20/02 5:49:00	10.42	12.69	10.06	0.76	6.93	14.42	5.72	õ
7/20/02 5:54:00	10.42	11.5	10.06	0.76	6.93	14.42	5.72	Ō
7/20/02 5:59:00	10.42	12.13	10.06	0.73	6,93	14.41	5,71	0
7/20/02 6:04:00	10.42	12.19	10.06	0.68	6.93	14.42	5.72	0
7/20/02 6:09:00	10.42	11.52	10.06	0.67	6,92	14.4	5.72	0
7/20/02 6:14:00	10.42	11.85	10.06	0.67	6.93	14.4	5.72	0

Date	mw3a	mw3b	mw3c	mw3d	mw3e	mw3f	canal iain	gauge
7/20/02 6:19:00	10.42	12.67	10.05	0.66	6,92	14.42	5.72	0
7/20/02 6:24:00	10.42	12.56	10.06	0.67	6.92	14.43	5.73	0
7/20/02 6:29:00	10.42	11.67	10.05	0.67	6.92	14.4	5.72	0
7/20/02 6:34:00	10.42	12.78	10.06	0.71	6.92	14.42	5.72	0
7/20/02 6:39:00	10.42	12.47	10.05	0.66	6.92	14.42	5.72	0
7/20/02 6:44:00	10.42	12.63	10.05	0.66	6.92	14.42	5.73	0 0
7/20/02 6:49:00	10.42	12.99	10.05	0.68	6.92	14.42	5.73	0
7/20/02 6:54:00	10.42	11.52	10.05	0.65	6.92	14.39	5.73	
7/20/02 6:59:00	10.41	12.84	10.05	0.65	6.92	14.42	5.73 5.73	0 0
7/20/02 7:04:00	10.41	12,04	10.05	0.67	6.92	14.41 14.41	5.73	0
7/20/02 7:09:00	10.42	12.34	10.05	0.66	6.92	14.41	5,73	0
7/20/02 7:14:00	10.41	12.47	10.05	0.67	6.92 6.92	14.42	5.72	0
7/20/02 7:19:00	10.41	11.54 12.24	10.05 10.05	0.75 0.74	6.92	14.35	5.72	ŏ
7/20/02 7:24:00 7/20/02 7:29:00	10.41 10.41	12.24	10.05	0.66	6.92	14.42	5,72	õ
	10.41	12.62	10.05	0.64	6.92	14.39	5.72	ŏ
7/20/02 7:34:00 7/20/02 7:39:00	10.41	12.8	10.05	0.73	6.92	14.42	5.71	ŏ
7/20/02 7:44:00	10.41	12.6	10.05	0.64	6.92	14.42	5.71	õ
7/20/02 7:49:00	10.41	12.56	10.05	0.65	6,92	14.41	5.7	õ
7/20/02 7:54:00	10.41	12.30	10.05	0.66	6.92	14.42	5.7	õ
7/20/02 7:59:00	10.41	13.19	10.05	0.67	6.92	14.42	5.69	ō
7/20/02 8:04:00	10.41	11.67	10.05	0.66	6.92	14.41	5.68	ō
7/20/02 8:09:00	10.41	11.56	10.05	0.65	6.92	14.39	5.68	ō
7/20/02 8:14:00	10.41	11.98	10.04	0.64	6.91	14.39	5.67	ō
7/20/02 8:19:00	10.41	12.76	10.04	0.63	6.91	14.4	5.67	ō
7/20/02 8:24:00	10.41	13.04	10.05	0.64	6.91	14.42	5.67	ō
7/20/02 8:29:00	10.41	11.56	10.04	0.63	6.91	14,39	5.66	0
7/20/02 8:34:00	10.41	11.76	10.04	0.64	6.91	14.38	5.65	0
7/20/02 8:39:00	10.41	12.52	10.04	0.65	6.91	14,39	5.64	0
7/20/02 8:44:00	10.41	13.02	10.05	0.66	6.91	14.42	5.64	0
7/20/02 8:49:00	10.41	13.41	10.04	0.66	6.91	14.42	5.62	0
7/20/02 8:54:00	10.41	11.39	10.04	0.65	6.91	14.4	5.62	0
7/20/02 8:59:00	10.4	12.65	10.04	0.67	6.91	14.4	5.61	0
7/20/02 9:04:00	10.4	12.8	10.04	0.67	6.91	14.41	5.59	0
7/20/02 9:09:00	10.4	11.65	10.04	0.66	6.91	14.41	5.58	0
7/20/02 9:14:00	10.41	12.08	10.04	0.66	6,91	14.39	5.56	0
7/20/02 9:19:00	10.41	12.5	10.04	0.65	6.91	14.41	5.55	0
7/20/02 9:24:00	10.4	11.52	10.04	0.64	6.9	14.38	5.54	0
7/20/02 9:29:00	10.4	11.78	10.04	0.64	6.9	14.38	5,53	0
7/20/02 9:34:00	10,4	12.73	10.04	0.65	6,9	14.4	5.52	0
7/20/02 9:39:00	10.4	12.19	10.04	0.66	6.9	14.41	5.51	0
7/20/02 9:44:00	10.4	11.5	10.04	0.65	6.9	14.38	5.51	0
7/20/02 9:49:00	10.4	12.63	10.04	0.65	6,9	14.39	5.48	0
7/20/02 9:54:00	10.4	13.02	10.04	0,66	6.9	14.42	5.46	0
7/20/02 9:59:00	10.4	12.86	10.04	0.66	6,9	14.41	5.44	0
7/20/02 10:04:00	10.4	13.21	10.04	0.68	6.9	14.42	5.41	0
7/20/02 10:09:00	10.4	11.67	10.04	0.65	6.9	14.41	5.39	0
7/20/02 10:14:00	10.4	12.3	10.04	0.65	6.9	14.39	5.37	0
7/20/02 10:19:00	10.4	13.12	10.04	0,66	6.9 6.9	14.4 14.41	5.34 5.37	0 0
7/20/02 10:24:00	10.4	12.28 11.98	10.04	0.66		14.41	5,33	0
7/20/02 10:29:00	10.4		10.03 10.04	0.65 0.65	6.91 6.9	14.38	5,33	ŏ
7/20/02 10:34:00	10.4 10.4	12.39 13.04	10.04	0.66	6.9	14.42	5.3	ŏ
7/20/02 10:39:00 7/20/02 10:44:00	10.4	13.43	10.04	0,68	6.9	14.42	5.27	ŏ
7/20/02 10:49:00	10.4	12.89	10.04	0.68	6,9	14.43	5.26	õ
7/20/02 10:54:00	10.41	12.52	10.04	0.67	6.91	14.41	5.24	ŏ
7/20/02 10:59:00	10,4	12.6	10.04	0.7	6.9	14.41	5.26	õ
7/20/02 11:04:00	10.4	12.91	10.04	0.68	6.91	14.42	5.31	ō
7/20/02 11:09:00	10,41	13.06	10.04	0,67	6.9	14.42	5.27	ō
7/20/02 11:14:00	10.41	13,32	10.04	0.68	6.91	14.42	5,32	ŏ
7/20/02 11:19:00	10.4	11.67	10.04	0.65	6.9	14.4	5.25	0
7/20/02 11:24:00	10.4	13.17	10.04	0.65	6.91	14.41	5.27	0
7/20/02 11:29:00	10.4	12.3	10.04	0.64	6.9	14.4	5.3	õ
7/20/02 11:34:00	10.4	12.39	10.04	0.64	6.9	14.4	5.26	ō
7/20/02 11:39:00	10.4	13.02	10.03	0.65	6,9	14.4	5.23	0
7/20/02 11:44:00	10.4	12.34	10.03	0.64	6.9	14.41	5.2	0
7/20/02 11:49:00	10.4	12.28	10.04	0.65	6.9	14.38	5,14	0
7/20/02 11:54:00	10,4	13.41	10.04	0.65	6.9	14.41	5.11	0
7/20/02 11:59:00	10.4	11.82	10.04	0.64	6.9	14.39	5.11	0
7/20/02 12:04:00	10.41	12.52	10.04	0.64	6,9	14.38	5.1	0
7/20/02 12:09:00	10.4	13.45	10.04	0.65	6.9	14.41	5.09	0
7/20/02 12:14:00	10.4	13.02	10.04	0.65	6.9	14.42	5.07	0
7/20/02 12:19:00	10.41	13.15	10.04	0.64	6.9	14.41	5.04	0
7/20/02 12:24:00	10.41	13.34	10.04	0.65	6.9	14.42	5.01	0

Page 32

Date	mw3a	mw3b	mw3c	mw3d	mw3e	mw3f 14.43	canal iain (5	gauge O
7/20/02 12:29:00	10.4 10.41	13.51	10.04 10.04	0.65 0.64	6.9 6.9	14.43	4.98	0
7/20/02 12:34:00 7/20/02 12:39:00	10.41	12.08 13.17	10.04	0.65	6.9	14.42	4.97	ŏ
7/20/02 12:44:00	10.41	12.95	10.04	0.65	6.9	14.41	4.94	0
7/20/02 12:49:00	10.41	13.06	10.03	0.68	6.9	14.41	4.92	0
7/20/02 12:54:00	10.41	13.25	10. 04	0.68	6,9	14.42	4.91	0
7/20/02 12:59:00	10.41	12	10.04	0.65	6.9	14.39	4.9	0
7/20/02 13:04:00	10.41	13.06	10.04	0.7	6.91	14.41 14.41	4.94 5.07	0 0
7/20/02 13:09:00	10.41	12.84	10.04	0.7 0.66	6.9 6,9	14.41	5.14	0
7/20/02 13:14:00 7/20/02 13:19:00	10.41 10.41	12.56 12.76	10.04 10.04	0.66	6.9	14.4	5.17	ŏ
7/20/02 13:24:00	10.4	13.45	10.04	0.65	6.91	14.42	5.19	0
7/20/02 13:29:00	10.41	12.69	10.04	0.65	6.91	14.41	5.2	0
7/20/02 13:34:00	10.41	12.8	10.04	0.65	6.9	14.41	5.22	0
7/20/02 13:39:00	10.4	13.08	10.04	0.64	6.9	14.41	5.23	0
7/20/02 13:44:00	10.4	13.54	10.04	0.66	6.9	14.42	5.23 5.24	0 0
7/20/02 13:49:00	10.4	12.04	10.03	0.64	6.9 6,9	14.39 14.41	5.24	0
7/20/02 13:54:00	10.41 10.4	12.34 11.67	10.04 10.04	0.64 0.66	6.9	14.39	5.23	ŏ
7/20/02 13:59:00 7/20/02 14:04:00	10.4	11.85	10.04	0.65	6.9	14.38	5.14	ō
7/20/02 14:09:00	10.4	12.11	10.04	0.66	6.9	14.39	5.04	0
7/20/02 14:14:00	10.41	12.5	10.04	0.64	6.9	14.4	4.97	0
7/20/02 14:19:00	10.41	12.19	10.03	0.63	6.9	14.39	4.92	0
7/20/02 14:24:00	10.4	11.54	10.03	0.66	6.9	14.39	4.91	0
7/20/02 14:29:00	10.4	11.76	10.03	0.66	6.9	14.39	4.9	0 0
7/20/02 14:34:00	10.4	12.67	10.03	0.65	6.9 6,9	14.38 14.39	4.93 4.89	0
7/20/02 14:39:00	10.4 10.4	12.71 12.56	10.03 10.03	0.64 0.65	6.9	14.39	4.87	ö
7/20/02 14:44:00 7/20/02 14:49:00	10.4	12.00	10.03	0.65	6.9	14.38	4.92	ŏ
7/20/02 14:54:00	10.4	11.63	10.03	0.66	6.9	14,39	4.97	0
7/20/02 14:59:00	10.4	12.86	10.03	0.66	6.9	14.4	4.94	0
7/20/02 15:04:00	10.4	12.19	10.03	0.64	6.9	14.39	4.93	0
7/20/02 15:09:00	10.4	12.37	10.03	0.65	6.9	14.4	4.88	0
7/20/02 15:14:00	10.4	12.58	10.03	0.64	6.9	14.4	4.89 4.96	0 0
7/20/02 15:19:00	10.4	11.67	10.03	0.63 0.64	6,9 6.9	14.38 14.39	4.96 5.06	0
7/20/02 15:24:00 7/20/02 15:29:00	10.4 10.4	12.56 11.8	10.04 10.04	0.65	6.9	14.39	5.1	õ
7/20/02 15:34:00	10.4	11.91	10.04	0.65	6.9	14.39	5.13	0
7/20/02 15:39:00	10.4	11.91	10.03	0.64	6.9	14.38	5.04	0
7/20/02 15:44:00	10.4	12.93	10.03	0.64	6.9	14,39	5.09	0
7/20/02 15:49:00	10.4	12.24	10.03	0.64	6.9	14.38	5.13	0
7/20/02 15:54:00	10.4	11.98	10.03	0.63	6.9	14.39	5.16	0
7/20/02 15:59:00	10.4	12.3	10.03	0.63	6.9	14.38	5.18 5.2	0 0
7/20/02 16:04:00	10.4	11.72 14.21	10.03 10.04	0.62 0.66	6.9 6.9	14.4 14.51	5.19	0
7/20/02 16:09:00 7/20/02 16:14:00	10.4 10.4	13.19	10.04	0.64	6.9	14.41	5.22	õ
7/20/02 16:19:00	10.4	12.54	10.03	0.65	6.9	14.39	5.24	Ó
7/20/02 16:24:00	10.4	12.82	10.03	0.63	6.9	14.4	5.24	0
7/20/02 16:29:00	10.4	12.37	10.03	0.63	6.9	14.4	5.26	0
7/20/02 16:34:00	10.4	12.99	10.03	0.64	6,89	14.4	5.27	0
7/20/02 16:39:00	10.4	12.47	10.03	0.63	6.9	14.4	5.27	0
7/20/02 16:44:00	10.4	12.47	10.03	0.64	6.9 6.9	14.38 14.4	5.28 5.28	0 0
7/20/02 16:49:00	10.4 10.4	12.69 13.02	10.03 10.03	0.63 0.63	6.9	14.4	5.3	ŏ
7/20/02 16:54:00 7/20/02 16:59:00	10.4	13.19	10.03	0.64	6.9	14.41	5.3	ō
7/20/02 17:04:00	10.4	12.95	10.03	0.65	6.9	14.4	5,31	0
7/20/02 17:09:00	10.4	12.45	10.03	0.64	6.9	14.39	5.32	0
7/20/02 17:14:00	10.4	12.11	10.03	0.63	6.9	14.41	5.32	0
7/20/02 17:19:00	10.4	12.8	10.03	0.63	6.9	14.4	5.29	0
7/20/02 17:24:00	10.4	13.12	10.03	0.63	6.9	14.41	5.26	0
7/20/02 17:29:00	10.4	13.41	10.03	0.64	6.9 6.9	14.41 14.41	5.26 5.28	0 0
7/20/02 17:34:00 7/20/02 17:39:00	10.4 10.4	13.21 12.82	10.03 10.03	0.64 0.64	6.9	14.41	5.31	0 0
7/20/02 17:39:00	10.4	12.52	10.03	0.64	6.9	14.4	5.32	õ
7/20/02 17:49:00	10.55	13.49	10.03	0.64	6.89	14.41	5.33	Ō
7/20/02 17:54:00	10.4	12.6	10.03	0.63	6.89	14.4	5.31	0
7/20/02 17:59:00	10.4	12.6	10.03	0.63	6.9	14.4	5.31	0
7/20/02 18:04:00	10.4	12.89	10.03	0.64	6.9	14.42	5.31	0
7/20/02 18:09:00	10.39	12.8	10.03	0.64	6.9	14.4	5.3	0
7/20/02 18:14:00	10.39	13.21	10.03	0.64	6.9	14.41	5.3	0
7/20/02 18:19:00	10.4	13.28	10.03	0.63	6.9 6 9	14.41 14 4	5.3 5.3	0
7/20/02 18:24:00	10.4	13.04 13.19	10.03 10.03	0.63 0.64	6.9 6.89	14.4 14.41	5.31 5.31	0
7/20/02 18:29:00 7/20/02 18:34:00	10.4 10.4	12.71	10.03	0,63	6.9	14.4	5.32	ő
1120102 10.04.00	1017						-	-

N:\HYDRO\NAPLES\GGATE 99.0010.007\APT ReportAppendices\Hydrographs\GG3APTrainfall.xis / GG3APTrainfall.xis / GG3722

1

.

ſ

	_					-		
Date	mw3a	mw3b	mw3c	mw3d	mw3e	mw3f	canal rain	
7/20/02 18:39:00 7/20/02 18:44:00	10.4 10.4	13.15 12.41	10.03 10.03	0.64 0.63	6.9 6.89	14.41 14.41	5.34 5.36	0 0
7/20/02 18:49:00	10.39	13.3	10.03	0.63	6.89	14.41	5.37	ŏ
7/20/02 18:54:00	10.39	13.54	10.03	0.63	6.89	14.4	5.38	Ō
7/20/02 18:59:00	10.39	13.34	10.03	0.64	6.89	14.41	5.38	0
7/20/02 19:04:00	10.39	13.23	10.03	0.64	6.89	14.4	5.39	0
7/20/02 19:09:00	10.4	12.34	10.03	0.63	6,89	14.4	5.4	0
7/20/02 19:14:00	10.39	12.47	10.02	0.63	6.89 6.89	14.38 14.39	5.42 5.42	0 0
7/20/02 19:19:00 7/20/02 19:24:00	10.39 10.39	13.06 12.28	10.03 10.03	0.63 0.62	6.89	14.39	5.42 5.44	0
7/20/02 19:29:00	10.39	13.12	10.03	0.63	6.89	14.39	5.44	ŏ
7/20/02 19:34:00	10.39	13.08	10.03	0.64	6.89	14.39	5.45	Ō
7/20/02 19:39:00	10.39	12.8	10.03	0.64	6.88	14.38	5.46	0
7/20/02 19:44:00	10.39	13.36	10.02	0,64	6.88	14.4	5.46	0
7/20/02 19:49:00	10.39	12.76	10.02	0.64	6.88	14.39	5.47	0
7/20/02 19:54:00	10.38 10.39	12.28	10.02 10.02	0.63 0.63	6.89 6.89	14.39 14.38	5.47 5.48	0 0
7/20/02 19:59:00 7/20/02 20:04:00	10.39	12.3 12.24	10.02	0.63	6.89	14.39	5.48	ō
7/20/02 20:09:00	10.38	13.58	10.02	0.64	6.89	14.4	5.48	ŏ
7/20/02 20:14:00	10.38	13.6	10.02	0.64	6.89	14.41	5.49	Ō
7/20/02 20:19:00	10.39	13.02	10.02	0.64	6.89	14.4	5.5	0
7/20/02 20:24:00	10.38	12.28	10.02	0.64	6.88	14.4	5.5	0
7/20/02 20:29:00	10.38	13.28	10.02	0.63	6.88	14.39	5.52	0
7/20/02 20:34:00	10.38	13.47	10.02	0.63	6.88	14.38	5.53	0
7/20/02 20:39:00	10.38	13.54 12.95	10.02 10.02	0.65 0.63	6.88 6.88	14.39 14.38	5.52 5.53	0 0
7/20/02 20:44:00 7/20/02 20:49:00	10,38 10.38	12.95	10.02	0.65	6.88	14.38	5.53	ŏ
7/20/02 20:54:00	10.38	12.86	10.02	0.65	6.88	14.38	5.53	ŏ
7/20/02 20:59:00	10,38	12.56	10.02	0.64	6.88	14.38	5.54	0
7/20/02 21:04:00	10.38	12.06	10.02	0.63	6.88	14.39	5.54	0
7/20/02 21:09:00	10.38	13.36	10.02	0.64	6.88	14.39	5.55	0
7/20/02 21:14:00	10.38	13.51	10.02	0.64	6.88	14.39	5.54	0
7/20/02 21:19:00	10.38	13,36	10.02	0.64	6.88	14,39 14.38	5.55 5.55	0 0
7/20/02 21:24:00 7/20/02 21:29:00	10,37 10.37	12.21 13.49	10.02 10.01	0.63 0.64	6.88 6.88	14.30	5.55 5.55	0
7/20/02 21:34:00	10.37	13.23	10.02	0.64	6.88	14.39	5.57	ŏ
7/20/02 21:39:00	10.37	13,43	10.02	0.64	6.87	14,39	5.57	õ
7/20/02 21:44:00	10,38	13.49	10.01	0.63	6.88	14.38	5.57	0
7/20/02 21:49:00	10.37	13.02	10.01	0,63	6.88	14.39	5.57	0
7/20/02 21:54:00	10.37	12.54	10.01	0.63	6.87	14.38	5.57	0
7/20/02 21:59:00	10.37	12.39	10.01	0.63	6.87	14.37	5.57	0
7/20/02 22:04:00 7/20/02 22:09:00	10.37 10.37	12.71 12.17	10.01 10.01	0.64 0.63	6.87 6.88	14.39 14.38	5.58 5.58	0 0
7/20/02 22:09:00	10.37	12.47	10.01	0.64	6.88	14.38	5.59	ŏ
7/20/02 22:19:00	10.37	13,49	10.01	0.64	6.87	14.39	5.58	ō
7/20/02 22:24:00	10.37	13.08	10.01	0.65	6.87	14.37	5.59	0
7/20/02 22:29:00	10.37	13.36	10.01	0.64	6.87	14.38	5.59	0
7/20/02 22:34:00	10.37	13.15	10.01	0.64	6.87	14.38	5.6	0
7/20/02 22:39:00	10.37	13.04	10.01	0.64	6.87 6.87	14.38 14.38	5.61	0 0
7/20/02 22:44:00 7/20/02 22:49:00	10.37 10.37	13.36 12.19	10.01 10.01	0.64 0.63	6.87	14.30	5.61 5.62	0
7/20/02 22:54:00	10.37	12.04	10.01	0.63	6.87	14.38	5.61	ŏ
7/20/02 22:59:00	10.37	12.45	10	0.64	6.87	14.38	5.61	ō
7/20/02 23:04:00	10.37	12.54	10.01	0.63	6.87	14.38	5.61	0
7/20/02 23:09:00	10.37	12.97	10.01	0.64	6.87	14.37	5.61	0
7/20/02 23:14:00	10.37	12.97	10.01	0.64	6.87	14.38	5.61	0
7/20/02 23:19:00	10.37	12.39	10.01	0.63	6.87	14.38	5.62	0
7/20/02 23:24:00 7/20/02 23:29:00	10.37 10.36	13.36 13.17	10.01 10.01	0.64 0.63	6.87 6.87	14.38 14.37	5.62 5.61	0 0
7/20/02 23:29:00	10.36	12.95	10.01	0.64	6.87	14.38	5.61	0 0
7/20/02 23:39:00	10.37	12.67	10	0.63	6.87	14.36	5.61	Õ
7/20/02 23:44:00	10.37	12.45	10.01	0.63	6.87	14,38	5.61	0
7/20/02 23:49:00	10.37	13.15	10.01	0.64	6.87	14.38	5.61	0
7/20/02 23:54:00	10.37	13.08	10	0.64	6.87	14.37	5.61	0
7/20/02 23:59:00	10.37	12.28	10	0.64	6.87	14.38	5.61	0
7/21/02 0:04:00	10.37	13.02 13.12	10.01	0.64	6.87 6.87	14.39 14.39	5.6 5.6	0
7/21/02 0:09:00 7/21/02 0:14:00	10.37 10.37	13.12 12.97	10.01 10.01	0.63 0.63	6.87 6.87	14.39 14.38	5.6 5.6	0 0
7/21/02 0:14:00	10.37	13.23	10.01	0.64	6.87	14.38	5.61	ő
7/21/02 0:24:00	10.37	12.86	10	0.64	6.87	14.38	5.62	õ
7/21/02 0:29:00	10.37	12.8	10.01	0.63	6.87	14.37	5.6	õ
7/21/02 0:34:00	10.37	13.19	10	0.64	6.87	14.38	5.6	0
7/21/02 0:39:00	10.37	12.06	10	0.63	6.87	14.38	5.59	0
7/21/02 0:44:00	10.37	12.32	10	0.63	6.87	14.38	5,59	0

.

¢

ł

.

Page 34

Date	mw3a	mw3b	mw3c	mw3d	mw3e	mw3f	canal rain	gauge 0
7/21/02 0:49:00	10.37	13.12	10 10	0.64 0.62	6.87 6.87	14.38 14.37	5.59 5.59	Ŭ
7/21/02 0:54:00 7/21/02 0:59:00	10.37 10.37	12.13 13.32	10,01	0.62	6.87	14.38	5.6	ŏ
7/21/02 1:04:00	.10.37	13.32	10.01	0.64	6.87	14.38	5.6	ŏ
7/21/02 1:09:00	10.37	13.19	10	0.64	6.87	14.39	5.59	0
7/21/02 1:14:00	10.37	12.86	10	0,63	6.87	14.38	5.6	0
7/21/02 1:19:00	10.37	12.97	10	0.63	6.87	14.38	5.6	0
7/21/02 1:24:00	10.37	13.3	10	0.64	6.87	14.39	5.59	0
7/21/02 1:29:00	10.37	12.76	10	0.63	6.87	14.38	5.59	0
7/21/02 1:34:00	10.37	12.13	10	0.63	6.87	14.38	5.6	0
7/21/02 1:39:00	10.37	12.67	10	0.63	6.87	14.37	5.6	0
7/21/02 1:44:00	10.37	12.21	10	0.63	6.87	14.38	5.6	0
7/21/02 1:49:00	10.37	12.39	10	0.64	6.87	14.37	5.6	0 0
7/21/02 1:54:00	10.37	13.08	10	0.63	6.87 6.87	14.38 14.38	5.6 5.6	0
7/21/02 1:59:00	10.37	12.93 12.8	10 10	0.63 0.62	6.87	14.38	5.6	ő
7/21/02 2:04:00 7/21/02 2:09:00	10.37 10.37	12.69	10	0.64	6.87	14.38	5.6	õ
7/21/02 2:14:00	10.37	12.05	10	0.63	6.87	14.38	5.59	ō
7/21/02 2:19:00	10.37	12.58	10	0.63	6.87	14.38	5.59	Ō
7/21/02 2:24:00	10.37	12.47	10	0.63	6,87	14.37	5.59	0
7/21/02 2:29:00	10,37	12.99	10	0.63	6.87	14.4	5.59	0
7/21/02 2:34:00	10.37	12.15	10	0.63	6.88	14.4	5.59	0
7/21/02 2:39:00	10.37	12.43	10	0.62	6.87	14.38	5.59	0
7/21/02 2:44:00	10.37	10.87	10	0.61	6.87	14.38	5.59	0
7/21/02 2:49:00	10.37	12.26	10	0.62	6.88	14.36	5,58	0
7/21/02 2:54:00	10.37	12.69	10	0.63	6.87	14.38	5.69	0
7/21/02 2:59:00	10.37	11.82	10	0.62	6.87	14.37	5.58	0
7/21/02 3:04:00	10.37	12.15	10	0.62	6.87 6.87	14.38 14.38	5.58 5.58	ŏ
7/21/02 3:09:00	10.37	12.78	10 10	0.63 0.62	6.87	14.30	5.58	ŏ
7/21/02 3:14:00 7/21/02 3:19:00	10,37 10.36	11.87 12.15	10	0.62	6,87	14.38	5.57	ŏ
7/21/02 3:24:00	10.37	12.69	10	0.63	6.87	14.38	5.58	ō
7/21/02 3:29:00	10.37	12.13	10	0.63	6.87	14.38	5.58	0
7/21/02 3:34.00	10.36	12.24	10	0,63	6.87	14.38	5,58	0
7/21/02 3:39:00	10.36	12.17	10	0.63	6.87	14.38	5.57	0
7/21/02 3:44:00	10.37	12.39	9.99	0.63	6.87	14.37	5.58	0
7/21/02 3:49:00	10.37	11.82	10	0.62	6.87	14.38	5.58	0
7/21/02 3:54:00	10.36	12.86	10	0.63	6.88	14.38	5.58	0
7/21/02 3:59:00	10.37	12.73	10	0.63	6.88	14.4	5.57	0
7/21/02 4:04:00	10.37	12.93	10	0.63	6.87	14.39	5.57	0 0
7/21/02 4:09:00	10.36	12.69	10	0.63	6.88 6.88	14.4 14.39	5,57 5,57	0
7/21/02 4:14:00	10.37 10.37	12.93 11.85	10 10	0.63 0.63	6.87	14.38	5.58	ŏ
7/21/02 4:19:00 7/21/02 4:24:00	10.37	13.06	10	0.63	6.87	14.39	5.58	õ
7/21/02 4:29:00	10.37	12.82	10	0.63	6.87	14.4	5.57	õ
7/21/02 4:34:00	10.37	12.73	10	0.62	6.88	14.38	5.57	0
7/21/02 4:39:00	10.37	12.54	10	0,63	6.88	14.39	5.57	0
7/21/02 4:44:00	10.37	11. 9 5	10	0.62	6.88	14.37	5.57	0
7/21/02 4:49:00	10.37	13.23	10	0,63	6.88	14.39	5.57	0
7/21/02 4:54:00	10.37	12.32	10	0.61	6.88	14.38	5.57	0
7/21/02 4:59:00	10.37	12.02	10	0.62	6.88	14.38	5.57	0
7/21/02 5:04:00	10.37	12.71	10	0.63	6.88	14.39	5.57	0 0
7/21/02 5:09:00	10.37	12.89	10	0.63	6.88 6.88	14.39 14.4	5.57 5.57	0
7/21/02 5:14:00	10.37	12.37 12.54	10 10	0,62 0.61	6.88	14.38	5.57	ŏ
7/21/02 5:19:00 7/21/02 5:24:00	10.37 10.37	13.1	10	0.62	6.88	14.39	5.57	ō
7/21/02 5:29:00	10.37	12.19	10	0.62	6.88	14.38	5.58	Ō
7/21/02 5:34:00	10,37	12.11	10	0.62	6.88	14.38	5,58	0
7/21/02 5:39:00	10.37	13.02	10	0.64	6.88	14.39	5.58	0
7/21/02 5:44:00	10.37	12.93	10	0.63	6.87	14.38	5.58	0
7/21/02 5:49:00	10.37	12.19	10	0.62	6.87	14.38	5.58	0
7/21/02 5:54:00	10.37	13.32	10	0.63	6.87	14.39	5.58	0
7/21/02 5:59:00	10.37	11.95	9,99	0.62	6.87	14.37	5.59	0
7/21/02 6:04:00	10.36	12.56	10	0.62	6.87	14.37	5.59	0
7/21/02 6:09:00	10.36	13.51	10	0.64	6.87 6.87	14.39 14.39	5.59	0
7/21/02 6:14:00	10.37	12.95	10	0.62		14.38 14.36	5,59 5.6	0 0
7/21/02 6:19:00	10.36	11.93	10 9.99	0.62 0.62	6.87 6.87	14.36 14.37	5.6	0
7/21/02 6:24:00 7/21/02 6:29:00	10.36 10.36	12.95 12.02	9.99	0.62	6.87	14.37	5.6	0
7/21/02 6:29:00	10.36	13.36	9.99 10	0.62	6.87	14.38	5.6	ō
7/21/02 6:39:00	10.36	13.49	9.99	0.64	6.87	14.39	5.6	õ
7/21/02 6:44:00	10.36	12.99	9.99	0,62	6.87	14.37	5.6	õ
7/21/02 6:49:00	10.36	12.89	9.99	0.63	6.87	14.38	5.6	0
7/21/02 6:54:00	10,36	13.19	10	0.63	6.87	14.39	5.6	0

Page 35

Date	mwЗа	mw3b	mw3c	mw3d	mw3e	mw3f	canal vain 5.6	gauge 0
7/21/02 6:59:00	10.36	12.73	9,99	0.61 0.62	6.87 6.87	14.37 14.38	5.6	0
7/21/02 7:04:00 7/21/02 7:09:00	10.36 10.36	12.43 12.3	9.99 9.99	0.62	6.86	14.36	5.6	õ
7/21/02 7:14:00	10.36	13.41	9,99	0.63	6.87	14.38	5.61	0
7/21/02 7:19:00	10.36	12.19	9.99	0.62	6.86	14.36	5.6	0
7/21/02 7:24:00	10.36	13.56	9.99	0.63	6.86	14,38	5.6	0
7/21/02 7:29:00	10.36	12.15	9.99	0.62	6.86	14.36	5.6	0
7/21/02 7:34:00	10.36	12.63	9,99	0.62	6.86	14.37	5.6 5.6	0 0
7/21/02 7:39:00	10.35	12.06	9.99	0.62	6.86 6.86	14.38 14.38	5.59	0
7/21/02 7:44:00	10.35 10.35	13.25 12.91	9.99 9.99	0.63 0.63	6.85	14.38	5.59	ŏ
7/21/02 7:49:00 7/21/02 7:54:00	10.35	12.34	9.99	0.62	6,86	14.36	5.58	0
7/21/02 7:59:00	10.35	13.15	9,99	0.63	6.86	14.37	5.57	0
7/21/02 8:04:00	10.35	12.13	9.99	0.62	6.85	14.35	5.57	0
7/21/02 8:09:00	10.35	13.54	9,99	0.62	6.85	14.38	5.56	0
7/21/02 8:14:00	10.35	12.84	9.99	0.62	6.86	14.38	5.55	0
7/21/02 8:19:00	10.35	13.15	9.99	0.63	6.85	14.37	5.54 5.54	0 0
7/21/02 8:24:00	10.35	12.54	9,99	0.63	6.85 6.85	14.38 14.37	5.53	0
7/21/02 8:29:00	10.35 10.35	13.54 12.69	9.99 9.99	0.62 0.62	6.85	14.35	5.52	õ
7/21/02 8:34:00 7/21/02 8:39:00	10.35	13.17	9.99	0.63	6.85	14.36	5.51	Ō
7/21/02 8:44:00	10,35	12.99	9.99	0.63	6.85	14.38	5.5	0
7/21/02 8:49:00	10.35	12.24	9,99	0.62	6.85	14.35	5.49	0
7/21/02 8:54:00	10.34	12.43	9.99	0.62	6.85	14.36	5.48	0
7/21/02 8:59:00	10.35	12.6	9.99	0.62	6.85	14.35	5.47	0
7/21/02 9:04:00	10.35	13.36	9.99	0.63	6.85	14.38	5.46 5.45	0 0
7/21/02 9:09:00	10.35	13.17	9.99	0.63 0.62	6.85 6.85	14.38 14.35	5.45	0
7/21/02 9:14:00	10.34 10.34	12.19 12.54	9.98 9.99	0.62	6.85	14.34	5.42	ŏ
7/21/02 9:19:00 7/21/02 9:24:00	10.34	13.21	9.98	0.63	6.84	14.36	5.42	Ū.
7/21/02 9:29:00	10.34	13.71	9.99	0.63	6.85	14.38	5.42	0
7/21/02 9:34:00	10.34	13.02	9,98	0.63	6.84	14.38	5.4	0
7/21/02 9:39:00	10.34	12.67	9.98	0.63	6.85	14.35	5.37	0
7/21/02 9:44:00	10.34	13.41	9.98	0.63	6.85	14.37	5.35	0
7/21/02 9:49:00	10.34	12.28	9.98	0.62	6.84	14.34 14.35	5.33 5.32	0 0
7/21/02 9:54:00	10.34	12.73 13.8	9,98 9,98	0.62 0.63	6.84 6.84	14.35	5.3	ŏ
7/21/02 9:59:00 7/21/02 10:04:00	10.34 10.34	13.02	9.90	0.64	6.85	14.37	5.29	ō
7/21/02 10:09:00	10.34	13.08	9,98	0.62	6.85	14.37	5.28	0
7/21/02 10:14:00	10.34	13.54	9.98	0.63	6.85	14.38	5.26	0
7/21/02 10:19:00	10.34	13.3	9,98	0.64	6.84	14.37	5.24	0
7/21/02 10:24:00	10.34	12.84	9,98	0.62	6.84	14.36	5.22	0
7/21/02 10:29:00	10.34	13.64	9.98	0.63	6.84	14.38	5.2 5.19	0
7/21/02 10:34:00	10.34	13.56	9.98	0.64	6.84 6.84	14.37 14.37	5.19 5.18	0
7/21/02 10:39:00	10.34 10.34	12.3 13.58	9.98 9,98	0.62 0.63	6.84	14.37	5.17	õ
7/21/02 10:44:00 7/21/02 10:49:00	10.34	13.8	9.98	0.63	6.84	14.38	5.15	ō
7/21/02 10:54:00	10.34	12.71	9,98	0.63	6.84	14.36	5.13	0
7/21/02 10:59:00	10.34	13.1	9,98	0,63	6.84	14.35	5.12	0
7/21/02 11:04:00	10.34	12.43	9.98	0.62	6.84	14.35	5.11	0
7/21/02 11:09:00	10.34	13.08	9,98	0.63	6.84	14.36	5.1	0
7/21/02 11:14:00	10.34	13.75	9,98	0.63	6.84	14.37	5,09	0 0
7/21/02 11:19:00	10.34	13.45	9.98	0.63	6.84 6.84	14.37 14.36	5.08 5.06	0
7/21/02 11:24:00	10.34 10.34	13.82 12.37	9,98 9,98	0.64 0.63	6.84	14.35	5.04	ŏ
7/21/02 11:29:00 7/21/02 11:34:00	10.34	12.78	9,98	0.62	6.84	14.36	5.02	Ō
7/21/02 11:39:00	10.34	13.21	9.98	0.63	6.84	14.33	5.02	0
7/21/02 11:44:00	10.34	13.1	9.98	0.63	6.84	14.36	5	0
7/21/02 11:49:00	10.34	13.73	9.98	0.64	6.84	14.37	4.99	0
7/21/02 11:54:00	10.34	12.45	9.98	0.62	6.84	14.34	4.98	0
7/21/02 11:59:00	10.34	13.45	9.98	0.64	6.84	14.36	4.95	0
7/21/02 12:04:00	10.34	12.71	9.98	0.63	6.83 6.83	14.36 14.34	4.97 4.93	0 0
7/21/02 12:09:00	10.34	12.65 13.69	9,98 9,98	0.63 0.63	6.84	14.34	4.92	Ő
7/21/02 12:14:00 7/21/02 12:19:00	10.34 10.34	13.69	9.98	0.63	6.84	14.36	5.01	õ
7/21/02 12:24:00	10.34	13.06	9.98	0.63	6.84	14.35	4.99	0
7/21/02 12:29:00	10.34	13.9	9.98	0.64	6.84	14.37	4.9	0
7/21/02 12:34:00	10.34	12.58	9.98	0.63	6.84	14.36	4.95	0
7/21/02 12:39:00	10.34	12.95	9.98	0.62	6.84	14.35	4.94	0
7/21/02 12:44:00	10.34	13.62	9.98	0.64	6.84	14.36	4.92	0
7/21/02 12:49:00	10.34	14.03	9.98 9.98	0.63 0.62	6.84 6.84	14.38 14.38	4,93 5.01	0 0
7/21/02 12:54:00	10.34	13.49 13.88	9,98 9,98	0.62	6.84	14.38	5.01	0
7/21/02 12:59:00 7/21/02 13:04:00	10.34 10.34	13.66	9,98	0.63	6,84	14.36	5.02	Ő
1/21/02 10.04.00	10.04	1.00.00	2,22					

N:\HYDRO\NAPLES\GGATE 99.0010.007\APT Report\Appendices\Hydrographs\GG3APTrainfall.xls / GG3APTrainfall.xls / GG3722

i.

Date	mw3a	mw3b	mw3c	mw3d	mw3e	mw3f	canal iai n	gauge
7/21/02 13:09:00	10.34	13.1	9.98	0.62	6.84	14.37	5,03	0
7/21/02 13:14:00	10.34	12.56	9.98	0.62	6.84	14.36	5.05	0
7/21/02 13:19:00	10.34	13.64	9.98	0.62	6.84	14.37	5.05	0
7/21/02 13:24:00	10.34	12.41	9.98	0.62	6.84	14.37	4,99	0
7/21/02 13:29:00	10.34	12.8	9.98	0.62	6,84	14.35	4.88	0 0
7/21/02 13:34:00 7/21/02 13:39:00	10.34	13.51	9.98	0.62 0.62	6.84 6.84	14.37 14.37	4.86 4.94	0
7/21/02 13:39:00	10.34 10.34	12.6 13.47	9.98 9.98	0.62	6.84	14.37	4.94	0
7/21/02 13:44:00	10.34	16.68	9.98 9.98	0.68	6,84	14.43	4.98	Ő
7/21/02 13:54:00	10.34	12.26	9.98 9.98	0.62	6.84	14.32	5.06	ŏ
7/21/02 13:59:00	10.34	11.22	9.98	0.62	6.84	14.33	5.12	ō
7/21/02 14:04:00	10.34	12.24	9.98	0.62	6.84	14.33	5.15	0
7/21/02 14:09:00	10.34	12.39	9.98	0.62	6.83	14.3	5.18	0
7/21/02 14:14:00	10.34	12.39	9.98	0.62	6.83	14.33	5.22	0
7/21/02 14:19:00	10.33	12,5	9.98	0.62	6.83	14.32	5.23	0
7/21/02 14:24:00	10.33	11.48	9.98	0.61	6.83	14.28	5.26	0
7/21/02 14:29:00	10.33	11.87	9.98	0.62	6.83	14.3	5.31	0
7/21/02 14:34:00	10.33	12.47	9.97	0.62	6.83	14.32	5.33	0
7/21/02 14:39:00	10.33	12.43	9.98	0.62	6.83	14.33	5.35	0
7/21/02 14:44:00	10.33	11.72	9.97	0.63	6.83	14.33	5.37	0
7/21/02 14:49:00	10.33	12.11	9.97	0.62	6.83	14.32	5.37	0
7/21/02 14:54:00	10.33	12.39	9.97	0.62	6.83	14.33	5.35	0 0
7/21/02 14:59:00	10.33	11.76	9.97	0.62 0.62	6.83 6.83	14.32 14.34	5.36 5.37	0
7/21/02 15:04:00	10.33 10.33	12.5 12.63	9.97 9.97	0.62	6.83	14.34	5.37	. 0
7/21/02 15:09:00 7/21/02 15:14:00	10.33	12.03	9.97	0.62	6.83	14.33	5.38	0
7/21/02 15:19:00	10.33	12.34	9.97	0.63	6.83	14.34	5.38	ŏ
7/21/02 15:24:00	10.33	13.04	9.97	0.62	6.83	14.34	5.37	ŏ
7/21/02 15:29:00	10.33	11.69	9.97	0.61	6.83	14.32	5.35	õ
7/21/02 15:34:00	10.33	12.13	9.97	0.63	6.84	14.35	5.34	Ō
7/21/02 15:39:00	10.33	12.45	9,97	0.62	6.83	14.33	5,33	0
7/21/02 15:44:00	10,33	12.86	9.97	0.62	6.83	14.35	5.3	0
7/21/02 15:49:00	10.33	11.76	9.97	0.62	6.83	14.35	5.26	0
7/21/02 15:54:00	10.33	12.91	9. 9 7	0.63	6.84	14.35	5.21	0
7/21/02 15:59:00	10.33	12.73	9.97	0.63	6.84	14.36	5.15	0
7/21/02 16:04:00	10.33	12.37	9.97	0.62	6.84	14.33	5.11	0
7/21/02 16:09:00	10.33	11.89	9.97	0.62	6.84	14.34	5.07	0
7/21/02 16:14:00	10.33	13.06	9.97	0.62	6.83	14.34	5.04	0
7/21/02 16:19:00	10.33	11.91	9,97	0.63	6.83	14.32	5.01	0
7/21/02 16:24:00	10.33	12.28	9.97	0.62	6.83	14.35 14.33	5.04 5	0 0
7/21/02 16:29:00 7/21/02 16:34:00	10.33 10.33	12.41 12.13	9.97 9.97	0.63 0.62	6.83 6.84	14.35	4.99	0
7/21/02 16:39:00	10.33	12.13	9.96	0.62	6.84	14.34	5.01	0 0
7/21/02 16:44:00	10.33	11.76	9.97	0.62	6.84	14.35	5.02	ŏ
7/21/02 16:49:00	10.33	13.3	9.97	0.63	6.84	14.35	5,02	1
7/21/02 16:54:00	10.33	13.04	9.97	0,63	6.84	14.35	5.04	Ó
7/21/02 16:59:00	10.33	11.82	9.97	0.63	6.83	14.34	5.02	0
7/21/02 17:04:00	10.32	12.5	9.97	0.63	6.83	14.33	5	0
7/21/02 17:09:00	10.33	12.11	9.97	0.63	6.83	14.33	5	0
7/21/02 17:14:00	10.32	12.17	9.97	0.62	6.83	14.32	5	0
7/21/02 17:19:00	10.32	11.91	9.96	0.63	6.83	14.32	5.02	0
7/21/02 17:24:00	10.32	11.74	9.96	0.62	6.83	14.3	5.04	0
7/21/02 17:29:00	10.32	11.52	9.97	0.62	6.83	14.3	5.06	0
7/21/02 17:34:00	10.32	11.82	9.97	0.61	6.83	14.3	5.11	0
7/21/02 17:39:00	10.32	11.39	9.96 9.96	0.62 0.63	6.83 6.83	14.3 14.33	5.15 5.17	0 0
7/21/02 17:44:00 7/21/02 17:49:00	10.32 10.32	12.37 11.5	9.96	0.62	6.82	14.33	5.2	0
7/21/02 17:54:00	10.32	12.26	9.96	0.63	6.83	14.33	5.22	ő
7/21/02 17:59:00	10.32	11.61	9,96	0.62	6.82	14.3	5,22	õ
7/21/02 18:04:00	10.31	11.52	9.96	0,62	6.82	14.3	5.26	ō
7/21/02 18:09:00	10.32	12.8	9.96	0.62	6.81	14.32	5.28	Ō
7/21/02 18:14:00	10.31	12.73	9.96	0.62	6.81	14.3	5.3	Ō
7/21/02 18:19:00	10.31	12.41	9,95	0.62	6.81	14.32	5.3	0
7/21/02 18:24:00	10.31	11.65	9.96	0.63	6.81	14.29	5.31	Ō
7/21/02 18:29:00	10.31	12.6	9.95	0.63	6.81	14.32	5.33	0
7/21/02 18:34:00	10.31	12.08	9.95	0.62	6.81	14.32	5.33	0
7/21/02 18:39:00	10.31	12.43	9.95	0.62	6.81	14.3	5.36	0
7/21/02 18:44:00	10.31	12,91	9.95	0.64	6.8	14.28	5.41	0
7/21/02 18:49:00	10.31	12.56	9.95	0.62	6.8	14.28	5.45	0
7/21/02 18:54:00	10.31	11.8	9,95	0.62	6.8	14.28	5.47	0
7/21/02 18:59:00	10.3	12.21	9.95	0,63	6.8	14.28	5,49	0
7/21/02 19:04:00	10.3	12.45	9.95	0.61	6.8 6.70	14.28	5.52	1
7/21/02 19:09:00	10.3	11.56 12.56	9.95	0.61	6.79	14.28	5.55 5.55	4 2
7/21/02 19:14:00	10.3	12.56	9.95	0.62	6.8	14.29	5.56	2

Date	mw3a	mw3b	mw3c	mw3d	mw3e	mw3f	canal lain	
7/21/02 19:19:00	10.29	12.6	9.94	0.62	6.8	14.29	5.55	1
7/21/02 19:24:00	10.3	12.3	9.95	0.62	6.8 6.8	14.28 14.29	5.56 5,57	0 1
7/21/02 19:29:00 7/21/02 19:34:00	10.29 10.29	12.41 12.13	9.94 9.94	0.63 0.62	6.8	14.23	5.59	ò
7/21/02 19:39:00	10.29	12.13	9,94	0.62	6.8	14.28	5.6	ŏ
7/21/02 19:44:00	10.29	12.54	9.94	0.62	6.8	14.28	5.6	Ō
7/21/02 19:49:00	10.29	12.89	9.94	0.63	6.8	14.29	5.61	0
7/21/02 19:54:00	10.29	12.56	9,94	0.62	6,79	14.26	5.62	0
7/21/02 19:59:00	10.29	12.71	9.94	0.62	6.79	14.29	5.61	0
7/21/02 20:04:00	10.2 9	12.43	9.94	0.63	6.8	14.28	5.61	0
7/21/02 20:09:00	10.29	12.99	9.94	0.62	6.8	14.28	5.6	0
7/21/02 20:14:00	10.29	12.41	9.94	0.62	6.79	14.28	5,6	0
7/21/02 20:19:00	10.29	12.73	9.94	0.63	6.8 · 6.8	14.29 14.3	5.61 5.61	0 0
7/21/02 20:24:00 7/21/02 20:29:00	10.29 10.29	12.37 12.73	9.94 9.93	0.62 0.63	6.8	14.33	5.6	ŏ
7/21/02 20:34:00	10.29	12.32	9.94	0.62	6.8	14.3	5.6	ō
7/21/02 20:39:00	10.29	12.58	9.94	0.62	6.8	14.3	5.59	Ó
7/21/02 20:44:00	10.29	12.15	9.93	0.62	6.8	14.29	5.6	0
7/21/02 20:49:00	10.29	12.37	9.93	0.63	6.8	14.3	5.6	0
7/21/02 20:54:00	10.29	12.21	9.94	0.62	6.8	14.3	5.6	0
7/21/02 20:59:00	10.29	12.32	9.93	0.62	6.8	14.3	5.6	0
7/21/02 21:04:00	10.29	12.47	9.93	0.62	6.8	14.3	5.6	0
7/21/02 21:09:00	10.29	11.8	9,93	0.62	6.8	14.3	5.6	0
7/21/02 21:14:00	10.3	11.67	9.93	0.62	6.8	14.3	5,59	0 0
7/21/02 21:19:00	10.29	12.47	9.93	0.62 0.62	6.8 6.8	14.3 14.29	5.6 5.6	Ö
7/21/02 21:24:00 7/21/02 21:29:00	10.29 10.29	12.69 12.45	9.93 9,93	0.62	6.8	14.25	5.6	Ö
7/21/02 21:34:00	10.29	11.67	9.93	0.62	6.8	14.29	5.6	ō
7/21/02 21:39:00	10.29	11.93	9,93	0.61	6.8	14.29	5.6	Ō
7/21/02 21:44:00	10.29	12.02	9.93	0,61	6.8	14.29	5.6	0
7/21/02 21:49:00	10.29	11.98	9,93	0.61	6.8	14,28	5.59	0
7/21/02 21:54:00	10.29	12.47	9.93	0.62	6.8	14.32	5,6	0
7/21/02 21:59:00	10.29	12.47	9.93	0.62	6.8	14.3	5.59	0
7/21/02 22:04:00	10.29	12.58	9.93	0.61	6.8	14.32	5.58	0
7/21/02 22:09:00	10.29	12.43	9.93	0.62	6.81	14.29	5.58	0 0
7/21/02 22:14:00	10.29 10.29	11.95 12.5	9.93 9.93	0.62 0.61	6.81 6.81	14.32 14.32	5.58 5.57	0
7/21/02 22:19:00 7/21/02 22:24:00	10.29	12.52	9.93	0.62	6.81	14.32	5.57	0
7/21/02 22:29:00	10.29	12.52	9,93	0.62	6.81	14.3	5.57	õ
7/21/02 22:34:00	10.29	11.65	9.93	0.61	6,81	14.3	5.56	Ō
7/21/02 22:39:00	10.3	12,56	9.93	0.62	6.81	14.32	5.57	0
7/21/02 22:44:00	10.29	12.63	9.93	0.62	6.81	14.3	5.57	0
7/21/02 22:49:00	10.3	12	9.93	0.62	6.81	14.33	5.57	0
7/21/02 22:54:00	10.29	11.87	9,93	0,62	6.81	14.3	5.57	0
7/21/02 22:59:00	10.29	12.56	9.93	0.62	6.81	14.3	5.57	0
7/21/02 23:04:00	10.29	12.08	9.93 9.93	0.62 0.61	6,8 6,8	14.3 14.29	5.57 5.5 7	0 0
7/21/02 23:09:00 7/21/02 23:14:00	10.29 10.29	12.34 12.58	9.93	0.62	6.8	14.29	5.57	0 0
7/21/02 23:14:00	10.29	12.21	9.93	0.61	6.8	14.3	5.57	õ
7/21/02 23:24:00	10.29	12.58	9.93	0.62	6.8	14.29	5.57	õ
7/21/02 23:29:00	10.29	12,17	9.93	0.61	6.8	14.29	5.57	0
7/21/02 23:34:00	10.29	11.65	9.93	0.62	6.8	14.3	5.56	0
7/21/02 23:39:00	10.29	12.06	9,93	0.61	6.8	14.3	5.56	0
7/21/02 23:44:00	10.29	12.24	9.93	0.62	6.8	14.32	5,55	0
7/21/02 23:49:00	10.29	12.28	9.93	0.62	6.8	14.3	5,56	0
7/21/02 23:54:00	10.29	12,26	9.93	0.61	6.8 6.8	14.3 14.3	5.57 5.56	0 0
7/21/02 23:59:00 7/22/02 0:04:00	10.29 10.29	12.3 12.76	9.93 9.93	0.62 0.62	6.8	14.3	5,55	0
7/22/02 0:04:00	10.29	12.78	9.93	0.63	6.8	14.3	5.55	ŏ
7/22/02 0:14:00	10.29	12.71	9.93	0.62	6.8	14.32	5.55	ō
7/22/02 0:19:00	10.29	12.47	9,93	0.62	6.8	14.3	5.54	0
7/22/02 0:24:00	10.29	11.87	9.93	0.62	6.8	14.29	5.54	0
7/22/02 0:29:00	10.29	11.59	9,93	0.61	6.8	14.29	5,55	0
7/22/02 0:34:00	10.29	12.34	9.93	0.62	6.8	14.32	5.54	0
7/22/02 0:39:00	10.29	11.37	9.93	0.61	6.8	14.29	5.54	0
7/22/02 0:44:00	10.29	11,93	9.93	0.61	6.8	14.29	5.54	0
7/22/02 0:49:00	10.29	12.5 12.04	9.93 9.93	0.61	6.8 6.8	14,29 14,28	5.53 5.54	0 0
7/22/02 0:54:00 7/22/02 0:59:00	10.29 10.29	12.04	9.93 9.93	0.61 0.61	6.8	14.20	5,54 5,54	0
7/22/02 1:04:00	10.29	12.73	9.93	0.62	6.8	14.32	5.53	ŏ
7/22/02 1:09:00	10.29	12.52	9.93	0.62	6.8	14.3	5.53	ŏ
7/22/02 1:14:00	10.29	12,13	9.93	0.61	6.8	14.3	5.54	ō
7/22/02 1:19:00	10.29	11.54	9.93	0.61	6.8	14.29	5.53	0
7/22/02 1:24:00	10.29	12.56	9.93	0.61	6.8	14,32	5.53	0

Date	mw3a	mw3b	mw3c	mw3d	mw3e	mw3f	canal tain	
7/22/02 1:29:00	10.29	11.93	9,93	0.61	6.8	14.29	5.53	0
7/22/02 1:34:00	10.29	11.56	9.93 9.93	0,61 0.61	6.8 6.8	14.3 14.3	5.53 5.53	0 0
7/22/02 1:39:00 7/22/02 1:44:00	10.29 10,29	12.34 12.3	9.93	0.62	6.8	14.29	5.53	ŏ
7/22/02 1:49:00	10.29	11.78	9.93	0.61	6.8	14.29	5.53	0
7/22/02 1:54:00	10.29	11.5	9.93	0.61	6.8	14.3	5.53	0
7/22/02 1:59:00	10.29	12.02	9.93	0.61	6.8	14.3	5.52	0
7/22/02 2:04:00	10.29	12.04	9,93	0.62	6.8	14.3	5.52	0
7/22/02 2:09:00	10.29	12.28	9,93	0.61	6.8	14.3	5.52	0 0
7/22/02 2:14:00	10.29	12.26	9.93 9.93	0.62 0.62	6.8 6.81	14.3 14.33	5.52 5.52	0
7/22/02 2:19:00 7/22/02 2:24:00	10.2 9 10.29	12.11 12.67	9.93	0.62	6.8	14.3	5.52	ŏ
7/22/02 2:29:00	10.29	12.52	9.93	0.61	6.81	14.3	5.52	Ō
7/22/02 2:34:00	10.29	12.41	9.93	0.62	6.8	14.29	5.52	0
7/22/02 2:39:00	10.29	11.54	9.93	0.61	6.81	14.29	5.52	0
7/22/02 2:44:00	10.29	12.45	9.93	0.62	6.8	14.29	5,52	0
7/22/02 2:49:00	10.29	11.89	9.93	0.61	6.8	14.29	5.53	0
7/22/02 2:54:00	10.29	11.65	9.93 9.93	0.62 0.62	6.8 6.8	14.28 14.29	5.52 5.52	0
7/22/02 2:59:00 7/22/02 3:04:00	10.2 9 10.29	11.54 12.02	9.93	0.62	6.8	14.3	5.53	ŏ
7/22/02 3:09:00	10.29	11.8	9.93	0.62	6.8	14.29	5.53	ō
7/22/02 3:14:00	10.29	11.63	9.92	0.61	6.8	14.28	5.53	0
7/22/02 3:19:00	10.29	12.17	9.92	0.61	6.8	14.29	5.53	. 0
7/22/02 3:24:00	10.29	12.3	9.93	0.62	6.8	14.3	5.53	0
7/22/02 3:29:00	10.28	12.34	9.92	0.62	6.8	14.28	5.53	0
7/22/02 3:34:00	10.29	12.5	9.93	0.62	6.8 6.8	14.29 14.28	5,53 5,53	0 0
7/22/02 3:39:00 7/22/02 3:44:00	10.28 10.28	11.93 11.48	9.92 9.92	0.61 0.61	6.8	14.29	5.53	ŏ
7/22/02 3:49:00	10.28	12.45	9.92	0.62	6.8	14.29	5.53	Õ
7/22/02 3:54:00	10.28	11.48	9,92	0.61	6.8	14.28	5.53	Ó
7/22/02 3:59:00	10.28	11.87	9.92	0.62	6.8	14.28	5.53	0
7/22/02 4:04:00	10.28	12.32	9.92	0.62	6.8	14.3	5.54	0
7/22/02 4:09:00	10.28	10.01	9.92	0.58	6.8	14.15	5.54	0
7/22/02 4:14:00	10.28	12.06	9,92	0.61	6.79	14.28 14.26	5.53 5.54	0 0
7/22/02 4:19:00	10.28 10.28	10.81 11.8	9.92 9.92	0.61 0.61	6.8 6.79	14.20	5.54	ŏ
7/22/02 4:24:00 7/22/02 4:29:00	10.28	11.65	9.92	0.61	6.79	14.27	5.53	ō
7/22/02 4:34:00	10.28	11.11	9.92	0.61	6,79	14.28	5.53	0
7/22/02 4:39:00	10.28	10.94	9.92	0.61	6.79	14.26	5.53	0
7/22/02 4:44:00	10.27	12,15	9.92	0.61	6.79	14.27	5.53	0
7/22/02 4:49:00	10.28	11.07	9.92	0.61	6.79	14.25	5.53	0
7/22/02 4:54:00	10.28	12.34	9.92	0.62 0.61	6.79 6.79	14.28 14.27	5.53 5.53	0 0
7/22/02 4:59:00 7/22/02 5:04:00	10.27 10.27	11.74 12.28	9.92 9,92	0.61	6.79	14.28	5.53	0 0
7/22/02 5:09:00	10.27	10,85	9.92	0.61	6.79	14.26	5.53	ō
7/22/02 5:14:00	10.27	11.63	9.92	0.61	6.79	14.26	5.54	0
7/22/02 5:19:00	10.27	12.3	9.92	0.61	6.79	14.28	5.54	0
7/22/02 5:24:00	10.27	12.11	9.92	0.61	6.79	14.28	5.53	0
7/22/02 5:29:00	10.27	11.65	9.91	0.61	6,79	14.29	5.54	0
7/22/02 5:34:00	10.27	11.11	9.92	0.61 0.61	6.79 6. 7 9	14.26 14.26	5,54 5.54	0 0
7/22/02 5:39:00 7/22/02 5:44:00	10.27 10.27	11.59 12.19	9.91 9.91	0.61	6.79	14.28	5.54	ŏ
7/22/02 5:49:00	10.27	11.11	9.91	0.6	6.79	14.27	5.54	0
7/22/02 5:54:00	10.27	11.07	9.91	0.6	6.79	14.25	5.54	0
7/22/02 5:59:00	10.27	11.8	9.91	0.61	6.79	14.26	5.54	0
7/22/02 6:04:00	10.27	12.08	9.91	0.61	6.78	14.29	5.53	0
7/22/02 6:09:00	10.27	11,05	9.91	0.61	6.79	14.26 14.27	5,54	0 0
7/22/02 6:14:00	10.26	11.85 12.21	9,91 9,91	0.62 0.61	6.78 6.78	14.27	5.54 5.54	0
7/22/02 6:19:00 7/22/02 6:24:00	10.27 10.27	11	9.91	0.6	6.78	14.26	5,54	Ő
7/22/02 6:29:00	10.26	11.93	9.91	0.61	6.78	14.27	5.54	Ō
7/22/02 6:34:00	10.27	12.37	9.9	0.61	6.78	14.29	5.54	0
7/22/02 6:39:00	10.27	11.98	9.91	0.61	6.78	14.28	5.54	0
7/22/02 6:44:00	10.26	12.11	9.9	0.61	6.78	14.28	5.54	0
7/22/02 6:49:00	10.27	12.34	9.91	0.62	6,78	14.28	5.54	0
7/22/02 6:54:00	10.26	11.91	9.9	0.61	6.77 8 77	14.28	5.55 5.54	0 0
7/22/02 6:59:00	10.27	11.26 11.91	9.91 9.91	0.6 0.61	6.77 6.78	14.25 14.27	5.54 5.54	0
7/22/02 7:04:00 7/22/02 7:09:00	10.26 10.26	12.5	9.9	0.61	6.77	14.27	5.54	0
7/22/02 7:14:00	10.26	11.48	9.9	0.61	6.77	14.26	5.54	ŏ
7/22/02 7:19:00	10.26	11.33	9,9	0.61	6.77	14.26	5.54	ō
7/22/02 7:24:00	10.27	11.59	9.9	0.61	6.77	14.25	5.54	0
7/22/02 7:29:00	10.26	11.24	9.9	0.61	6.77	14.26	5.54	0
7/22/02 7:34:00	10.26	11.02	9.9	0.61	6.77	14.25	5.53	0

,

Date	mw3a	mw3b	mw3c	mw3d	mw3e	mw3f	canal lain	
7/22/02 7:39:00	10.26	12.02	9.9	0.62	6.77	14.26	5.53	0
7/22/02 7:44:00	10.26	12.17	9.9	0.61	6.77	14.26	5.53 5.53	0 0
7/22/02 7:49:00	10.26 10.26	11.24	9.9 9.9	0.61 0.61	6.77 6.77	14.26 14.25	5.52	o
7/22/02 7:54:00 7/22/02 7:59:00	10.26	11.93 11.15	9.9 9.9	0.61	6.77	14.25	5.52	ŏ
7/22/02 8:04:00	10.25	12.04	9.9 9.9	0.61	6.77	14.26	5.52	õ
7/22/02 8:09:00	10.25	11.69	9.9	0.61	6.77	14.26	5.52	ŏ
7/22/02 8:14:00	10.25	11.31	9.9	0.61	6.77	14.24	5.51	Ō
7/22/02 8:19:00	10.25	11.65	9.9	0.61	6.77	14.25	5.5	0
7/22/02 8:24:00	10.25	12.13	9.89	0.61	6.77	14.25	5.5	0
7/22/02 8:29:00	10.25	12.17	9.9	0.61	6.76	14.26	5.49	0
7/22/02 8:34:00	10.25	11.09	9,9	0.61	6,77	14.25	5.49	0
7/22/02 8:39:00	10.25	12.37	9.89	0.62	6.76	14.26	5.48	0
7/22/02 8:44:00	10.25	11.11	9.9	0.62	6.76	14.24	5.47	0
7/22/02 8:49:00	10.25	12.04	9.89	0.61	6.76	14.25	5.46	0 0
7/22/02 8:54:00	10.25	11.11	9.89	0,61	6.76 6.77	14.25 14.26	5.44 5.42	0
7/22/02 8:59:00	10.25 10.25	12.34 11.72	9.89 9.89	0.61 0.62	6.76	14.25	5.41	Ö
7/22/02 9:04:00 7/22/02 9:09:00	10.25	12.21	9.8 9	0.62	6.76	14.26	5.4	Ő
7/22/02 9:14:00	10.25	12.21	9.89	0.61	6.76	14.25	5.39	ŏ
7/22/02 9:19:00	10.25	11.44	9.89	0.61	6.76	14.25	5,37	Ō
7/22/02 9:24:00	10.25	12.13	9.89	0.62	6.76	14.25	5.36	0
7/22/02 9:29:00	10.25	11.44	9.89	0.62	6,76	14.26	5.33	0
7/22/02 9:34:00	10.25	11.61	9.89	0.61	6.76	14.25	5.32	0
7/22/02 9:39:00	10.25	12.41	9.89	0.62	6.76	14.27	5.3	0
7/22/02 9:44:00	10.25	12.58	9.89	0.63	6.76	14.27	5,28	0
7/22/02 9:49:00	10.25	12.28	9.89	0.63	6.76	14.26	5.28	0
7/22/02 9:54:00	10.25	12.06	9.89	0.62	6.76	14.26	5.26	0
7/22/02 9:59:00	10.25	11.13	9.89	0.61	6.76	14.25	5.23	0
7/22/02 10:04:00	10.25	12.39	9.89	0.62	6.76	14.26	5.21 5.2	0 0
7/22/02 10:09:00	10.25	12.5 11.78	9.89 9.89	0.62 0.61	6.76 6.76	14.27 14.25	5.18	0 0
7/22/02 10:14:00 7/22/02 10:19:00	10.25 10.25	11.78	9.89 9.89	0.62	6.76	14.25	5.16	ŏ
7/22/02 10:19:00	10.25	12.28	9.89	0.62	6.76	14.27	5.16	õ
7/22/02 10:29:00	10.25	12.26	9.89	0.62	6.76	14.25	5.14	0
7/22/02 10:34:00	10.25	0.28	9,89	0.61	.6.76	14.24	5.11	0
7/22/02 12:15:43	10.24	0.91	9.89	0.61	6,75	14.24	4.85	0
7/22/02 12:15:45	10.24	0.89	9.89	0.61	6.75	14.25	4.85	0
7/22/02 12:15:46	10.24	0,89	9.89	0.6	6.75	14.25	4.85	0
7/22/02 12:15:47	10.24	0.87	9.89	0.61	6.75	14.25	4.85	0
7/22/02 12:15:48	10.24	0.89	9.89	0.6	6.75	14.26	4.85	0
7/22/02 12:15:50	10.24	0.87	9,89	0.61	6.75	14.24	4.84	0
7/22/02 12:15:51	10.24	0,89	9.89	0.61 0.62	6.75 6.75	14.26 14.25	4.84 4.85	0 0
7/22/02 12:15:52 7/22/02 12:15:54	10.24 10.24	0.84 0.89	9.89 9.89	0.02	6.75	14.25	4.84	0 0
7/22/02 12:15:56	10.24	0.87	9.89	0.61	6.75	14.25	4.84	ŏ
7/22/02 12:15:58	10.24	0.89	9.89	0.62	6.75	14.25	4.84	ő
7/22/02 12:15:59	10.24	0.89	9.89	0.62	6.75	14.26	4.84	0
7/22/02 12:16:00	10.24	0.87	9.89	0.61	6,75	14.26	4.84	0
7/22/02 12:16:01	10.24	0.91	9.89	0.61	6.75	14.25	4.84	0
7/22/02 12:16:03	10.25	0.89	9.89	0.61	6.76	14.25	4.84	0
7/22/02 12:16:04	10.24	0.89	9.89	0.62	6.75	14.25	4.84	0
7/22/02 12:16:05	10.24	0.89	9.88	0.62	6.75	14.25	4.85	0
7/22/02 12:16:06	10.24	0.89	9.89	0.63	6.75	14.26	4.85	0
7/22/02 12:16:08	10.25	0.89	9,89	0.61	6.75	14.26	4.85	0
7/22/02 12:16:09	10.24	0.87 0.89	9.89 9.89	0.62 0.62	6.75 6.75	14.24 14.26	4.85 4.85	0 0
7/22/02 12:16:10 7/22/02 12:16:11	10.24 10.24	0.89	9.89	0.63	6.75	14.25	4.85	ŏ
7/22/02 12:16:13	10.24	0.89	9.89	0.62	6,75	14.26	4.85	ŏ
7/22/02 12:16:14	10.24	0.89	9,89	0.62	6.75	14.24	4.85	ō
7/22/02 12:16:15	10.24	0.89	9.89	0.62	6.75	14.26	4.85	Ō
7/22/02 12:16:16	10.24	0.87	9.89	0.62	6.75	14.26	4.85	0
7/22/02 12:16:18	10.24	0.87	9.89	0.62	6,76	14.26	4.85	0
7/22/02 12:16:19	10.24	0.87	9.8 9	0.63	6.75	14.26	4.85	0
7/22/02 12:16:20	10.24	0.87	9.89	0.62	6.75	14.26	4.85	0
7/22/02 12:16:21	10.24	0.87	9.89	0.63	6.75	14.26	4.85	0
7/22/02 12:16:23	10.24	0.87	9.89	0.63	6.75	14.26	4.85	0
7/22/02 12:16:24	10.24	0.84	9.89	0.63	6.75	14.26	4.85	0
7/22/02 12:16:25	10.24	0.84	9.89	0.63	6.75 6.75	14.24	4.85	0
7/22/02 12:16:26	10.24	1.1 1.65	9,89 9,89	0.63 0.63	6,75 6.75	14.26 14.25	4.85 4.85	0 0
7/22/02 12:16:28 7/22/02 12:16:29	10.25 10.24	2.23	9.89 9.89	0.63	6.75	14.25	4.85 4.84	0
7/22/02 12:16:29	10.24	3.66	9.89	0.64	6.75	14.25	4,84	0 0
7/22/02 12:16:33	10.24	4.14	9.89	0.63	6.75	14.26	4.85	ō
					-		-	-

N:\HYDRO\NAPLES\GGATE 99.0010.007\APT Report\Appendices\Hydrographs\GG3APTrainfail.xls / GG3APTrainfail.xls / GG3722

Date	mw3a	mw3b	mw3c	mw3d	mw3e	mw3f	canal ain 4.85	gauge 0
7/22/02 12:16:34	10.24	4.59	9,89 9.89	0,63 0,63	6.75 6.75	14.25 14.26	4.86	ő
7/22/02 12:16:36 7/22/02 12:16:37	10.24 10.24	5.05 5.41	9.89	0.63	6.75	14.26	4.86	ŏ
7/22/02 12:16:38	10.24	5.78	9.89	0.64	6.75	14.25	4.86	0
7/22/02 12:16:39	10.24	6,09	9,89	0.64	6.75	14.26	4.85	0
7/22/02 12:16:41	10.24	6.39	9.89	0.63	6.75	14.26	4.85	0
7/22/02 12:16:42	10.24	6.67	9.89	0.64	6.75	14.26	4.85	0
7/22/02 12:16:43	10.24	6.95	9.89	0.64	6.75	14.26	4.85	0 0
7/22/02 12:16:44	10.24	7.21	9.89	0.64	6.75 6.75	14.26 14.26	4.85 4.85	0
7/22/02 12:16:46 7/22/02 12:16:47	10.24 10.24	7.41 7.64	9.89 9.89	0,65 0.65	6.76	14.26	4.85	ŏ
7/22/02 12:16:47	10.24	7.88	9.89	0.66	6.76	14.26	4.85	ò
7/22/02 12:16:49	10.24	8,03	9.89	0.65	6,76	14.26	4.85	0
7/22/02 12:16:51	10.24	8.23	9.89	0.66	6.76	14.26	4.85	0
7/22/02 12:16:52	10.24	8.42	9.89	0.67	6.76	14.27	4.85	0
7/22/02 12:16:53	10.24	8.58	9.89	0.67	6.75	14.26	4.85	0
7/22/02 12:16:54	10.25	8.73	9.89	0.67	6.75 6.76	14.27 14.27	4.85 4.85	0 0
7/22/02 12:16:56	10.24	8.88 9.01	9.89 9.89	0.67 0.68	6.75	14.27	4.85	ŏ
7/22/02 12:16:57 7/22/02 12:16:58	10.24 10.25	9.14	9.89	0.68	6.76	14.27	4.85	Ō
7/22/02 12:16:59	10.20	9.25	9.89	0.68	6.75	14.28	4.85	0
7/22/02 12:17:01	10,25	9.38	9.89	0.69	6.75	14.27	4.85	0
7/22/02 12:17:02	10.24	9,49	9.89	0.69	6.75	14.28	4.85	0
7/22/02 12:17:03	10.24	9.57	9.89	0.68	6.75	14.28	4.85	0
7/22/02 12:17:04	10.24	9.75	9.89	0.69	6.75	14.29	4.85	0 0
7/22/02 12:17:07	10.24	9.94	9.89	0.69 0.7	6.75 6.75	14.29 14.3	4.85 4.85	0
7/22/02 12:17:09	10.24 10.25	10.03 10.11	9.89 9.89	0.7	6.75	14.3	4.85	ŏ
7/22/02 12:17:10 7/22/02 12:17:11	10.23	10.18	9.89	0.7	6.75	14,32	4.85	ō
7/22/02 12:17:12	10.24	10.22	9.89	0.71	6.75	14.33	4.85	0
7/22/02 12:17:14	10.25	10.33	9.89	0.71	6,76	14.33	4.85	0
7/22/02 12:17:15	10.24	10.4	9,89	0.73	6.75	14.34	4.85	0
7/22/02 12:17:16	10.24	10.44	9.89	0.71	6.75	14.34	4.85	0
7/22/02 12:17:17	10.25	10.53	9.89	0.71	6.75 6.75	14.35 14.36	4.85 4.85	0 0
7/22/02 12:17:19	10.25 10.25	10.57 10.63	9,88 9,89	0.71 0.74	6.76	14.36	4,85	ŏ
7/22/02 12:17:20 7/22/02 12:17:21	10.23	10.03	9.89	0.73	6.75	14.36	4.85	ō
7/22/02 12:17:22	10.24	10.72	9.89	0.73	6.75	14.37	4.85	0
7/22/02 12:17:24	10.25	10,79	9.89	0.73	6.75	14.37	4.85	0
7/22/02 12:17:25	10.25	10.83	9.89	0.73	6,76	14.38	4.85	0
7/22/02 12:17:26	10.25	10,87	9.89	0.73	6.75	14.38	4.85	0
7/22/02 12:17:27	10.25	10.92	9.89	0.74	6.75	14.38	4.85	0 0
7/22/02 12:17:29	10.24	10.96	9.89 9.89	0.74 0.74	6.75 6.75	14.39 14.39	4.85 4.85	0
7/22/02 12:17:30	10.24 10.24	11 11.05	9.89 9.89	0.74	6.75	14.41	4.85	Ö
7/22/02 12:17:31 7/22/02 12:17:32	10.24	11.00	9.89	0.74	6.75	14.41	4.85	ō
7/22/02 12:17:34	10.25	11,11	9.89	0.74	6.75	14.41	4.85	0
7/22/02 12:17:35	10.25	11.15	9.89	0.74	6.75	14.41	4.85	0
7/22/02 12:17:36	10.24	11.18	9.88	0.74	6.75	14.43	4.85	0
7/22/02 12:17:37	10.25	11.22	9.89	0.75	6.76	14.43	4.85	0
7/22/02 12:17:39	10.24	11.26	9.89	0.75	6.75	14.43 14.45	4.85 4.85	0 0
7/22/02 12:17:40	10.25 10.25	11.26 11.31	9.89 9.88	0.75 0.75	6.76 6.75	14.45	4.85	o
7/22/02 12:17:41 7/22/02 12:17:44	10.25	11.37	9.89	0.75	6.75	14.46	4.84	ŏ
7/22/02 12:17:45	10.25	11.41	9.89	0.75	6,75	14.46	4.84	0
7/22/02 12:17:47	10.25	11.44	9.89	0.74	6.75	14.47	4.84	0
7/22/02 12:17:48	10.24	11.44	9.89	0.75	6,75	14.48	4.84	0
7/22/02 12:17:49	10.25	11.48	9.89	0.74	6.75	14.47	4.84	0
7/22/02 12:17:50	10.25	11.5	9.89	0.75	6.75	14.49	4.84 4.84	0 0
7/22/02 12:17:52	10.24 10.25	11.5 11.54	9.89 9.89	0.74 0.75	6.75 6,75	14,49 14.5	4.04 4.84	0
7/22/02 12:17:53 7/22/02 12:17:54	10.25	11.54	9.89	0.75	6.75	14.5	4.84	ő
7/22/02 12:17:55	10.24	11.54	9.89	0.75	6.75	14.52	4.84	ō
7/22/02 12:17:57	10.24	11.59	9.89	0.76	6.75	14.52	4.84	0
7/22/02 12:17:58	10.24	11,59	9.89	0.76	6.75	14.52	4,84	0
7/22/02 12:17:59	10.25	11.61	9.89	0.75	6.75	14.53	4.84	0
7/22/02 12:18:00	10.24	11.74	9,89	0.76	6.75	14.53	4.84	0
7/22/02 12:18:02	10.24	11.87	9.89	0.76	6.75 6.75	14.54	4.84	0 0
7/22/02 12:18:03	10.24 10.24	11.76 11.8	9.89 9.89	0.76 0.7 7	6.75 6.75	14.54 14.55	4.84 4.85	0
7/22/02 12:18:04 7/22/02 12:18:05	10.24 10.24	11.82	9,89	0.76	6.75	14.55	4.84	0 0
7/22/02 12:18:05	10.24	11.82	9.89	0.76	6.75	14.55	4.84	ŏ
7/22/02 12:18:08	10.25	11.82	9.89	0.76	6.75	14.56	4.84	0
7/22/02 12:18:09	10.24	11.82	9.89	0.77	6.75	14.56	4.84	0

Date	mw3a	mw3b	mw3c	mw3d	mw3e	mw3f	canal lain	
7/22/02 12:18:10	10.24	11.85	9.89	0.77	6.75	14.58	4.84	0
7/22/02 12:18:12	10.25	11.85	9,89	0.76 0.76	6.75 6.75	14.59 14.6	4.84	0
7/22/02 12:18:13 7/22/02 12:18:14	10.24 10.25	11.85 11.87	9.89 9.89	0.77	6.75	14.59	4.84	ŏ
7/22/02 12:18:15	10.24	11.85	9.89	0.77	6.75	14.6	4.84	0
7/22/02 12:18:17	10.24	11.89	9.89	0.77	6.75	14.6	4.84	0
7/22/02 12:18:20	10.25	11.89	9.89	0.76	6.75	14.62	4.84	0
7/22/02 12:18:21	10.24	11.91	9.88	0.77	6.75	14.62	4.84	0
7/22/02 12:18:22	10.25	11.89	9.89	0.77	6.75	14.62	4,84	0 0
7/22/02 12:18:23	10.25	11.91	9.89	0.76 0.76	6.75 6.75	14.62 14.63	4.84 4.83	0
7/22/02 12:18:25	10.24 10.24	11.93 11.93	9.89 9.89	0.77	6.75	14.63	4.83	ŏ
7/22/02 12:18:26 7/22/02 12:18:27	10.24	11.93	9,89	0.77	6.75	14.64	4.83	ō
7/22/02 12:18:28	10.25	11.95	9.89	0.77	6.75	14.64	4.84	0
7/22/02 12:18:30	10.24	11.98	9.89	0.78	6.75	14.64	4.83	0
7/22/02 12:18:31	10.25	11.95	9.89	0.77	6.75	14.64	4.84	0
7/22/02 12:18:32	10.24	11.95	9.89	0.76	6.75	14.65	4.84	0
7/22/02 12:18:33	10.24	11.95	9,89	0.77	6.75 6.75	14.65 14.65	4.84 4.84	0 0
7/22/02 12:18:35	10.24 10.24	12 12	9.89 9.89	0.78 0.77	6.75	14.66	4.84	ŏ
7/22/02 12:18:36 7/22/02 12:18:37	10.24	12	9,88	0.77	6.76	14.67	4.84	ō
7/22/02 12:18:38	10.24	12.02	9.89	0.77	6.75	14.68	4.83	0
7/22/02 12:18:40	10.25	12.02	9.88	0.77	6.75	14.68	4.84	0
7/22/02 12:18:41	10.25	12.04	9.89	0.77	6.75	14.68	4.83	0
7/22/02 12:18:42	10.24	12.04	9.89	0.77	6.75	14.69	4.83	0
7/22/02 12:18:43	10.25	12.06	9.88	0.78	6.75	14.69	4.84	0 0
7/22/02 12:18:45	10.25	12.04	9.89	0.77	6.75 6.75	14.71 14.69	4.84 4.84	0
7/22/02 12:18:46	10.24	12.06 12.08	9.89 9.89	0,78 0.77	6.75	14.09	4.84	ő
7/22/02 12:18:47 7/22/02 12:18:48	10.25 10.25	12.08	9,89	0.78	6.76	14.71	4.84	ō
7/22/02 12:18:50	10.24	12.08	9.89	0.77	6.75	14.72	4.84	0
7/22/02 12:18:51	10.25	12.06	9.89	0.78	6.76	14.72	4.83	0
7/22/02 12:18:52	10.25	12.08	9.89	0.77	6.75	14.72	4.84	0
7/22/02 12:18:55	10.25	12.08	9.89	0.78	6.75	14.72	4.84	0
7/22/02 12:18:56	10.25	12.11	9.89	0.77	6.75 6.75	14.73 14.73	4.84 4.84	0 0
7/22/02 12:18:58	10.25	12.11	9.89 9.89	0.77 0.78	6.75 6.75	14.73	4.84	0
7/22/02 12:18:59 7/22/02 12:19:00	10.25 10.25	12,11 12.08	9.89	0.78	6.75	14.74	4.84	ŏ
7/22/02 12:19:00	10.25	12.08	9.89	0.78	6.75	14.74	4.84	0
7/22/02 12:19:03	10.25	12.08	9,89	0.78	6.75	14.74	4.84	0
7/22/02 12:19:04	10.25	12.08	9.89	0.77	6.75	14.74	4.84	0
7/22/02 12:19:05	10.25	12.08	9.88	0.79	6.75	14.74	4.84	0
7/22/02 12:19:06	10.25	12.11	9.89	0.78	6.75	14.75	4,84	0 0
7/22/02 12:19:08	10.25	12.13	9.89	0.78	6,75 6,75	14.75 14.75	4.84 4.84	0
7/22/02 12:19:09	10.25 10.25	12.13 12.13	9.89 9.89	0.78 0.78	6.76	14.76	4.84	ő
7/22/02 12:19:10 7/22/02 12:19:11	10.25	12.13	9.89	0.77	6.75	14.76	4.84	ō
7/22/02 12:19:13	10.25	12.13	9.88	0.78	6.75	14.76	4.83	0
7/22/02 12:19:14	10.25	12.13	9.89	0.78	6.76	14.76	4.84	0
7/22/02 12:19:15	10.25	12.13	9.88	0.78	6.75	14.76	4.84	0
7/22/02 12:19:16	10.25	12.15	9.89	0.78	6.75	14.77	4.84	0
7/22/02 12:19:18	10.25	12,13	9.89	0.78	6.75	14.77	4.84 4.84	0 0
7/22/02 12:19:19	10.25	12,13 12.15	9.89 9.89	0.78 0.78	6.75 6.75	14.77 14,77	4.84	0
7/22/02 12:19:20 7/22/02 12:19:21	10.25 10.25	12.15	9.89	0.78	6.75	14.78	4.83	ŏ
7/22/02 12:19:23	10.25	12.15	9.89	0.77	6,75	14.78	4.83	ō
7/22/02 12:19:24	10.24	12.15	9.89	0.78	6.75	14.78	4.83	0
7/22/02 12:19:25	10.25	12.15	9.88	0.78	6.75	14.78	4.83	0
7/22/02 12:19:26	10.25	12.15	9.89	0.78	6.75	14.78	4.83	0
7/22/02 12:19:28	10.25	12.15	9.89	0.78	6.75	14.79	4.83	0
7/22/02 12:19:29	10.25	12.15	9.89	0.78	6.75 6.76	14.79 14.79	4.83 4.83	0 0
7/22/02 12:19:32	10.24	12.17 12.17	9,89 9,89	0.78 0.78	6.76 6.75	14.8	4.83	0
7/22/02 12:19:33 7/22/02 12:19:34	10.25 10.25	12.17	9.89	0.78	6,75	14.79	4.83	Ő
7/22/02 12:19:36	10.25	12.19	9.89	0.78	6.75	14.8	4.84	0
7/22/02 12:19:37	10.25	12.17	9.89	0.78	6.75	14.8	4.83	0
7/22/02 12:19:38	10.25	12.19	9.89	0.78	6.75	14.79	4.83	0
7/22/02 12:19:39	10.25	12.19	9.88	0.78	6.76	14.8	4.82	0
7/22/02 12:19:41	10.25	12.17	9.89	0.78	6.75	14.8	4.82	0
7/22/02 12:19:42	10.25	12,19	9.89	0.78	6.76 6.75	14.8 14.81	4.82 4.83	0 0
7/22/02 12:19:43	10.25 10.25	12.17 12.19	9.89 9.89	0.78 0.78	6.75	14.81	4.83	0
7/22/02 12:19:44 7/22/02 12:19:46	10.25	12.19	9.89	0.78	6.75	14.81	4.83	ŏ
7/22/02 12:19:47	10.25	12.21	9.89	0.78	6.76	14.81	4.83	Ō

Date	mw3a	mw3b	mw3c	mw3d	mw3e	mw3f	canal lain	
7/22/02 12:19:48	10.25	12.19	9.89	0.79	6.76	14.81	4.83	0
7/22/02 12:19:49	10.25	12.21	9.89	0.78	6.76	14.82	4.83	0 0
7/22/02 12:19:51	10.25	12.19	9.89	0.78	6.76 6.76	14.82 14.81	4.83 4.83	ŏ
7/22/02 12:19:52	10.25	12.19	9.89	0.78 0.78	6.75	14.82	4.83	0
7/22/02 12:19:53	10.25	12.24	9.89	0.78	6.75	14.82	4.83	ŏ
7/22/02 12:19:54	10.25 10.25	12.21 12.24	9.8 9 9.89	0.78	6.76	14.84	4.83	Ō
7/22/02 12:19:56 7/22/02 12:19:57	10.25	12.24	9.89	0.77	6.75	14.82	4.82	ō
7/22/02 12:19:58	10.25	12.24	9.89	0.77	6.75	14.82	4.83	ō
7/22/02 12:19:59	10.25	12.24	9,89	0.78	6.75	14.84	4.83	Ō
7/22/02 12:20:01	10.25	12.24	9.89	0.78	6.76	14.84	4,83	0
7/22/02 12:20:02	10.25	12.21	9.89	0.78	6.76	14.82	4.83	0
7/22/02 12:20:03	10.25	12.24	9,89	0.78	6.76	14.82	4.83	0
7/22/02 12:20:04	10.25	12.21	9,89	0.79	6.76	14.84	4.83	0
7/22/02 12:20:07	10.25	12.24	9.89	0,77	6.76	14.85	4.83	0
7/22/02 12:20:09	10.25	12.24	9.89	0.78	6.76	14.85	4.83	0
7/22/02 12:20:10	10.25	12.24	9.89	0.78	6.75	14.85	4.83	0
7/22/02 12:20:11	10.25	12.24	9.89	0.78	6.76	14.85	4.83	0
7/22/02 12:20:12	10.25	12.24	9.89	0.78	6.76	14.85	4.83	0
7/22/02 12:20:14	10.25	12.26	9.89	0.79	6.75	14.85	4.83	0
7/22/02 12:20:15	10.25	12.24	9,89	0.78	6.76	14.85	4.83	0
7/22/02 12:20:16	10.25	12.24	9.89	0.78	6.76	14.85	4.83	0
7/22/02 12:20:17	10.25	12.26	9,89	0.78	6.75	14.87	4.83	0
7/22/02 12:20:19	10.25	12.26	9.89	0,78	6,76	14.86	4.83	0
7/22/02 12:20:20	10.25	12.24	9.89	0.79	6,76	14.86	4.83	0
7/22/02 12:20:21	10.25	12.24	9,89	0.79	6.76	14.86	4.83	0
7/22/02 12:20:22	10.25	12.24	9.89	0.79	6.76	14.86	4.83	0
7/22/02 12:20:24	10.25	12.26	9.89	0.78	6.76	14.87	4.83	0
7/22/02 12:20:25	10.25	12.26	9.89	0.79	6.75	14.86	4.83	0
7/22/02 12:20:26	10.25	12.26	9.89	0.78	6.76	14.86	4.83	0
7/22/02 12:20:27	10.25	12.26	9.89	0.78	6.75	14.87	4.83 4.82	0
7/22/02 12:20:29	10.25	12.26	9,89	0.79	6.76 e 76	14.87 14.87	4.82	Ő
7/22/02 12:20:30	10.25	12.24	9.89	0,78 0,78	6.76 6.76	14.88	4.82	Ő
7/22/02 12:20:31	10.25	12.26	9.89	0.78	6.76	14.87	4.82	0 Q
7/22/02 12:20:32	10.25	12.26 12.26	9.89 9.89	0.78	6.75	14.87	4.82	õ
7/22/02 12:20:34	10.25 10.25	12.20	9.89	0.78	6.76	14.88	4,83	õ
7/22/02 12:20:35 7/22/02 12:20:36	10.25	12.24	9.89	0.78	6.76	14.88	4.83	Ō
7/22/02 12:20:30	10.25	12.26	9.89	0.79	6.76	14.88	4.82	0
7/22/02 12:20:39	10.25	12.26	9.89	0.79	6.76	14.88	4.83	0
7/22/02 12:20:40	10.25	12.26	9,89	0.79	6.76	14.87	4.83	0
7/22/02 12:20:43	10.25	12.26	9.89	0.78	6.76	14.89	4.83	0
7/22/02 12:20:44	10.25	12.26	9.89	0.78	6.75	14.88	4.82	0
7/22/02 12:20:45	10.25	12.26	9,89	0.78	6.76	14.88	4.83	0
7/22/02 12:20:47	10,25	12.26	9.89	0.78	6.75	14.89	4.83	0
7/22/02 12:20:48	10.25	12.26	9.89	0.78	6.76	14.89	4.83	0
7/22/02 12:20:49	10.25	12.26	9,89	0.78	6.76	14.89	4.83	0
7/22/02 12:20:50	10.25	12.26	9.89	0.78	6.75	14.88	4.83	0
7/22/02 12:20:52	10.25	12.26	9.89	0.77	6.76	14.88	4.84	0
7/22/02 12:20:53	10.25	12.26	9.89	0.79	6.76	14.89	4.84	0
7/22/02 12:20:54	10.25	12.26	9.89	0.79	6.76	14.89	4.84	0
7/22/02 12:20:55	10.25	12.26	9.89	0.78	6.75	14.89	4.83 4.83	0 0
7/22/02 12:20:57	10.25	12.26	9,89	0.78	6.76	14.89	4.83	0
7/22/02 12:20:58	10,25	12.26	9.89	0.78	6.76 6,76	14.89 14.89	4.84	ŏ
7/22/02 12:20:59	10.25	12.26 12.26	9,89 9.89	0.79 0.78	6.76	14.89	4.84	ŏ
7/22/02 12:21:00 7/22/02 12:21:02	10.25 10.25	12.20	9.89	0.78	6.75	14.89	4.83	ŏ
7/22/02 12:21:02	10.25	12.26	9.89	0.78	6.76	14.9	4.83	õ
7/22/02 12:21:03	10.25	12.26	9.89	0.78	6.76	14.89	4.83	Ō
7/22/02 12:21:05	10.25	12.28	9.89	0,79	6.76	14.89	4.83	0
7/22/02 12:21:07	10.25	12.26	9.89	0.79	6,76	14.9	4.83	0
7/22/02 12:21:08	10.25	12.26	9.89	0.78	6.75	14.89	4.83	0
7/22/02 12:21:09	10.25	12.28	9,89	0.79	6.75	14.9	4.82	0
7/22/02 12:21:10	10.25	12.26	9.89	0.79	6.76	14.9	4.82	0
7/22/02 12:21:12	10.25	12.28	9.89	0.78	6.76	14.9	4.83	0
7/22/02 12:21:13	10.25	12.26	9.89	0.78	6,76	14.9	4.83	0
7/22/02 12:21:14	10.25	12.26	9.89	0.79	6.76	14.9	4.83	0
7/22/02 12:21:15	10.25	12.28	9.89	0.79	6.76	14.9	4.83	0
7/22/02 12:21:17	10.25	12.26	9.89	0.78	6.76	14.9	4.83	0
7/22/02 12:21:20	10.25	12.26	9.89	0.79	6.76	14.91	4.83	0
7/22/02 12:21:21	10.25	12.26	9.89	0.78	6.76	14,91	4.83	0
7/22/02 12:21:22	10.25	12.28	9.89	0.79	6.76	14.9	4.83	0
7/22/02 12:21:23	10.25	12.26	9.89	0.78	6.76	14.9	4.82	0
7/22/02 12:21:25	10.25	12.26	9.89	0.79	6.76	14.91	4.83	U

Page 43

Date	mw3a	mw3b	mw3c	mw3d	mw3e	mw3f	canal lain	
7/22/02 12:21:26	10,25	12.28	9.89	0.77	6.76	14.92	4.83	0
7/22/02 12:21:27	10.25	12.3	9.89	0.78	6.76	14.91	4.83	0
7/22/02 12:21:28	10.25	12.28	9.89	0.79	6.76	14.92	4.83 4.83	0
7/22/02 12:21:30	10.25	12.28	9.89	0.79	6.76 e 76	14.91 14.91	4.83	0
7/22/02 12:21:31	10.25	12.26	9.89	0.8	6.76 6.76	14.91	4.83	0
7/22/02 12:21:32	10.25	12.26	9,89 9,89	0.78 0.8	6.76	14.91	4,83	ŏ
7/22/02 12:21:33	10.25 10.25	12.26 12.26	9.89 9.89	0.79	6.76	14.92	4.83	õ
7/22/02 12:21:35	10.25	12.20	9.89	0.79	6.76	14.92	4.83	ō
7/22/02 12:21:36 7/22/02 12:21:37	10.25	12.28	9.89	0.78	6.76	14,92	4.83	ō
7/22/02 12:21:37	10.25	12.20	9.89	0.78	6.76	14.92	4.83	Ō
7/22/02 12:21:40	10.25	12.28	9.89	0.79	6,76	14.92	4,83	0
7/22/02 12:21:41	10.25	12.28	9,89	0.79	6.76	14.92	4.83	0
7/22/02 12:21:42	10.25	12.26	9.89	0.8	6,76	14.92	4.83	0
7/22/02 12:21:43	10.25	12.26	9.89	0.79	6.76	14.92	4.83	0
7/22/02 12:21:45	10.25	12.28	9.89	0.79	6.76	14.92	4.83	0
7/22/02 12:21:46	10.25	12.26	9,89	0.79	6.76	14.92	4.83	0
7/22/02 12:21:47	10.25	12.28	9.89	0,79	6.76	14.92	4.83	0
7/22/02 12:21:48	10,25	12.28	9.89	0.79	6.76	14.92	4,83	0
7/22/02 12:21:50	10.25	12.26	9.89	0,79	6.76	14.93	4.83	0
7/22/02 12:21:51	10.25	12.28	9.89	0.8	6.76	14.93	4.83	0
7/22/02 12:21:52	10.25	12.28	9.89	0.79	6.76	14.93	4.83	0
7/22/02 12:21:55	10.25	12.28	9.89	0.79	6.76	14.94	4,84	0
7/22/02 12:21:56	10.25	12.28	9.89	0.79	6.76	14.94	4.84	0
7/22/02 12:21:58	10.25	12.28	9.89	0,79	6.76	14.93	4.84	0
7/22/02 12:21:59	10.25	12.26	9.89	0.78	6.76	14.94	4.84	0
7/22/02 12:22:00	10.25	12.28	9,89	0.78	6.76	14.94	4.84	0
7/22/02 12:22:01	10.25	12.26	9.89	0.79	6.76	14.94	4.83	0
7/22/02 12:22:03	10.25	12.28	9.89	0.78	6.76	14.95	4.84	0 0
7/22/02 12:22:04	10.25	12.28	9.89	0.79	6.76	14.93	4.84 4.84	0
7/22/02 12:22:05	10.26	12.26	9.89	0.78	6.76	14.94 14.94	4.84	0
7/22/02 12:22:06	10.25	12.28	9.89	0.78	6.76 6.76	14.94	4.84	0
7/22/02 12:22:08	10.25	12.26	9.89	0.79	6.76	14.94	4.84	ŏ
7/22/02 12:22:09	10.25	12.28	9.89	0.78 0.78	6.76	14.95	4.84	ŏ
7/22/02 12:22:10	10.25 10.25	12.26 12.26	9.89 9.89	0.78	6.76	14.95	4.84	õ
7/22/02 12:22:11	10.25	12.20	9.89	0.78	6.76	14.95	4.84	õ
7/22/02 12:22:12 7/22/02 12:22:14	10.25	12.20	9.89	0.78	6.76	14.94	4.84	Ő
7/22/02 12:22:14	10.25	12.28	9.89	0.78	6.76	14.94	4,85	ō
7/22/02 12:22:16	10.25	12.28	9.89	0.78	6.76	14.94	4.84	0
7/22/02 12:22:17	10.25	12.26	9.89	0.77	6.76	14.94	4.85	0
7/22/02 12:22:19	10.25	12.26	9.89	0.78	6.76	14.95	4.85	0
7/22/02 12:22:20	10.25	12.26	9.89	0.79	6.76	14.94	4.85	0
7/22/02 12:22:21	10.25	12.26	9.89	0.77	6.76	14.95	4.85	0
7/22/02 12:22:22	10.25	12.28	9.89	0.78	6.76	14.95	4.85	0
7/22/02 12:22:24	10.25	12.28	9,89	0.79	6.76	14.95	4.85	0
7/22/02 12:22:25	10.25	12.26	9.89	0.78	6.75	14.95	4.85	0
7/22/02 12:22:26	10.25	12.26	9.89	0,79	6.76	14.95	4.85	0
7/22/02 12:22:27	10.25	12.28	9.89	0.78	6.76	14.95	4.85	0
7/22/02 12:22:31	10.25	12.26	9.89	0.79	6.76	14.95	4.85	0
7/22/02 12:22:32	10.25	12.26	9.89	0.79	6.76	14.95	4.85	0
7/22/02 12:22:33	10.25	12.26	9.89	0.78	6.76	14.95 14.95	4.86 4.86	0 0
7/22/02 12:22:34	10.25	12.26	9.89	0,78	6.76 6.76	14.95	4.86	0
7/22/02 12:22:36	10.25	12.26	9.89 9.89	0.78 0.79	6.76	14.95	4.86	0
7/22/02 12:22:37	10.25 10.25	12.26 12.26	9.89	0.79	6.76	14.96	4.86	Ö
7/22/02 12:22:38 7/22/02 12:22:39	10.25	12.20	9.89	0.8	6.76	14.95	4.86	ŏ
7/22/02 12:22:41	10.25	12.26	9.89	0.78	6.76	14.95	4.86	Õ
7/22/02 12:22:42	10.25	12.26	9.89	0.78	6.76	14.95	4.86	0
7/22/02 12:22:43	10.25	12.26	9,89	0.78	6,76	14.95	4.86	0
7/22/02 12:22:44	10.26	12.26	9.89	0.78	6.76	14.96	4,86	0
7/22/02 12:22:45	10.25	12,26	9.89	0,78	6.76	14.96	4.86	0
7/22/02 12:22:47	10.26	12.26	9,89	0.78	6,76	14.95	4.86	0
7/22/02 12:22:48	10.26	12.26	9.9	0.78	6.76	14.96	4.86	0
7/22/02 12:22:49	10.26	12,26	9.89	0.78	6.76	14,96	4.86	0
7/22/02 12:22:50	10.26	12.26	9.89	0.78	6,76	14.96	4.87	0
7/22/02 12:22:52	10.25	12.26	9.89	0.79	6.76	14.96	4.86	0
7/22/02 12:22:53	10.25	12.26	9.89	0.78	6.76	14.96	4.86	0
7/22/02 12:22:54	10.26	12.26	9.89	0,79	6.76	14.96	4,87	0
7/22/02 12:22:55	10.25	12.26	9.89	0.78	6.76	14.96	4.86	0
7/22/02 12:22:57	10.25	12.26	9.89	0.79	6.76	14.95	4.87	0
7/22/02 12:22:58	10.26	12,26	9.89	0,78	6.76	14.96	4.87	0
7/22/02 12:22:59	10.25	12.26	9,89	0.79	6,76 6.76	14.96 14.96	4.87 4.87	0 0
7/22/02 12:23:00	10.26	12.26	9.89	0.79	0.70	14.00	-1.01	v

Date	mw3a	mw3b	mw3c	mw3d	mw3e	mw3f	canal lain	
7/22/02 12:23:02	10.26	12.26	9.89	0.78	6.76	14.96	4.86	0
7/22/02 12:23:03	10.26	12.26	9.89	0.78	6.76	14.96	4.87	0
7/22/02 12:23:04	10.25	12.26	9.89	0.8	6.76	14.96 14.96	4.87 4.87	0
7/22/02 12:23:07	10.26	12.26	9,89	0.78 0.79	6,76 6.76	14.90	4.87	0
7/22/02 12:23:09	10.26 10.26	12.26 12.26	9.89 9.89	0.79	6.76	14.96	4.86	0
7/22/02 12:23:10 7/22/02 12:23:11	10.25	12.20	9.89	0.78	6.76	14.96	4.86	0
7/22/02 12:23:11	10.25	12.26	9.89	0.79	6.76	14.98	4.86	ő
7/22/02 12:23:12	10.25	12.24	9.89	0.79	6.76	14.96	4.87	ŏ
7/22/02 12:23:15	10.25	12.24	9.9	0.79	6.76	14.98	4.87	ŏ
7/22/02 12:23:16	10.25	12.26	9.89	0.8	6.76	14.96	4.87	õ
7/22/02 12:23:17	10.25	12.26	9.89	0.79	6.76	14.98	4.87	0
7/22/02 12:23:18	10.26	12.26	9.89	0.79	6.76	14.96	4.87	0
7/22/02 12:23:20	10.26	12.24	9.89	0.78	6.76	14.98	4.86	0
7/22/02 12:23:21	10.26	12.26	9,89	0.8	6.76	14.98	4.87	0
7/22/02 12:23:22	10.26	12.24	9.89	0,79	6.76	14.98	4.87	0
7/22/02 12:23:23	10.26	12.26	9.89	0.78	6.76	14.98	4.86	0
7/22/02 12:23:25	10.26	12.26	9.89	0.8	6.76	14.98	4.86	0
7/22/02 12:23:26	10.25	12.26	9.89	0.78	6.76	14.98	4.86	0
7/22/02 12:23:27	10.25	12.21	9.89	0.79	6.76	14.98	4.86	0
7/22/02 12:23:28	10.26	12.26	9.89	0.79	6.76	14.98	4.86	0
7/22/02 12:23:30	10.25	12.26	9.89	0.78	6.76	14.98	4.86	0
7/22/02 12:23:31	10.26	12.24	9.89	0.78	6.76	14.98	4.86	0
7/22/02 12:23:32	10.26	12.26	9,89	0.77	6.76	14.98	4.86	0
7/22/02 12:23:34	10.25	12.26	9,89	0.78	6.76	14.98	4.86	0
7/22/02 12:23:35	10.26	12.26	9.89	0.79	6.76	14.98	4.86	0
7/22/02 12:23:36	10.26	12.24	9.89	0.78	6.76	14.99	4.86	0
7/22/02 12:23:37	10.26	12.24	9,89	0.78	6.76	14.98	4.86	0
7/22/02 12:23:39	10.26	12.26	9.89	0.79	6.76	14.98	4.86	0
7/22/02 12:23:40	10.26	12.24	9.89	0.78	6,76	14.98	4.86	0 0
7/22/02 12:23:43	10.26	12.26	9.9	0.78	6.76	14.99	4.86 4.87	0
7/22/02 12:23:44	10.26	12.26 12.24	9,9	0.8 0.78	6.76 6.76	14.99 14.98	4.86	ō
7/22/02 12:23:45	10.26 10.26	12.24	9,89 9,9	0.79	6,76	14.98	4.86	ŏ
7/22/02 12:23:46 7/22/02 12:23:48	10.26	12.24	9,89	0.79	6.76	14.98	4.87	ő
7/22/02 12:23:40	10.20	12.20	9.89	0.78	6.76	14.99	4.86	Ő
7/22/02 12:23:50	10.26	12.24	9.89	0.79	6.76	14.98	4.87	õ
7/22/02 12:23:51	10.26	12.26	9.89	0.79	6.76	14,98	4.87	õ
7/22/02 12:23:53	10.26	12,26	9.89	0.8	6.76	14.99	4.87	Ō
7/22/02 12:23:54	10.26	12.24	9.9	0,8	6.76	14.99	4.87	0
7/22/02 12:23:55	10.26	12.24	9.89	0.8	6.76	14.99	4.86	0
7/22/02 12:23:56	10.26	12.24	9.9	0.79	6.76	14.99	4.86	0
7/22/02 12:23:58	10.26	12.24	9.89	0,78	6.76	14.98	4.85	D
7/22/02 12:23:59	10.26	12.24	9.89	0.79	6.76	14.99	4.85	0
7/22/02 12:24:00	10.26	12.24	9.89	0.79	6.76	14.99	4.86	0
7/22/02 12:24:01	10.26	12.24	9.89	0.78	6.76	14.99	4.85	0
7/22/02 12:24:03	10.26	12.21	9.89	0.78	6.76	14.99	4.85	0
7/22/02 12:24:04	10.26	12.24	9.89	0.79	6.76	15	4.86	0
7/22/02 12:24:05	10.26	12.24	9.9	0.79	6.76	15	4.86	0
7/22/02 12:24:07	10.26	12.24	9.9	0,78	6.76	14.99	4.86	0
7/22/02 12:24:08	10.26	12.24	9.9	0.79	6.76	14.99	4.86	0
7/22/02 12:24:09	10.26	12.24	9.9	0.79	6.76	14.99 14.99	4.86 4.86	0 0
7/22/02 12:24:10	10.26	12.24 12.24	9,9 9,9	0.79 0.78	6.76 6.76	14.99	4.86	0 0
7/22/02 12:24:12 7/22/02 12:24:13	10.26 10.26	12.24	9.89	0.78	6.76	14.98	4.87	ő
7/22/02 12:24:13	10.26	12.21	9.9	0.79	6.76	14.99	4.87	õ
7/22/02 12:24:14	10.26	12.24	9.89	0.79	6.76	14.99	4.87	ŏ
7/22/02 12:24:18	10.26	12.24	9,89	0.79	6.76	14.99	4.86	ō
7/22/02 12:24:19	10.26	12.21	9.89	0.8	6.76	14.99	4.86	Ō
7/22/02 12:24:21	10.26	12.21	9.9	0.79	6.76	14.99	4.86	0
7/22/02 12:24:22	10,26	12.24	9,89	0.8	6.76	15	4.86	0
7/22/02 12:24:23	10.26	12.21	9.9	0.81	6.76	14.99	4.86	0
7/22/02 12:24:24	10.26	12.21	9,9	0.79	6.76	15	4,85	0
7/22/02 12:24:26	10.26	12.24	9.89	0.78	6.76	14.99	4.85	0
7/22/02 12:24:27	10.26	12.24	9.89	0.79	6.76	15	4.85	0
7/22/02 12:24:28	10.26	12.21	9.89	0.8	6.76	15	4.85	0
7/22/02 12:24:29	10.26	12.21	9.89	0.79	6.76	14.99	4.85	0
7/22/02 12:24:31	10.26	12.24	9.89	0.79	6.76	14.99	4.85	0
7/22/02 12:24:32	10.26	12.21	9.89	0.78	6.76	14.99	4.85	0
7/22/02 12:24:33	10.27	12.21	9.89	0.79	6.76	15	4.85	0
7/22/02 12:24:35	10.26	12.21	9.89	0.78	6.76 e 7e	15	4.86	0
7/22/02 12:24:36	10.26	12.21 12.24	9.89 9.89	0.79 0.78	6.76 6.76	15 14.99	4.85 4.85	0 0
7/22/02 12:24:37	10.27 10.27	12.24	9,89 9.9	0.78	6.76 6.76	14.99	4.85 4.85	0
7/22/02 12:24:38	10.41	14.41	3.3	0.70	0.10	10	0 0	U

Date	mw3a	mw3b	mw3c	mw3d	mw3e	mw3f	canal min	gauge
7/22/02 12:24:40	10.26	12.21	9,9	0.78	6.76	15	4.85	0
7/22/02 12:24:41	10.27	12.21	9.9	0.8	6.76	14,99	4.85	0
7/22/02 12:24:42	10.26	12.21	9.9	0.78	6.76	15	4.85	0
7/22/02 12:24:43	10.26	12.24	9,9	0.78	6.76	15	4.85	0
7/22/02 12:24:45	10.27	12.21	9.9	0.8	6.76	15	4.85	0
7/22/02 12:24:46	10.27	12.24	9.9	0.79	6.76	15	4.85	0
7/22/02 12:24:47	10.26	12.24	9,9	0.79	6.76	14.99	4.86	0
7/22/02 12:24:48	10.26	12.21	9,9	0.79	6.76	14.99	4.85	0
7/22/02 12:24:50	10.26	12.21	9.9	0.79	6.76	14.99	4.85	0
7/22/02 12:24:51	10.26	12.21	9.9	0.79	6.76	15	4.85	0
7/22/02 12:24:52	10.26	12.21	9.89	0.78	6.76	14.99	4.85	0
7/22/02 12:24:55	10.27	12.21	9.89	0.78	6,76	15	4.84	0
7/22/02 12:24:56	10.27	12.21	9.9	0.8	6.76	15	4.85	0
7/22/02 12:24:57	10.27	12.24	9.9	0.79	6.76	15	4,85	0
7/22/02 12:24:59	10.27	12.19	9,9	0.79	6.76	15	4.85	0
7/22/02 12:25:00	10.26	12.19	9,89	0.8	6,76	15	4.86	0
7/22/02 12:25:01	10.26	12.21	9.9	0.79	6.76	15	4.85	Ō
	10.27	12.21	9.9	0.79	6.76	15	4.85	Õ
7/22/02 12:25:02		12.21	9.9	0.8	6.76	15	4.85	ō
7/22/02 12:25:04	10.26		9.9	0.8	6.76	15	4.85	õ
7/22/02 12:25:05	10.26	12.19	9.9 9.9	0.8	6.76	14.99	4.85	õ
7/22/02 12:25:06	10.26	12.21		0.8	6.76	15.01	4.84	Ő
7/22/02 12:25:07	10.26	12.21	9.9	0.79	6.76	15.01	4.85	ŏ
7/22/02 12:25:09	10.26	12.21	9,9		6.76	15.01	4.85	Ő
7/22/02 12:25:10	10.26	12.19	9.89	0.79			4.85	0 0
7/22/02 12:25:11	10.26	12.19	9.89	0.79	6,76	15	4.85	ŏ
7/22/02 12:25:12	10.27	12.19	9.9	0.79	6.76	15.01	4.85	ő
7/22/02 12:25:14	10.26	12.19	9,9	0.8	6.76	15 14.99	4.85	ō
7/22/02 12:25:15	10.27	12.19	9.9	0.79	6.76		4.85	0
7/22/02 12:25:16	10.27	12.21	9.9	0.79	6.76	15.01 15.01	4.85	0
7/22/02 12:25:17	10.26	12,19	9.9	0.79	6.76		4.85	ő
7/22/02 12:25:19	10.27	12.19	9.9	0.79	6.76	15		0
7/22/02 12:25:20	10.26	12.19	9.9	0.78	6.76	15.01	4.85 4.85	0
7/22/02 12:25:21	10.27	12.19	9.9	0.8	6.76	15.02 15.01	4.85	0
7/22/02 12:25:22	10.27	12.19	9.9	0.8	6.76			0
7/22/02 12:25:24	10.27	12.21	9.9	0.8	6.77	14.99	4.85	o
7/22/02 12:25:25	10.27	12.19	9.9	0.78	6.76	15	4.85	0
7/22/02 12:25:26	10.26	12.19	9,9	0.79	6.76	15.01	4.85 4.85	0
7/22/02 12:25:27	10.27	12.19	9.89	0.8	6.76	15.01 15.01	4.85	ŏ
7/22/02 12:25:30	10.26	12.19	9.89	0.79	6.76	15.01	4.84	0
7/22/02 12:25:32	10.26	12.19	9,89	0.78	6.76 8 76	15.01	4.84	0
7/22/02 12:25:33	10.26	12.19	9.9	0.78	6.76		4.84	0
7/22/02 12:25:34	10.26	12.19	9.9	0.79	6.76	15 15	4.84	0
7/22/02 12:25:35	10.27	12.19	9.89	0.79	6.76 e 7e	15.01	4.85	0
7/22/02 12:25:37	10.27	12.19	9.9	0.8	6.76		4.83	ŏ
7/22/02 12:25:38	10.27	12,19	9.89	0.8	6.77	15.02 15	4.85	0
7/22/02 12:25:39	10.26	12.17	9.9	0.79	6.76	15.01	4.85	Ő
7/22/02 12:25:40	10.26	12.15	9.9	0.79	6.77 6.77	15.01	4.84	0
7/22/02 12:25:42	10.27	12.19	9.9	0.79				0
7/22/02 12:25:43	10.26	12.19	9.9	0.78	6.76	15	4,85	0
7/22/02 12:25:44	10.27	12.19	9.9	0.79	6.76	15.01	4.85 4.84	0
7/22/02 12:25:45	10.27	12.19	9.9	0,79	6.76	15.02		
7/22/02 12:25:47	10.27	12.19	9.9	0.78	6.76	15.02	4.84	0
7/22/02 12:25:48	10.27	12.17	9.89	0.79	6.76	15.01 15.01	4.84	0
7/22/02 12:25:49	10.27	12.19	9.9	0,79	6.76		4.84	0
7/22/02 12:25:50	10.26	12.17	9,9	0.79	6.76	15.01	4.84	0
7/22/02 12:25:52	10.27	12.19	9.9	0.78	6.76	15.02	4.84	0
7/22/02 12:25:53	10.26	12.19	9,89	0.79	6.76	15.01	4.84	0
7/22/02 12:25:54	10.26	12.19	9.9	0.78	6.77	15.01	4.84	0
7/22/02 12:25:55	10.27	12,19	9.9	0,79	6.76	15.01	4.84	0
7/22/02 12:25:57	10.27	12.17	9,9	0.79	6.76	15.01	4.84	0
7/22/02 12:25:58	10.27	12.17	9.89	0.79	6.76	15.02	4.84	0
7/22/02 12:25:59	10.27	12.17	9.9	0.8	6.76	15	4.84	0
7/22/02 12:26:00	10.26	12.19	9.89	0.78	6.77	15.01	4.84	0
7/22/02 12:26:02	10.27	12.19	9.9	0.79	6.77	15.01	4.84	0
7/22/02 12:26:03	10.27	12.17	9.9	0.78	6.76	15.01	4.84	0
7/22/02 12:26:06	10.27	12.19	9.9	0.79	6.77	15.02	4.83	0
7/22/02 12:26:07	10.27	12.19	9.9	0.79	6.76	15.02	4.83	0
7/22/02 12:26:08	10.27	12.19	9.9	0.79	6.76	15.01	4.83	0
7/22/02 12:26:10	10.27	12.17	9.9	0,8	6.76	15.02	4.83	0
7/22/02 12:26:11	10.27	12.17	9.9	0.79	6.76	15.02	4.82	0
7/22/02 12:26:12	10.27	12.17	9.9	0.8	6.76	15	4.83	0
7/22/02 12:26:13	10.27	12.19	9.9	0.78	6.77	15.01	4.84	0
7/22/02 12:26:15	10.27	12.17	9.9	0.78	6.76	15.02	4.83	0
7/22/02 12:26:16	10.27	12.17	9.9	0.8	6.76	15.02	4.83	0

ſ

Date	mw3a	mw3b	mw3c	mw3d	mw3e	mw3f	canal iain	
7/22/02 12:26:17	10.27	12.15	9.9	0.8	6.76	15.02	4.83	0
7/22/02 12:26:18	10.27	12.17	9.9	0.79	6.77	15.01	4.83 4.83	0 0
7/22/02 12:26:20	10.26	12.17	9.9	0.79	6.76 6.77	15.01 15.02	4.03 4.83	0
7/22/02 12:26:21	10.27	12.17	9.9	0.8 0.79	6.77	15.02	4.83	ŏ
7/22/02 12:26:22	10.27	12.17 12.15	9.9 9.9	0.79	6.77	15.02	4.84	ŏ
7/22/02 12:26:23 7/22/02 12:26:25	10.27 10.26	12.15	9.9 9.9	0.8	6.76	15.02	4.84	ō
7/22/02 12:26:26	10.27	12.17	9.9	0.79	6.76	15.02	4.84	Ó
7/22/02 12:26:27	10.27	12.17	9.9	0.79	6.77	15.02	4.84	0
7/22/02 12:26:28	10.27	12.15	9.9	0,79	6.77	15.02	4.84	0
7/22/02 12:26:30	10.27	12.15	9.9	0.8	6.77	15.02	4.83	0
7/22/02 12:26:31	10.27	12.17	9.9	0.8	6.77	15	4.84	0
7/22/02 12:26:32	10.27	12.17	9,9	0.8	6.77	15.02	4.84	0
7/22/02 12:26:33	10.27	12.15	9.9	0,8	6.77	15	4.84	0
7/22/02 12:26:35	10.27	12.17	9.9	0.79	6.77	15.02	4.83	0
7/22/02 12:26:36	10.27	12.15	9.9	0.79	6.77	15.03	4.83 4.83	0 0
7/22/02 12:26:37	10.27	12.15	9.9	0,79 0.8	6.76 6.76	15.02 15.02	4.83	ŏ
7/22/02 12:26:38	10.27	12.17 12.17	9.9 9.9	0.8	6.77	15.02	4.83	õ
7/22/02 12:26:40 7/22/02 12:26:43	10.27 10.27	12.17	9.9	0.79	6.77	15.01	4.83	ō
7/22/02 12:26:44	10.27	12.15	9,9	0,79	6.77	15.02	4.83	0
7/22/02 12:26:45	10.27	12.13	9.9	0.8	6,76	15.01	4.83	0
7/22/02 12:26:46	10.27	12.15	9.9	0.8	6.76	15.02	4.82	0
7/22/02 12:26:48	10.27	12.15	9.9	0.79	6.77	15.01	4.83	0
7/22/02 12:26:49	10.27	12.17	9.9	0.8	6.76	15.01	4.82	0
7/22/02 12:26:50	10.27	12.17	9.9	0.8	6.77	15.01	4.83	0
7/22/02 12:26:51	10.27	12.15	9.9	0.8	6.76	15.02	4.82	0
7/22/02 12:26:53	10.27	12.15	9.9	0,8	6.77	15.02	4.83 4.83	0
7/22/02 12:26:54	10.27	12.17	9.9	0.8	6,77 e 77	15.02 15.01	4.83	0
7/22/02 12:26:55	10.27	12.15	9.9	0.79 0.79	6.77 6.77	15.01	4.83	ŏ
7/22/02 12:26:56 7/22/02 12:26:58	10.27 10.27	12.15 12.15	9,9 9,9	0.79	6.77	15.03	4.83	ŏ
7/22/02 12:26:59	10.27	12.15	9.9	0.81	6.77	15.04	4.83	Ō
7/22/02 12:27:00	10.27	12.15	9.9	0.8	6.77	15.02	4.84	0
7/22/02 12:27:01	10.27	12.15	9.9	0.79	6.77	15.03	4.83	0
7/22/02 12:27:03	10.27	12.15	9.9	0.8	6.77	15.02	4.83	0
7/22/02 12:27:04	10.27	12.17	9.9	0.8	6.77	15.02	4.83	0
7/22/02 12:27:05	10.27	12.17	9. 9	0,79	6.77	15.02	4.83	0
7/22/02 12:27:06	10.27	12.15	9.9	0.79	6.77	15.03	4.83	0
7/22/02 12:27:08	10.27	12.13	9.9	0.79	6.76	15.02	4.82 4.83	0 0
7/22/02 12:27:09	10.27	12.15	9.9	0.79 0.78	6.77 6.77	15.02 15.03	4.83	0
7/22/02 12:27:10	10.27 10.27	12.15 12.13	9.9 9.9	0.78	6.77	15.03	4.83	ō
7/22/02 12:27:11 7/22/02 12:27:13	10.27	12.15	9.9	0.79	6.77	15.02	4.83	ō
7/22/02 12:27:13	10.27	12.13	9.9	0,78	6.76	15.03	4,82	Ō
7/22/02 12:27:15	10.27	12.13	9.9	0.8	6.77	15.02	4.83	0
7/22/02 12:27:18	10.27	12.13	9,9	0.79	6.77	15.02	4.82	0
7/22/02 12:27:19	10.27	12.13	9.9	0,79	6.77	15.03	4.83	0
7/22/02 12:27:21	10.27	12.11	9.9	0.8	6.77	15.03	4.82	0
7/22/02 12:27:22	10.27	12.13	9.9	8.0	6.77	15.02	4.82	0
7/22/02 12:27:23	10.27	12.13	9.9	0.78	6.77	15.02	4.83	0 0
7/22/02 12:27:24	10.27	12.13	9.9	0.79 0.79	6.77 6.77	15.03 15.03	4.81 4.82	0
7/22/02 12:27:26 7/22/02 12:27:27	10.27 10.27	12.13 12.13	9.9 9.9	0.79	6.77	15.02	4.82	ŏ
7/22/02 12:27:28	10.27	12.13	9.9	0.8	6.77	15.02	4.82	õ
7/22/02 12:27:20	10.27	12.11	9,9	0.81	6.77	15.03	4.82	Ō
7/22/02 12:27:31	10.27	12.11	9.9	0.81	6.77	15.02	4.82	0
7/22/02 12:27:32	10.27	12.11	9.9	0.8	6.77	15.02	4.82	0
7/22/02 12:27:33	10.27	12.11	9.9	0.8	6.77	15.03	4.82	0
7/22/02 12:27:34	10.27	12.11	9.9	0.79	6.77	15.02	4.83	0
7/22/02 12:27:36	10.27	12.11	9.9	0.8	6.77	15.02	4.82	0
7/22/02 12:27:37	10.27	12.13	9.9	0.8	6.77	15.02	4.82	0
7/22/02 12:27:38	10.27	12.13	9.9	0.79	6.77	15.02	4.82	0
7/22/02 12:27:39	10.27	12.11	9.9 9,9	0,79 0.8	6.77 6.77	15.03 15.03	4.83 4.82	0 0
7/22/02 12:27:41	10.27 10.27	12.11 12.11	9.9 9.9	0.79	6.77	15.03	4.83	0
7/22/02 12:27:42 7/22/02 12:27:43	10.27	12.11	9.9	0.79	6.77	15.02	4.83	ŏ
7/22/02 12:27:44	10.27	12.11	9.9	0.8	6.77	15.03	4.83	õ
7/22/02 12:27:46	10.27	12.11	9.9	0.78	6.77	15.03	4.83	Ō
7/22/02 12:27:47	10.27	12.11	9.9	0.8	6.77	15.03	4.82	0
7/22/02 12:27:48	10.27	12.11	9.9	0.79	6.77	15.03	4.81	0
7/22/02 12:27:49	10.27	12.11	9.9	0.8	6.77	15.03	4.82	0
7/22/02 12:27:51	10.27	12.11	9.9	0.79	6.77	15.03	4.82	0
7/22/02 12:27:54	10.27	12.11	9.9	0.8	6.77	15.04	4.82	0

Date	тwЗa	mw3b	mw3c	mw3d	mw3e	mw3f	canal rain	+ -
7/22/02 12:27:55	10.27	12.11	9.9	0.79	6.77 8.77	15.03	4.83 4.82	0 0
7/22/02 12:27:56	10.27	12.11	9.9	0,79 0.78	6.77 6.77	15.03 15.03	4.82	ŏ
7/22/02 12:27:57	10.27 10.27	12.08 12.11	9.9 9.9	0.78	6.77	15.03	4.83	ō
7/22/02 12:27:59 7/22/02 12:28:00	10.27	12.11	9.9	0.79	6.77	15.03	4.83	0
7/22/02 12:28:01	10.27	12.08	9,9	0.79	6.77	15.03	4.83	0
7/22/02 12:28:02	10.27	12.11	9.9	0.79	6.77	15.04	4.83	0
7/22/02 12:28:04	10.27	12.11	9.9	0.78	6.77	15.04	4.83	0
7/22/02 12:28:05	10.27	12.11	9.9	0.79	6.77	15.03	4.83	0
7/22/02 12:28:06	10.27	12.11	9.9	0.8	6.77	15.04	4.83	0
7/22/02 12:28:07	10.27	12.11	9.9	0.79	6.77	15.04	4.83	0
7/22/02 12:28:09	10.27	12.11	9.9	0.78	6.77	15.04	4.83	0 0
7/22/02 12:28:10	10.27	12.11	9.9	0.8	6.77	15.04 15.03	4.83 4.84	0
7/22/02 12:28:11	10.27	12.08	9.9 9.9	0.79 0.79	6.77 6.77	15.03	4.83	ō
7/22/02 12:28:12	10.27 10.27	12.11 12.11	9.9	0.75	6.77	15.03	4.84	0
7/22/02 12:28:14 7/22/02 12:28:15	10.27	12.08	9.9	0.78	6.77	15.03	4.83	0
7/22/02 12:28:16	10.27	12.11	9,9	0.8	6.77	15.03	4.83	0
7/22/02 12:28:17	10.27	12.11	9.9	0.8	6.77	15.04	4.84	0
7/22/02 12:28:19	10.27	12.08	9.9	0.78	6.77	15.03	4.83	0
7/22/02 12:28:20	10.27	12.11	9,9	0.78	6.77	15.03	4.84	0
7/22/02 12:28:21	10.27	12.08	9.9	0.79	6.77	15.04	4.84	0
7/22/02 12:28:22	10.27	12.08	9.9	0.78	6.77	15.03	4.84	0 0
7/22/02 12:28:24	10.27	12.11	9.9	0.79	6.77	15.03 15.03	4.84 4.83	0
7/22/02 12:28:25	10.27	12.08	9.9	0.79	6.77 6.77	15.03	4.84	ŏ
7/22/02 12:28:26	10.27	12.06 12.11	9.9 9,9	0.79 0.79	6.77	15.04	4.84	õ
7/22/02 12:28:27	10.27 10.27	12.11	9.9	0.79	6.77	15.04	4.84	ō
7/22/02 12:28:30 7/22/02 12:28:32	10.27	12.11	9,9	0.79	6.77	15.03	4.84	Ó
7/22/02 12:28:33	10.27	12.11	9.9	0.79	6.77	15.03	4.84	0
7/22/02 12:28:34	10.27	12.06	9.9	0.78	6.77	15.04	4.84	0
7/22/02 12:28:35	10.27	12.08	9.9	0.79	6,77	15.03	4.84	0
7/22/02 12:28:37	10.27	12.08	9.9	0.78	6.77	15.03	4.84	0
7/22/02 12:28:38	10.27	12.11	9.9	0.79	6.77	15.04	4.84	0
7/22/02 12:28:39	10.27	12.11	9.9	0.79	6.77	15.04	4.84 4.84	0
7/22/02 12:28:40	10.27	12.11	9.9	0.8	6.77 6.77	15.04 15.04	4.84 4.84	0
7/22/02 12:28:42	10.27	12.08	9.9 9.9	0.8 0.78	6.77	15.04	4.84	ő
7/22/02 12:28:43	10.27 10.27	12.08 12.11	9,9	0.8	6.77	15.03	4.84	Ō
7/22/02 12:28:44 7/22/02 12:28:45	10.27	12.08	9.9	0,79	6.77	15.04	4.83	0
7/22/02 12:28:47	10.27	12.08	9.9	0.78	6.77	15.03	4.84	0
7/22/02 12:28:48	10.27	12.08	9.9	0,8	6.77	15.03	4.83	Ó
7/22/02 12:28:49	10.27	12.08	9.9	0.79	6.77	15.03	4.84	0
7/22/02 12:28:50	10.27	12.08	9.9	0.79	6.77	15.04	4.84	0
7/22/02 12:28:52	10.27	12.08	9.9	0.79	6.77	15.04	4.84	0 0
7/22/02 12:28:53	10.27	12.06	9.9	0,79	6.77 877	15.04 15.03	4.84 4.84	0
7/22/02 12:28:54	10.27	12.11	9.9	0.8 0.8	6.77 6.77	15.04	4.84	Ö
7/22/02 12:28:55	10.27	12.11 12.08	9.9 9.9	0.79	6.77	15.04	4,84	õ
7/22/02 12:28:57 7/22/02 12:28:58	10.27 10.27	12.00	9.9	0.79	6.77	15.04	4.84	Ó
7/22/02 12:28:59	10.27	12.08	9.9	0.79	6.77	15.03	4.84	0
7/22/02 12:29:00	10.27	12.08	9.9	0.79	6.77	15.04	4.84	0
7/22/02 12:29:02	10.27	12.11	9.9	0.78	6.77	15.04	4.85	0
7/22/02 12:29:03	10.27	12.08	9.9	0.78	6.77	15.04	4.84	0
7/22/02 12:29:06	10,27	12.08	9.9	0.79	6.77	15.03	4.85	0 0
7/22/02 12:29:07	10.28	12.08	9.9	0.79	6.77 6.77	15.04 15.04	4.85 4,85	0
7/22/02 12:29:08	10.27	12.08	9.9 9.9	0.79 0.79	6.77	15.04	4.85	Ő
7/22/02 12:29:10	10.27 10.27	12.08 12.11	9.9	0.79	6.77	15.04	4.85	õ
7/22/02 12:29:11 7/22/02 12:29:12	10.27	12.08	9.9	0.78	6.77	15.04	4.85	Ō
7/22/02 12:29:12	10.28	12.11	9,9	0.78	6.77	15.04	4.85	0
7/22/02 12:29:15	10.27	12.08	9.9	0,78	6,77	15.03	4,85	0
7/22/02 12:29:16	10.27	12.08	9.9	0.78	6.77	15.04	4.85	0
7/22/02 12:29:17	10.28	12.06	9.9	0.78	6.77	15.03	4.85	0
7/22/02 12:29:18	10.27	12.06	9.9	0.78	6.77	15.04	4.85	0
7/22/02 12:29:20	10.27	12.08	9.9	0.79	6.77	15.04	4.85	0
7/22/02 12:29:21	10.27	12.06	9.9	0.79	6.77 6.77	15.04 15.04	4.84	0 0
7/22/02 12:29:22	10.28	12.08	9.9	0.78 0.79	6.77 6.77	15.04 15.04	4.85 4.85	0
7/22/02 12:29:24	10.28	12.06 12.08	9.9 9.9	0.79	6.77	15.04	4.84	ŏ
7/22/02 12:29:25 7/22/02 12:29:26	10.27 10.28	12.06	9.9	0.15	6.77	15.04	4.85	ŏ
7/22/02 12:29:27	10.28	12.00	9.9	0.8	6.77	15.04	4.84	0
7/22/02 12:29:29	10.27	12.08	9.9	0.79	6.77	15.04	4.84	0
7/22/02 12:29:30	10.27	12.06	9.9	0.79	6.77	15.05	4.84	0

i,

				- /				
Date	mw3a	mw3b	mw3c	mw3d 0.78	mw3e 6.77	mw3f 15.04	canal lain : 4.84	gauge 0
7/22/02 12:29:31 7/22/02 12:29:32	10.28 10.28	12.06 12.08	9,9 9,9	0.78	6.77	15.04	4.84	ŏ
7/22/02 12:29:32	10.20	12.06	9.9	0.78	6.77	15.04	4.84	õ
7/22/02 12:29:35	10.28	12.06	9.9	0.79	6.77	15.05	4.84	0
7/22/02 12:29:36	10.28	12.06	9.9	0.79	6.77	15.04	4.84	0
7/22/02 12:29:37	10.28	12.06	9.9	0.79	6.77	15.04	4.84	0
7/22/02 12:29:38	10.28	12.06	9.9	0.79	6.77	15.04	4.84	0
7/22/02 12:29:41	10.28	12.06	9.9	0.78	6.77	15.03	4.84	0 0
7/22/02 12:29:43	10.28	12.06	9.9	0.79	6.77 6.77	15.04 15.04	4.84 4.84	ŏ
7/22/02 12:29:44	10.28 10.27	12.04 12.06	9.9 9.9	0.79 0.8	6.77	15.04	4.84	ŏ
7/22/02 12:29:45 7/22/02 12:29:46	10.28	12.00	9.9	0.79	6.77	15.04	4.84	Ō
7/22/02 12:29:48	10.28	12.04	9.9	0,79	6.77	15.04	4.84	0
7/22/02 12:29:49	10.28	12.06	9.9	0.8	6.77	15.04	4.84	0
7/22/02 12:29:50	10.28	12.04	9.9	0.79	6.77	15.04	4.84	0
7/22/02 12:29:52	10.28	12.04	9,9	0.8	6.77	15.04	4.84	0
7/22/02 12:29:53	10.28	12.04	9.9	0.8	6,77	15.04	4.84	0
7/22/02 12:29:54	10.28	12.04	9.9	0.8	6.77 6.77	15.04 15.04	4.84 4.84	0
7/22/02 12:29:55	10.28 10.28	12.04 12.06	9.9 9.9	0.8 0.8	6.77	15.04	4.84	õ
7/22/02 12:29:57 7/22/02 12:29:58	10.28	12.00	9.9	0.8	6.77	15.04	4.84	ō
7/22/02 12:29:59	10.27	12.06	9.9	0.8	6.77	15.04	4.83	0
7/22/02 12:30:00	10.28	12.06	9.9	0.8	6.77	15.04	4.84	0
7/22/02 12:30:02	10.28	12.06	9.9	0.79	6,77	15.04	4.84	0
7/22/02 12:30:03	10.27	12.06	9.9	0.8	6.77	15.04	4.84	0
7/22/02 12:30:04	10.28	12.06	9.9	0.79	6.77	15.04	4.84	0
7/22/02 12:30:05	10.28	12.04	9.9	0.8	6,77	15.04	4.84	0 0
7/22/02 12:30:07	10.28	12.04	9.9	0.79	6.77 6.77	15.03 15.03	4.84 4.84	0
7/22/02 12:30:08	10.27 10.28	12.04 12.04	9.9 9.9	0:8 0.78	6.77	15.04	4.84	ŏ
7/22/02 12:30:09 7/22/02 12:30:10	10.28	12.04	9,9	0.79	6.77	15.04	4.84	ō
7/22/02 12:30:11	10.28	12.04	9.9	0.8	6.77	15.04	4.83	0
7/22/02 12:30:13	10.28	12.04	9,9	0.8	6.77	15.04	4.84	0
7/22/02 12:30:14	10.28	12.06	9.9	0.79	6.77	15.03	4.83	0
7/22/02 12:30:15	10.28	12.04	9.9	0.79	6.77	15.03	4.83	0 0
7/22/02 12:30:18	10.28	12.04 12.02	9.9 9.9	0.79 0.8	6.77 6.78	15.04 15.05	4.83 4.83	0
7/22/02 12:30:19 7/22/02 12:30:21	10.28 10.28	12.02	9,9	0.79	6.77	15.04	4.83	Ō
7/22/02 12:30:21	10.28	12.02	9.9	0.8	6.77	15.04	4.83	0
7/22/02 12:30:23	10.28	12.04	9.9	0.79	6.77	15.04	4.83	0
7/22/02 12:30:25	10.28	12.04	9.9	0.8	6.77	15.04	4.83	0
7/22/02 12:30:26	10.28	12.02	9.9	0.8	6,78	15.04	4.83	0
7/22/02 12:30:27	10.28	12.02	9.9	0.79	6.77	15.04 15.04	4.83 4.83	0 0
7/22/02 12:30:28	10.28 10.28	12.04 12.02	9.9 9.9	0.78 0.8	6.77 6.77	15.05	4.83	Ő
7/22/02 12:30:30 7/22/02 12:30:31	10.28	12.02	9.9	0.8	6.77	15.05	4.83	õ
7/22/02 12:30:32	10.28	12.04	9,9	0.79	6.77	15.04	4.83	0
7/22/02 12:30:33	10.28	12.04	9.9	0,79	6.77	15.05	4.82	0
7/22/02 12:30:35	10.28	12	9.9	0.79	6.78	15.05	4.83	0
7/22/02 12:30:36	10.28	12.02	9.91	0.79	6.77	15.04	4.82 4.82	0 0
7/22/02 12:30:37	10.28	12	9.9 9.9	0.78 0.79	6.77 6.77	15.04 15.05	4.82	0
7/22/02 12:30:38 7/22/02 12:30:40	10.28 10.28	12.04 12.02	9.9	0.79	6.77	15.05	4.82	Ō
7/22/02 12:30:40	10.28	12.02	9,9	0.78	6.78	15.04	4.83	0
7/22/02 12:30:42	10.28	12	9.91	0.79	6.77	15.05	4.82	0
7/22/02 12:30:43	10.28	12.02	9.9	0.79	6.77	15.04	4.82	0
7/22/02 12:30:44	10,28	12	9,9	0.79	6.77	15.05	4.82	0
7/22/02 12:30:46	10.28	12.02	9.9	0.8	6.77	15.05	4.82 4.82	0 0
7/22/02 12:30:47	10.28	12 12.02	9.9 9.9	0.79 0.79	6.77 6.77	15.04 15.04	4.82	ő
7/22/02 12:30:48 7/22/02 12:30:50	10.28 10.28	12.02	9,91	0.79	6.77	15.05	4.82	õ
7/22/02 12:30:51	10.28	12.02	9.9	0.79	6.77	15.05	4.82	0
7/22/02 12:30:54	10.28	12.02	9,91	0.79	6.78	15.04	4,82	0
7/22/02 12:30:55	10.28	12	9.91	0.79	6.78	15.04	4.82	0
7/22/02 12:30:56	10.28	12.02	9.9	0.78	6.77	15.04	4.82	0
7/22/02 12:30:58	10.28	12	9.9	0.78	6.78	15.04 15.04	4.82 4.82	0 0
7/22/02 12:30:59	10.28	11.98 12	9.9 9.9	0.8 0.78	6.78 6.78	15.04 15.05	4.82 4.82	0
7/22/02 12:31:00 7/22/02 12:31:01	10.28 10.28	12	9.9 9.9	0.79	6.78	15.04	4.82	ŏ
7/22/02 12:31:03	10.28	12	9,9	0.78	6.77	15.04	4.82	0
7/22/02 12:31:04	10.28	12	9.9	0.78	6.77	15.05	4.82	0
7/22/02 12:31:05	10.28	12	9.9	0.78	6.78	15.05	4.82	0
7/22/02 12:31:06	10.28	12	9,91	0.79	6.77	15.05	4.82	0 0
7/22/02 12:31:08	10.28	12	9.9	0.79	6.77	15.05	4.81	U

÷

Date	mw3a	mw3b	mw3c	mw3d	mw3e	mw3f	canal lain	
7/22/02 12:31:09	10.28	12	9.91	0.79	6.78	15.05 15.05	4.82 4.82	0 0
7/22/02 12:31:10	10.28 10.28	11.98 12	9.9 9.91	0.8 0.79	6.77 6.78	15.05	4.81	ŏ
7/22/02 12:31:11 7/22/02 12:31:13	10.28	12.02	9.9	0.79	6.78	15.05	4.81	Ō
7/22/02 12:31:14	10.28	12	9.9	0.8	6.78	15.04	4.82	0
7/22/02 12:31:15	10.28	12	9.9	0.78	6.78	15.05	4.82	0
7/22/02 12:31:16	10.28	12	9.9	0.8	6.78	15.04	4.81	0
7/22/02 12:31:18	10.28	12	9.9	0.8	6.78	15.05	4.82	0 0
7/22/02 12:31:19	10.28	11.98	9.9	0.79	6.78 6.77	15.05 15.05	4.82 4.82	0
7/22/02 12:31:20	10.28 10.28	12.02 12	9,91 9,91	0.79 0.8	6.78	15.05	4.82	ŏ
7/22/02 12:31:21 7/22/02 12:31:23	10.28	11.98	9.9	0.78	6.78	15.04	4.82	Ō
7/22/02 12:31:24	10.28	11.98	9.9	0.79	6.78	15.05	4.81	0
7/22/02 12:31:25	10.28	11.98	9.9	0.79	6.78	15.04	4.81	0
7/22/02 12:31:26	10.28	11.98	9,9	0.79	6.78	15.05	4.81	0
7/22/02 12:31:29	10.28	12.02	9.91	0.79	6.78	15.05	4,81 4.81	0 0
7/22/02 12:31:31	10.28	11.98	9.9	0,78 0.79	6.78 6.78	15.06 15.05	4.81	0
7/22/02 12:31:32	10.28 10.28	11.98 11.98	9.91 9.91	0.79	6.78	15.05	4.81	ŏ
7/22/02 12:31:33 7/22/02 12:31:34	10.28	11.98	9.9	0.78	6.78	15.05	4.81	Ō
7/22/02 12:31:36	10.28	11.98	9.91	0.78	6.78	15.05	4.81	0
7/22/02 12:31:37	10.28	11.98	9.91	0.79	6.78	15,05	4.81	0
7/22/02 12:31:38	10.28	11.98	9.91	0.79	6.78	15.04	4.81	0
7/22/02 12:31:39	10.28	11.98	9.91	0.78	6.78	15.05	4.81	0 0
7/22/02 12:31:41	10.28	11.98	9.9	0.79	6.78 6.78	15.05 15.05	4.81 4.81	0
7/22/02 12:31:42 7/22/02 12:31:43	10.28 10.28	11.98 11.98	9.91 9,9	0.79 0.78	6.78	15.05	4.81	ŏ
7/22/02 12:31:43	10.28	11.95	9.91	0.79	6.78	15.05	4,81	ō
7/22/02 12:31:46	10.28	11.95	9.91	0.79	6.78	15.04	4.81	0
7/22/02 12:31:47	10.28	11.98	9.91	0.79	6.78	15.05	4.82	0
7/22/02 12:31:48	10.28	11.95	9.9	0.79	6.78	15.05	4.82	0
7/22/02 12:31:49	10.28	11.95	9,91	0.79	6.78	15.05	4.81	0 0
7/22/02 12:31:51	10.28	11.95	9.9	0.78 0.79	6.78 6.78	15.05 15.05	4.82 4.81	0
7/22/02 12:31:52	10.28 10.28	11.95 11.93	9.9 9.9	0.79	6.78	15.05	4.81	ŏ
7/22/02 12:31:53 7/22/02 12:31:54	10.28	11.95	9,91	0.78	6.77	15.05	4.81	Ó
7/22/02 12:31:56	10.28	11.95	9.9	0.79	6.78	15.05	4.82	0
7/22/02 12:31:57	10.28	11.98	9.9	0.79	6.78	15.05	4.81	0
7/22/02 12:31:58	10.28	11.98	9.91	0.79	6.78	15.06	4.81	0
7/22/02 12:31:59	10.28	11.98	9.9	0.79	6.78 8 77	15.06 15.05	4.81 4.81	0 0
7/22/02 12:32:01	10.28	11,98 11,95	9.91 9.91	0.79 0.78	6.77 6.78	15.05	4.81	Ö
7/22/02 12:32:02 7/22/02 12:32:03	10.28 10.28	11.95	9,91	0.77	6.78	15.05	4.81	ō
7/22/02 12:32:06	10.28	11.98	9.91	0.78	6.78	15.05	4.81	0
7/22/02 12:32:07	10.28	11.95	9.9	0,79	6.78	15.05	4.81	0
7/22/02 12:32:09	10.28	11.95	9.9	0.78	6.77	15.05	4.81	0
7/22/02 12:32:10	10.28	11.95	9.91	0.79	6.78	15.05	4.81 4.81	0 0
7/22/02 12:32:11	10.28	11.95 11.95	9.91 9.91	0.79 0.79	6.78 6.77	15.05 15.04	4.81	0
7/22/02 12:32:12 7/22/02 12:32:14	10.28 10.28	11.95	9.91	0.78	6.78	15.05	4.81	ő
7/22/02 12:32:15	10.28	11.95	9.91	0.78	6.78	15.05	4.81	Ó
7/22/02 12:32:16	10.28	11.95	9.91	0.78	6.78	15.05	4.81	0
7/22/02 12:32:17	10.28	11.93	9.91	0,78	6.78	15.05	4.81	0
7/22/02 12:32:19	10.28	11.93	9,9	0.79	6.78	15.05	4.81	0
7/22/02 12:32:20	10.28	11.93	9.9	0.79	6.78 6.78	15.05 15.05	4.8 4.81	0 0
7/22/02 12:32:21	10.28 10.28	11.95 11.95	9.91 9.91	0.78 0.79	6.78	15.05	4.81	ő
7/22/02 12:32:22 7/22/02 12:32:24	10.28	11.93	9.91	0.79	6.78	15.05	4.81	ŏ
7/22/02 12:32:25	10.28	11.95	9.91	0.78	6,78	15.06	4,81	0
7/22/02 12:32:26	10.28	11.95	9.91	0.78	6.78	15.05	4.81	0
7/22/02 12:32:27	10.28	11.95	9.9	0.79	6.78	15.06	4.81	0
7/22/02 12:32:29	10.28	11.93	9.91	0.79	6.78	15.06	4.81	0
7/22/02 12:32:30	10.28	11.93	9.91	0.78	6.78 6.78	15.04 15.05	4.81 4.8	0 0
7/22/02 12:32:31	10.29 10.29	11.95 11.93	9.91 9.91	0.79 0.79	6.78	15.05	4.0	0
7/22/02 12:32:32 7/22/02 12:32:34	10.29	11.93	9.91	0.79	6.78	15.05	4.81	ŏ
7/22/02 12:32:35	10.29	11.93	9.9	0.79	6.78	15.05	4.81	Ō
7/22/02 12:32:36	10.28	11.95	9.9	0.8	6.78	15.05	4.81	0
7/22/02 12:32:37	10.28	11.93	9,91	0.79	6.78	15.05	4.81	0
7/22/02 12:32:39	10.29	11.93	9.91	0.79	6.78	15.05	4.81	0
7/22/02 12:32:42	10.28	11.93	9.91	0.79	6.78 6.79	15.05 15.06	4,81 4.81	0 0
7/22/02 12:32:43	10.28 10.28	11.95 11.93	9.91 9.91	0.79 0.79	6.79	15.06	4.81	0
7/22/02 12:32:44 7/22/02 12:32:45	10.28	11.93	9.91	0.78	6.79	15.06	4.81	ŏ
1/22/02 12.02.40	.0.20		1					

/

_	_						1	
Date	mw3a	mw3b 11.93	mw3c 9.91	mw3d 0.78	mw3e 6.78	mw3f 15.05	canal Jain 4.81	igauge 0
7/22/02 12:32:47 7/22/02 12:32:48	10.28 10.28	11.93	9.91	0.79	6.78	15.06	4.81	ŏ
7/22/02 12:32:49	10,29	11.95	9.91	0.79	6.78	15.05	4.81	0
7/22/02 12:32:50	10.29	11.93	9.91	0.79	6.78	15.06	4.81	0
7/22/02 12:32:52	10.29	11.91	9.91	0.79	6.78	15.05	4,81	0 0
7/22/02 12:32:53 7/22/02 12:32:54	10.28 10.28	11.93 11.91	9.91 9.9	0.79 0.79	6.78 6.78	15.05 15.05	4.81 4.81	0
7/22/02 12:32:55	10.29	11.91	9.91	0.78	6.78	15.05	4.8	ō
7/22/02 12:32:57	10.28	11.91	9.91	0.78	6.78	15.06	4.81	0
7/22/02 12:32:58	10.29	11.93	9.91	0.79	6.78	15.05	4.81	0
7/22/02 12:32:59	10.29	11.93	9.91	0.79	6.78	15.05	4.81	0
7/22/02 12:33:00	10.29 10.29	11.91 11.93	9.9 9.91	0.79 0.79	6.78 6.78	15.05 15.06	4.81 4.81	0 0
7/22/02 12:33:02 7/22/02 12:33:03	10.29	11.93	9.91	0.78	6.78	15.05	4.81	ō
7/22/02 12:33:04	10.29	11.93	9.91	0.78	6.78	15.05	4.81	0
7/22/02 12:33:05	10.29	11.93	9.91	0.79	6.78	15.05	4.81	0
7/22/02 12:33:07	10.29	11.93	9.91	0.79	6.78	15.06	4.81	0
7/22/02 12:33:08	10.29 10.29	11.91 11.91	9.91 9.91	0.79 0.79	6.78 6.78	15.05 15.06	4.81 4.81	0 0
7/22/02 12:33:09 7/22/02 12:33:10	10.29	11.91	9,9	0.8	6.78	15.05	4.81	ŏ
7/22/02 12:33:12	10.29	11.93	9.91	0.79	6.78	15.05	4.81	0
7/22/02 12:33:13	10.28	11.93	9.91	0.8	6.78	15.05	4.81	0
7/22/02 12:33:14	10.29	11.93	9.91	0.78	6.78	15.05	4.81	0 0
7/22/02 12:33:17 7/22/02 12:33:19	10.28 10.29	11.91 11.91	9.91 9.91	0.79 0.79	6.78 6.78	15.06 15.05	4.81 4.81	0
7/22/02 12:33:19	10.29	11.91	9.9	0.78	6.78	15.05	4.81	ŏ
7/22/02 12:33:21	10.29	11.91	9.91	0.78	6.78	15.05	4.81	0
7/22/02 12:33:22	10.29	11.91	9.91	0.79	6.78	15.06	4.81	0
7/22/02 12:33:24	10.29	11.91	9.9	0.78	6.78	15.06	4.81	0
7/22/02 12:33:25	10.28 10.29	11.89 11.91	9.91 9.91	0.79 0.79	6.78 6.78	15.06 15.05	4.81 4.81	0 0
7/22/02 12:33:26 7/22/02 12:33:27	10.29	11.91	9.91	0.78	6.79	15.06	4.81	õ
7/22/02 12:33:29	10.29	11.91	9.91	0.79	6.79	15.05	4.81	0
7/22/02 12:33:30	10.29	11.91	9.91	0.79	6.78	15.05	4.81	0
7/22/02 12:33:31	10.29	11.89	9.91	0.79	6.78	15.05	4.81	0
7/22/02 12:33:32 7/22/02 12:33:33	10.29 10.29	11.91 11.91	9.91 9.91	0.79 0.79	6.79 6.78	15.05 15.06	4.82 4.81	0 0
7/22/02 12:33:35	10.29	11.91	9.91	0.79	6.78	15.05	4.82	õ
7/22/02 12:33:36	10.29	11,91	9.9	0,79	6.79	15.05	4.81	0
7/22/02 12:33:37	10.29	11.91	9.9	0.79	6,79	15.05	4.81	0
7/22/02 12:33:38	10.29	11.89	9.91	0.78 0.79	6.78 6.79	15.06 15.05	4.81 4.81	0 0
7/22/02 12:33:40 7/22/02 12:33:41	10.29 10.29	11.91 11.89	9.91 9.91	0.79	6.78	15.05	4.81	0
7/22/02 12:33:42	10.29	11.89	9.91	0.79	6,78	15.05	4.81	0
7/22/02 12:33:43	10.29	11.89	9.91	0.79	6.78	15.05	4.81	0
7/22/02 12:33:45	10.29	11.89	9.91	0.79	6,78	15.06	4.81	0
7/22/02 12:33:46 7/22/02 12:33:47	10.29 10.29	11.9 1 11.91	9.91 9.91	0.8 0.79	6.78 6.79	15.06 15.06	4.81 4.82	0 0
7/22/02 12:33:48	10.29	11.89	9.91	0.79	6.78	15.06	4,82	ő
7/22/02 12:33:50	10.29	11.91	9.91	0.78	6.78	15.06	4.82	0
7/22/02 12:33:51	10.29	11.93	9.91	0.78	6.78	15.06	4.82	0
7/22/02 12:33:54	10.29	11.91	9.91	0.79	6.79	15.05	4.82	0
7/22/02 12:33:55 7/22/02 12:33:57	10.29 10.29	11.89 11.89	9.91 9.91	0.79 0.79	6.78 6.78	15.05 15.06	4.82 4.82	0
7/22/02 12:33:58	10.29	11.91	9.91	0.79	6.78	15.06	4.82	ō
7/22/02 12:33:59	10.29	11.89	9.91	0.78	6.78	15.06	4.82	0
7/22/02 12:34:00	10.29	11.89	9.91	0.79	6.78	15.05	4.83	0
7/22/02 12:34:01	10.29	11.89	9.91 9.91	0.79 0.79	6.78 6.79	15.06 15.05	4.82 4.82	0 0
7/22/02 12:34:03 7/22/02 12:34:04	10.29 10,29	11.89 11.89	9.91	0.79	6.78	15.05	4.82	0
7/22/02 12:34:05	10.29	11.89	9.91	0.79	6.79	15.06	4.83	ō
7/22/02 12:34:06	10.29	11.89	9.91	0.79	6.78	15.06	4.83	Ð
7/22/02 12:34:08	10.29	11.89	9.91	0.79	6.78	15.06	4.83	0
7/22/02 12:34:09	10.29	11.89 11.89	9.91 9.91	0.79 0.79	6.79 6.79	15.06 15.06	4.83 4.83	0 0
7/22/02 12:34:10 7/22/02 12:34:11	10.29 10.29	11.89	9.91 9.91	0.79	6.79	15.06	4.83	0
7/22/02 12:34:13	10.29	11.87	9.91	0.79	6.78	15.05	4.83	ō
7/22/02 12:34:14	10.29	11.89	9.91	0.78	6.79	15.06	4.82	0
7/22/02 12:34:15	10.29	11.89	9.91	0.79	6.78	15.06	4.82	0
7/22/02 12:34:16	10.29 10.29	11.89 11.89	9.91 9.91	0.78 0.79	6.78 6.79	15.06 15,06	4.82 4.82	0 0
7/22/02 12:34:18 7/22/02 12:34:19	10.29	11.89	9.91	0.79	6.79	15.06	4.82	0
7/22/02 12:34:20	10.29	11.89	9.91	0.78	6.79	15.06	4.82	0
7/22/02 12:34:22	10.29	11.87	9.91	0.79	6.78	15.06	4.82	0

N:\HYDRO\NAPILES\GGATE 99.0010.007\APT Report\Appendices\Hydrographs\GG3APTrainfall.xls / GG3APTrainfall.xls / GG3722

۲ د .

Date	mw3a	mw3b	mw3c	mw3d	mw3e	mw3f	canal lain	• -
7/22/02 12:34:23	10.29	11.89	9.91	0.79	6.79	15.06	4.82 4.82	0
7/22/02 12:34:24	10.29	11.87	9.91	0.78	6.79 6.78	15.06 15.05	4.82	ů ů
7/22/02 12:34:25	10.29 10.29	11.89 11.89	9.91 9.91	0.78 0.79	6.78	15.06	4.82	ō
7/22/02 12:34:27	10.29	11.89	9.92	0.79	6.79	15.06	4.82	ō
7/22/02 12:34:30 7/22/02 12:34:31	10.29	11.89	9.91	0.78	6.79	15.06	4.82	ō
7/22/02 12:34:31	10.29	11.87	9.91	0.78	6.79	15.06	4.83	0
7/22/02 12:34:33	10.29	11.87	9.91	0.78	6.79	15.07	4.83	0
7/22/02 12:34:34	10.29	11.87	9.92	0.78	6.79	15.06	4.82	0
7/22/02 12:34:36	10.29	11.89	9.92	0.78	6,79	15.05	4.83	0
7/22/02 12:34:37	10.29	11.89	9,91	0.78	6.79	15.05	4.82	0
7/22/02 12:34:38	10.29	11.89	9.91	0.77	6.79	15.05	4.82	0
7/22/02 12:34:39	10.29	11.89	9.91	0.77	6.78	15.06	4.83	0
7/22/02 12:34:41	10.29	11.87	9.91	0.77	6.78	15.06	4.83 4.82	0 0
7/22/02 12:34:42	10.29	11.89	9,91	0.77	6.79 6.79	15.06 15.05	4.82	0
7/22/02 12:34:43	10.29	11.89	9.92 9.91	0.78 0.77	6.78	15.06	4.83	ő
7/22/02 12:34:44	10.29 10.29	11.89 11.87	9.91	0.78	6.79	15.06	4.83	ō
7/22/02 12:34:46 7/22/02 12:34:47	10.29	11.87	9.92	0.78	6.79	15.05	4.83	Ō
7/22/02 12:34:48	10.29	11.87	9.91	0.78	6.79	15.06	4.83	0
7/22/02 12:34:49	10.29	11.85	9,91	0.77	6,79	15.06	4.83	0
7/22/02 12:34:51	10.29	11.87	9.91	0.77	6,79	15.06	4.83	0
7/22/02 12:34:52	10.29	11.89	9.91	0.77	6.79	15.06	4.83	0
7/22/02 12:34:53	10.29	11.87	9.91	0.77	6,78	15.06	4.83	0
7/22/02 12:34:55	10.29	11.89	9.92	0.78	6.79	15.05	4.83	0
7/22/02 12:34:57	10.29	11.89	9,92	0.78	6.79	15.06	4.84	0
7/22/02 12:34:59	10.29	11.89	9.92	0.79	6.79	15,06	4.83	0 0
7/22/02 12:35:01	10.29	11.87	9.91	0.78	6.79	15.06	4,83 4,83	0
7/22/02 12:35:03	10.29	11.89	9.92	0.79	6.79 6.79	15.05 15.06	4.83	0
7/22/02 12:35:05	10.29	11.89 11.89	9,92 9.91	0.78 0.79	6.79	15.06	4.83	ŏ
7/22/02 12:35:07 7/22/02 12:35:09	10.29 10.2 9	11.89	9,92	0.8	6.79	15.05	4.83	ŏ
7/22/02 12:35:09	10.25	11.89	9,92	0.79	6.79	15.05	4.82	0
7/22/02 12:35:13	10.29	11.87	9.92	0.79	6.79	15.05	4.83	0
7/22/02 12:35:15	10.29	11.87	9,92	0.79	6.79	15.06	4.83	0
7/22/02 12:35:18	10.29	11.87	9.91	0.79	6.79	15.06	4.83	0
7/22/02 12:35:20	10.29	11.87	9.91	0.79	6.79	15.06	4.82	0
7/22/02 12:35:21	10.29	11.85	9.92	0.78	6.79	15.05	4.83	0
7/22/02 12:35:23	10.29	11.87	9.92	0.78	6,79	15.04	4.83	0
7/22/02 12:35:25	10.29	11.87	9.91	0.79	6.79	15.05	4.83	0
7/22/02 12:35:27	10.29	11.87	9,92	0.78	6.79 6.70	15.06 15.06	4.83 4.82	0
7/22/02 12:35:29	10.29	11.85	9.92 9.92	0,79 0.79	6.79 6.79	15.06	4.83	Ő
7/22/02 12:35:31 7/22/02 12:35:33	10.29 10.3	11.87 11.87	9.92	0.79	6.79	15.06	4.83	õ
7/22/02 12:35:35	10.3	11.85	9.92	0.78	6.79	15.05	4.83	ō
7/22/02 12:35:37	10.29	11.85	9.92	0.78	6.79	15.06	4.82	0
7/22/02 12:35:39	10.3	11.85	9.92	0.79	6.79	15.05	4.82	0
7/22/02 12:35:41	10.3	11.85	9.92	0.78	6.79	15.06	4.82	0
7/22/02 12:35:43	10.29	11.87	9,92	0.78	6.79	15.06	4.82	0
7/22/02 12:35:48	10.3	11.87	9.92	0.79	6.79	15.05	4.81	0
7/22/02 12:35:55	10.29	11.85	9.92	0.78	6.79	15.06	4.82	0
7/22/02 12:36:01	10.3	11.87	9.92	0.78	6.79	15.06 15.06	4.81 4.81	0 0
7/22/02 12:36:06	10.3	11.85 11.85	9.92 9.92	0.78 0.78	6.79 6.79	15.05	4.81	ő
7/22/02 12:36:12 7/22/02 12:36:16	10,3 10,3	11.85	9.92	0.78	6.79	15.06	4.81	ō
7/22/02 12:36:23	10.3	11.85	9.92	0.79	6.79	15.06	4.81	Ō
7/22/02 12:36:27	10.29	11.85	9,92	0.78	6.79	15.06	4.81	0
7/22/02 12:36:34	10,3	11.85	9.92	0,78	6.79	15.05	4.81	0
7/22/02 12:36:38	10.29	11.85	9.92	0.78	6.79	15.05	4.81	0
7/22/02 12:36:44	10.3	11.87	9.92	0.79	6.79	15.07	4.81	0
7/22/02 12:36:51	10.3	30.88	9.92	0.79	6.79	15.06	4.81	0
7/22/02 12:36:55	10.3	30.77	9.92	0.79	6.79	15.06	4.81	0
7/22/02 12:37:02	10.3	30.82	9,92	0.79	6.79	15.06	4.82	0
7/22/02 12:37:06	10.3	30.86	9.92	0.79	6.8 6.70	15.06	4.81 4.82	0 0
7/22/02 12:37:13	10.3	30.86 30.82	9.92 9.92	0.79 0.79	6.79 6.79	15.06 15.06	4.82 4.81	0
7/22/02 12:37:17	10.3 10.3	30.82 30.86	9.92 9.92	0.79	6.79	15.06	4.81	0
7/22/02 12:37:23 7/22/02 12:37:30	10.3	30.86	9.92	0.79	6.8	15.06	4.81	ŏ
7/22/02 12:37:30	10.3	30.82	9.92	0.79	6.79	15.06	4.81	ō
7/22/02 12:37:41	10.3	30.88	9.92	0.79	6.79	15.06	4.81	0
7/22/02 12:37:45	10.3	30.82	9.92	0,79	6.8	15,06	4.81	0
7/22/02 12:37:52	10.3	30.84	9.92	0.79	6,8	15.06	4.8	0
7/22/02 12:37:56	10,3	30.84	9.92	0.8	6.79	15.06	4.8	0
7/22/02 12:38:03	10.31	30.88	9.92	0,79	6.8	15.06	4.81	0

.

ſ

					_			
Date	тwЗа	mw3b	mw3c	mw3d	mw3e	mw3f	canal lain 4.82	gauge 0
7/22/02 12:38:09	10.3	30.88	9.92 9.92	0.79 0.79	6.8 6.8	15.06 15.06	4.83	ő
7/22/02 12:38:13 7/22/02 12:38:20	10.31 10.31	30.84 30.86	9.92	0.78	6.8	15.06	4,82	ŏ
7/22/02 12:38:24	10.31	30.86	9,92	0.79	6.8	15.06	4.82	0
7/22/02 12:38:31	10.31	30.86	9.92	0.79	6.8	15.05	4.81	0
7/22/02 12:38:35	10.3	30.84	9.92	0.8	6.8	15.06	4.8	0
7/22/02 12:38:41	10.31	30.86	9.92	0.79	6.8	15.05	4.8	0
7/22/02 12:38:48	10.31	30.88	9.92	0.79	6.8	15.06	4.8	0 0
7/22/02 12:38:52	10.31	30.84	9.93	0.78	6.8 6.8	15.06 15.06	4.8 4.8	0
7/22/02 12:38:59	10.31 10.31	30.88 30.84	9.92 9.93	0.79 0.78	6.8	15.05	4.8	õ
7/22/02 12:39:03 7/22/02 12:39:10	10.31	30.86	9.92	0.79	6.8	15.06	4.8	Ō
7/22/02 12:39:14	10.31	30.82	9,92	0.78	6.8	15.06	4.8	0
7/22/02 12:39:21	10.31	30.86	9.92	0.79	6.8	15.06	4.8	0
7/22/02 12:39:27	10.31	30.84	9.92	0.79	6.8	15.06	4.8	0
7/22/02 12:39:31	10.31	30.86	9.93	0.79	6.8	15.06	4.79 4.8	0 0
7/22/02 12:39:38	10.31	30.84	9,93 9.93	0.78 0.78	6.8 6.8	15.06 15.06	4.8	õ
7/22/02 12:39:42 7/22/02 12:39:49	10.31 10.31	30.86 30.86	9.93	0.79	6.8	15.06	4.8	ō
7/22/02 12:39:53	10.31	30.86	9.93	0,78	6.8	15.06	4.8	0
7/22/02 12:40:00	10.31	30.86	9.93	0.78	6.8	15.06	4.79	0
7/22/02 12:40:06	10.31	30.88	9.93	0.79	6.8	15.06	4.79	0
7/22/02 12:40:10	10.31	30.9	9.93	0.78	6.8	15.06	4.79	0
7/22/02 12:40:17	10.31	30.84	9.93	0.78	6.8	15.06	4.79	0
7/22/02 12:40:21	10.31	30.84	9.93	0.78	6.8	15.06	4.79 4.79	0 0
7/22/02 12:40:27	10.31	30.86	9.93 9.93	0.78 0.79	6.8 6.8	15.06 15.06	4.79	ō
7/22/02 12:40:32 7/22/02 12:40:38	10.31 10,31	30.88 30.88	9.93 9.93	0.79	6.8	15.06	4,79	ŏ
7/22/02 12:40:38	10.31	30.84	9.93	0.78	6.8	15.06	4.8	Ó
7/22/02 12:40:49	10.31	30.86	9.93	0.78	6.8	15.06	4.79	0
7/22/02 12:40:56	10.31	30.86	9.93	0.78	6.8	15.06	4.79	0
7/22/02 12:41:00	10.32	30.8	9.93	0.78	6.8	15.06	4.8	0
7/22/02 12:41:06	10.31	30.84	9.93	0.78	6,8	15.06	4.8	0 0
7/22/02 12:41:11	10.31	30.82	9.93 9.93	0.78 0.78	6.8 6.8	15.06 15.06	4.8 4.79	0
7/22/02 12:41:17 7/22/02 12:41:22	10,32 10.32	30.86 30.86	9.93 9.93	0.79	6.8	15.07	4.79	ŏ
7/22/02 12:41:28	10.32	30.86	9.93	0.78	6.8	15.07	4.8	Ó
7/22/02 12:41:35	10.31	30.9	9.93	0.78	6.8	15.06	4.8	0
7/22/02 12:41:39	10.32	30.82	9.93	0.78	6.8	15.07	4.8	0
7/22/02 12:41:45	10.32	30.86	9.93	0.78	6.8	15.06	4.8	0
7/22/02 12:41:50	10.31	30.9	9.93	0.78	6.8	15.06	4.8	0
7/22/02 12:41:56	10.32	30,93	9.93	0.78	6.8 6.8	15.06 15.07	4.8 4.79	0 0
7/22/02 12:42:01	10.31 10.32	30.82 30.93	9.93 9.93	0.78 0.78	6.8	15.06	4.79	ŏ
7/22/02 12:42:07 7/22/02 12:42:12	10.32	30.82	9,93	0.78	6.8	15.07	4.79	ō
7/22/02 12:42:18	10.32	30.93	9.93	0.78	6.8	15.06	4.79	0
7/22/02 12:42:24	10.32	30.86	9.93	0.77	6.8	15.06	4.79	0
7/22/02 12:42:29	10.32	30.9	9.93	0.78	6.8	15.07	4.8	0
7/22/02 12:42:35	10.32	30.93	9.93	0.77	6.8	15.06	4.79	0
7/22/02 12:42:40	10.32	30.82	9.93	0.77	6.8 6.8	15.06 15.07	4.8 4.79	0 0
7/22/02 12:42:46 7/22/02 12:42:51	10.32 10.32	30.88 30.88	9,93 9,93	0.78 0.78	6.8	15.06	4.79	õ
7/22/02 12:42:57	10.32	30.88	9.93	0.78	6.8	15.06	4.79	D
7/22/02 12:43:04	10.32	30.86	9.93	0.78	6.8	15.06	4.79	0
7/22/02 12:43:08	10,32	30.88	9.93	0.78	6.8	15.06	4.79	0
7/22/02 12:43:14	10.32	30.9	9.93	0.78	6.8	15.06	4.79	0
7/22/02 12:43:19	10.32	30.84	9.93	0.78	6.81	15.06	4.79	0
7/22/02 12:43:25	10.32	30.86	9.93 9.93	0.78 0.78	6.8 6.81	15.07 15.07	4.79 4.79	0 0
7/22/02 12:43:30	10.32 10.32	30.86 30,84	9.93	0.78	6.81	15.06	4.79	ŏ
7/22/02 12:43:36 7/22/02 12:43:42	10.32	30.95	9.93	0.78	6.81	15.06	4.79	ō
7/22/02 12:43:47	10.32	30.82	9.93	0,78	6.81	15.07	4.79	0
7/22/02 12:43:53	10.32	30.86	9.93	0.77	6,81	15.06	4.79	0
7/22/02 12:43:58	10.32	30.93	9.93	0.78	6.81	15.06	4.79	0
7/22/02 12:44:04	10.32	30.9	9.93	0.78	6.81	15.07	4.79	0
7/22/02 12:44:09	10.32	30.86	9.93 9.93	0.78 0.78	6.81 6.81	15.06 15.07	4,79 4.8	0 0
7/22/02 12:44:15	10.32	30.86 30.95	9.93 9.93	0.78	6,81	15.07	4.0 4.79	0
7/22/02 12:44:21 7/22/02 12:44:26	10.32 10.32	30.95	9,93 9.93	0.78	6.81	15.07	4.79	ō
7/22/02 12:44:32	10.32	30.86	9.93	0.78	6.81	15.07	4.79	Ō
7/22/02 12:44:37	10.32	30.86	9.93	0.78	6.81	15.07	4.79	Ō
7/22/02 12:44:43	10.33	30.93	9.93	0.78	6.81	15.07	4,79	0
7/22/02 12:44:48	10.32	30.84	9.93	0.78	6.81	15.06	4.79	0
7/22/02 12:44:54	10.33	30.95	9.93	0.78	6.81	15.07	4.79	0

N:\HYDRO\NAPLES\GGATE 99.0010.007\APT Report\Appendices\Hydrographs\GG3APTrainfail.xls / GG3APTrainfail.xls / GG3722

Ì

Date	mw3a	mw3b	mw3c	mw3d	mw3e	mw3f	canal rain	
7/22/02 12:45:01	10.33	30,95	9.94	0.78	6.81	15.07	4.79	0
7/22/02 12:45:05	10.32	30.84	9.93	0.78	6.81	15.07	4.8	0
7/22/02 12:45:11	10.32	30.86	9.93	0.78	6.81	15.07	4.8	0
7/22/02 12:45:16	10.33	30.84	9.94	0.78	6.81	15.07	4.79 4.79	0 0
7/22/02 12:45:22	10.33	30.93	9.94	0.78	6.81	15.07	4.79	0
7/22/02 12:45:27	10.33	30.86	9.94	0.78	6.81	15.07 15.08	4.79	0
7/22/02 12:45:33	10.33	30,93	9.94	0.78 0.78	6.81 6.81	15.08	4.79	Ö
7/22/02 12:45:40	10.33	30.97	9,94	0.78	6.81	15.07	4.79	ŏ
7/22/02 12:45:44	10.33 10.33	30.86 30.88	9.94 9.94	0.78	6.81	15.07	4.79	ŏ
7/22/02 12:45:50 7/22/02 12:45:55	10.33	30.88	9,94	0.78	6.81	15.07	4.8	õ
7/22/02 12:46:01	10.33	30.86	9.94	0.78	6.81	15.08	4.79	ō
7/22/02 12:46:06	10.33	30.9	9,94	0.78	6.81	15.07	4.79	Ð
7/22/02 12:46:12	10.33	30.93	9,94	0.78	6.81	15.07	4.79	0
7/22/02 12:46:18	10.33	30.9	9.94	0.78	6.81	15.07	4.79	0
7/22/02 12:46:23	10.33	30,88	9,94	0.77	6.81	15.07	4.79	0
7/22/02 12:46:29	10.33	30.9	9,94	0.77	6.81	15.08	4.79	0
7/22/02 12:46:34	10.33	30.88	9.94	0.78	6.81	15.07	4.79	0
7/22/02 12:46:40	10.33	30.9	9.94	0.78	6.81	15.0 7	4.79	0
7/22/02 12:46:45	10.33	30.9	9,94	0.78	6.81	15.07	4.79	0
7/22/02 12:46:51	10.33	30.95	9.94	0.78	6.81	15.07	4.78	0
7/22/02 12:46:56	10.33	30,82	9,94	0.77	6.81	15.07	4.78	0
7/22/02 12:47:02	10.33	30.86	9.94	0.78	6.81	15.08	4.78	0
7/22/02 12:47:08	10.33	30.86	9.94	0.77	6.81	15.08	4.79	0
7/22/02 12:47:13	10.33	30.9	9.94	0.77	6.82	15.07	4.78	0
7/22/02 12:47: 1 9	10.33	30.84	9,94	0.77	6.81	15.08	4.78	0
7/22/02 12:47:24	10.33	30.84	9.94	0.77	6.81	15.08	4.78	0
7/22/02 12:47:30	10.33	30.93	9.94	0.77	6.81	15.07	4.78	0 0
7/22/02 12:47:35	10.33	30,86	9.94	0.77	6.81	15.07	4.78 4.78	0
7/22/02 12:47:41	10.33	30.93	9.94	0.77	6.82	15.08 15.07	4.78	0
7/22/02 12:47:48	10.33	30.9	9.94	0.77	6.82 6,81	15.07	4.78	0
7/22/02 12:47:52	10.33	30.82	9.94	0.77 0.77	6.81	15.07	4.79	ŏ
7/22/02 12:47:58	10.33	30.86	9.94 9.94	0.77	6.82	15.07	4.79	õ
7/22/02 12:48:03	10.33 10.34	30.86 30.93	9.94 9.94	0.77	6.82	15.08	4.78	Ō
7/22/02 12:48:09	10.34	30.84	9.94	0.77	6.82	15.08	4.78	Ō
7/22/02 12:48:14 7/22/02 12:48:23	10.33	31.01	9.94	0.78	6.81	15.08	4.78	Ō
7/22/02 12:48:33	10.33	31.06	9,94	0.77	6.82	15.07	4.78	0
7/22/02 12:48:43	10.34	31.1	9.94	0.77	6.82	15.08	4.78	0
7/22/02 12:48:53	10.34	31.1	9.94	0.78	6.82	15.07	4.77	0
7/22/02 12:49:03	10.34	31.06	9.94	0.77	6.82	15.07	4.77	0
7/22/02 12:49:13	10.34	31.12	9.94	0.78	6.82	15.07	4.77	0
7/22/02 12:49:23	10.34	31.06	9.94	0.77	6.82	15.08	4.78	0
7/22/02 12:49:33	10.34	31.08	9,94	0.77	6.82	15.08	4,78	0
7/22/02 12:49:43	10,34	31.16	9.94	0.77	6.82	15.08	4.77	0
7/22/02 12:49:53	10.34	31.1	9,94	0.77	6.82	15.07	4.77	0
7/22/02 12:50:03	10.34	31.19	9.94	0.77	6.82	15.08	4.77	0
7/22/02 12:50:13	10.34	31.19	9.95	0.77	6.82	15.08	4.78	0
7/22/02 12:50:23	10.34	31.19	9.94	0.77	6.82	15.08	4.78	0 0
7/22/02 12:50:33	10.34	31.23	9.94	0.77	6.82	15.08	4.78	0
7/22/02 12:50:43	10.34	31.14	9.94	0.77	6.82 6.82	15.09 15.08	4.78 4.78	0
7/22/02 12:50:53	10.34	31.16 31.14	9.94 9.94	0.77 0.77	6.83	15.08	4.78	Ő
7/22/02 12:51:03	10.34	31.14	9.94 9.94	0.77	6.83	15.08	4.78	ő
7/22/02 12:51:13 7/22/02 12:51:23	10.34 10.34	31.14	9.94	0.78	6.82	15.08	4.78	ŏ
7/22/02 12:51:33	10.34	31,19	9,95	0.78	6.82	15.08	4.79	Ō
7/22/02 12:51:43	10.34	31.21	9.94	0.77	6.83	15.08	4.79	Ō
7/22/02 12:51:53	10.35	31.14	9.94	0.78	6.83	15.08	4.79	0
7/22/02 12:52:03	10.35	31.23	9.95	0.78	6.83	15.08	4.79	0
7/22/02 12:52:13	10.35	31.21	9.95	0.78	6.83	15.08	4.79	0
7/22/02 12:52:23	10.35	31.23	9,95	0.78	6.82	15.08	4.79	Ð
7/22/02 12:52:33	10.35	31.19	9.95	0.77	6.82	15.08	4.79	0
7/22/02 12:52:43	10.35	31.25	9.95	0.77	6.83	15.08	4.79	0
7/22/02 12:52:53	10.35	31.23	9.95	0.78	6.82	15.09	4.79	0
7/22/02 12:53:03	10.35	31.27	9,95	0.77	6.83	15.08	4.79	0
7/22/02 12:53:13	10.35	31.25	9.95	0.78	6.83	15.08	4.78	0
7/22/02 12:53:23	10.35	31.25	9.95	0.77	6.82	15.08	4.78	0
7/22/02 12:53:33	10.35	31.19	9.95	0.77	6.83	15.09	4.78	0
7/22/02 12:53:43	10.35	31.19	9.95	0.78	6.83	15.09	4.78	0
7/22/02 12:53:53	10.36	31.25	9.95	0.78	6.83	15.08	4.78	0
7/22/02 12:54:03	10.36	31.25	9.95	0.78	6.83	15.07 15.08	4,78 4.78	0 0
7/22/02 12:54:13	10.36	31.25	9.95 9.95	0.77 0.78	6.83 6,83	15.08	4.78	0
7/22/02 12:54:23	10.36	31.23 31.21	9,95 9.95	0.78	6.83	15.08	4.77	0
7/22/02 12:54:33	10.35	91.ZI	3.30	0.10	0.00	,0,00	7.10	Ý

N:\HYDRO!NAPLES\GGATE 99.0010.007\APT Report\Appendices\Hydrographs\GG3APTrainfall.xls / GG3APTrainfall.xls / GG3722

Date	mw3a	mw3b	mw3c	mw3d	mw3e	mw3f	canal lain	gauge 0	
7/22/02 12:54:43	10.36	31.25	9.95	0.78	6.83 6.83	15.08 15.09	4.76 4.78	0	
7/22/02 12:54:53 7/22/02 12:55:03	10.36 10.36	31.27 31.27	9.95 9.95	0.78 0.78	6.83	15.11	4.77	ŏ	
7/22/02 12:55:13	10.36	31.25	9.95	0.78	6.83	15.08	4.76	0	
7/22/02 12:55:23	10.36	31.25	9.95	0.78	6.83	15.09	4.77	0	
7/22/02 12:55:33	10.36	31.21	9.95	0.79	6.83	15.08	4.77	0	
7/22/02 12:55:43	10.36	31.19	9.95	0.78	6.83	15.08	4.76	0	
7/22/02 12:55:53	10.36	31.21	9.95	0.78	6.83	15.09	4.78	0	
7/22/02 12:56:03	10.36	31.27	9.95	0.78	6.83	15.08	4.77 4.76	0 0	
7/22/02 12:56:13	10.36	31.27	9,95 9,95	0.78 0,78	6.83 6.84	15.09 15.08	4.70	o	
7/22/02 12:56:23 7/22/02 12:56:33	10.36 10.36	31.23 31.27	9.95	0.77	6.84	15.09	4.77	ŏ	
7/22/02 12:56:43	10.36	31.25	9.95	0.78	6.83	15.09	4.77	0	
7/22/02 12:56:53	10.36	31.21	9,95	0.79	6,83	15.08	4.77	0	
7/22/02 12:57:03	10.36	31.21	9.95	0.77	6.83	15.09	4.77	0	
7/22/02 12:57:13	10.37	31.27	9.96	0.78	6.84	15.09	4.76	0	
7/22/02 12:57:23	10.36	31.21	9.95	0.77	6.84	15.11	4.76	0	
7/22/02 12:57:33	10.37	31.23	9,96	0.78	6.84	15.09	4.76 4.78	0	
7/22/02 12:57:43	10.37	31.29	9.95 9.96	0.7 7 0.78	6.84 6.84	15.09 15.09	4.78	0	
7/22/02 12:57:53 7/22/02 12:58:03	10.36 10.37	31.21 31.25	9.96	0.77	6.84	15.11	4.76	õ	
7/22/02 12:58:03	10.37	31.21	9.96	0.78	6,83	15.09	4.78	0	
7/22/02 12:58:23	10.37	31.21	9.96	0.79	6.84	15.09	4.77	0	
7/22/02 12:58:33	10.37	31.21	9.95	0.78	6.84	15.09	4.78	0	
7/22/02 12:58:43	10.37	31.29	9.96	0.77	6.84	15.09	4.76	0	
7/22/02 12:58:53	10.37	31.29	9.96	0.77	6.84	15.09	4.76	0	
7/22/02 12:59:03	10.37	31.23	9.96	0.78	6.84	15.09 15.11	4.78 4.76	0	
7/22/02 12:59:13	10.37	31.21	9.96 9.96	0.77 0.78	6.84 6.84	15.09	4.76	0	
7/22/02 12:59:23 7/22/02 12:59:33	10.37 10.37	31.21 31.25	9.96	0.77	6.84	15.11	4.76	õ	
7/22/02 12:59:43	10.37	31.27	9.96	0.78	6.84	15.09	4.77	0	
7/22/02 12:59:53	10.37	31.29	9,96	0.77	6.84	15.09	4.76	0	
7/22/02 13:00:03	10.37	31.29	9.96	0.79	6.84	15.11	4.77	0	
7/22/02 13:00:13	10.37	31.27	9,96	0.77	6.84	15.09	4.78	0	
7/22/02 13:00:23	10.37	31.29	9.96	0.77	6.84	15.11	4.77	0 0	
7/22/02 13:00:33	10.38	31,29	9,97	0.77 0.77	6.84 6.84	15.11 15.11	4.78 4.77	0	
7/22/02 13:00:43 7/22/02 13:01:13	10.37 10.38	31.29 31.4	9.96 9,96	0.77	6.84	15.11	4.78	ŏ	
7/22/02 13:01:43	10.37	31.42	9.96	0.79	6,84	15.11	4.78	0	
7/22/02 13:02:13	10.38	31.49	9,96	0.79	6.84	15.11	4.78	0	
7/22/02 13:02:43	10.38	31.45	9.97	0.79	6.84	15.11	4.78	0	
7/22/02 13:03:13	10.38	31.51	9.97	0.79	6.84	15.11	4.78	0	
7/22/02 13:03:43	10.38	31.53	9.97	0.8	6.84	15.11	4.78	0 0	
7/22/02 13:04:13	10.38	31.51	9.97	0.78	6.85 6.84	15.11 15.09	4.77 4.78	0	
7/22/02 13:04:43	10.39 10.39	31.51 31.53	9,97 9,97	0.78 0.79	6.85	15.11	4.77	ŏ	
7/22/02 13:05:13 7/22/02 13:05:43	10.39	31.55	9.97	0.78	6.85	15.09	4.77	ō	
7/22/02 13:06:13	10.39	31.53	9.98	0.78	6.85	15.11	4.78	0	
7/22/02 13:06:43	10.4	31.6	9.98	0.79	6.85	15.11	4.79	0	
7/22/02 13:07:13	10.39	31.55	9.97	0,79	6.85	15.11	4.79	0	
7/22/02 13:07:43	10.4	31.6	9,98	0.79	6.85	15.12	4.79	0	
7/22/02 13:08:13	10.4	31.62	9.98	0.79	6.85	15.12	4,79 4.78	0	
7/22/02 13:08:43	10.4	31.6 31.58	9.98 9,98	0.79 0.78	6.85 6.85	15.11 15.12	4.78	0 0	
7/22/02 13:09:13 7/22/02 13:09:43	10.4 10.4	31:55	9,98	0.79	6.85	15.11	4.79	ŏ	
7/22/02 13:00:43	10.4	31.6	9.98	0.79	6,86	15.12	4.78	0	
7/22/02 13:10:43	10.41	31.64	9,98	0.79	6.86	15.12	4.76	0	
7/22/02 13:11:13	10.4	31.55	9 .98	0.78	6.86	15.12	4.76	0	
7/22/02 13:11:43	10.41	31.55	9.98	0.79	6.86	15.12	4.77	0	
7/22/02 13:12:13	10.41	31.64	9,98	0.79	6.86	15.12	4.76	0	
7/22/02 13:12:43	10.41	31,55	9.98	0.79	6.86	15.12 15.12	4.77 4.78	0 0	
7/22/02 13:13:13	10.41	31.64 31.58	9.99 9.99	0.8 0.79	6,86 6.87	15.12	4.78	ŏ	
7/22/02 13:13:43 7/22/02 13:14:13	10.41 10.41	31.58	9.99 9.99	0.79	6.87	15.12	4.8	õ	
7/22/02 13:14:13	10.41	31.6	9.99	0.79	6.87	15,12	4.82	ō	
7/22/02 13:15:13	10.42	31.58	9,99	0.79	6.87	15.12	4.82	0	
7/22/02 13:15:43	10.42	31.6	9.99	0.78	6.87	15.12	4.81	0	
7/22/02 13:16:43	10.42	31,6	9.99	0,8	6.87	15.12	4.79	0	
7/22/02 13:17:43	10.42	31.64	10	0.79	6.87	15.12	4.78	0	
7/22/02 13:18:43	10.43	31.71	10	0.8	6.87 6.97	15.13	4,78 4,77	0	
7/22/02 13:19:43	10.43	31.73 31.73	10 10	0.8 0.8	6.87 6.87	15.13 15.12	4.77 4.75	0	
7/22/02 13:20:43 7/22/02 13:21:43	10.43 10.44	31.73	10	0.79	6.87	15.12	4.75	0	
7/22/02 13:22:43	10.44	31.68	10	0.8	6,88	15,13	4.77	Ō	

ç

Date mw3cb mw3cb mw3cb mw3cb mw3cb canabian 7/22002 13:24:43 10.44 31.73 10.01 0.8 0.88 15.14 4.83 0 7/22012 13:24:84 10.44 31.77 10.01 0.8 0.88 15.13 4.82 0 7/22012 13:24:84 10.44 31.77 10.01 0.8 0.88 15.13 4.82 0 7/22012 13:24:81 10.44 31.77 10.01 0.8 0.88 15.14 4.77 0 7/22012 13:34:4 10.44 31.77 10.02 0.78 6.89 15.14 4.76 0 7/22012 13:34:4 10.47 31.86 10.03 0.88 6.89 15.14 4.76 0 7/22012 13:34:3 10.43 31.86 10.03 0.81 6.89 15.14 4.76 0 7/22012 13:34:43 10.43 31.86 10.03 <td< th=""><th></th><th></th><th></th><th></th><th></th><th></th><th></th><th></th><th></th></td<>									
72202 7223 7233 733 10.02 0.8 6.88 15.13 4.76 0 722202 1332.43 10.46 31.75 10.02 0.8 6.88 15.14 4.76 0 72202 1332.43 10.47 31.64 10.03 0.76 6.89 15.14 4.76 0 72202 133.64.3 10.47 31.64 10.03 0.38 6.9 15.14 4.76 0 72202 13.34.43 10.43 31.61 10.03 0.38 6.9 15.14 4.76		тwЗа	mw3b		mw3d	mw3e	mw3f		
7/22021325:43 10.45 31.77 10.01 0.8 6.88 15.13 4.84 0 7/2202132:743 10.45 31.73 10.01 0.8 6.88 15.13 4.81 0 7/220213:23:43 10.45 31.73 10.01 0.8 6.88 15.13 4.76 0 7/220213:33:43 10.46 31.81 10.02 0.8 6.89 15.13 4.76 0 7/220213:33:43 10.46 31.81 10.02 0.8 6.89 15.14 4.76 0 7/220213:35:43 10.47 31.84 10.03 0.76 6.89 15.14 4.76 0 7/220213:35:43 10.47 31.84 10.03 0.76 6.89 15.14 4.76 0 7/220213:35:43 10.44 31.86 10.03 0.8 6.9 15.14 4.76 0 7/220213:35:43 10.44 31.86 10.03 0.8 6.9 15.14 4.76 0									
7/220213:26:43 10.45 31.77 10.01 0.8 6.88 15.13 4.82 0 7/220213:26:43 10.45 31.73 10.01 0.8 6.88 15.13 4.78 0 7/220213:26:43 10.45 31.73 10.02 0.8 6.88 15.14 4.76 0 7/220213:32:43 10.46 31.75 10.02 0.8 6.88 15.14 4.76 0 7/220213:33:43 10.46 31.87 10.02 0.8 6.89 15.14 4.76 0 7/220213:33:43 10.47 31.86 10.03 0.81 6.89 15.14 4.76 0 7/220213:38:43 10.47 31.86 10.03 0.8 6.91 15.14 4.76 0 7/220213:38:43 10.48 31.77 10.03 0.8 6.91 15.14 4.76 0 7/220213:38:43 10.44 31.88 10.05 0.8 6.91 15.14 4.76 0									
7/2020 13:27:43 10:45 31:73 10:01 0.8 6.88 15:13 4.78 0 7/2020 13:28:43 10:45 31:73 10:01 0.8 6.88 15:13 4.78 0 7/22021 13:03:43 10:46 31:17 10:02 0.78 6.88 15:13 4.76 0 7/22021 13:33:43 10:46 31:15 10:02 0.78 6.89 15:14 4.76 0 7/22021 13:33:43 10:47 31:84 10:03 0.78 6.89 15:14 4.76 0 7/22021 13:35:43 10:47 31:84 10:03 0.78 6.89 15:14 4.76 0 7/22021 13:39:43 10:43 31:85 10:03 0.8 6.89 15:14 4.76 0 7/22021 13:44:43 10:44 31:85 10:05 0.77 6.89 15:14 4.76 0 7/22021 13:44:43 1									
T/2202 (2) 10.45 31.73 10.01 0.8 6.88 16.13 4.76 0 T/2202 (2) 10.46 31.13 10.02 0.8 6.88 16.13 4.76 0 T/2202 (2) 10.46 31.15 10.02 0.78 6.89 15.13 4.76 0 T/2202 (2) 10.43 31.81 10.02 0.78 6.89 15.14 4.76 0 T/2202 (2) 10.43 31.84 10.03 0.78 6.89 15.14 4.76 0 T/2202 (2) 13.94.3 10.47 31.84 10.03 0.78 6.89 15.14 4.76 0 T/2202 (2) 13.94.3 10.44 31.88 10.03 0.8 6.9 15.14 4.76 0 T/2202 (2) 13.44.3 10.48 31.88 10.05 0.79 6.9 15.14 4.76 0 T/2202 (2) 13.44.34 10.48 31.81 10.04 0.8 6.91									0
T/2202 1:3:3:3 1:0.02 0.8 6.88 15:14 4.77 0 T/2202 1:3:2:43 10.46 3:1.75 10.02 0.78 6.89 15:1.4 4.76 0 T/2202 1:3:3:4:33 10.46 3:1.75 10.02 0.78 6.89 15:1.4 4.76 0 T/2202 1:3:3:4:33 10.47 3:1.84 10.03 0.61 6.89 15:1.4 4.76 0 T/2202 1:3:3:4:3 10.47 3:1.86 10.03 0.61 6.89 15:1.4 4.76 0 T/2202 1:3:3:4:3 10.43 3:1.86 10.03 0.51 6.89 15:1.4 4.76 0 T/2202 1:3:3:4:3 10.43 3:1.86 10.03 0.51 6.93 15:1.4 4.76 0 T/2202 1:3:4:4:4 10.43 3:1.81 10.04 0.5 0.51 1.47 0 T/2202 1:4:4:4:4 10.5 1.85 1.65									
$\begin{array}{cccccccccccccccccccccccccccccccccccc$									
$\begin{array}{c} 72292 (13:2243) & 10.46 & 31.75 & 10.02 & 0.79 & 6.89 & 15.14 & 4.76 & 0 \\ 772202 (13:33:43 & 10.47 & 31.81 & 10.03 & 0.8 & 6.89 & 15.14 & 4.76 & 0 \\ 772202 (13:33:43 & 10.47 & 31.84 & 10.03 & 0.79 & 6.89 & 15.14 & 4.76 & 0 \\ 772202 (13:33:43 & 10.47 & 31.84 & 10.03 & 0.79 & 6.89 & 15.14 & 4.76 & 0 \\ 772202 (13:38:43 & 10.47 & 31.79 & 10.03 & 0.8 & 6.89 & 15.14 & 4.76 & 0 \\ 772202 (13:38:43 & 10.48 & 31.86 & 10.03 & 0.79 & 6.89 & 15.14 & 4.76 & 0 \\ 772202 (13:38:43 & 10.48 & 31.86 & 10.03 & 0.79 & 6.89 & 15.14 & 4.76 & 0 \\ 772202 (13:38:43 & 10.48 & 31.89 & 10.03 & 0.8 & 6.9 & 15.14 & 4.76 & 0 \\ 772202 (13:44:43 & 10.48 & 31.89 & 10.03 & 0.8 & 6.9 & 15.14 & 4.76 & 0 \\ 772202 (13:42:43 & 10.48 & 31.81 & 10.04 & 0.8 & 6.9 & 15.14 & 4.76 & 0 \\ 772202 (13:42:43 & 10.48 & 31.81 & 10.04 & 0.8 & 6.9 & 15.14 & 4.76 & 0 \\ 772202 (13:44:43 & 10.48 & 31.81 & 10.04 & 0.8 & 6.9 & 15.14 & 4.76 & 0 \\ 772202 (13:44:43 & 10.48 & 31.81 & 10.05 & 0.79 & 6.8 & 15.14 & 4.76 & 0 \\ 772202 (13:44:43 & 10.48 & 31.81 & 10.05 & 0.8 & 6.9 & 15.14 & 4.76 & 0 \\ 772202 (13:44:43 & 10.5 & 31.81 & 10.05 & 0.8 & 6.9 & 15.14 & 4.76 & 0 \\ 772202 (13:44:43 & 10.5 & 31.81 & 10.05 & 0.8 & 6.9 & 15.14 & 4.76 & 0 \\ 772202 (13:44:43 & 10.5 & 31.81 & 10.05 & 0.8 & 6.9 & 15.15 & 4.86 & 0 \\ 772202 (13:54:43 & 10.51 & 31.88 & 10.06 & 0.77 & 6.9 & 15.15 & 4.86 & 0 \\ 772202 (13:54:43 & 10.51 & 31.88 & 10.06 & 0.78 & 6.9 & 15.15 & 4.86 & 0 \\ 772202 (13:54:43 & 10.51 & 31.81 & 10.06 & 0.78 & 6.9 & 15.15 & 4.86 & 0 \\ 772202 (13:54:43 & 10.51 & 31.81 & 10.06 & 0.78 & 6.9 & 15.15 & 4.86 & 0 \\ 772202 (13:54:43 & 10.51 & 31.81 & 10.06 & 0.78 & 6.9 & 15.15 & 4.86 & 0 \\ 772202 (13:54:43 & 10.51 & 31.82 & 10.07 & 0.78 & 6.92 & 15.16 & 4.76 & 0 \\ 772202 (13:54:43 & 10.51 & 31.92 & 10.07 & 0.78 & 6.92 & 15.16 & 4.76 & 0 \\ 772202 (13:54:43 & 10.53 & 31.92 & 10.07 & 0.78 & 6.92 & 15.16 & 4.76 & 0 \\ 772202 (13:54:43 & 10.53 & 31.92 & 10.07 & 0.78 & 6.92 & 15.16 & 4.76 & 0 \\ 772202 (13:54:43 & 10.53 & 31.92 & 10.07 & 0.78 & 6.92 & 15.16 & 4.76 & 0 \\ 772202 (14:54:34 $									
T/Z202 13:33:43 10.46 31:81 10.02 0.8 6.89 15:13 4.78 0 T/Z202 13:35:43 10.47 31:86 10.03 0.81 6.89 15:14 4.76 0 T/Z202 13:35:43 10.47 31:86 10.03 0.79 6.89 15:14 4.76 0 T/Z202 13:36:43 10.47 31:79 10.03 0.8 6.89 15:14 4.76 0 T/Z202 13:36:43 10.48 31:79 10.03 0.8 6.89 15:14 4.76 0 T/Z202 13:36:43 10.48 31:81 10.02 0.78 6.89 15:14 4.76 0 T/Z202 13:44:43 10.49 31:81 10.04 0.79 6.9 15:14 4.76 0 T/Z202 13:44:43 10.49 31:81 10.05 0.8 6.91 15:14 4.76 0 T/Z202 13:44:43 10.5 31:81 10.05 0.8 6.91 15:14 4.76 0									
$\begin{array}{cccccccccccccccccccccccccccccccccccc$									
IP2202 133543 10.47 31.86 10.03 0.78 6.89 15.14 4.76 0 IP2202 133743 10.47 31.79 10.03 0.79 6.89 15.14 4.76 0 IP2202 133643 10.47 31.79 10.03 0.8 6.89 15.14 4.76 0 IP2202 133643 10.48 31.77 10.03 0.3 6.9 15.14 4.76 0 IP2202 134434 10.48 31.86 10.04 0.8 6.9 15.14 4.76 0 IP2202 134434 10.49 31.81 10.04 0.79 6.9 15.14 4.76 0 IP2202 134443 10.49 31.81 10.05 0.8 6.91 15.14 4.76 0 IP2202 134443 10.5 31.81 10.05 0.8 6.91 15.15 4.86 0 IP2202 135.4443 10.51 31.81 </td <td></td> <td></td> <td></td> <td></td> <td></td> <td></td> <td></td> <td></td> <td></td>									
T/Z202 13:37:43 10.47 31.79 10.03 0.8 6.89 15.14 4.76 0 T/Z202 13:39:43 10.44 31.79 10.03 0.8 6.9 15.14 4.76 0 T/Z202 13:40:43 10.48 31.77 10.03 0.8 6.9 15.14 4.76 0 T/Z202 13:44:43 10.44 31.86 10.03 0.8 6.9 15.14 4.76 0 T/Z202 13:42:43 10.49 31.86 10.04 0.8 6.9 15.14 4.76 0 T/Z202 13:42:43 10.49 31.81 10.05 0.79 6.9 15.14 4.75 0 T/Z202 13:42:43 10.5 31.9 10.05 0.8 6.9 15.14 4.75 0 T/Z202 13:42:43 10.5 31.8 10.05 0.8 6.91 15.15 4.82 0 T/Z202 13:52:43 10.51 31.88 10.05 0.8 6.91 15.15 4.89 0									
$\begin{array}{cccccccccccccccccccccccccccccccccccc$	7/22/02 13:36:43	10.47	31.84	10.03	0,79	6.89	15.14	4.76	0
$\begin{array}{cccccccccccccccccccccccccccccccccccc$									
TZ2DQ 13:40:43 10.48 31.77 10.03 0.8 6.9 15.14 4.76 0 T/2DQ 13:42:43 10.49 31.86 10.04 0.8 6.9 15.14 4.76 0 T/2DQ 13:42:43 10.49 31.86 10.04 0.8 6.9 15.14 4.76 0 T/2DQ 13:42:43 10.49 31.88 10.05 0.79 6.9 15.14 4.74 0 T/2DQ 13:42:43 10.5 31.8 10.05 0.8 6.9 15.15 4.82 0 T/2ZQ 13:42:43 10.5 31.8 10.05 0.8 6.91 15.15 4.84 0 T/2ZQ 13:42:43 10.5 31.81 10.06 0.78 6.91 15.15 4.89 0 T/2ZQ 13:42:43 10.51 31.86 10.06 0.79 6.91 15.15 4.86 0 T/2ZQ 13:55:43 10.51 31.8 10.06 0.79 6.92 15.16 4.80 T/2ZQ									
$\begin{array}{cccccccccccccccccccccccccccccccccccc$									
$\begin{array}{cccccccccccccccccccccccccccccccccccc$									
T/Z202 13:43:43 10.49 31.81 10.04 0.8 6.9 15.14 4.75 0 T/Z202 13:44:43 10.49 31.81 10.05 0.79 6.9 15.14 4.75 0 T/Z202 13:46:43 10.49 31.81 10.05 0.79 6.9 15.14 4.75 0 T/Z202 13:46:43 10.5 31.9 10.05 0.8 6.9 15.15 4.82 0 T/Z202 13:44:43 10.5 31.81 10.05 0.8 6.91 15.15 4.80 0 T/Z202 13:54:43 10.51 31.88 10.06 0.79 6.91 15.15 4.80 0 T/Z202 13:54:43 10.51 31.8 10.06 0.79 6.91 15.15 4.80 0 T/Z202 13:54:43 10.52 31.9 10.06 0.8 6.92 15.16 4.77 0 T/Z202 13:55:43 10.52									
T/2202 13.46.43 10.49 31.88 10.05 0.79 6.9 15.14 4.75 0 T/2202 13.46.43 10.5 31.88 10.05 0.79 6.9 15.14 4.76 0 T/2202 13.46.43 10.5 31.9 10.05 0.8 6.9 15.15 4.82 0 T/2202 13.46.43 10.5 31.81 10.05 0.8 6.91 15.15 4.84 0 T/2202 13.54.34 10.5 31.86 10.06 0.78 6.91 15.15 4.89 0 T/2202 13.53.43 10.51 31.86 10.06 0.78 6.91 15.15 4.84 0 T/2202 13.54.34 10.52 31.9 10.06 0.79 6.92 15.15 4.84 0 T/2202 13.554.34 10.52 31.9 10.06 0.8 6.92 15.15 4.84 0 T/2202 13.554.34 10.53									
7/2202 13.48.4 10.5 31.88 10.05 0.79 6.9 15.15 4.82 0 7/2202 13.48.43 10.5 31.9 10.05 0.8 6.9 15.15 4.84 0 7/2202 13.48.43 10.5 31.81 10.05 0.8 6.91 15.15 4.84 0 7/2202 13.52.43 10.55 31.86 10.06 0.78 6.91 15.15 4.89 0 7/2202 13.53.43 10.51 31.86 10.06 0.78 6.91 15.15 4.89 0 7/2202 13.554.3 10.51 31.9 10.06 0.79 6.92 15.15 4.78 0 7/2202 13.554.3 10.52 31.9 10.06 0.8 6.92 15.16 4.77 0 7/2202 13.574.3 10.52 31.9 10.07 0.79 6.92 15.16 4.78 0 7/2202 14.04.3 10.53							15.14	4.74	0
$\begin{array}{cccccccccccccccccccccccccccccccccccc$	7/22/02 13:45:43	10.49		10.04					
$\begin{array}{cccccccccccccccccccccccccccccccccccc$									
$\begin{array}{cccccccccccccccccccccccccccccccccccc$									
$\begin{array}{rrrrrrrrrrrrrrrrrrrrrrrrrrrrrrrrrrrr$									
$\begin{array}{cccccccccccccccccccccccccccccccccccc$									
$\begin{array}{cccccccccccccccccccccccccccccccccccc$									
$\begin{array}{cccccccccccccccccccccccccccccccccccc$									
$\begin{array}{cccccccccccccccccccccccccccccccccccc$	7/22/02 13:53:43	10.51	31.86	10.06	0.8	6.91	15.15	4.86	
$\begin{array}{cccccccccccccccccccccccccccccccccccc$									
$\begin{array}{c c c c c c c c c c c c c c c c c c c $									
$\begin{array}{cccccccccccccccccccccccccccccccccccc$									
$\begin{array}{cccccccccccccccccccccccccccccccccccc$									
$\begin{array}{cccccccccccccccccccccccccccccccccccc$									
$\begin{array}{c ccccccccccccccccccccccccccccccccccc$									
$\begin{array}{c ccccccccccccccccccccccccccccccccccc$	7/22/02 14:01:43		31.9		0.8	6.92	15.16	4.79	0
$\begin{array}{c ccccccccccccccccccccccccccccccccccc$									
$\begin{array}{cccccccccccccccccccccccccccccccccccc$									
$\begin{array}{cccccccccccccccccccccccccccccccccccc$									
$\begin{array}{cccccccccccccccccccccccccccccccccccc$									
$\begin{array}{cccccccccccccccccccccccccccccccccccc$									
$\begin{array}{cccccccccccccccccccccccccccccccccccc$									0
$\begin{array}{cccccccccccccccccccccccccccccccccccc$		10.54							
$\begin{array}{cccccccccccccccccccccccccccccccccccc$									
$\begin{array}{c ccccccccccccccccccccccccccccccccccc$									
$\begin{array}{c ccccccccccccccccccccccccccccccccccc$									
$\begin{array}{cccccccccccccccccccccccccccccccccccc$									
$\begin{array}{cccccccccccccccccccccccccccccccccccc$									
$\begin{array}{cccccccccccccccccccccccccccccccccccc$				10.1	0.8	6.94	15.17	4.76	0
$\begin{array}{cccccccccccccccccccccccccccccccccccc$	7/22/02 14:25:43								
$\begin{array}{cccccccccccccccccccccccccccccccccccc$									
$\begin{array}{cccccccccccccccccccccccccccccccccccc$									
$\begin{array}{cccccccccccccccccccccccccccccccccccc$									
$\begin{array}{c ccccccccccccccccccccccccccccccccccc$									
$\begin{array}{c ccccccccccccccccccccccccccccccccccc$									
$\begin{array}{cccccccccccccccccccccccccccccccccccc$				10.15	0.8	6.98	15.19	4.89	0
$\begin{array}{c ccccccccccccccccccccccccccccccccccc$		10.62							
$\begin{array}{c ccccccccccccccccccccccccccccccccccc$									
7/22/02 15:25:43 10.65 32.03 10.18 0.8 7 15.21 5.01 0 7/22/02 15:30:43 10.66 32.12 10.19 0.81 7 15.21 5.03 0 7/22/02 15:30:43 10.66 32.12 10.19 0.81 7 15.21 5.03 0 7/22/02 15:30:43 10.66 32.1 10.19 0.81 7 15.21 4.9 0 7/22/02 15:40:43 10.67 32.14 10.2 0.81 7.01 15.21 4.84 0 7/22/02 15:54:43 10.67 32.12 10.2 0.81 7.01 15.21 4.8 0 7/22/02 15:50:43 10.68 32.14 10.21 0.82 7.01 15.21 4.88 0 7/22/02 15:55:43 10.68 32.05 10.22 0.81 7.01 15.21 4.88 0									
$\begin{array}{c ccccccccccccccccccccccccccccccccccc$									
7/22/02 15:35:4310.6632.110.190.81715.214.907/22/02 15:40:4310.6732.1410.190.817.0115.214.8407/22/02 15:45:4310.6732.1210.20.817.0115.214.8407/22/02 15:50:4310.6832.1410.210.827.0115.214.807/22/02 15:50:4310.6832.1410.210.827.0115.214.7907/22/02 15:55:4310.6832.0510.220.817.0115.214.880									
7/22/02 15:40:4310.6732.1410.190.817.0115.214.8407/22/02 15:45:4310.6732.1210.20.817.0115.214.807/22/02 15:50:4310.6832.1410.210.827.0115.214.7907/22/02 15:55:4310.6832.0510.220.817.0115.214.880									
7/22/02 15:45:4310.6732.1210.20.817.0115.214.807/22/02 15:50:4310.6832.1410.210.827.0115.214.7907/22/02 15:55:4310.6832.0510.220.817.0115.214.880									
7/22/02 15:55:43 10.68 32.05 10.22 0.81 7.01 15.21 4.88 0			32.12	10.2	0.81	7.01	15.21	4,8	0
1122102 10.00;43 10.00 32.07 10.22 0.01 7.02 15.21 4.87 0									
	//22/02 16:00:43	10.68	32.07	10.22	0.01	£.02	10.21	4.0/	U

.

Date	mw3a	mw3b	mw3c	mw3d	mw3e	mw3f	canal lain	
7/22/02 16:05:43	10.69	32.14	10.23	0.8 0.81	7.02 7.03	15.22 15.22	4.94 4.99	0
7/22/02 16:10:43 7/22/02 16:15:43	10.7 10.7	32.14 32.01	10.23 10.24	0.81	7.03	15.22	5.03	ŏ
7/22/02 16:10:43	10.71	32.01	10.24	0.81	7.03	15.24	5.05	Ō
7/22/02 16:25:43	10.71	32.07	10.24	0.81	7.04	15.24	5.04	0
7/22/02 16:30:43	10.71	32.1	10.24	0.8	7.04	15.24	4.98	0
7/22/02 16:35:43	10.71	32.07	10.25	0.79	7.04	15.24	4.95	0
7/22/02 16:40:43	10.72	32.05	10.25	0.8	7.05	15.24	4.89	0 0
7/22/02 16:45:43	10.72	32.16	10.26	0.8	7.05 7.06	15.25 15.25	4,92 5.02	0
7/22/02 16:50:43	10.73 10.73	32.16 32.05	10.27 10.27	0.8 0.81	7.06	15.25	5.05	ŏ
7/22/02 16:55:43 7/22/02 17:00:43	10.73	32.00	10.27	0.81	7.06	15.24	5.03	ō
7/22/02 17:05:43	10.73	32.16	10.28	0.81	7.06	15.24	4.98	0
7/22/02 17:10:43	10.74	32.16	10.28	0.81	7.06	15,25	4,95	0
7/22/02 17:15:43	10.74	32.14	10.28	0.8	7.06	15.25	4.95	0
7/22/02 17:20:43	10.74	32.07	10.29	0.81	7.06	15.24	4.93 4.97	0 0
7/22/02 17:25:43	10.75	32.16	10.29 10.3	0.81 0.8	7.07 7.07	15.25 15.25	4.97	0
7/22/02 17:30:43	10.75 10.76	32.18 32.14	10.31	0.81	7.07	15.26	5	ŏ
7/22/02 17:35:43 7/22/02 17:40:43	10.76	32.1	10.31	0.8	7.07	15.26	5.04	0
7/22/02 17:45:43	10.76	32.07	10.31	0.81	7.08	15.26	5.03	0
7/22/02 17:50:43	10.76	32,14	10.31	0.8	7.08	15.26	5.02	0
7/22/02 17:55:43	10.77	32.07	10.31	0.8	7.08	15.27	5.01	0
7/22/02 18:00:43	10.77	32.16	10.32	0.8	7.09	15.26	5.01	0
7/22/02 18:05:43	10.77	32.1	10.32	0.8	7.09	15.26 15.28	5 5.02	0 0
7/22/02 18:10:43	10.77	32.12	10.33	0.8 0,8	7.09 7.1	15.28	5.02	ŏ
7/22/02 18:15:43	10.78 10.78	32,16 32,23	10.33 10.33	0.81	7.1	15.28	5,07	ŏ
7/22/02 18:20:43 7/22/02 18:25:43	10.78	32.12	10.33	0.81	7.1	15.29	5.09	Ō
7/22/02 18:30:43	10.78	32.16	10.34	0.8	7.1	15.28	5.1	0
7/22/02 18:35:43	10.79	32.12	10.34	0.79	7.1	15.29	5.13	0
7/22/02 18:40:43	10.79	32.07	10.34	0.81	7.11	15.28	5.17	1
7/22/02 18:45:43	10.79	32.1	10.34	0.81	7.11	15.28	5.19	0
7/22/02 18:50:43	10.79	32.12	10.35	0.8	7.11	15.28 15.28	5.21 5.22	0 0
7/22/02 18:55:43	10.8	32.2 32.23	10.35 10.36	0,8 0.81	7.11 7.11	15.28	5.22	0
7/22/02 19:00:43 7/22/02 19:05:43	10.8 10.8	32.18	10.36	0.8	7.11	15.29	5.24	ō
7/22/02 19:10:43	10.8	32.1	10.36	0.8	7.12	15.29	5.25	0
7/22/02 19:15:43	10.8	32.2	10.36	0.81	7.11	15.28	5.25	0
7/22/02 19:20:43	10.8	32,18	10.36	0.8	7.12	15.29	5,26	0
7/22/02 19:25:43	10.8	32.23	10.36	0.81	7.12	15.28	5.26	0
7/22/02 19:30:43	10.8	32.1	10.37	0.8	7.12	15.29	5.27	0 0
7/22/02 19:35:43	10.8	32,12	10.37 10.37	0.8 0.8	7.12 7.12	15.28 15.28	5.28 5.3	0
7/22/02 19:40:43 7/22/02 19:45:43	10.8 1 10.81	32.25 32.2	10.37	0.81	7.12	15.27	5.31	ŏ
7/22/02 19:50:43	10.81	32.2	10.38	0.82	7.12	15.27	5.31	0
7/22/02 19:55:43	10.81	32.2	10.38	0.81	7.12	15.28	5,32	2
7/22/02 20:00:43	10.81	32.12	10.38	0.8	7.12	15.29	5.34	2
7/22/02 20:05:43	10.81	32.23	10.39	0.81	7.12	15.29	5,35	1
7/22/02 20:10:43	10.81	32.2	10.39	0.81	7.13 7.13	15.29 15.29	5.36 5.37	0 1
7/22/02 20:15:43 7/22/02 20:20:43	10.81 10.82	32.14 32.18	10.39 10.39	0.8 0.81	7.13	15.29	5.37	ò
7/22/02 20:25:43	10.82	32.16	10.39	0.81	7.13	15.29	5.37	0
7/22/02 20:30:43	10.82	32.12	10.39	0.81	7.13	15.29	5.37	0
7/22/02 20:35:43	10.83	32.2	10.4	0.8	7.13	15.29	5.38	0
7/22/02 20:40:43	10.83	32.2	10.4	0.81	7.13	15.29	5.38	0
7/22/02 20:45:43	10.83	32.12	10.4	0,8	7.14	15.3	5,39	0
7/22/02 20:50:43	10.83	32.12	10.4	0.8	7.14 7.14	15.3 15.3	5.4 5.41	0 0
7/22/02 20:55:43	10.83 10.83	32.18 32.2	10.4 10.41	0.8 0.8	7.14	15.3	5.4	ŏ
7/22/02 21:00:43 7/22/02 21:05:43	10.83	32.2	10.41	0.8	7.15	15.3	5.4	õ
7/22/02 21:10:43	10.84	32.18	10.41	0.81	7,15	15.3	5.4	0
7/22/02 21:15:43	10.84	32.2	10.41	0.81	7.15	15.31	5.41	0
7/22/02 21:20:43	10.84	32.25	10.42	0.8	7.15	15.31	5.41	0
7/22/02 21:25:43	10.84	32.25	10.42	0.81	7.15	15.31	5.42	0
7/22/02 21:30:43	10.84	32.14	10.42	0.81	7.15	15.31	5.43	0
7/22/02 21:35:43	10.84	32.25	10.42	0.8 0.79	7.15 7.16	15.31 15.31	5.43 5.43	0
7/22/02 21:40:43	10.84 10.85	32,14 32.23	10.42 10.42	0.79	7,16	15.31	5.43	0
7/22/02 21:45:43 7/22/02 21:50:43	10.85	32.25	10.42	0.8	7.16	15.31	5.42	õ
7/22/02 21:55:43	10.85	32,18	10.42	0.81	7.16	15.31	5.43	Ō
7/22/02 22:00:43	10.85	32.2	10.43	0.82	7.16	15.31	5.44	0
7/22/02 22:05:43	10.85	32,18	10.43	0.81	7.16	15.31	5.44	0
7/22/02 22:10:43	10.85	32.18	10.44	0.81	7,17	15.32	5.44	0

Date	mw3a	mw3b	mw3c	mw3d	mw3e	mw3f	canal lain	
7/22/02 22:15:43	10.85	32.25	10.44	0.8 0.81	7.17 7.17	15.32 15.32	5.44 5.44	0 0
7/22/02 22:20:43 7/22/02 22:25:43	10.85 10.85	32.2 32.16	10.44 10.44	0.8	7.17	15.32	5.43	0.
7/22/02 22:30:43	10.86	32.14	10.45	0.8	7.18	15.32	5.44	0
7/22/02 22:35:43	10.86	32.14	10.45	0.81	7.18	15.32	5.44	0
7/22/02 22:40:43	10.86	32.2	10.45	0.81	7.18	15.32	5.45	0
7/22/02 22:45:43	10.86	32.18	10.45	0.81	7.18	15.32	5.44	0
7/22/02 22:50:43	10.86	32.16	10.45	0.81	7,18	15.33	5.45	0 0
7/22/02 22:55:43	10.86	32.25	10.45	0.82	7.18 7.18	15.33 15.33	5.44 5.44	0
7/22/02 23:00:43	10.86 10.87	32.16 32.18	10.45 10.46	0.81 0.81	7.18	15.34	5.44	ŏ
7/22/02 23:05:43 7/22/02 23:10:43	10.87	32.10	10.46	0.8	7.19	15.34	5.44	0
7/22/02 23:15:43	10.87	32.18	10.46	0.81	7.19	15.33	5.44	0
7/22/02 23:20:43	10.87	32.23	10.46	0.8	7.19	15.33	5.44	0
7/22/02 23:25:43	10.87	32.16	10.46	0.8	7.19	15.34	5.44	. 0
7/22/02 23:30:43	10.88	32.16	10.46	0.8	7.19	15.34	5,44 5.44	0
7/22/02 23:35:43	10.88	32.18	10.47	0.81 0.8	7.19 7.2	15.34 15.34	5.44	0
7/22/02 23:40:43	10.88 10.88	32.16 32.2	10.47 10.47	0.8	7.2	15.33	5.44	õ
7/22/02 23:45:43 7/22/02 23:50:43	10.88	32.16	10.47	0.8	7.2	15.34	5.45	Ō
7/22/02 23:55:43	10.88	32.2	10.47	0.8	7.2	15.33	5.45	0
7/23/02 0:00:43	10.88	32.23	10.47	0.8	7.2	15.34	5.45	0
7/23/02 0:05:43	10.88	32.16	10.47	0.81	7.2	15.34	5.45	0
7/23/02 0:10:43	10.88	32.18	10.47	0.81	7.2	15.34	5.44	0
7/23/02 0:15:43	10.88	32.18	10.48	0.8	7.2	15.34	5.45 5.45	0 0
7/23/02 0:20:43	10.89	32.25	10.48 10.48	0.8 0.81	7.2 7.21	15.34 15.34	5.46	õ
7/23/02 0:25:43	10.89 10.89	32.23 32.2	10.48	0.81	7.21	15.35	5.46	ŏ
7/23/02 0:30:43 7/23/02 0:35:43	10.89	32.23	10.49	0.8	7.21	15.34	5.45	0
7/23/02 0:40:43	10.89	32.23	10.49	0.81	7.21	15.35	5.45	0
7/23/02 0:45:43	10.89	32.18	10.49	0.8	7.21	15.34	5.45	0
7/23/02 0:50:43	10.89	32.23	10.49	0.81	7.22	15.34	5.46	0
7/23/02 0:55:43	10.89	32.23	10.5	8.0	7.21	15.35	5.46 5.46	0 0
7/23/02 1:00:43	10.89	32.23	10.49	0.81	7.22 7.22	15.37 15.35	5.46 5.46	0
7/23/02 1:05:43	10.89	32.2 32.18	10.49 10.49	0.8 0.81	7.22	15.35	5,46	0
7/23/02 1:10:43 7/23/02 1:15:43	10.89 10.89	32.18	10.45	0.8	7.22	15.35	5.46	Ō
7/23/02 1:20:43	10.9	32.18	10.5	0.8	7,22	15.37	5.45	0
7/23/02 1:25:43	10.9	32.18	10.5	0.8	7.22	15.37	5.45	0
7/23/02 1:30:43	10.9	32.25	10.5	0.8	7.23	15.37	5.45	0
7/23/02 1:35:43	10.9	32.18	10.5	0.8	7.23	15.38	5.45	0
7/23/02 1:40:43	10.9	32.25	10.5	0.81	7.23	15.37	5.45	0 0
7/23/02 1:45:43	10.9	32.25	10.5	0.81 0.8	7.23 7.23	15.38 15.38	5.45 5.44	0
7/23/02 1:50:43 7/23/02 1:55:43	10.9 10.9	32.2 32.18	10.51 10.51	0.81	7.23	15.38	5,44	õ
7/23/02 1:55:43	10.91	32.18	10.51	0.8	7.23	15.38	5.45	Ō
7/23/02 2:05:43	10.91	32,25	10.51	0.8	7.23	15.38	5.45	0
7/23/02 2:10:43	10.91	32.18	10.51	0.8	7.23	15.38	5.45	0
7/23/02 2:15:43	10.91	32.2	10.51	0.8	7.24	15.38	5.45	0
7/23/02 2:20:43	10.91	32.25	10.51	0.81	7.24	15.38 15.39	5.45 5.45	0
7/23/02 2:25:43	10.91	32.2	10.51 10.52	0.8 0.8	7.24 7.24	15.39	5.45 5.45	0
7/23/02 2:30:43 7/23/02 2:35:43	10.91 10.91	32.23 32.27	10.52	0.79	7.24	15.39	5.45	Ö
7/23/02 2:40:43	10.92	32.23	10.53	0.81	7.24	15.39	5.45	0
7/23/02 2:45:43	10.92	32.25	10.53	0.8	7.24	15.39	5.45	0
7/23/02 2:50:43	10.92	32.2	10.53	0.8	7.24	15.4	5,45	0
7/23/02 2:55:43	10.92	32.2	10.53	0.8	7,25	15.39	5.45	0
7/23/02 3:00:43	10.92	32.25	10.53	0.81	7.25	15.39	5.45	0
7/23/02 3:05:43	10.92	32.23	10.53	0.81	7.25 7.25	15.4 15.4	5.44 5.44	0
7/23/02 3:10:43	10.93 10.93	32.27 32.2	10.53 10.53	0.81 0.8	7.25	15.4	5.45	ŏ
7/23/02 3:15:43 7/23/02 3:20:43	10.93	32.25	10.53	0.81	7.25	15.39	5.45	ō
7/23/02 3:25:43	10.93	32.23	10.53	0.8	7.26	15.4	5.45	0
7/23/02 3:30:43	10.93	32.2	10.54	0.81	7.26	15.41	5.45	0
7/23/02 3:35:43	10.93	32.23	10.54	0.81	7.26	15.4	5.45	0
7/23/02 3:40:43	10. 9 3	32.23	10.54	0.8	7.26	15.4	5.45	0
7/23/02 3:45:43	10.93	32.23	10.54	0.81	7.26	15.41	5.45	0
7/23/02 3:50:43	10.93	32.25	10.54	0.81	7.26 7.27	15.41 15.41	5.45 5.45	0
7/23/02 3:55:43	10.94 10.94	32.23 32.2	10.54 10.54	0.81 0.81	7.26	15.41	5.45 5.45	0
7/23/02 4:00:43 7/23/02 4:05:43	10,94	32.25	10.54	0.8	7.20	15.4	5.45	ő
7/23/02 4:10:43	10.94	32.23	10.55	0.81	7.27	15.41	5.45	ō
7/23/02 4:15:43	10.94	32.2	10.55	0.79	7.27	15.4	5.45	0
7/23/02 4:20:43	10.94	32.23	10.55	0.8	7.27	15.4	5.45	0

ς.

Date	mw3a	mw3b	mw3c	mw3d	mw3e	mw3f	canal rain	
7/23/02 4:25:43	10.94	32.23	10.55	0.81	7.27	15.41	5.45 5.45	0
7/23/02 4:30:43	10.94	32.27	10.55 10.55	0.81 0.81	7.27 7.27	15.41 15.4	5.45 5.45	ŏ
7/23/02 4:35:43 7/23/02 4:40:43	10.94 10.94	32.2 32.2	10.55	0.8	7.27	15.41	5.45	ō
7/23/02 4:45:43	10.94	32.23	10.55	0.8	7.27	15.41	5.45	0
7/23/02 4.50.43	10.94	32.23	10.55	0.8	7.27	15.41	5.45	0
7/23/02 4:55:43	10.94	32.18	10.55	0.8	7.27	15.41	5.45	0
7/23/02 5:00:43	10.94	32.2	10.56	0.8	7.27	15.41	5.45	0
7/23/02 5:05:43	10.94	32.23	10.56	0.81	7.27	15.4	5.45 5.45	0
7/23/02 5:10:43	10.94	32.23	10,56	0.8 0.81	7.27 7.27	15.41 15.41	5.45	0
7/23/02 5:15:43 7/23/02 5:20:43	10.94 10.94	32.23 32.23	10.56 10.56	0.8	7.27	15.41	5.45	õ
7/23/02 5:25:43	10.94	32.25	10.56	0.8	7,27	15.41	5.45	Ō
7/23/02 5:30:43	10.94	32.23	10.57	0.8	7.28	15.4	5.45	0
7/23/02 5:35:43	10.94	32.2	10.56	0.81	7.27	15.4	5.45	0
7/23/02 5:40:43	10.94	32.2	10.57	0,8	7.27	15.41	5.46	0
7/23/02 5:45:43	10.94	32.23	10.57	0.81	7.27	15.41	5,46	0 0
7/23/02 5:50:43	10.94	32.25	10.56	0.81	7.28 7.28	15.41 15.41	5.46 5.46	0
7/23/02 5:55:43 7/23/02 6:00:43	10.94 10.94	32.23 32.23	10.57 10.57	0.81 0.8	7.27	15.4	5.46	õ
7/23/02 6:05:43	10.94	32.23	10.57	0.8	7.28	15.41	5.46	ō
7/23/02 6:10:43	10.94	32.2	10.57	0.8	7.28	15.41	5.46	0
7/23/02 6:15:43	10.94	32.29	10.57	0.81	7,28	15.41	5.46	0
7/23/02 6:20:43	10.94	32.2	10.57	0.81	7.28	15.41	5.46	0
7/23/02 6:25:43	10.95	32.23	10.57	0.81	7.28	15.41	5.46	0
7/23/02 6:30:43	10.94	32.23	10.57	0.81	7.28	15.41	5.45 5.46	0
7/23/02 6:35:43	10.94	32.2	10.57 10.57	0.81 0.81	7.28 7.28	15.4 15.41	5.46	o
7/23/02 6:40:43 7/23/02 6:45:43	10.95 10.95	32.2 32.18	10.57	0.8	7.28	15.4	5.46	õ
7/23/02 6:50:43	10,95	32.18	10.57	0.8	7.28	15,41	5.46	0
7/23/02 6:55:43	10.95	32.25	10.58	0.81	7.28	15.4	5.46	0
7/23/02 7:00:43	10.95	32.23	10.57	0.81	7.28	15.41	5.47	0
7/23/02 7:05:43	10.95	32.2	10.57	0.8	7.28	15.41	5.47	0
7/23/02 7:10:43	10.95	32.2	10.57	0.8	7.28	15.41	5,47	0 0
7/23/02 7:15:43	10.95	32.23	10.57	0.81	7,28 7.28	15.4 15.4	5.47 5.46	0
7/23/02 7:20:43	10.95 10.95	32.2 32.2	10.57 10.57	0.81 0.81	7.28	15.41	5.46	ŏ
7/23/02 7:25:43 7/23/02 7:30:43	10.95	32.23	10.58	0.81	7,28	15.41	5.46	ō
7/23/02 7:35:43	10.95	32.25	10.57	. 0.8	7.28	15.4	5.46	0
7/23/02 7:40:43	10.95	32.23	10.58	0.81	7.28	15.41	5.46	0
7/23/02 7:45:43	10.95	32.25	10.58	0.8	7.28	15.41	5.45	0
7/23/02 7:50:43	10,95	32.2	10.58	0.8	7.28	15.41	5,45	0
7/23/02 7:55:43	10.95	32.25	10.58	0.8	7.28	15.41 15.41	5.45 5.45	0
7/23/02 8:00:43	10.95 10.95	32.2 32.25	10.58 10.58	0.81 0.81	7.28 7.28	15.4	5.44	ŏ
7/23/02 8:05:43 7/23/02 8:10:43	10.95	32.23	10.58	0.81	7.28	15.41	5.44	õ
7/23/02 8:15:43	10.95	32.2	10.58	0.81	7.28	15.41	5.44	0
7/23/02 8:20:43	10.95	32.23	10.58	0.81	7.28	15.41	5.43	0
7/23/02 8:25:43	10.95	32.2	10.58	0.81	7.28	15.41	5.42	0
7/23/02 8:30:43	10.95	32.23	10.58	0.81	7.28	15.41	5.41	0
7/23/02 8:35:43	10.95	32.23	10.58	0.8	7.28	15.41	5.4	0 0
7/23/02 8:40:43	10.95	32.23 32.2	10.58 10.58	0.81 0.81	7.28 7.28	15.41 15.4	5.38 5.37	0
7/23/02 8:45:43 7/23/02 8:50:43	10.95 10.95	32.2	10.58	0.81	7.29	15.41	5,36	ŏ
7/23/02 8:55:43	10.95	32.23	10.58	0.81	7.28	15.4	5.35	0
7/23/02 9:00:43	10.95	32.25	10.58	0.81	7.29	15.41	5.34	0
7/23/02 9:05:43	10.95	32.23	10.58	0.81	7.29	15.41	5.33	0
7/23/02 9:10:43	10.95	32.27	10,58	0.81	7.29	15.41	5.32	0
7/23/02 9:15:43	10.95	32.23	10.59	0.81	7.29	15.41	5.3	0
7/23/02 9:20:43	10.95	32.23	10.58	0.81	7.29 7.29	15.41 15.41	5.28 5.27	0 0
7/23/02 9:25:43	10.95 10.96	32.23 32.23	10.58 10.59	0.81 0.81	7.29	15.41	5.26	Ő
7/23/02 9:30:43 7/23/02 9:35:43	10.95	32.27	10.59	0.81	7.29	15.41	5.25	ō
7/23/02 9:40:43	10.96	32.25	10.59	0.8	7.29	15.41	5.23	0
7/23/02 9:45:43	10.95	32.23	10.59	0.81	7.29	15.41	5.22	0
7/23/02 9:50:43	10.96	32.27	10.59	0.81	7.29	15.42	5.2	0
7/23/02 9:55:43	10,96	32.23	10.59	0.81	7,29	15.41	5.2	0
7/23/02 10:00:43	10.96	32.29	10.59	0.81	7.29	15.41	5.19	0
7/23/02 10:05:43	10.96	32.23	10.59	0.8	7.29 7.29	15.41 15.42	5.17 5.17	0 0
7/23/02 10:10:43	10.96 10.96	32.23 32.25	10.59 10.59	0.81 0.81	7.29	15.42	5.17	0
7/23/02 10:15:43 7/23/02 10:20:43	10.96	32.25	10.59	0.81	7.29	15.41	5.13	ŏ
7/23/02 10:25:43	10.96	32.23	10.59	0.81	7.29	15.41	5.11	Ō
7/23/02 10:30:43	10.96	32.23	10.59	0.82	7.29	15.41	5.12	0

. .


e r L K L

r: L

ł

т . с.

					_	01		
Date	mw3a	mw3b	mw3c	mw3d	mw3e	mw3f	canal rain g	
7/23/02 10:35:43	10.96	32.23	10.59	0.81	7.29	15.41	5.14	0
7/23/02 10:40:43	10.96	32.25	10.59	0.81	7.29	15.41	5.14	0
7/23/02 10:45:43	10.97	32.25	10.59	0.81	7.29	15.42	5.1	1
7/23/02 10:50:43	10.97	32.25	10.59	0.81	7,29	15.41	5.06	0
7/23/02 10:55:43	10.96	32.25	10.6	0.81	7.29	15.41	5.02	0
7/23/02 11:00:43	10.96	32.23	10.59	0.81	7.29	15.41	5	0
7/23/02 11:05:43	10.96	32.25	10.59	0.81	7.29	15.41	5.01	0
7/23/02 11:10:43	10.97	32.29	10.6	0.81	7.29	15.41	5.01	0
7/23/02 11:15:43	10.97	32.25	10.59	0.82	7.29	15.41	4.98	0
7/23/02 11:20:43	10.97	32.29	10.6	0.82	7.3	15.41	5.03	0
7/23/02 11:25:43	10.97	32.29	10.6	0.81	7.3	15.41	5.04	0
7/23/02 11:30:43	10.96	32.25	10.6	0.81	7.3	15,41	5.02	0
7/23/02 11:35:43	10.97	32.25	10.6	0.81	7.3	15.42	5.02	0
7/23/02 11:40:43	10.97	32,27	10.6	0.81	7.3	15.41	5.01	0
7/23/02 11:45:43	10.97	32,29	10.6	0.81	7.3	15.41	4.98	0
7/23/02 11:50:43	10.97	32.23	10.6	0.81	7.3	15.42	4.96	0
7/23/02 11:55:43	10.97	32.29	10.6	0.81	7.29	15.41	4.93	0
7/23/02 12:00:43	10.97	32.29	10.6	0,81	7.29	15.41	4.91	0
7/23/02 12:05:43	10.96	32.25	10.6	0.81	7.29	15.41	4.9	0
7/23/02 12:10:43	10.97	32.31	10.6	0.81	7.29	15.4	4.91	0
7/23/02 12:15:43	10.97	32.27	10.6	0,81	7.29	15.41	4.95	0
7/23/02 12:20:43	10.97	32.31	10.6	0.81	7.29	15.41	4.97	0
7/23/02 12:25:43	10.97	32.33	10.6	0.81	7.29	15.4	4.99	0
7/23/02 12:30:43	10.97	32.29	10.6	0.81	7.29	15.41	5.01	0
7/23/02 12:35:43	10.97	32.25	10.61	0.81	7.29	15.41	5.02	- 0
7/23/02 12:40:43	10.96	32.27	10.6	0.81	7.3	15.41	5.05	0
7/23/02 12:45:43	10.97	32.25	10.6	0.82	7.29	15.41	5.05	0
7/23/02 12:50:43	10.97	32.31	10.6	0.81	7.29	15.41	5.05	0
7/23/02 12:55:43	10.97	32.31	10.6	0,81	7.29	15.41	5	0
7/23/02 13:00:43	10.97	32,27	10.6	0.81	7.29	15.41	4.98	0
7/23/02 13:05:43	10.96	32.25	10.6	0.81	7.29	15.41	4.94	0
7/23/02 13:10:43	10.97	32.29	10.61	0.81	7.29	15.4	4.96	0
7/23/02 13:15:43	10.97	32.29	10.6	0.82	7.3	15.41	5.01	0
7/23/02 13:20:43	10.97	32.29	10.6	0.82	7.29	15.41	5.01	0
7/23/02 13:25:43	10.97	32.31	10.6	0.82	7.3	15.41	5.02	0
7/23/02 13:30:43	10.97	32.33	10.6	0.82	7.3	15.41	5.03	0
7/23/02 13:35:43	10.97	32.31	10.6	0.81	7.3	15.41	5.05	0



APPENDIX E CRDT AND RECOVERY DATA – WELLS #23 and #24

CRDT #23 Raw Data			Recovery #23 Raw Data			CRDT #24 Raw Data			Recovery #24 Raw Data		
Data 8 Tima	mw24a n	nw24b	Date	mw24a	mw24b	Date	mw 24a	mw 24b	Date	mw 24a	mw 24b
Date & Time 7/15/02 2:07:21	9,66	32.34	8/6/02 20:40:00	9.59	32.11	8/7/02 9:23:40	9.51	31.80	8/7/02 16:22:50	9.11	30.95
7/15/02 2:07:22	9.66	32.34	8/6/02 20:40:01	9.59	32.10	8/7/02 9:23:42	9.51	31.71	8/7/02 16:22:51	9.11	30.94
7/15/02 2:07:23	9,66	32.34	8/6/02 20:40:02	9.59	32.11	8/7/02 9:23:43	9.51	31.69	8/7/02 16:22:52	9.11 9.11	30.95 30.95
7/15/02 2:07:24	9,66	32.34	8/6/02 20:40:03	9.59	32.12	8/7/02 9:23:44	9.50	31.66	8/7/02 16:22:53 8/7/02 16:22:54	9.11	30.95
7/15/02 2:07:25	9,66	32.34	8/6/02 20:40:04	9.58	32.12	8/7/02 9:23:44 8/7/02 9:23:45	9.50 9,50	31.64 31.62	8/7/02 16:22:55	9.11	30.94
7/15/02 2:07:26		32.34	8/6/02 20:40:05	9,59 9.59	32.11 32.11	8/7/02 9:23:46	9.50	31.60	8/7/02 16:22:56	9.11	30.95
7/15/02 2:07:27	9.66	32.34	8/6/02 20:40:06 8/6/02 20:40:07	9.59	32.11	8/7/02 9:23:47	9.50	31.56	8/7/02 16:22:57	9.11	30.94
7/15/02 2:07:28		32.34 32.34	8/6/02 20:40:08	9,59	32.11	8/7/02 9:23:48	9.49	31.55	8/7/02 16:22:58	9.11	30.95
7/15/02 2:07:29 7/15/02 2:07:30		32.34	8/6/02 20:40:09	9.59	32.12	6/7/02 9:23:49	9.49	31.52	8/7/02 16:22:59	9.11	30.94
7/15/02 2:07:31	9,66	32.34	8/6/02 20:40:10	9.59	32.12	8/7/02 9:23:50	9,49	31.50	8/7/02 16:23:00	9.11	30.95
7/15/02 2:07:32		32.34	8/6/02 20:40:11	9.59	32.11	8/7/02 9:23:51	9.49	31.48	8/7/02 16:23:01	9.11 9.11	30.94 30.95
7/15/02 2:07:33	9.66	32.34	8/6/02 20:40:12	9.59	32.11	8/7/02 9:23:52	9.48 9.48	31.48 31.45	8/7/02 16:23:02 8/7/02 16:23:03	9,10	30.94
7/15/02 2:07:34		32.34	8/6/02 20:40:15	9.59	32.11 32.12	8/7/02 9:23:53 8/7/02 9:23:54	9,47	31.43	8/7/02 16:23:04	9.11	30.94
7/15/02 2:07:35		32.34	8/6/02 20:40:15 8/6/02 20:40:16	9.59 9.59	32.12	8/7/02 9:23:55	9,47	31.41	8/7/02 16:23:05	9.10	30,95
7/15/02 2:07:36		32.34 32.34	8/6/02 20:40:17	9.59	32.12	8/7/02 9:23:56	9.47	31.41	8/7/02 16:23:06	9.11	30.95
7/15/02 2:07:37 7/15/02 2:07:38		32.34	8/6/02 20:40:17	9.59	32.12	8/7/02 9:23:57	9.47	31.40	8/7/02 16:23:07	9,11	30.95
7/15/02 2:07:39		32.34	8/6/02 20:40:18	9.59	32.12	8/7/02 9:23:58	9.46	31.38	8/7/02 16:23:08	9.10	30.94
7/15/02 2:07:40		32.34	8/6/02 20:40:19	9.59	32.11	8/7/02 9:23:59	9.46	31.38	8/7/02 16:23:09	9.11	30,95 30,95
7/15/02 2:07:41		32.34	8/6/02 20:40:20	9.59	32.12	8/7/02 9:24:00	9.46	31.37	8/7/02 16:23:10 8/7/02 16:23:11	9.11 9.10	30,95
7/15/02 2:07:42		32.34	B/6/02 20:40:21	9,59	32.11	6/7/02 9:24:01 6/7/02 9:24:02	9.46 9.45	31.36 31.34	8/7/02 16:23:12	9.10	30.94
7/15/02 2:07:43		32.34	8/6/02 20:40:22	9.59	32.12 32.11	8/7/02 9:24:02	9.45	31.35	8/7/02 16:23:13	9.11	30.94
7/15/02 2:07:44		32.34	8/6/02 20:40:23 8/6/02 20:40:24	9.58 9.69	32.11	8/7/02 9:24:04	9,45	31.34	8/7/02 16:23:14	9.11	30.94
7/15/02 2:07:45		32.34 32.34	8/6/02 20:40:25	9.59	32.12	8/7/02 9:24:05	9.44	31.32	8/7/02 16:23:15	9.11	30.94
7/15/02 2:07:46 7/15/02 2:07:47		32.34	8/6/02 20:40:26	9.59	32.11	8/7/02 9:24:06	9.44	31.33	8/7/02 16:23:16	9.11	30.94
7/15/02 2:07:48		32.34	8/6/02 20:40:27	9,59	32.12	8/7/02 9:24:07	9.44	31.32	8/7/02 16:23:17	9.11	30.93
7/15/02 2:07:49		32.34	8/6/02 20:40:28	9.59	32.10	8/7/02 9:24:08	9.44	31.30	8/7/02 16:23:18	9.11	30.94
7/15/02 2:07:50		32.34	8/6/02 20:40:29	9,59	32.11	8/7/02 9:24:09	9.43	31.30	8/7/02 16:23:19 8/7/02 16:23:20	9.11 9,11	30.95 30.94
7/15/02 2:07:51		32.34	8/6/02 20:40:30	9.59	32.11	8/7/02 9:24:12 8/7/02 9:24:12	9.43 9.43	31,28 31,28	8/7/02 16:23:21	9.10	30,94
7/15/02 2:07:52		32.34	8/6/02 20:40:31	9.59	32.11 32.11	8/7/02 9:24:12	9.43	31.20	8/7/02 16:23:22	9.10	30.95
7/15/02 2:07:53		32.34	8/6/02 20:40:32 8/6/02 20:40:33	9.59 9.59	32.10	8/7/02 9:24:14	9.43	31,27	8/7/02 16:23:23	9.10	30.95
7/15/02 2:07:54		32.34 32.34	8/6/02 20:40:34	9.59	32.12	8/7/02 9:24:14	9.42	31.26	8/7/02 16:23:24	9.11	30,95
7/15/02 2:07:55 7/15/02 2:07:55		32.34	8/6/02 20:40:35	9.59	32.11	8/7/02 9:24:15	9.42	31.26	8/7/02 16:23:25	9.10	30.95
7/15/02 2:07:57		32.34	8/6/02 20:40:36	9.58	32.10	8/7/02 9:24:16	9.42	31.25	8/7/02 16:23:26	9.11	30.96
7/15/02 2:07:58		32.34	8/6/02 20:40:37	9.59	32.10	8/7/02 9:24:17	9.42	31.25	8/7/02 16:23:29	9.10	30.94
7/15/02 2:07:5		32.34	B/6/02 20:40:38	9.58	32.10	8/7/02 9:24:18	9.42	31.25	8/7/02 16:23:29	9.11 9.11	30.94 30.94
7/15/02 2:08:00		32.34	8/6/02 20:40:39	9.59	32.10	8/7/02 9:24:19	9.41 9.41	31.24 31.24	8/7/02 16:23:30 8/7/02 16:23:31	9,10	30.94
7/15/02 2:08:01		32.34	8/6/02 20:40:40	9.59	32.11	8/7/02 9:24:20 8/7/02 9:24:21	9.41	31.24	8/7/02 16:23:31	9.11	30.94
7/15/02 2:08:02		32.34	8/6/02 20:40:41	9.59 9,59	32.10 32.10	8/7/02 9:24:22	9.40	31.23	8/7/02 16:23:32	9.11	30.95
7/15/02 2:08:03		32.34 32.34	8/6/02 20:40:42 8/6/02 20:40:43	9,58	32.11	8/7/02 9:24:23	9.40	31.21	8/7/02 16:23:33	9.11	30.95
7/15/02 2:08:04 7/15/02 2:08:04		32.34	8/6/02 20:40:44	9.58	32.10	8/7/02 9:24:24	9.40	31.22	8/7/02 16:23:34	9.11	30,95
7/15/02 2:08:0		32.34	8/6/02 20:40:45	9,58	32.11	8/7/02 9:24:25	9,40	31.22	8/7/02 16:23:35	9.11	30.94
7/15/02 2:08:0		32.34	8/6/02 20:40:46	9.58	32.11	8/7/02 9:24:26	9.40	31.21	8/7/02 16:23:36	9,11	30.95
7/15/02 2:08:0		32.34	8/6/02 20:40:47	9.58	32.11	8/7/02 9:24:27	9.40	31.23	8/7/02 16:23:37	9.10	30.94 30.95
7/15/02 2:08:0		32.34	8/6/02 20:40:48	9.59	32.11	8/7/02 9:24:28	9.38 9.38	31.19 31.21	8/7/02 16:23:38 8/7/02 16:23:39	9.10 9.10	30.95
7/15/02 2:08:1		32.34	8/6/02 20:40:49	9,58	32.11 32.10	8/7/02 9:24:29 8/7/02 9:24:30	9.38	31.21	8/7/02 16:23:40	9.10	30.95
7/15/02 2:08:1		32.34	8/6/02 20:40:50	9.58 9.58	32.10	8/7/02 9:24:31	9.38	31.19	8/7/02 16:23:41	9.11	30.95
7/15/02 2:08:1		32.34 32.34	8/6/02 20:40:51 8/6/02 20:40:54	9.58	32.12	8/7/02 9:24:32	9.38	31.19	8/7/02 16:23:42	9,11	30.95
7/15/02 2:08:1 7/15/02 2:08:1		32.34	8/6/02 20:40:54	9.5B	32.12	8/7/02 9:24:33	9,38	31.17	8/7/02 16:23:43	9.11	30.94
7/15/02 2:08:1		32.34	8/6/02 20:40:55	9.5B	32.10	8/7/02 9:24:34	9.38	31.17	8/7/02 16:23:44	9.11	30.95
7/15/02 2:08:1		32.34	8/6/02 20:40:56	9.58	32.11	8/7/02 9:24:35	9.38	31.17	8/7/02 16:23:45	9.11	30.94
7/15/02 2:08:1		32.34	8/6/02 20:40:56	9,58	32.11	8/7/02 9:24:36	9.37	31.15	8/7/02 16:23:46	9.11	30.94
7/15/02 2:08:1	8 9.65	32.34	8/6/02 20:40:57	9.58	32.11	8/7/02 9:24:37		31.16 31.15	8/7/02 16:23:47 8/7/02 16:23:48	9.11 9.11	30.94 30.95
7/15/02 2:08:1		32.34	8/6/02 20:40:58	9.58	32.12 32.11	8/7/02 9:24:38 8/7/02 9:24:39	9.37	31.15	8/7/02 16:23:49	9.10	30.93
7/15/02 2:08:2		32.34	8/6/02 20:40:59 8/6/02 20:41:00	9.58 9.58	32.11	8/7/02 9:24:40	9.37	31.15	8/7/02 16:23:50	9.10	30.94
7/15/02 2:08:2		32.34 32.34	8/6/02 20:41:01	9,58	32.11	8/7/02 9:24:41	9.36	31.15	8/7/02 16:23:51	9.11	30,95
7/15/02 2:08:2 7/15/02 2:08:2		32.34	8/6/02 20:41:02	9.58	32.10	8/7/02 9:24:42	9.36	31.14	8/7/02 16:23:52	9.11	30.94
7/15/02 2:08:2		32.34	8/6/02 20:41:03	9.59	32.11	8/7/02 9:24:43		31.14	8/7/02 16:23:53	9.11	30.95
7/15/02 2:08:2		32.34	8/6/02 20:41:04	9.58	32.12	8/7/02 9:24:44		31.14	8/7/02 16:23:54	9,11	30.94
7/15/02 2:08:2		32.34	8/6/02 20:41:05	9.58	32.11	8/7/02 9:24:45		31.14	8/7/02 16:23:55	9.11	30.94
7/15/02 2:08:2	7 9.65	32.34	8/6/02 20:41:06	9.58	32.11	8/7/02 9:24:46		31.13 31.13	8/7/02 16:23:56 8/7/02 16:23:57	9.11 9.11	30.95 30.94
7/15/02 2:08:2		32.34	8/6/02 20:41:07	9.58	32.12 32.12	8/7/02 9:24:47 8/7/02 9:24:48			8/7/02 16:23:58	9.10	30,95
7/15/02 2:08:2		32.34	8/6/02 20:41:08	9,58 9,58	32.12	8/7/02 9:24:51		31.13	8/7/02 16:23:59	9.10	30.94
7/15/02 2:08:3			8/6/02 20:41:09 8/6/02 20:41:10	9.58	32.12	8/7/02 9:24:52		31.12	8/7/02 16:24:00	9.10	30.95
7/15/02 2:08:3 7/15/02 2:08:3			8/6/02 20:41:11	9.58	32.11	8/7/02 9:24:52			8/7/02 16:24:01	9.11	30.95
7/15/02 2:08:3			8/6/02 20:41:12	9.58	32.11	8/7/02 9:24:53	9.34	31.13	8/7/02 16:24:02	9.11	30.95
7/15/02 2:08:3			8/6/02 20:41:13	9.58	32.11	8/7/02 9:24:53			B/7/02 16:24:03	9.10	30.94
7/15/02 2:08:3		32.34	8/6/02 20:41:14	9,58		8/7/02 9:24:54			8/7/02 16:24:04	9,11	30.95
7/15/02 2:08:3	6 9.65		8/6/02 20:41:15	9.58		8/7/02 9:24:55			8/7/02 16:24:05	9.10 9.11	30.93 30.94
7/15/02 2:08:3			8/6/02 20:41:16	9.58	32,11	B/7/02 9:24:56 B/7/02 9:24:57			8/7/02 16:24:08 8/7/02 16:24:08	9.11	30.94
7/15/02 2:08:3			8/6/02 20:41:17	9.58 9.59	32.10 32.10	8/7/02 9:24:57 8/7/02 9:24:58			8/7/02 16:24:08	9.10	
7/15/02 2:08:3			8/6/02 20:41:18 8/6/02 20:41:19	9.59 9.58		8/7/02 9:24:59			8/7/02 16:24:10	9.10	
7/15/02 2:08:4			8/6/02 20:41:19	9,58		8/7/02 9:25:00			8/7/02 16:24:10	9.10	
7/15/02 2:08:4 7/15/02 2:08:4			8/6/02 20:41:21	9.57		8/7/02 9:25:01			8/7/02 16:24:11	9.10	
1110/02 2,00.4	0.00										

N:HYDRO\NAPLES\GGATE 99.0010.007\APT Report\CRDT\gg24crdt-all2.xls / gg24crdt-all2.xls / App D

CRDT #23 Raw Data			Recovery #23 Raw Data			CRDT #24 Raw Data			Recovery #24 Raw Data		
			Date	mw24a	mw24b	Date	mw 24a	mw 24b	Date	mw 24a	mw 24b
Date & Time 7/15/02 2:08:43	mw24a : 9.65	mw24b 32.34	8/6/02 20:41:22	9.58	32.12	8/7/02 9:25:02	9.32	31.11	B/7/02 16:24:12	9.11	30.93
7/15/02 2:08:44	9.65	32.34	8/6/02 20:41:23	9.58	32.12	8/7/02 9:25:03	9.32	31.10	8/7/02 16:24:13	9.10 9.10	30.95 30.94
7/15/02 2:08:45	9.65	32.34	8/6/02 20:41:24	9.59	32.12	8/7/02 9:25:04 8/7/02 9:25:05	9.32 9.32	31.11 31.11	8/7/02 16:24:14 8/7/02 16:24:15	9.10	30.94
7/15/02 2:08:46	9.65 9.65	32.34 32.34	8/6/02 20:41:25 8/6/02 20:41:26	9.58 9.58	32.12 32.12	8/7/02 9:25:06	9,32	31.11	8/7/02 16:24:16	9.10	30.94
7/15/02 2:08:47 7/15/02 2:08:48	9.65	32.34	8/6/02 20:41:27	9,59	32.11	8/7/02 9:25:07	9.32	31.10	8/7/02 16:24:17	9.10	30.94
7/15/02 2:08:49	9.64	32.34	8/6/02 20:41:28	9.58	32.11	8/7/02 9:25:08	9.32	31.11	8/7/02 16:24:18	9.10 9.10	30.94 30,93
7/15/02 2:08:50	9.64	32.34	8/6/02 20:41:29	9.58	32.12	8/7/02 9:25:09 8/7/02 9:25:10	9.32 9.31	31.10 31.10	8/7/02 16:24:19 8/7/02 16:24:20	9.10	30,95
7/15/02 2:08:51	9.64 9.64	32.34 32.34	8/6/02 20:41:30 8/6/02 20:41:33	9,59 9,59	32.12 32.11	8/7/02 9:25:11	9.32	31.10	8/7/02 16:24:21	9.10	30.95
7/15/02 2:08:52 7/15/02 2:08:53	9,64	32.34	8/6/02 20:41:33	9.59	32.12	8/7/02 9:25:12	9.31	31.09	8/7/02 16:24:22	9,10	30.94
7/15/02 2:08:54	9.64	32.34	8/6/02 20:41:34	9.59	32.12	8/7/02 9:25:13	9,31	31.10	8/7/02 16:24:23	9.10 9.10	30.94 30.93
7/15/02 2:08:55		32.34	8/6/02 20:41:35	9.59	32.13 32.12	8/7/02 9:25:14 8/7/02 9:25:15	9.31 9.31	31.10 31.09	8/7/02 16:24:24 8/7/02 16:24:25	9,10	30.94
7/15/02 2:08:56	9.64 9.64	32.34 32.34	8/6/02 20:41:35 8/6/02 20:41:36	9.59 9.59	32.12	8/7/02 9:25:16	9.31	31.09	8/7/02 16:24:26	9.10	30.94
7/15/02 2:08:57 7/15/02 2:08:58		32.34	8/6/02 20:41:37	9.60	32.13	8/7/02 9:25:17	9,31	31.10	8/7/02 16:24:27	9.10	30,95
7/15/02 2:08:59		32.34	8/6/02 20:41:38	9.60	32.12	8/7/02 9:25:18	9.31	31.09	8/7/02 16:24:28 8/7/02 16:24:29	9.10 9.10	30.93 30.94
7/15/02 2:09:00		32.34	8/6/02 20:41:39	9.60	32.11 32.12	8/7/02 9:25:19 8/7/02 9:25:20	9,30 9,30	31.08 31.09	8/7/02 16:24:30	9.10	30.94
7/15/02 2:09:01		32.34 32.34	8/6/02 20:41:40 8/6/02 20:41:41	9.63 9,60	32.12	8/7/02 9:25:21	9.30	31.08	8/7/02 16:24:31	9,10	30,93
7/15/02 2:09:02 7/15/02 2:09:03		32.34	8/6/02 20:41:42	9.60	32.12	8/7/02 9:25:22	9.30	31.08	8/7/02 16:24:32	9.10	30.95
7/15/02 2:09:04		32.34	8/6/02 20:41:43	9.60	32.11	8/7/02 9:25:23	9.30	31.09	8/7/02 16:24:33 8/7/02 16:24:34	9.10 9.10	30.93 30.95
7/15/02 2:09:05		32.34	8/6/02 20:41:44	9,60	32.12 32.12	8/7/02 9:25:24 8/7/02 9:25:25	9,30 9,30	31.09 31.08	8/7/02 16:24:35	9.10	30.94
7/15/02 2:09:06		32.34 32.34	8/6/02 20:41:45 8/6/02 20:41:46	9.60 9.60	32.12	8/7/02 9:25:26	9.30	31.09	8/7/02 16:24:36	9.10	30.95
7/15/02 2:09:07 7/15/02 2:09:08		32.34	8/6/02 20:41:47	9,60	32.12	8/7/02 9:25:27	9,29	31.08	8/7/02 16:24:37	9,10	30.93
7/15/02 2:09:09		32.34	8/6/02 20:41:48	9.60	32.12	8/7/02 9:25:30	9.29	31.08	8/7/02 16:24:38 8/7/02 16:24:39	9.10 9.10	30.94 30.94
7/15/02 2:09:10		32.34	8/6/02 20:41:49	9.61	32.12 32.12	8/7/02 9:25:30 8/7/02 9:25:31	9.29 9.29	31.08 31.08	8/7/02 16:24:39	9.10	30.94
7/15/02 2:09:11		32,34 32,34	8/6/02 20:41:50 8/6/02 20:41:51	9.61 9.61	32.12	8/7/02 9:25:32	9,29	31.08	8/7/02 16:24:41	9.10	30.95
7/15/02 2:09:12 7/15/02 2:09:13		32.34	8/6/02 20:41:52	9.61	32.11	8/7/02 9:25:32	9.29	31.08	8/7/02 16:24:42	9.10	30,94
7/15/02 2:09:14		32.34	8/6/02 20:41:53	9.61	32.12	8/7/02 9:25:33	9.29	31.07	8/7/02 16:24:43 8/7/02 16:24:44	9.11 9.11	30.95 30.94
7/15/02 2:09:15		32.34	8/6/02 20:41:54	9.62	32.10 32.11	8/7/02 9:25:34 8/7/02 9:25:35	9.29 9.28	31.08 31.07	8/7/02 16:24:44	9,10	30.94
7/15/02 2:09:16		32.34 32.34	8/6/02 20:41:55 8/6/02 20:41:56	9.61 9.62	32.11	8/7/02 9:25:36	9.28	31.07	8/7/02 16:24:47	9.10	30.94
7/15/02 2:09:17 7/15/02 2:09:18		32.34	8/6/02 20:41:57	9,62	32.12	8/7/02 9:25:37	9.28	31.06	8/7/02 16:24:48	9.10	30.96
7/15/02 2:09:19		32.34	8/6/02 20:41:58	9.62	32.12	8/7/02 9:25:38	9,28	31.07	8/7/02 16:24:49 8/7/02 16:24:49	9.11 9.10	30.95 30,95
7/15/02 2:09:20		32.34	8/6/02 20:41:59	9.62 9.61	32.13 32.13	8/7/02 9:25:39 8/7/02 9:25:40	9.28 9,28	31.06 31.06	8/7/02 16:24:50	9.10	30.94
7/15/02 2:09:21 7/15/02 2:09:22		32.34 32.34	8/6/02 20:42:00 8/6/02 20:42:01	9.61	32.12	8/7/02 9:25:41	9.28	31.06	8/7/02 16:24:51	9.11	30,94
7/15/02 2:09:23		32.34	8/6/02 20:42:02	9.61	32.12	8/7/02 9:25:42	9.27	31.07	8/7/02 16:24:52	9.10	30.93
7/15/02 2:09:24	9.64	32.34	8/6/02 20:42:03	9.62	32.12	8/7/02 9:25:43	9.27 9.27	31.06 31.06	8/7/02 16:24:53 8/7/02 16:24:54	9.11 9.10	30.94 30.94
7/15/02 2:09:25		32.34	8/6/02 20:42:04 8/6/02 20:42:05	9,62 9,61	32.12 32.12	8/7/02 9:25:44 8/7/02 9:25:45	9.27	31.06	8/7/02 16:24:55	9,10	30.96
7/15/02 2:09:26 7/15/02 2:09:27		32.34 32.34	8/6/02 20:42:06	9,62	32.12	8/7/02 9:25:46	9.27	31.07	B/7/02 16:24:56	9.10	30.95
7/15/02 2:09:28			8/6/02 20:42:07	9.62	32,12	8/7/02 9:25:47	9.27	31.04	8/7/02 16:24:57	9.11	30.94
7/15/02 2:09:29	9.63		8/6/02 20:42:08	9.62	32.12	8/7/02 9:25:48 8/7/02 9:25:49	9,27 9.27	31.04 31.04	8/7/02 16:24:58 8/7/02 16:24:59	9.11 9.10	30.94 30.94
7/15/02 2:09:30			8/6/02 20:42:09 8/6/02 20:42:12	9.62 9.63	32.12 32.12	B/7/02 9:25:50	9.26	31.06	8/7/02 16:25:00	9.10	30,94
7/15/02 2:09:31 7/15/02 2:09:32			8/6/02 20:42:12	9.63	32.12	8/7/02 9:25:51	9,27	31.04	8/7/02 16:25:01	9.11	30,94
7/15/02 2:09:33			8/6/02 20:42:13	9,63	32.12	8/7/02 9:25:52	9.26	31.04	8/7/02 16:25:02	9.10 9.10	30.94 30.93
7/15/02 2:09:34			8/6/02 20:42:14	9.63	32.12 32.13	8/7/02 9:25:53 8/7/02 9:25:54	9.26 9,26	31.04 31.04	8/7/02 16:25:03 8/7/02 16:25:04	9.10	30,94
7/15/02 2:09:35			8/6/02 20:42:14 8/6/02 20:42:15	9.63 9.63	32.13	8/7/02 9:25:55	9.25	31.04	8/7/02 16:25:05	9,10	30.95
7/15/02 2:09:36 7/15/02 2:09:37			8/6/02 20:42:16	9.63	32.11	8/7/02 9:25:56	9.26	31.04	8/7/02 16:25:06	9,10	30.95
7/15/02 2:09:30			8/6/02 20:42:17	9,63	32.12	8/7/02 9:25:57	9,26	31.04 31,03	8/7/02 16:25:07 8/7/02 16:25:08	9.11 9.10	30.94 30.94
7/15/02 2:09:39			8/6/02 20:42:18 8/6/02 20:42:19	9.63 9.63	32.13 32.12	8/7/02 9:25:58 8/7/02 9:25:59	9.25 9.26	31.03	8/7/02 16:25:09	9.10	30.94
7/15/02 2:09:40 7/15/02 2:09:41			8/6/02 20:42:20	9.63	32.12	8/7/02 9:26:00	9.25	31.03	8/7/02 16:25:10	9.10	30.94
7/15/02 2:09:42			8/6/02 20:42:21	9.63	32.12	B/7/02 9:26:01	9.25	31.03	8/7/02 16:25:11	9.10	30.94
7/15/02 2:09:43	3 9.63		8/6/02 20:42:22	9,63	32.12	8/7/02 9:26:02	9.25 9.25	31.04 31.02	8/7/02 16:25:12 8/7/02 16:25:13	9.10 9.10	30.95 30.96
7/15/02 2:09:44			8/6/02 20:42:23 8/6/02 20:42:24	9.63 9.63	32.12 32.11	8/7/02 9:26:03 8/7/02 9:26:04	9.25	31.02	8/7/02 16:25:14	9.10	30.96
7/15/02 2:09:45 7/15/02 2:09:45			8/6/02 20:42:25	9.64	32.11	8/7/02 9:26:05	9,25		8/7/02 16:25:15	9,10	30.95
7/15/02 2:09:47			8/6/02 20:42:26	9.64	32.12	8/7/02 9:26:06	9.25	31.03	8/7/02 16:25:16	9.10	30,95
7/15/02 2:09:48	8 9.63		8/6/02 20:42:27	9.64	32.12	8/7/02 9:26:09	9.25 9.25		8/7/02 16:25:17 8/7/02 16:25:18	9.10 9.10	30,94 30.95
7/15/02 2:09:49			8/6/02 20:42:28 8/6/02 20:42:29	9.64 9.64	32.13 32.12	8/7/02 9:26:10 8/7/02 9:26:10	9.25		8/7/02 16:25:19	9,10	30.95
7/15/02 2:09:50 7/15/02 2:09:51			8/6/02 20:42:30	9.64	32.13	8/7/02 9:26:11	9.24	31.02	8/7/02 16:25:20	9.10	30.95
7/15/02 2:09:5		32.34	8/6/02 20:42:31	9.64	32.13	8/7/02 9:26:11	9.24		8/7/02 16:25:21	9.10	30.94
7/15/02 2:09:5	3 9,63	32.34	8/6/02 20:42:32	9.64	32.12	8/7/02 9:26:12 8/7/02 9:26:13	9.24 9.24		8/7/02 16:25:22 8/7/02 16:25:23	9.10 9.10	30.94 30.94
7/15/02 2:09:5			8/6/02 20:42:33 8/6/02 20:42:34	9.64 9.64	32.12 32.12	8/7/02 9:26:13	9.24		8/7/02 16:25:26	9.10	30.95
7/15/02 2:09:5 7/15/02 2:09:5			8/6/02 20:42:34	9.64	32.13	8/7/02 9:26:15	9.24	31,02	8/7/02 16:25:26	9.10	30,95
7/15/02 2:09:5			8/6/02 20:42:36	9.64	32,12	8/7/02 9:26:16	9.24	31.03	8/7/02 16:25:27	9.10	30.95
7/15/02 2:09:5	8 9.63		8/6/02 20:42:37	9.64	32.13	8/7/02 9:26:17 8/7/02 9:26:18	9.24 9.24	31.02 31.02	8/7/02 16:25:28 8/7/02 16:25:28	9.10 9.10	30,96 30,95
7/15/02 2:09:5			8/6/02 20:42:38 8/6/02 20:42:39	9.64 9.64	32.12 32.12	8/7/02 9:26:19	9.24		8/7/02 16:25:29	9.10	30.96
7/15/02 2:10:0 7/15/02 2:10:0			8/6/02 20:42:40	9.64	32.11	B/7/02 9:26:20	9.23	31.02	8/7/02 16:25:30	9.10	30.94
7/15/02 2:10:0	2 9.63	32.35	8/6/02 20:42:41	9.64	32.12	8/7/02 9:26:21	9.23		8/7/02 16:25:31	9.10	30.95 30.94
7/15/02 2:10:0			8/6/02 20:42:42 8/6/02 20:42:43	9.65 9.64	32.11 32.12	8/7/02 9:26:22 8/7/02 9:26:23			8/7/02 16:25:32 8/7/02 16:25:33	9,10 9.10	
7/15/02 2:10:0	4 9.63	3 32.35	0/0/02 20.42.43	5.04				5			

CRDT #23 Raw Data				Recovery #23 Raw Data			CRDT #24 Raw Data			Recovery #24 Raw Data		
Date & Time	m	w24a m	w24b	Date	mw24a	mw24b	Date	mw 24a	mw 24b	Date	mw 24a	mw 24b
7/15/02 2:		9,63	32.34	8/6/02 20:42:44	9,65	32.13	8/7/02 9:26:24	9.23	31.01	8/7/02 16:25:34	9.10	30.94
7/15/02 2:1		9.63	32.35	8/6/02 20:42:45	9.65	32.13	8/7/02 9:26:25	9.23	31.02	8/7/02 16:25:35	9.10 9,10	30,95 30,95
7/15/02 2:1		9.63	32.35	8/6/02 20:42:46	9.65	32.13	8/7/02 9:26:26	9.23 9.23	31.01 31.02	8/7/02 16:25:36 8/7/02 16:25:37	9,10	30.95
7/15/02 2:		9.63	32.34	8/6/02 20:42:47	9,65	32.12 32.13	8/7/02 9:26:27 8/7/02 9:26:28	9.23	31.02	8/7/02 16:25:38	9.10	30.95
7/15/02 2:		9.63	32.35	8/6/02 20:42:48 8/6/02 20:42:51	9.65 9.65	32.13	8/7/02 9:26:29	9.23	31.01	8/7/02 16:25:39	9.10	30,94
7/15/02 2:		9,63 9,63	32.34 32.35	8/6/02 20:42:51	9.66	32.12	8/7/02 9:26:30	9.23	31.02	8/7/02 16:25:40	9.10	30.95
7/15/02 2: 7/15/02 2:		9.63	32.35	8/6/02 20:42:52	9.65	32.12	8/7/02 9:26:31	9.23	31.01	8/7/02 16:25:41	9,10	30.95
7/15/02 2:		9.63	32.34	8/6/02 20:42:53	9,65	32.12	8/7/02 9:26:32	9.23	31.01	8/7/02 16:25:42	9.10	30.94
7/15/02 2:		9.63	32.35	8/6/02 20:42:53	9.65	32.12	8/7/02 9:26:33	9.23	31.02	8/7/02 16:25:43	9.10	30.95
7/15/02 2:		9,63	32,35	8/6/02 20:42:54	9.65	32.13	8/7/02 9:26:34	9.23	31.01	8/7/02 16:25:44	9,10	30.95
7/15/02 2:		9.63	32.34	8/6/02 20:42:55	9,65	32.13	8/7/02 9:26:35	9.23 9.23	31.02 31.01	8/7/02 16:25:45 8/7/02 16:25:46	9.10 9.10	30.95 30.94
7/15/02 2:		9.63	32.35	8/6/02 20:42:56	9.65	32,13	8/7/02 9:26:36 8/7/02 9:26:37	9.23 9.23	31.00	8/7/02 16:25:47	9,10	30.95
7/15/02 2:		9.63	32.34 32.35	8/6/02 20:42:57 8/6/02 20:42:58	9.66 9,65	32.12 32.13	8/7/02 9:26:38	9.23	31.01	8/7/02 16:25:48	9.10	30.95
7/15/02 2: 7/15/02 2:		9.63 9.63	32.35	8/6/02 20:42:59	9.66	32.13	8/7/02 9:26:39	9.23	31.01	8/7/02 16:25:49	9.10	30,95
7/15/02 2:		9,63	32.34	8/6/02 20:43:00	9,66	32.14	8/7/02 9:26:40	9.22	31.02	8/7/02 16:25:50	9.10	30.94
7/15/02 2:		9.63	32.35	8/6/02 20:43:01	9.66	32.13	8/7/02 9:26:41	9.22	31.02	8/7/02 16:25:51	9.11	30.94
7/15/02 2:		9.63	32.34	8/6/02 20:43:02	9,66	32.13	8/7/02 9:26:42	9,23	31.01	8/7/02 16:25:52	9,10	30.95
7/15/02 2:	10:24	9.63	32.34	8/6/02 20:43:03	9.66	32.12	8/7/02 9:26:43	9.22	31.01	8/7/02 16:25:53	9.10 9.10	30,93 30,95
7/15/02 2:		9.63	32.35	8/6/02 20:43:04	9.66	32.13	8/7/02 9:26:44 8/7/02 9:26:45	9.22 9.22	31.02 31.02	8/7/02 16:25:54 8/7/02 16:25:55	9,10	30.95
7/15/02 2:		9.63	32.34	8/6/02 20:43:05	9.66 9.66	32.13 32.13	8/7/02 9:26:48	9.22	31.01	8/7/02 16:25:56	9.10	30.95
7/15/02 2:		9.63 9.63	32.34 32.35	8/6/02 20:43:06 8/6/02 20:43:07	9.66	32.13	8/7/02 9:26:48	9.22	31.01	8/7/02 16:25:57	9.10	30.95
7/15/02 2: 7/15/02 2:		9.63	32.35	8/6/02 20:43:08	9.66	32.13	8/7/02 9:26:49	9.21	31.02	8/7/02 16:25:58	9.10	30.94
7/15/02 2:		9.63	32.35	8/6/02 20:43:09	9.66	32.14	8/7/02 9:26:50	9.22	31.02	8/7/02 16:25:59	9.11	30.94
7/15/02 2:		9.63	32,34	8/6/02 20:43:10	9,66	32.12	6/7/02 9:26:50	9.22	31.02	8/7/02 16:26:00	9,10	30.94
7/15/02 2:		9.62	32.34	8/6/02 20:43:11	9.66	32.13	8/7/02 9:26:51	9.22	31.01	8/7/02 16:26:01	9.10	30.94
7/15/02 2:		9,62	32.34	8/6/02 20:43:12	9.66	32.12	8/7/02 9:26:52	9.21	31.01	8/7/02 16:26:02	9.10	30,95
7/15/02 2:	:10:34	9,62	32.35	8/6/02 20:43:13	9.66	32.14	8/7/02 9:26:53	9.22	31.01	8/7/02 16:26:05 8/7/02 16:26:05	9.10 9.10	30.95 30.94
7/15/02 2:		9.62	32,34	8/6/02 20:43:14	9.66	32.13	8/7/02 9:26:54	9,22 9,21	31.02 31.01	8/7/02 16:26:05	9.10	30.94
7/15/02 2:		9.62	32.34	8/6/02 20:43:15	9.66 9.66	32.13 32.14	8/7/02 9:26:55 8/7/02 9:26:56	9.21	31.01	8/7/02 16:26:07	9.10	30,95
7/15/02 2:		9.62 9,62	32.35 32.34	8/6/02 20:43:16 8/6/02 20:43:17	9.66	32.14	8/7/02 9:26:57	9.21	31.01	8/7/02 16:26:07	9.10	30.94
7/15/02 2: 7/15/02 2:		9,62	32.34	8/6/02 20:43:18	9,66	32.13	8/7/02 9:26:58	9.21	31.01	8/7/02 16:26:08	9.10	30.94
7/15/02 2:		9.62	32.34	8/6/02 20:43:19	9.66	32.14	8/7/02 9:26:59	9.21	31.01	8/7/02 16:26:09	9.10	30.94
7/15/02 2		9.62	32.34	8/6/02 20:43:20	9.66	32.12	8/7/02 9:27:00	9.21	31.00	8/7/02 16:26:10	9.10	30.94
7/15/02 2		9.62	32.35	8/6/02 20:43:21	9.66	32.12	8/7/02 9:27:01	9.21	31.01	8/7/02 16:26:11	9.10	30.94
7/15/02 2		9.62	32.34	8/6/02 20:43:22	9.66	32.12	8/7/02 9:27:02	9.21	31.01	8/7/02 16:26:12	9.10	30.95
7/15/02 2		9.62	32.34	8/6/02 20:43:23	9.66	32.13	8/7/02 9:27:03	9.21 9.21	31.01	8/7/02 16:26:13 8/7/02 16:26:14	9.10 9.10	30.94 30.95
7/15/02 2		9.62	32.35	8/6/02 20:43:24	9.66	32.13	8/7/02 9:27:04 8/7/02 9:27:05	9.21	31.01 31.00	8/7/02 16:26:15	9,10	30.93
7/15/02 2		9,62	32.34 32.34	8/6/02 20:43:25 8/6/02 20:43:26	9.66 9.66	32.13 32.13	8/7/02 9:27:05	9.21	31.00	8/7/02 16:26:16	9.10	30.94
7/15/02 2		9.62 9.62	32.34	8/6/02 20:43:27	9.66	32.13	8/7/02 9:27:07	9.21	31.01	6/7/02 16:26:17	9.10	30.94
7/15/02 2 7/15/02 2		9,62	32.35	8/6/02 20:43:30	9,66	32.13	8/7/02 9:27:08	9.21	31.01	8/7/02 16:26:18	9.10	30,95
7/15/02 2		9.62	32,35	8/6/02 20:43:30	9,67	32.14	8/7/02 9:27:09	9.21	31.00	8/7/02 16:26:19	9.10	30,95
7/15/02 2		9.62	32,35	8/6/02 20:43:31	9.66	32.14	8/7/02 9:27:10	9.21	31.00	8/7/02 16:26:20	9.10	30.94
7/15/02 2		9.62	32.35	8/6/02 20:43:32	9.67	32.13	8/7/02 9:27:11	9.21	31.01	8/7/02 16:26:21	9,10	30.95
7/15/02 2	:10:53	9,62	32,35	8/6/02 20:43:32	9.66	32.13	8/7/02 9:27:12	9.21	31.01	8/7/02 16:26:22	9.10	30,94 30.94
7/15/02 2		9.62	32.34	8/6/02 20:43:33	9.66	32.14	8/7/02 9:27:13	9.21 9.21	31.01 31.00	8/7/02 16:26:23 8/7/02 16:26:24	9.10 9.10	30.94
7/15/02 2		9.62	32.35	8/6/02 20:43:34	9.67 9.67	32.14 32.13	8/7/02 9:27:14 8/7/02 9:27:15	9.20	31.00	8/7/02 16:26:25	9,10	30.94
7/15/02 2		9.62 9.62	32.35 32.34	8/6/02 20:43:35 8/6/02 20:43:36	9.66	32.13	8/7/02 9:27:16	9.21	31.00	8/7/02 16:26:26	9,10	30.95
7/15/02 2 7/15/02 2		9.62	32.34	8/6/02 20:43:37	9.66	32.13	8/7/02 9:27:17	9.21	31.00	8/7/02 16:26:27	9.10	30,94
7/15/02 2		9.62	32.35	8/6/02 20:43:38	9.67	32.14	8/7/02 9:27:18	9,21	31.01	8/7/02 16:26:28	9,10	30.95
7/15/02 2		9.62	32.35	8/6/02 20:43:39	9.66	32.13	8/7/02 9:27:19	9.20	31.01	8/7/02 16:26:29	9.10	30.94
7/15/02 2	2:11:01	9.62	32.35	8/6/02 20:43:40	9.66	32.14	8/7/02 9:27:20	9.20	31.00	8/7/02 16:26:30	9,10	30.94
7/15/02 2		9.62	32.35	8/6/02 20:43:41	9.67	32.14	8/7/02 9:27:21	9.20	31.00	8/7/02 16:26:31 8/7/02 16:26:32	9.10 9.10	30,94 30,93
7/15/02 2		9.62	32.35	8/6/02 20:43:42 8/6/02 20:43:43	9.67 9.67	32.14 32.14	8/7/02 9:27:22 8/7/02 9:27:23	9.20 9.20	31.00 31.00	8/7/02 16:26:32	9,10	30.95
7/15/02 2		9.62 9.62	32.35 32.35	8/6/02 20:43:43	9.67	32.14	8/7/02 9:27:24	9.20	31.00	8/7/02 16:26:34	9.10	30.94
7/15/02 2 7/15/02 2		9.62	32.33	8/6/02 20:43:45	9.67	32.14	8/7/02 9:27:27	9.20	31,00	8/7/02 16:26:35	9.10	30,95
7/15/02 2		9.62	32,35	8/6/02 20:43:46	9.67	32.14	8/7/02 9:27:27	9,21	31.01	8/7/02 16:26:36	9.10	30.94
7/15/02 2		9.62	32.35	8/6/02 20:43:47	9.67	32.14	8/7/02 9:27:28	9.20	31.00	8/7/02 16:26:37	9.10	30.95
7/15/02 2		9.62	32.35	8/6/02 20:43:48	9.67	32.14	8/7/02 9:27:29	9.20		8/7/02 16:26:38	9.10	30.95
7/15/02 2		9.62	32.35	8/6/02 20:43:49	9.67	32.14	8/7/02 9:27:29	9.20		8/7/02 16:26:39	9.10	30.96
7/15/02 2	2:11:11	9.62	32.35	8/6/02 20:43:50	9,67	32.12	8/7/02 9:27:30	9.20		8/7/02 16:26:40	9.10	30,95
7/15/02 2		9.62	32.35	8/6/02 20:43:51	9.67	32.14	8/7/02 9:27:31	9,20		8/7/02 16:26:41 8/7/02 16:26:44	9.10 9.10	30.95 30.95
7/15/02 2		9.62	32.34	8/6/02 20:43:52	9.67	32.14	8/7/02 9:27:32	9.20 9.20		8/7/02 16:26:44 8/7/02 16:26:44	9.10 9,10	30.95 30.94
7/15/02 2		9.62	32.35	8/6/02 20:43:53	9.67 9.67	32.14 32.13	8/7/02 9:27:33 8/7/02 9:27:34	9.20		8/7/02 16:26:44	9,10	30.94
7/15/02 2		9.62 9.62	32.34 32.35	8/6/02 20:43:54 8/6/02 20:43:55	9.67	32.13	8/7/02 9:27:35	9.20		8/7/02 16:26:46	9.10	30.94
7/15/02 2		9.62	32.35	8/6/02 20:43:56	9.67	32.10	8/7/02 9:27:36	9.20		8/7/02 16:26:46	9.10	30,94
7/15/02 2		9.62	32.35	8/6/02 20:43:57	9.67	32.14	8/7/02 9:27:37	9.20		8/7/02 16:26:47	9.10	30.96
7/15/02 2		9,62	32.35	8/6/02 20:43:58	9.67	32.15	8/7/02 9:27:38	9.20	30.99	8/7/02 16:26:48	9,10	30.95
7/15/02 2		9.62	32.35	8/6/02 20:43:59	9.67	32.14	8/7/02 9:27:39	9,20		8/7/02 16:26:49	9.10	30.96
7/15/02 2		9.62	32.35	8/6/02 20:44:00	9.67	32.14	8/7/02 9:27:40	9.20		8/7/02 16:26:50	9.10	30.95
7/15/02 2		9.62	32.35	8/6/02 20:44:01	9.67	32.13	8/7/02 9:27:41	9.20		8/7/02 16:26:51	9,10	30.95
7/15/02 2		9.62	32.34	8/6/02 20:44:02	9.68		8/7/02 9:27:42			8/7/02 16:26:52	9.10	30.95 30.96
7/15/02 2		9.62	32.34	8/6/02 20:44:03			8/7/02 9:27:43 8/7/02 9:27:44			8/7/02 16:26:53 8/7/02 16:26:54	9.10 9.10	30.96
7/15/02 2		9.62	32.34 32.35	8/6/02 20:44:04 8/6/02 20:44:05	9,67 9,67		8/7/02 9:27:44			8/7/02 16:26:55	9.10	30.95
7/15/02 2	2.11:20	9,62	06,30	010102 20,77.00	2,01	02.10	0.1.70 VIL1.70	0.20				

bbs marks m	CRDT #23 Raw Data			Recovery #23 Raw Data			CRDT #24 Raw Data			Recovery #24 Raw Data			
m m		9 4		Data	mu24a	mw24h	Date	mw 24a	mw 24b	Date	mw 24a	mw 24b	
Trickog 2:1128 Botto 33.1 BUTCS								9.20					
min best is in the second se													
min star													
model sign sign <t< td=""><td></td><td></td><td></td><td>•••</td><td></td><td></td><td></td><td></td><td>31.00</td><td></td><td></td><td></td></t<>				•••					31.00				
ministry ministry				8/6/02 20:44:11	9.68								
ministry abs 22.33 bas 22.34 bas 22.54 bas 23.54 bas 23.54 bas 23.54 bas 23.54 bas 23.54 bas 23.54 bas 23.55 <t< td=""><td>7/15/02 2:11:33</td><td></td><td></td><td></td><td></td><td></td><td></td><td></td><td></td><td></td><td></td><td></td></t<>	7/15/02 2:11:33												
Triso2 21158 B42 S2.34 B4702 24715 S.10 S.09 B7702 24727 S.00 S7702 24727 S.00 S.00 S7772 24727										B/7/02 16:27:04	9.10		
Tristo 2:11:37 8.62 32.34 BM02 20:41:9 BB 32.15 BF/02 EV/149 Los 30.84 BF/02 EV/149 Los 33.84 Tristo 2:11:40 B.62 32.35 BM02 20:41:10 B.64 32.15 BF/02 EV/249 B.10 30.84 BF/02 EV/249 B.10 30.84 Tristo 2:11:41 B.62 32.35 BM02 20:41:10 B.64 32.15 BF/02 EV/249 B.10 30.84 BF/02 EV/141 B.66 30.84 Tristo 2:11:41 B.62 32.34 BM02 20:41:21 B.67 27.11 B.10 30.84 Tristo 2:11:44 B.62 32.14 BF/02 EV/24 B.68 22.14 BF/02 EV/21 B.10 30.84 BF/02 EV/11 B.10 30.84 Tristo 2:11:46 B.62 32.35 BE002 20:44:27 B.61 30.84 BF/02 EV/11 B.10 30.84 BF/					9.68	32.14							
Thistory 11:00 List List <thlist< th=""> <thlist< th=""> List <thlist< td="" th<=""><td>7/15/02 2:11:37</td><td></td><td></td><td></td><td></td><td></td><td></td><td></td><td></td><td></td><td></td><td></td></thlist<></thlist<></thlist<>	7/15/02 2:11:37												
Trisoz 21:40 D.G. D.S.S. D.M. 2023 D.M. 2023 <thd.m. 2023<="" th=""> D.M. 2023 <thd.m.2< td=""><td></td><td></td><td></td><td></td><td></td><td></td><td></td><td></td><td></td><td></td><td></td><td>30.95</td></thd.m.2<></thd.m.>												30.95	
Tristoz Tristoz <t< td=""><td></td><td></td><td></td><td></td><td></td><td></td><td>8/7/02 9:27:59</td><td></td><td></td><td></td><td></td><td></td></t<>							8/7/02 9:27:59						
Triblog 2:11-42 Biolog 2:11-42 Biolog 2:11-42 Biolog 2:11-44 Biolog 2:11-46 Biolog 2:11-46 Biolog 2:11-46 Biolog 2:11-46 Biolog 2:11-47 Biolog		9.62											
International and the second													
Triboz 21:14 B/T/Z 23:55 B/T/Z 23:44 B/T/Z 22:44 B/T/Z 22:45 B/T/Z 22:47 10:10 30:38 B/T/Z 22:47 10:10 30:34 B/T/Z 22:47 <t< td=""><td></td><td></td><td></td><td></td><td></td><td></td><td></td><td>9,19</td><td>30.98</td><td></td><td></td><td></td></t<>								9,19	30.98				
71H002 211.46 9.2 32.55 84/02 23.44 84/02 23.15 81/02 23.00 81.16 30.36 81/02 10.33.4 71H002 211.47 8.22 32.35 84/02 32.15 87/02 82.00 8.20 30.06 87/02 10.277.16 81.00 87/02 10.277.16 81.00 87/02 10.277.16 81.00 87/02 10.277.16 81.00 87/02 10.00 87/02 10.00 87/02 10.00 87/02 10.00 87/02 10.00 87/02 10.00 87/02 10.00 87/02 10.00 87/02 10.00 87/02 10.00 87/02 10.00 87/02 10.00 87/02 10.00 10.0													
7/1602 21:147 8.82 22:15 177/22 16 10.09 177/22 16 10.09 177/22 10.09 177/22 10.09	7/15/02 2:11:46												
Integ2 11-bs Bec2 22:34 BMC02 20:44:29 Bec8 22:16 B/7/02 20:209 B/10 B/7/02 16:27:16 B/10 B/7/02 16:27:16 B/10 B/7/02 16:27:16 B/10 B/7/02 16:27:16 B/10 B/10 B/7/02 16:27:16 B/10 B/10 B/7/02 16:27:18 B/10 B/7/02 16:27:18 B/10 B/7/02 16:27:23 B/10 B/7/02 16:27:23 B/10 B/10 <thb 10<="" th=""> <thb 10<<="" td=""><td></td><td></td><td></td><td></td><td></td><td></td><td></td><td></td><td></td><td></td><td></td><td>30.94</td></thb></thb>												30.94	
Theory 2:11:50 9:22 32:34 8:602 20:44:30 56:88 22:14 8:7/22 22:601 51:8 51:10 51:00 <t< td=""><td></td><td></td><td></td><td></td><td></td><td>32.15</td><td></td><td></td><td></td><td></td><td></td><td></td></t<>						32.15							
7/1602 21131 8.42 3.2.4 8600 204432 6.46 32.15 877/02 22.11 9.16 877/02 12.27.23 9.10 30.94 7/1602 21134 8.62 3.2.45 8000 204432 8.68 32.15 877/02 22.113 9.10 30.98 877/02 12.27.24 8.10 30.94 7/1602 21136 8.62 3.2.44 8000 204434 5.68 32.15 877/02 22.81.16 9.19 30.98 877/02 12.27.26 8.10 30.94 7/1602 21136 9.62 3.2.44 8000 204439 5.68 32.14 877/02 22.81.16 9.19 30.98 877/02 12.27.28 8.10 30.94 7/1602 21136 9.62 32.34 8000 204439 9.68 32.14 877/02 22.81.16 9.19 30.98 877/02 12.27.28 8.10 30.94 7/1602 212.15 9.62 32.35 8000 204441 9.68 32.14 877/02 22.82.16 9.19 30.98 877/02 12.27.28 8.10 30.94 7/1602 212.20 9.62 32.35 8000 204444 9.68 32.14 877/02 22.82.5 9.19 30.98 877/02 12.27.28 <													
17 1000 21.3 877.0 22.812 8.97.0 22.812 8.97.0 89.09 877.02 12.73 9.10 30.94 771602 11.15 8.62 32.34 8002 22.14 8.170 30.94 877.02 12.87.2 8.10 30.94 771602 11.15 8.62 32.34 8002 22.14 877.02 22.81.4 9.19 30.98 877.02 12.87.2 8.10 30.94 711602 11.15 8.62 32.34 8002 22.14 877.02 22.81.4 9.19 30.98 877.02 12.87.72 8.10 30.94 711602 11.15 8.62 32.34 8607.22 22.81.4 877.02 22.81.4 9.19 30.98 877.02 16.07.33 9.10 30.94 711602 12.21.0 8.62 32.34 867.02 22.82.4 9.19 30.98 877.02 16.07.33 9.10 30.94 711602 12.22.0 8.62 <t< td=""><td></td><td></td><td></td><td></td><td></td><td></td><td></td><td></td><td></td><td></td><td></td><td></td></t<>													
interno 2:11:54 BEQ: 2:24 BEGG: 20:44:33 BEBB 2:16 B7/72 2:21:16 BIG: 2:24 BEDG: 20:44:34 SEB 2:16 B7/72 2:21:16 BIG: 2:23:35 BEDG: 20:44:36 SEB 2:16 B7/72 2:21:16 BIG: 2:23:35 BEDG: 20:44:36 SEB 2:16 B7/72 2:22:16 BIG: 2:17:37 SED 3:10 3:1													
Tritistic 2:11:55 6.8.C 22.34 BisC2 20:443 6.8.B 32:14 BisC2 BisC2 <thc2< th=""> <thc2< th=""> <thc2< th=""></thc2<></thc2<></thc2<>													
T/1602 211.65 Bulk 22.43 Bulk 21.4 Bulk Bulk<	7/15/02 2:11:55												
THISD End 23.35 End(2) 21.47 End PT/C2 PT													
Tribico 2:1:1:50 9.4:2 2:2:4 9:60 2:1:4 977/02 9:2:8:16 9:19 30.49 877/02 10:2:1:2 10 30.49 7/15/02 2:1:2:0 9.6:2 3:2:3 8:6002 2:0:4:4:30 9.68 3:2:1:5 877/02 9:2:8:2 119 30.49 877/02 10:2:7:31 3:1:0 30.94 7/15/02 2:1:1:0 9.6:2 3:2:3:5 8%002 2:0:4:4:4 9.69 3:2:1:5 877/02 9:2:2:2:1 19 30.94 877/02 10:2:7:31 3:1:0 30.95 7/15/02 2:1:2:0 9.6:2 3:2:3:5 8%002 2:0:4:44 9.69 3:2:1:5 877/02 9:2:2:2:4 19 30.99 877/02 16:2:7:3:4 9:10 30.95 7/15/02 2:1:2:0 9.6:2 3:2:3:5 8%002 2:0:4:4:4 9.69 3:2:1:5 877/02 9:2:8:2:6 1:9 30.99 877/02 16:2:7:3:7 9:10 30.95 7/15/02 2:1:2:0 9.6:2 3:2:3:5 8%002 2:0:4:4:4:8 9.69 3:2:1:5 877/02 9:2:2:2:4:1 9:0 30.99 877/02 16:2:7:4:7 9:10 30.95 7/15/02 2:1:2:0 9.6:2 3:2:3:5 8%002 2:0:4:4:5:8 9:6 3:0:0 8%7/02							8/7/02 9:28:17	9.19					
17160221200 9.22 32.34 90002 2014-30 34.85 32.15 90702 20220 119 30.96 87702 1627.30 3.10 30.95 77150221210 9.23 32.35 98002 2014412 9.68 32.15 97702 202201 1.19 30.96 97702 1627.32 9.10 30.95 771502211215 9.62 32.35 89002 201443 9.68 32.15 97702 922.32 1.19 30.96 87702 1627.33 9.10 30.95 771502211225 9.62 32.35 89002 2014434 9.68 32.15 87702 922.82 1.19 30.98 87702 1627.34 9.10 30.98 771602212244 9.62 32.35 89002 2014434 9.69 32.15 87702 922.82 1.19 30.98 87702 1627.33 8.10 30.98 77160221259 9.62 32.35 89002 2014434 9.69 32.15 87702 92.82 1.19 30.98 87702 1627.41 8.10 30.98 77160221259 9.62 32.35 89002 2014456 9.68 32.15 87702 92.82 1.19 30.98 87702 1627.41 8.10			32.34										
Inition Sec.													
THISD2 2:12:15 BRCP 20:44:12 9.60 32:14 B/T/D2 2:22:23 9.19 30.98 B/T/D2 15:27:32 9.10 30.98 711502 2:12:25 8:62 32:35 B/ODC 20:44:44 9:68 32:15 B/T/D2 2:22:55 9:10 30.98 B/T/D2 15:27:34 9:10 30.98 711502 2:12:25 8:62 32:35 B/ODC 20:44:44 9:66 32:15 B/T/D2 9:22:27 9:19 30.99 B/T/D2 15:27:34 9:10 30.98 711502 2:12:45 9:62 32:35 B/ODC 20:44:49 9:68 32:15 B/T/D2 9:22:27 9:19 30.99 B/T/D2 16:27:73 9:10 30.98 711502 2:12:45 9:62 32:35 B/ODC 20:44:49 9:68 32:15 B/T/D2 9:22:29 9:19 30.99 B/T/D2 16:27:34 9:10 30.98 711502 2:12:35 9:62 32:35 B/ODC 20:44:39 9:69 32:16 B/T/D2 9:22:31 9:19 30.99 B/T/D2 16:27:34 9:10 30.98 711502 2:13:15 9:62 32:35 B/ODC 20:44:51										8/7/02 16:27:31	9,10		
ThiD02 21:220 9.62 32.35 B/B/02 20:44:43 9.68 32.15 B/T/02 19:22:4 9.13 30.49 B/T/02 19:27:35 B.10 30.59 T/IS02 21:230 9.62 32.35 B/B/02 20:44:45 9.68 32.15 B/T/02 19:22:45 9.13 30.59 B/T/02 19:27:35 8.10 30.59 T/IS02 21:230 9.62 32.35 B/B/02 20:44:44 9.68 32.15 B/T/02 19:22:3 9.13 30.59 B/T/02 19:27:35 9.10 30.59 T/IS02 21:245 9.62 32.35 B/B/02 20:44:40 9.68 32.15 B/T/02 19:22:30 9.18 30.59 B/T/02 19:27:49 9.10 30.59 T/IS02 21:256 9.62 22.35 B/B/02 20:44:50 9.69 32.15 B/T/02 29:28:31 5.19 30.59 B/T/02 19:27:44 9.10 30.59 T/IS02 21:300 9.62 23.35 B/B/02 20:44:52 9.69 32.16 B/T/02 29:28:33 9.19 30.59 B/T/02 19:27:44 9.10 30.59 T/IS02 21:300 9.62 32.35 B/B/02 20:44:54 9.69 32.16 B/T/02 29:28:33 9.19													
Phylog 21:225 91:02 23:35 BH02 20:44:44 93 23:15 B7/702 92:225 91:0 30:99 B7/702 12:7:36 91:0 30:99 71:602 21:235 96:02 20:34:44 95:69 32:15 B7/702 91:02 30:99 B7/702 12:7:36 91:0 30:99 71:602 21:245 96:02 20:3:44 96:02 20:4:44 95:69 32:15 B7/702 92:22.8 91:9 30:99 B7/702 12:7:39 91:0 30:95 71:602 21:250 96:2 32:35 B6/02 20:44:50 95:69 32:15 B7/702 92:23:2 91:9 30:99 B7/702 12:7:44 91:0 30:95 71:602 21:305 9:69 32:35 B6/02 20:44:55 9:69 32:17 B7/702 92:33 91:0 30:99 B7/702 12:7:44 91:1 30:95 71:602 21:31:15 9:62 32:35 B4/02 20:44:55 9:69 32:17 B7/702 92:33 91:0 30:99 B7/702 12:3	7/15/02 2:12:20												
n1902 21.233 5.02 32.35 BM002 20:4448 9.65 32.15 BYT02 92:827 9.19 30.99 BYT02 16:27:37 9.10 30.95 711602 21:245 9.62 32.35 BM02 20:4449 9.68 32.15 BYT02 92:827 9.19 30.99 BYT02 16:27:37 9.10 30.95 711602 21:245 9.62 32.35 BM02 20:4450 9.65 32.15 BYT02 92:823 9.19 30.99 BYT02 16:27:33 9.10 30.95 711602 21:255 9.62 32.35 BM02 20:4450 9.65 32.15 BYT02 92:833 9.19 30.99 BYT02 16:27:44 9.11 30.95 711602 21:310 9.62 32.35 BM02 20:4452 9.69 32.16 BYT02 92:833 9.19 30.99 BYT02 16:27:44 9.11 30.94 711602 21:315 9.62 32.35 BM02 20:4454 9.69 32.16 BYT02 92:833 9.19 30.98 BYT02 16:27:44 9.11 30.94 711602 21:315 9.62 32.35 BM02 20:4459 9.69 32.16 BYT02 92:8336 9.19 30.98 BYT													
Trificiolog 21:240 9.62 23:25 8//02 20:4448 9.68 32:15 8//702 9:28:26 9/19 30.99 8//702 16:27:33 9.10 30.395 7/15002 21:256 9.62 32:35 8//02 20:4450 9.68 32:15 8//702 9:28:26 9.19 30.99 8//702 16:27:33 9.10 30.385 7/15002 21:256 9.62 32:35 8//02 20:4451 9.68 32.15 8//702 9:28:32 9.19 30.99 8//702 16:27:44 9.10 30.395 7/15002 21:310 9.62 32:35 8//02 20:4451 9.68 32.17 8//702 9:28:32 9.19 30.99 8//702 16:27:44 9.11 30.94 7/15002 21:310 9.62 32:35 8//02 20:44:55 9.69 32.17 8//702 9:28:34 9.19 30.98 8/7702 9:27:44 9.11 30.94 7/15002 21:320 9.62 32:35 8//02 20:44:55 9.69 32.16 8//702 9:28:34 9.19 30.98 8/7702 9:27:44 9.10 30.98 7/15002 21:320 9.62<								9.19	30.99				
7/1602 21245 9.62 23.35 B0602 20.4450 5.65 22.16 B7702 92.8250 9.19 30.99 B7702 162.77.39 9.10 30.95 7/1502 212.55 9.62 32.35 B1602 20.4450 8.69 32.15 B7702 92.8231 9.19 30.99 B7702 162.77.4 9.10 30.95 7/1502 213.05 9.62 32.35 B1602 20.4453 8.68 32.17 B7702 9.2823 9.19 30.99 B7702 162.77.4 9.11 30.95 7/1502 213.15 9.62 32.35 B1602 20.4453 8.68 32.17 B7702 8.2834 9.19 30.89 B7702 162.77.46 9.11 30.95 7/1502 213.15 9.62 32.35 B1602 20.4457 9.69 32.16 B7702 28.283 9.19 30.89 B7702 162.746 9.10 30.95 B7702 162.746 9.10 30.95 B7702 162.746 9.10 30.95 71602 21.335 9.602 32.			32.35										
7/16/02 9/12/25/5 9/62 32.35 B/002/20/43/50 52.56 32.16 B/7/02/20/23/50 6.19 50.99 B/7/02/16/27/40 6.11 30.96 7/16/02 213.00 9.62 32.35 B/002/20/44/51 8.68 32.15 B/7/02/20/23/231 9.19 30.99 B/7/02/16/27/42 9.10 30.95 7/16/02 213.10 9.62 32.35 B/002/20/44/52 9.69 32.16 B/7/02/20/23/31 9.19 30.99 B/7/02/16/27/43 9.11 30.95 7/16/02 213.10 9.62 32.35 B/002/20/44/56 9.69 32.16 B/7/02/20/23/35 9.19 30.99 B/7/02/16/27/45 9.11 30.95 7/16/02 213.25 B/002/20/44/56 9.69 32.16 B/7/02/20/23/35 9.19 30.99 B/7/02/16/27/45 9.11 30.95 7/16/02 213.35 B/002/20/44/56 9.69 32.16 B/7/02/20/28/33 9.19 30.99 B/7/02/16/27/45 9.10 30.95 7/16/02 213.35 B/002/20/44/50 9.68 32.16 B/7/02/29/28/33 9.19 30.99													
n = 0.000 n = 0.000 <th =<="" td=""><td></td><td></td><td></td><td></td><td></td><td></td><td></td><td></td><td></td><td></td><td>9.11</td><td>30,95</td></th>	<td></td> <td></td> <td></td> <td></td> <td></td> <td></td> <td></td> <td></td> <td></td> <td></td> <td>9.11</td> <td>30,95</td>											9.11	30,95
7/16/02 2113:05 9.62 32.35 8/6/02/02/44:53 9.69 32.17 8/7/02/92/833 9.19 31.00 8/7/02/16/27/43 9.10 30.94 7/16/02 213:15 9.62 32.35 8/6/02/02/44:54 9.69 32.17 8/7/02/92/833 9.19 30.98 8/7/02/16/27/43 9.11 30.94 7/16/02 213:15 9.62 32.35 8/6/02/04:455 9.69 32.16 8/7/02/92/833 9.19 30.98 8/7/02/16/27/43 9.11 30.95 7/16/02 213:35 9.62 32.35 8/6/02/20/44:57 9.69 32.16 8/7/02/92/833 9.19 30.98 8/7/02/16/27/47 9.10 30.95 7/16/02 213:35 9.62 32.25 8/6/02/20/44:59 9.69 32.16 8/7/02/92/838 9.19 30.98 8/7/02/16/27/49 51.0 30.94 7/16/02 213:35 9.62 32.35 8/6/02/04:450 9.69 32.16 8/7/02/92/834 9.19 30.98 8/7/02/16/2744 9.10 <td< td=""><td></td><td></td><td></td><td></td><td>9.68</td><td>32,15</td><td></td><td></td><td></td><td></td><td></td><td></td></td<>					9.68	32,15							
7/15/02 213:15 9.62 32.35 8/60 32.10 6/17/02 92.83.4 9.10 30.86 8/7/02 162.7:44 9.11 30.95 7/15/02 213:25 9.62 32.35 8/6/02 20:44:55 9.69 32.16 8/7/02 92:83.4 9.19 30.99 8/7/02 162.7:46 9.11 30.95 7/15/02 213:25 9.62 32.35 8/6/02 20:44:55 9.69 32.16 8/7/02 92:83 9.19 30.99 8/7/02 162.7:46 9.10 30.94 7/15/02 21:3:35 9.62 32.35 8/6/02 20:44:50 9.69 32.16 8/7/02 92:8:38 9.19 30.99 8/7/02 16:27:44 9.10 30.94 7/15/02 21:3:45 9.62 32:35 8/6/02 20:45:00 9.69 32.16 8/7/02 92:8:34 9.19 30.99 8/7/02 16:27:45 9.10 30.94 7/15/02 21:3:45 9.62 32:35 8/6/02 20:45:00 9.69 32.16 8/7/02 92:24:40 9.19	7/15/02 2:13:05												
n1/bl/2 11/bl/2 12/bl/2 12/bl/2 11/bl/2 12/bl/2 11/bl/2 10/bl/2 11/bl/2 10/bl/2 11/bl/2 10/bl/2 11/bl/2			32.30	0/0/02 20.44.00								30.95	
TrisB02 213:25 9.62 32.35 8/6/02 20:44:56 9.69 32.16 87/102 92:83:7 919 30.99 87/102 16:27:46 9.11 30.95 7/15/02 213:35 9.62 32.35 8/6/02 20:44:59 9.69 32.16 87/102 92:83:3 9.19 30.99 87/702 16:27:48 9.10 30.95 7/15/02 213:35 9.62 32.35 8/602 20:45:50 9.69 32.16 87/702 92:83:49 9.19 30.98 87/702 16:27:50 9.10 30.94 7/15/02 213:45 9.62 32.35 8/602 20:45:01 9.68 32.16 87/702 92:8:44 9.19 30.98 87/702 16:27:52 9.10 30.94 7/15/02 21:45:0 9.62 32:35 8/602 20:45:05 9.69 32.17 87/702 92:8:45 9.19 30.98 87/702 16:27:55 9.10 30.94 7/15/02 21:4:10 9.62 32:35 8/602 20:45:05 9.69 32.17 87/702 <							8/7/02 9:28:35						
7/15/02 2113:30 9.62 32.35 6/6/00 20:44:50 9.69 32.16 6/7/02 9:28:39 9.19 30.99 8/7/02 16:27:48 9.10 30.94 7/15/02 2113:40 9.62 32.35 8/6/02 20:44:50 9.69 32.16 8/7/02 9:28:39 9.19 30.99 8/7/02 16:27:49 9.10 30.94 7/15/02 213:45 9.62 32.35 8/6/02 20:45:01 9.69 32.16 8/7/02 9:28:44 9.19 30.99 8/7/02 16:27:51 9.11 30.94 7/15/02 213:45 9.62 32.35 8/6/02 20:45:01 9.69 32.16 8/7/02 9:28:44 9.19 30.99 8/7/02 16:27:53 9.10 30.94 7/15/02 21:4:00 9.62 32.35 8/6/02 20:45:03 9.69 32.17 8/7/02 9:28:44 9.19 30.99 8/7/02 16:27:53 9.10 30.94 7/15/02 21:4:10 9.62 32.35 8/6/02 20:45:06 9.69 32.17 8/7/02 9:28:47 9.19 30.99 8/7/02 16:27:59 9.10 30.94 7/15/02 21:4:10 9.62 32.35 8/6/02 20:45:06 9.69 32.17 8/7/02 9:28:47 9.19 <td></td> <td></td> <td></td> <td></td> <td></td> <td></td> <td></td> <td></td> <td></td> <td></td> <td></td> <td></td>													
1/16/02 31.33 30.23 80/002 20.44:55 9.69 32.16 87/702 9.19 30.99 87/702 10:27:50 9.10 30.94 7/16/02 213:30 9.62 32.35 8/6/02 20.45:00 9.69 32.16 87/702 9:28:34 9.19 30.98 87/702 16:27:50 9.10 30.94 7/16/02 213:50 9.62 32.35 8/6/02 20.45:02 9.69 32.16 87/702 9:28:42 9.19 30.98 87/702 16:27:51 9.11 30.94 7/16/02 214:05 9.62 32.35 8/6/02 20.45:03 9.69 32.17 87/702 9:28:44 9.19 30.99 87/702 16:27:54 9.10 30.94 7/16/02 214:15 9.62 32.35 8/6/02 20.45:05 9.69 32.17 87/702 9:28:44 9.19 30.99 87/702 16:27:55 9.10 30.94 7/16/02 214:15 9.62 32.35 8/6/02 20.45:07 9.68 32.17 87/702 9:28:44 9.19													
7/15/02 213:45 9.62 32.35 8/6/02 20:45:00 9.69 32:16 8/7/02 9:28:40 9:19 30:98 8/7/02 16:27:51 9:10 30:94 7/15/02 213:55 9:62 32:34 8/6/02 20:45:02 9:69 32:16 8/7/02 9:28:42 9:19 30:98 8/7/02 16:27:55 9:10 30:94 7/15/02 21:4:00 9:62 32:35 8/6/02 20:45:05 9:69 32:17 8/7/02 9:28:45 9:19 30:99 8/7/02 16:27:55 9:10 30.94 7/15/02 21:4:10 9:62 32:35 8/6/02 20:45:05 9:69 32:17 8/7/02 9:28:47 9:19 30:99 8/7/02 16:27:55 9:10 30.94 7/15/02 21:42:0 9:62 32:35 8/6/02 20:45:07 9:69 32:17 8/7/02 9:28:47 9:19 30:98 8/7/02 16:27:57 9:10 30.94 7/15/02 21:42:5 9:62 32:35 8/6/02 20:45:07 9:69 32:17 8/7/02								9.19	30,99	8/7/02 16:27:49			
71502 2:13:50 9.62 32.35 8/8/02 20:45:01 9.69 32.16 8/7/02 9:28:42 9.19 30.98 8/7/22 18:27:53 9.10 30.94 711502 2:14:00 9.62 32.35 8/8/02 20:45:03 9.69 32.16 8/7/02 9:28:45 9.19 30.99 8/7/02 18:27:53 9.10 30.94 711502 2:14:10 9.62 32.35 8/8/02 20:45:05 9.69 32.17 8/7/02 9:28:46 9.19 30.99 8/7/02 18:27:55 9.10 30.94 711502 2:14:15 9.62 32.35 8/8/02 20:45:06 9.69 32.17 8/7/02 9:28:47 9.19 30.99 8/7/02 18:27:57 9.10 30.94 711502 2:14:25 9.62 32.35 8/8/02 20:45:06 9.69 32.17 8/7/02 9:28:47 9.19 30.99 8/7/02 18:27:57 9.10 30.94 711502 2:14:25 9.62 32.35 8/8/02 20:45:07 9.69 32.17 8/7/02 9:28:47 9.19 30.99 8/7/02 18:27:57 9.10 30.94 711502 2:14:25 9.62 32.35 8/8/02 20:45:11 9.69 32.17 8/7/02 9:28:47 9.19			32.35										
1/18/02 214.05 9.62 32.35 86/02 20.45:03 9.69 32.16 8/7/02 92.84:5 9.19 30.99 8/7/02 66:27:53 9.10 30.94 7/15/02 21:4:10 9.62 32.35 8/6/02 20.45:05 9.69 32.17 8/7/02 92.84:5 9.19 30.98 8/7/02 16:27:55 9.10 30.94 7/15/02 21:4:10 9.62 32.35 8/6/02 20.45:05 9.69 32.17 8/7/02 92.84:7 9.19 30.98 8/7/02 16:27:55 9.10 30.94 7/15/02 21:4:12 9.62 32.35 8/6/02 20.45:08 9.69 32.17 8/7/02 9.19 30.98 8/7/02 16:27:57 9.10 30.94 7/15/02 21:4:25 9.62 32.35 8/6/02 20:45:08 9.10 30.94 8/7/02 16:27:58 9.10 30.94 7/15/02 21:4:45 9.62 32.35 8/6/02 20:45:11 9.69 32.17 8/7/02 9:83 30.99 8/7/02 16:27:59 9:10	7/15/02 2:13:50												
7/16/02 2:14:05 9.62 32.34 8/6/02 20:45:04 9.69 32.17 8/7/02 9:28:45 9.19 30.99 8/7/02 16:27:55 9.10 30.94 7/15/02 2:14:10 9.62 32.35 8/6/02 20:45:05 9.69 32.17 8/7/02 9:28:47 9.19 30.98 8/7/02 16:27:55 9.10 30.94 7/15/02 2:14:15 9.62 32.35 8/6/02 20:45:07 9.69 32.16 8/7/02 9:28:47 9.19 30.98 8/7/02 16:27:58 9.10 30.94 7/15/02 2:14:25 9.62 32.35 8/6/02 0:45:09 9.69 32.17 8/7/02 9:28:44 9.18 30.99 8/7/02 16:27:58 9.10 30.94 7/15/02 2:14:35 9.62 32.35 8/6/02 0:45:10 9.69 32.17 8/7/02 9:28:49 9.18 30.99 8/7/02 16:28:02 9.10 30.94 7/15/02 2:14:40 9.62 32.34 8/6/02 20:45:13 9.69 32.16 8/7/02										8/7/02 16:27:53			
7/15/02 2:14:10 9.62 32.35 06/02 2:045:05 9.69 32.17 07/02 9:28:47 9.19 30.99 07/02 16:27:56 9.10 30.94 7/15/02 2:14:25 9.62 32.35 06/02 2:045:06 9.69 32.16 07/02 9:28:47 9.19 30.99 07/02 16:27:57 9.10 30.94 7/15/02 2:14:25 9.62 32.35 06/02 2:045:08 9.69 32.17 07/02 9:28:49 9.18 30.99 07/02 16:27:58 9.10 30.94 7/15/02 2:14:30 9.62 32.35 06/02 2:045:09 9.69 32.17 07/02 9:28:49 9.18 30.99 07/02 16:27:59 9.10 30.94 7/15/02 2:14:35 9.62 32.34 06/02 2:045:11 9.69 32.15 07/02 9:28:50 9.19 30.99 07/02 16:28:02 9.10 30.94 7/15/02 2:14:45 9.62 32.34 06/02 2:045:11 9.69 32.17 07/02 9:28:53 9.19 30.99 07/02 16:28:04 9.10 30.94 7/15/02 2:14:55 9.63 32.34 06/02 2:045:14 9.69 32.17 07/02 9:28:55 9.19 30.99			32.34	8/6/02 20:45:04									
7/15/02 21:41:5 9:62 32:35 00/02 20:45:07 9:69 32:16 87/102 9:82:847 9:19 30:98 87/102 16:27:57 9:10 30:94 7/15/02 21:4:25 9:62 32:35 8/6/02 20:45:09 9:69 32:17 87/102 9:28:48 9:19 30:98 87/102 16:27:57 9:10 30:94 7/15/02 21:4:30 9:62 32:35 8/6/02 20:45:09 9:69 32:17 87/102 9:28:49 9:18 30.99 87/102 16:27:59 9:10 30:94 7/15/02 21:4:40 9:62 32:34 8/6/02 20:45:11 9:69 32:17 8/7/02 9:28:51 9:19 30.98 8/7/02 16:28:02 9:10 30.94 7/15/02 21:4:45 9:62 32:34 8/6/02 20:45:12 9:69 32:17 8/7/02 9:28:53 9:19 30.98 8/7/02 16:28:02 9:10 30.94 7/15/02 21:4:55 9:63 32:34 8/6/02 20:45:13 9:69 32:17 8/7/02													
1/15/02 2:14:25 9.62 32.35 6/6/02 20:45:08 9.69 32:17 6/7/02 9:19 30.99 877/02 16:27:58 9:10 30.94 7/15/02 2:14:30 9.62 32.35 8/6/02 20:45:09 9.69 32:17 8/7/02 9:28:50 9:19 30.99 8/7/02 16:27:59 9:10 30.94 7/15/02 2:14:40 9.62 32:35 8/6/02 20:45:10 9.69 32:17 8/7/02 9:28:50 9:19 30.99 8/7/02 16:28:02 9:10 30.94 7/15/02 2:14:45 9.62 32:34 8/6/02 20:45:12 9.69 32:16 8/7/02 9:28:53 9:19 30.98 8/7/02 16:28:04 9:10 30.94 7/15/02 2:14:55 9.63 32:34 8/6/02 20:45:15 9:69 32:17 8/7/02 9:28:53 9:19 30.98 8/7/02 16:28:04 9:10 30.94 7/15/02 2:15:05 9.63 32:34 8/6/02 20:45:15 9:69 32:17 8/7/02 9:28:55												30.94	
7/15/02 2:14:30 9.62 32.35 8/6/02 20:45:09 9.69 32.17 8/7/02 9:28:49 9.18 30.99 8/7/02 16:28:02 9.10 30.94 7/15/02 2:14:35 9.62 32.34 8/6/02 20:45:10 9.69 32.15 8/7/02 9:28:50 9.19 30.99 8/7/02 16:28:02 9.10 30.94 7/15/02 2:14:45 9.62 32.34 8/6/02 20:45:12 9.69 32.16 8/7/02 9:28:53 9.19 30.99 8/7/02 16:28:03 9.10 30.94 7/15/02 2:14:45 9.63 32.34 8/6/02 20:45:12 9.69 32.16 8/7/02 9:28:53 9.19 30.98 8/7/02 16:28:04 9.10 30.94 7/15/02 2:14:50 9.63 32.34 8/6/02 20:45:15 9.69 32.17 8/7/02 9:28:55 9.19 30.98 8/7/02 16:28:05 9.10 30.94 7/15/02 2:15:00 9.63 32.34 8/6/02 20:45:15 9.69 32.17 8/7/02 9:28:55 9.19 30.98 8/7/02 16:28:05 9.10 30.94 7/15/02 2:15:15 9.63 32.34 8/6/02 20:45:17 9.69 32.17 8/7/02 9:28:57 9.19<						32.17	8/7/02 9:28:48						
7/15/02 2:14:35 9:62 32:34 8/6/02 20:45:10 9:69 32:17 8/7/02 9:28:51 9:19 30.98 8/7/02 16:28:02 9:10 30.94 7/15/02 2:14:45 9.62 32:34 8/6/02 20:45:12 9.69 32:16 8/7/02 9:28:53 9:19 30.98 8/7/02 16:28:03 9:10 30.94 7/15/02 2:14:45 9.63 32:34 8/6/02 20:45:13 9.69 32:17 8/7/02 9:28:53 9:19 30.98 8/7/02 16:28:04 9:10 30.94 7/15/02 2:14:55 9.63 32:34 8/6/02 20:45:15 9:69 32:17 8/7/02 9:28:55 9:19 30.98 8/7/02 16:28:05 9:10 30.94 7/15/02 2:15:05 9.63 32:34 8/6/02 20:45:17 9:69 32:17 8/7/02 9:28:55 9:19 30.98 8/7/02 16:28:05 9:10 30.94 7/15/02 2:15:15 9:63 32:34 8/6/02 20:45:17 9:69 32:17 8/7/02	7/15/02 2:14:30												
7/15/02 2:14:40 9.62 32.34 8/6/02 20:45:12 9.69 32.16 8/7/02 9:28:52 9.19 30.99 8/7/02 16:28:03 9.10 30.95 7/15/02 2:14:50 9.63 32.34 8/6/02 20:45:13 9.69 32.17 8/7/02 9:28:53 9.19 30.98 8/7/02 16:28:04 9.10 30.94 7/15/02 2:14:55 9.63 32.34 8/6/02 20:45:14 9.69 32.17 8/7/02 9:28:55 9.19 30.98 8/7/02 16:28:04 9.10 30.94 7/15/02 2:15:10 9.63 32.34 8/6/02 20:45:15 9.69 32.17 8/7/02 9:28:55 9.19 30.99 8/7/02 16:28:06 9.10 30.94 7/15/02 2:15:10 9.63 32.34 8/6/02 20:45:17 9.69 32.15 8/7/02 9:28:55 9.18 30.98 8/7/02 16:28:06 9.10 30.94 7/15/02 2:15:15 9.63 32.35 8/6/02 20:45:17 9.69 32.17 8/7/02													
7/15/02 2:14:50 9.63 32.34 8/6/02 20:45:13 9.69 32.17 8/7/02 9:28:53 9.19 30.98 8/7/02 16:28:04 9.10 30.94 7/15/02 2:14:55 9.63 32.34 8/6/02 20:45:14 9.69 32.17 8/7/02 9:28:55 9.18 30.98 8/7/02 16:28:04 9.10 30.94 7/15/02 2:15:00 9.63 32.34 8/6/02 20:45:16 9.69 32.17 8/7/02 9:28:55 9.19 30.99 8/7/02 16:28:05 9.10 30.94 7/15/02 2:15:10 9.63 32.34 8/6/02 20:45:16 9.69 32.17 8/7/02 9:28:55 9.19 30.99 8/7/02 16:28:06 9.10 30.94 7/15/02 2:15:10 9.63 32.34 8/6/02 20:45:17 9.69 32.17 8/7/02 9:28:57 9.19 30.98 8/7/02 16:28:06 9.10 30.94 7/15/02 2:15:15 9.63 32.35 8/6/02 20:45:19 9.69 32.17 8/7/02 9:28:59 9.18 30.98 8/7/02 16:28:09 9.10 30.94 7/15/02 2:15:20 9.63 32.34 8/6/02 20:45:19 9.69 32.17 8/7/02 9:29:00 9.18<									30.99				
7/15/02 2:14:55 9.63 32.34 8/6/02 20:45:16 9.69 32.16 8/7/02 9:28:55 9.19 30.99 8/7/02 16:28:05 9.10 30.94 7/15/02 2:15:05 9.63 32.34 8/6/02 20:45:16 9.69 32.17 8/7/02 9:28:55 9.19 30.99 8/7/02 16:28:06 9.10 30.93 7/15/02 2:15:10 9.63 32.34 8/6/02 20:45:17 9.69 32.15 8/7/02 9:28:57 9.19 30.98 8/7/02 16:28:07 9.10 30.94 7/15/02 2:15:10 9.63 32.35 8/6/02 20:45:17 9.69 32.17 8/7/02 9:28:58 9.18 30.98 8/7/02 16:28:08 9.10 30.94 7/15/02 2:15:20 9.63 32.35 8/6/02 20:45:19 9.69 32.17 8/7/02 9:28:59 9.18 30.98 8/7/02 16:28:08 9.10 30.94 7/15/02 2:15:25 9.63 32.34 8/6/02 20:45:20 9.69 32.17 8/7/02 9:29:00 9.18 30.99 8/7/02 16:28:10 9.10 30.95 7/15/02 2:15:30 9.63 32.34 8/6/02 20:45:21 9.69 32.16 8/7/02 9:29:00 9.18<			32.34										
7/15/02 2:15:00 9.63 32.34 8/6/02 20:45:15 9.69 32.17 8/7/02 9:28:57 9.18 30.98 8/7/02 16:28:06 9.10 30.93 7/15/02 2:15:10 9.63 32.34 8/6/02 20:45:17 9.69 32.15 8/7/02 9:28:57 9.19 30.98 8/7/02 16:28:07 9.10 30.94 7/15/02 2:15:15 9.63 32.35 8/6/02 20:45:18 9.69 32.17 8/7/02 9:28:58 9.18 30.98 8/7/02 16:28:09 9.10 30.94 7/15/02 2:15:15 9.63 32.35 8/6/02 20:45:19 9.69 32.17 8/7/02 9:28:59 9.18 30.98 8/7/02 16:28:09 9.10 30.94 7/15/02 2:15:25 9.63 32.34 8/6/02 20:45:20 9.69 32.17 8/7/02 9:29:00 9.18 30.98 8/7/02 16:28:10 9.10 30.94 7/15/02 2:15:25 9.63 32.34 8/6/02 20:45:21 9.69 32.17 8/7/02 9:29:00 9.18 30.98 8/7/02 16:28:10 9.10 30.95 7/15/02 2:15:35 9.63 32.35 8/6/02 20:45:22 9.69 32.16 8/7/02 9:29:02 9.18<													
1/15/02 2:15:10 9.63 32.34 8/6/02 20:45:17 9.69 32.15 8/7/02 9:19 30.98 8/7/02 16:28:07 9.10 30.94 7/15/02 2:15:15 9.63 32.35 8/6/02 20:45:18 9.69 32.17 8/7/02 9:28:55 9.18 30.98 8/7/02 16:28:09 9.10 30.94 7/15/02 2:15:12 9.63 32.35 8/6/02 20:45:19 9.69 32.15 8/7/02 9:28:59 9.18 30.98 8/7/02 16:28:09 9.10 30.94 7/15/02 2:15:25 9.63 32.34 8/6/02 20:45:21 9.69 32.17 8/7/02 9:29:00 9.18 30.98 8/7/02 16:28:10 9.10 30.94 7/15/02 2:15:35 9.63 32.34 8/6/02 20:45:21 9.69 32.16 8/7/02 9:29:00 9.18 30.98 8/7/02 16:28:11 9.10 30.95 7/15/02 2:15:35 9.63 32.35 8/6/02 20:45:23 9.69 32.16 8/7/02 9:18									30.99	6/7/02 16:28:06	9.10	30,93	
7/15/02 2:15:15 9.63 32.35 8/6/02 20:45:18 9.69 32.17 8/7/02 9:28:58 9.18 30.98 8/7/02 16:28:08 9.10 30.94 7/15/02 2:15:20 9.63 32.35 8/6/02 20:45:19 9.69 32.15 8/7/02 9:28:59 9.18 30.98 8/7/02 16:28:09 9.10 30.94 7/15/02 2:15:25 9.63 32.34 8/6/02 20:45:21 9.69 32.16 8/7/02 9:29:00 9.18 30.98 8/7/02 16:28:10 9.10 30.94 7/15/02 2:15:35 9.63 32.34 8/6/02 20:45:21 9.69 32.17 8/7/02 9:29:01 9.18 30.97 8/7/02 16:28:11 9.10 30.96 7/15/02 2:15:35 9.63 32.35 8/6/02 20:45:22 9.69 32.16 8/7/02 9:29:02 9.18 30.98 8/7/02 16:28:12 9.10 30.95 7/15/02 2:15:40 9.63 32.35 8/6/02 20:45:23 9.69 32.16 8/7/02 9:29:02 9.18 30.98 8/7/02 16:28:13 9.10 30.94 7/15/02 2:15:45 9.63 32.34 8/6/02 20:45:27 9.69 32.16 8/7/02 9:29:05 9.18<			32.34	8/6/02 20:45:17	9,69	32.15							
7/15/02 2:15:20 9.63 32.34 8/6/02 20:45:20 9.69 32.17 8/7/02 9:29:00 9.18 30.99 8/7/02 16:28:10 9.10 30.95 7/15/02 2:15:25 9.63 32.34 8/6/02 20:45:21 9.69 32.16 8/7/02 9:29:01 9.18 30.97 8/7/02 16:28:11 9.10 30.95 7/15/02 2:15:35 9.63 32.35 8/6/02 20:45:22 9.69 32.17 8/7/02 9:29:02 9.18 30.98 8/7/02 16:28:13 9.10 30.95 7/15/02 2:15:35 9.63 32.35 8/6/02 20:45:22 9.69 32.17 8/7/02 9:29:02 9.18 30.98 8/7/02 16:28:13 9.10 30.95 7/15/02 2:15:44 9.63 32.34 8/6/02 20:45:23 9.69 32.16 8/7/02 9:29:03 9.18 30.98 8/7/02 16:28:13 9.10 30.94 7/15/02 2:15:45 9.63 32.34 8/6/02 20:45:27 9.69 32.17 8/7/02 9:29:05 9.18 30.97 8/7/02 16:28:14 9.10 30.94 7/15/02 2:15:55 9.63 32.34 8/6/02 20:45:27 9.69 32.17 8/7/02 9:29:05 9.18<	7/15/02 2:15:15												
7/15/02 2:15:25 9.63 32:34 8/6/02 20:45:21 9.69 32:16 8/7/02 9:29:01 9.18 30.97 8/7/02 16:28:11 9.10 30.96 7/15/02 2:15:35 9.63 32:35 8/6/02 20:45:22 9.69 32:17 8/7/02 9:29:02 9.18 30.98 8/7/02 16:28:12 9.10 30.96 7/15/02 2:15:35 9.63 32:35 8/6/02 20:45:22 9.69 32:16 8/7/02 9:29:02 9.18 30.98 8/7/02 16:28:12 9.10 30.94 7/15/02 2:15:45 9.63 32:34 8/6/02 20:45:23 9.69 32.16 8/7/02 9:29:03 9.18 30.98 8/7/02 16:28:13 9.10 30.94 7/15/02 2:15:45 9.63 32:34 8/6/02 20:45:27 9.69 32.17 8/7/02 9:29:05 9.18 30.97 8/7/02 16:28:15 9.10 30.94 7/15/02 2:15:55 9.63 32:34 8/6/02 20:45:27 9.69 32.17 8/7/02 9:29:05 9.18 30.97 8/7/02 16:28:15 9.10 30.94 7/15/02 2:15:55 9.63 32:34 8/6/02 20:45:27 9.69 32.18 8/7/02 9:29:06 9.18<													
7/15/02 2:15:35 9.63 32:35 8/6/02 20:45:22 9.69 32:17 8/7/02 9:29:02 9.18 30.98 8/7/02 16:28:12 9.10 30.95 7/15/02 2:15:40 9.63 32:35 8/6/02 20:45:23 9.69 32:16 8/7/02 9:29:03 9.18 30.98 8/7/02 16:28:13 9.10 30.94 7/15/02 2:15:45 9.63 32:34 8/6/02 20:45:24 9.69 32:16 8/7/02 9:29:03 9.18 30.98 8/7/02 16:28:13 9.10 30.95 7/15/02 2:15:45 9.63 32:34 8/6/02 20:45:27 9.69 32:17 8/7/02 9:29:05 9.18 30.97 8/7/02 16:28:15 9.10 30.94 7/15/02 2:15:55 9.63 32:34 8/6/02 20:45:27 9.69 32:18 8/7/02 9:18 30.98 8/7/02 16:28:15 9.10 30.95 7/15/02 2:15:55 9.63 <td></td> <td></td> <td></td> <td></td> <td>9.69</td> <td>32.16</td> <td>8/7/02 9:29:01</td> <td>9,18</td> <td>30.97</td> <td>8/7/02 16:28:11</td> <td>9.10</td> <td>30,96</td>					9.69	32.16	8/7/02 9:29:01	9,18	30.97	8/7/02 16:28:11	9.10	30,96	
7/15/02 215:45 9.63 32.34 8/6/02 20:45:24 9.69 32.16 8/7/02 9.18 30.99 8/7/02 16:28:14 9.10 30.95 7/15/02 2:15:55 9.63 32.34 8/6/02 20:45:27 9.69 32.17 8/7/02 9:29:05 9.18 30.97 8/7/02 16:28:15 9.10 30.94 7/15/02 2:15:55 9.63 32.34 8/6/02 20:45:27 9.69 32.16 8/7/02 9:29:05 9.18 30.97 8/7/02 16:28:15 9.10 30.94 7/15/02 2:15:55 9.63 32.34 8/6/02 20:45:27 9.69 32.18 8/7/02 9:29:06 9.18 30.98 8/7/02 16:28:16 9.10 30.95 7/15/02 2:15:55 9.63 32.34 8/6/02 20:45:27 9.69 32.18 8/7/02 9:29:06 9.18 30.98 8/7/02 16:28:16 9.10 30.95	7/15/02 2:15:35	9.63	32.35										
7/15/02 2:15:55 9.63 32:34 8/6/02 20:45:27 9.69 32:17 8/7/02 9:29:05 9.18 30.97 8/7/02 16:28:15 9.10 30.94 7/15/02 2:15:55 9.63 32:34 8/6/02 20:45:27 9.69 32:18 8/7/02 9:29:06 9.18 30.98 8/7/02 16:28:16 9.10 30.95													
7/15/02 2:15:55 9.63 32.34 8/6/02 20:45:27 9.69 32.18 8/7/02 9:29:06 9.18 30.98 8/7/02 18:28:16 9.10 30.95							8/7/02 9:29:05	9.18	30.97	8/7/02 16:28:15	9.10	30,94	
		9.63	32.34	8/6/02 20:45:27									
	7/15/02 2:16:00	9.63	32.35	8/6/02 20:45:28	9,70	32.18	arriuz 9:29:07	9,19	20.98	01102 (0,20,17	a. 10	30.33	

ţ

CRDT #23 Raw Data			Recovery #23 Raw Data			CRDT #24 Raw Data			Recovery #24 Raw Data		
Date & Time n	nw24a r	nw24b	Date	mw24a	mw24b	Date	mw 24a	mw 24b	Date	mw 24a	mw 24b
7/15/02 2:16:05	9.63	32.34	8/6/02 20:45:29	9.69	32.17	8/7/02 9:29:08	9.1B	30.98	8/7/02 16:28:18	9.10	30.95
7/15/02 2:16:10	9.63	32.35	8/6/02 20:45:29	9.69	32.18	8/7/02 9:29:09	9.18 9.18	30.98 30.97	8/7/02 16:28:19 8/7/02 16:28:20	9.10 9.10	30,95 30,95
7/15/02 2:16:15	9.63	32.34	8/6/02 20:45:30 8/6/02 20:45:31	9.70 9.69	32.17 32.16	8/7/02 9:29:10 8/7/02 9:29:11	9.18	30.97	8/7/02 16:28:21	9,10	30.94
7/15/02 2:16:20 7/15/02 2:16:25	9.63 9.63	32.35 32.34	8/6/02 20:45:32	9.69	32.16	8/7/02 9:29:12	9,18	30.98	8/7/02 16:28:22	9.10	30.95
7/15/02 2:16:30	9.63	32.34	8/6/02 20:45:33	9.69	32.17	8/7/02 9:29:13	9.18	30.97	8/7/02 16:28:23	9.10	30.94
7/15/02 2:16:35	9.63	32.34	8/6/02 20:45:34	9.69	32,16	B/7/02 9:29:14	9.18	30.97	8/7/02 16:28:24	9.10	30.96
7/15/02 2:16:40	9.63	32.34	8/6/02 20:45:35	9.69	32.17	8/7/02 9:29:15 8/7/02 9:29:16	9.18 9.18	30.97 30.97	8/7/02 16:28:25 8/7/02 16:28:26	9.10 9.10	30.95 30.96
7/15/02 2:16:45	9.63	32.35 32.34	8/6/02 20:45:36 8/6/02 20:45:37	9.69 9.69	32.16 32.18	8/7/02 9:29:17	9.18	30.97	8/7/02 16:28:27	9.10	30.95
7/15/02 2:16:50 7/15/02 2:16:55	9.63 9.63	32.34	8/6/02 20:45:38	9.69	32.16	8/7/02 9:29:18	9,18	30.97	8/7/02 16:28:28	9,10	30.95
7/15/02 2:17:00	9,63	32.34	8/6/02 20:45:39	9,70	32.16	8/7/02 9:29:19	9.18	30.97	8/7/02 16:28:29	9.10	30.96
7/15/02 2:17:05	9.63	32.34	8/6/02 20:45:40	9.70	32.15	8/7/02 9:29:20	9.18 9.18	30,98	8/7/02 16:28:30 8/7/02 16:28:31	9.10 9.10	30.95 30.95
7/15/02 2:17:10	9.63	32.35	8/6/02 20:45:41 8/6/02 20:45:42	9.70 9.70	32.16 32.16	8/7/02 9:29:21 8/7/02 9:29:24	9.18	30.98 30.96	8/7/02 16:28:32	9.10	30.95
7/15/02 2:17:15 7/15/02 2:17:20	9.63 9.63	32.34 32.34	8/6/02 20:45:43	9.70	32.10	8/7/02 9:29:24	9.18	30,97	8/7/02 16:28:33	9.10	30.95
7/15/02 2:17:25	9.63	32.34	8/6/02 20:45:44	9.70	32.16	8/7/02 9:29:25	9.18	30.97	8/7/02 16:28:34	9,10	30,95
7/15/02 2:17:30	9.63	32.34	8/6/02 20:45:45	9.70	32.17	8/7/02 9:29:26	9.18	30.98	8/7/02 16:28:35	9,10	30,95 30,95
7/15/02 2:17:35	9.63	32.35	8/6/02 20:45:46	9.70	32.16	8/7/02 9:29:26 8/7/02 9:29:27	9.18 9.18	30.97 30.97	8/7/02 16:28:36 8/7/02 16:28:37	9.10 9.10	30.95
7/15/02 2:17:40	9,63	32.34 32.35	8/6/02 20:45:47 8/6/02 20:45:48	9.70 9.70	32,18 32,17	8/7/02 9:29:28	9.18	30.97	8/7/02 16:28:38	9.11	30,96
7/15/02 2:17:45 7/15/02 2:17:50	9.63 9.63	32.35	8/6/02 20:45:49	9.70	32.19	8/7/02 9:29:29	9.18	30.97	8/7/02 16:28:41	9,10	30.96
7/15/02 2:17:55	9.63	32.34	8/6/02 20:45:50	9.70	32.17	8/7/02 9:29:30	9.18	30,97			
7/15/02 2:18:00	9.63	32.34	8/6/02 20:45:51	9.70	32.18	8/7/02 9:29:31	9,18	30.98	8/7/02 16:28:41	9.10	30.95
7/15/02 2:18:05	9.63	32.35	8/6/02 20:45:52	9.71	32.16	8/7/02 9:29:32 8/7/02 9:29:33	9.18 9.18	30.97 30.97	8/7/02 16:28:42 8/7/02 16:28:43	9,10 9,10	31.02 30.98
7/15/02 2:18:10	9.63	32.35 32.34	8/6/02 20:45:53 8/6/02 20:45:54	9.70 9.71	32,16 32,18	8/7/02 9:29:34	9.18	30,97	8/7/02 16:28:43	9,10	31.03
7/15/02 2:18:15 7/15/02 2:18:20	9.63 9.63	32.34	8/6/02 20:45:55	9.70	32.17	8/7/02 9:29:35	9.18	30.97	8/7/02 16:28:44	9,10	31.08
7/15/02 2:18:25	9,63	32.34	8/6/02 20:45:56	9,70	32.18	8/7/02 9:29:36	9.18	30.97	8/7/02 16:28:45	9.10	31.11
7/15/02 2:18:30	9.63	32.34	8/6/02 20:45:57	9.70	32.17	8/7/02 9:29:37	9.18	30.97	8/7/02 16:28:46	9,10 9,10	31.19 31,24
7/15/02 2:18:35	9.63	32.34	8/6/02 20:45:58	9.71 9.70	32.18 32.17	8/7/02 9:29:38 8/7/02 9:29:39	9.18 9.18	30.97 30.97	8/7/02 16:28:47 8/7/02 16:28:48	9.10	31.24
7/15/02 2:18:40	9.63 9.63	32.34 32.34	8/6/02 20:45:59 8/6/02 20:46:00	9.70	32.18	8/7/02 9:29:40	9.18	30.97	8/7/02 16:28:49	9.11	31.34
7/15/02 2:18:45 7/15/02 2:18:50	9.63	32.35	8/6/02 20:46:01	9.70	32.18	8/7/02 9:29:41	9.18	30.96	8/7/02 16:28:50	9.11	31.39
7/15/02 2:18:55	9.63	32.35	8/6/02 20:46:02	9.71	32.19	8/7/02 9:29:42	9.18	30.98	8/7/02 16:28:51	9.11	31.42
7/15/02 2:19:00	9,63	32.34	8/6/02 20:46:03	9.71	32.19	8/7/02 9:29:43	9.18 9.18	30,97 30,97	8/7/02 16:28:52 8/7/02 16:28:53	9.11 9.11	31.48 31.50
7/15/02 2:19:05	9.63	32.34	8/6/02 20:46:06 8/6/02 20:46:06	9.71 9.71	32.18 32.17	8/7/02 9:29:44 8/7/02 9:29:45	9.10	30.97	8/7/02 16:28:54	9.11	31.50
7/15/02 2:19:10 7/15/02 2:19:15	9.63 9.63	32.34 32.35	8/6/02 20:46:07	9.71	32.17	8/7/02 9:29:46	9.18	30.97	8/7/02 16:28:55	9.11	31.55
7/15/02 2:19:20	9.63	32.35	8/6/02 20:46:08	9.71	32.17	8/7/02 9:29:47	9.18	30.97	8/7/02 16:28:56	9.12	31.59
7/15/02 2:19:25	9,63	32.34	8/6/02 20:46:08	9.71	32.17	8/7/02 9:29:48	9.18	30.96	8/7/02 16:28:57	9.12	31.62
7/15/02 2:19:30	9.63	32.35	8/6/02 20:46:09	9,70	32.18	8/7/02 9:29:49	9.18 9.18	30.97 30.96	8/7/02 16:28:58 8/7/02 16:28:59	9.12 9.12	31.64 31.64
7/15/02 2:19:35	9.63	32.34	8/6/02 20:46:10 8/6/02 20:46:11	9.71 9.71	32.19 32.19	8/7/02 9:29:50 8/7/02 9:29:51	9,18	30.97	8/7/02 16:29:00	9.12	31.67
7/15/02 2:19:40 7/15/02 2:19:45	9.63 9.63	32.35 32.35	8/6/02 20:46:12	9.71	32.19	8/7/02 9:29:52	9,18	30.96	8/7/02 16:29:01	9.12	31.68
7/15/02 2:19:50	9.63	32.34	8/6/02 20:46:13	9.71	32.19	8/7/02 9:29:53	9.18	30.97	8/7/02 16:29:02	9.13	31.69
7/15/02 2:19:55	9.63	32.34	8/6/02 20:46:14	9.71	32.19	8/7/02 9:29:54	9.18	30.97	8/7/02 16:29:03	9.13	31.71
7/15/02 2:20:00	9,63	32.34	8/6/02 20:46:15	9.71	32.18	8/7/02 9:29:55 8/7/02 9:29:56	9.16 9.18	30.96 30.96	8/7/02 16:29:04 8/7/02 16:29:05	9.13 9.13	31.72 31.75
7/15/02 2:20:05	9.63	32.34 32.34	8/6/02 20:46:16 8/6/02 20:46:17	9.71 9.71	32.19 32.19	6/7/02 9:29:57	9.18	30,97	8/7/02 16:29:06	9.13	31.74
7/15/02 2:20:10 7/15/02 2:20:15	9.63 9.63	32.34	8/6/02 20:46:18	9.71	32.19	8/7/02 9:29:58	9.18	30.97	8/7/02 16:29:07	9.14	31.75
7/15/02 2:20:20	9,63	32.34	8/6/02 20:46:19	9.71	32.19	8/7/02 9:29:59	9,18	30.97	8/7/02 16:29:08	9.14	31.76
7/15/02 2:20:25	9.63	32.34	8/6/02 20:46:20	9.71	32.19	8/7/02 9:30:00	9.18	30.96	8/7/02 16:29:09	9.14 9.14	31.76 31.76
7/15/02 2:20:30	9.63	32.34	8/6/02 20:46:21	9.71 9.71	32.19 32.19	8/7/02 9:30:03 8/7/02 9:30:03	9.18 9.18	30,96 30,97	8/7/02 16:29:10 8/7/02 16:29:11	9,14	31.76
7/15/02 2:20:35 7/15/02 2:20:40	9,63 9,63	32,34 32,34	8/6/02 20:46:22 8/6/02 20:46:23	9.71	32.19	8/7/02 9:30:04	9.18	30.97	8/7/02 16:29:12	9.15	31.78
7/15/02 2:20:40	9,63	32.34	8/6/02 20:46:24	9.71	32.19	8/7/02 9:30:05	9.18	30.97	8/7/02 16:29:13	9.15	31.78
7/15/02 2:20:50	9.63	32.34	8/6/02 20:46:25	9.72	32.19	8/7/02 9:30:05	9.18	30,97	8/7/02 16:29:14	9,15	31.79
7/15/02 2:20:55	9,63		8/6/02 20:46:26	9.71	32.19	8/7/02 9:30:06 8/7/02 9:30:07	9.18 9.18	30.96 30.96	8/7/02 16:29:15 8/7/02 16:29:16	9.15 9.15	31.80 31.61
7/15/02 2:21:00	9.63 9.63	32.34 32.34	8/6/02 20:46:27 8/6/02 20:46:28	9.71 9.71	32.18 32,19	8/7/02 9:30:08	9,18	30.97	8/7/02 16:29:17	9.15	31.81
7/15/02 2:21:05 7/15/02 2:21:10			8/6/02 20:46:29	9.71	32.19	8/7/02 9:30:09	9.18	30.97	8/7/02 16:29:20	9.16	31.84
7/15/02 2:21:15			8/6/02 20:46:30	9.72	32.19	8/7/02 9:30:10	9.18	30.96	8/7/02 16:29:20	9.16	31.84
7/15/02 2:21:20			8/6/02 20:46:31	9.72	32.18	8/7/02 9:30:11	9.18	30.97	8/7/02 16:29:21	9,16	31.85
7/15/02 2:21:25			8/6/02 20:46:32	9.72	32.19 32.18	8/7/02 9:30:12 8/7/02 9:30:13	9.18 9.18	30.96 30.97	8/7/02 16:29:22 8/7/02 16:29:22	9.17 9.17	31.85 31.85
7/15/02 2:21:30			8/6/02 20:46:33 8/6/02 20:46:34	9.72 9.72	32.10	8/7/02 9:30:14	9.18	30,97	8/7/02 16:29:23	9.17	31.85
7/15/02 2:21:35 7/15/02 2:21:40			8/6/02 20:46:35	9.71	32,19	8/7/02 9:30:15		30.96	8/7/02 16:29:24	9.17	31.85
7/15/02 2:21:45			8/6/02 20:46:36	9.71	32.19	8/7/02 9:30:16		30.97	8/7/02 16:29:25	9.17	31,85
7/15/02 2:21:50	9.63	32.34	8/6/02 20:46:37	9.71	32.20	8/7/02 9:30:17	9.18		8/7/02 16:29:26	9.18	31.86
7/15/02 2:21:55			8/6/02 20:46:38	9.72 9,72		8/7/02 9:30:18 8/7/02 9:30:19			8/7/02 16:29:27 8/7/02 16:29:28	9.18 9.18	31.87 31.87
7/15/02 2:22:00			B/6/02 20:46:39 8/6/02 20:46:40	9.72		B/7/02 9:30:20	9.17		8/7/02 16:29:29	9.18	31.87
7/15/02 2:22:10 7/15/02 2:22:20			8/6/02 20:46:41	9.72		8/7/02 9:30:21	9.18	30.97	8/7/02 16:29:30	9.18	31.88
7/15/02 2:22:30			8/6/02 20:46:42	9.72	32.19	8/7/02 9:30:22			8/7/02 16:29:31	9.18	31.8B
7/15/02 2:22:40	9.63	32.34	8/6/02 20:46:45	9,72		8/7/02 9:30:23			B/7/02 16:29:32	9.19	31.88
7/15/02 2:22:50			8/6/02 20:46:45	9.71 9.72		8/7/02 9:30:24 8/7/02 9:30:25			8/7/02 16:29:33 8/7/02 16:29:34	9.19 9.19	31.89 31.89
7/15/02 2:23:00			8/6/02 20:46:46 8/6/02 20:46:47	9.72		8/7/02 9:30:26			8/7/02 16:29:35	9.18	31.69
7/15/02 2:23:10 7/15/02 2:23:20			8/6/02 20:46:47	9.72		8/7/02 9:30:27	9.18	30.96	8/7/02 16:29:36	9.19	31,90
7/15/02 2:23:30		32.34	8/6/02 20:46:48	9.72	32.20	B/7/02 9:30:28			8/7/02 16:29:37	9.19	31.90
7/15/02 2:23:40		32.34	8/6/02 20:46:49	9.72	32.20	8/7/02 9:30:29	9,18	30.96	8/7/02 16:29:38	9.19	31.90

N:\HYDRO\NAPLES\GGATE 99.0010.007\APT Report\CRDT\gg24crdt-all2.xis / gg24crdt-all2.xis / App D

1.

CRDT #23 Raw Data			Recovery #23 Raw Data			CRDT #24 Raw Data			Recovery #24 Raw Data		
Date & Time mv	v24a m	w24b	Date	mw24a	mw24b	Date	mw 24a	mw 24b	Date	mw 24a	mw 24b
7/15/02 2:23:50	9.63	32.34	8/6/02 20:46:50	9,72	32.20	8/7/02 9:30:30	9.18	30.96	8/7/02 16:29:39	9.19	31.91
7/15/02 2:24:00	9.63	32.34	8/6/02 20:46:51	9.72	32.20	8/7/02 9:30:31	9.18	30.97	8/7/02 16:29:40 8/7/02 16:29:41	9.20 9.20	31.92 31.92
7/15/02 2:24:10	9.63	32.34	8/6/02 20:46:52	9.72	32.20	8/7/02 9:30:32 8/7/02 9:30:33	9.17 9.18	30.97 30.96	8/7/02 16:29:42	9.20	31.92
7/15/02 2:24:20	9.63	32.34	8/6/02 20:46:53	9.72	32.20 32.20	8/7/02 9:30:33	9,18	30.96	8/7/02 16:29:43	9.20	31.92
7/15/02 2:24:30	9.63 9.63	32.34 32.34	8/6/02 20:46:54 8/6/02 20:46:55	9.72 9.72	32.20	8/7/02 9:30:35	9.18	30.97	8/7/02 16:29:44	9.20	31,93
7/15/02 2:24:40 7/15/02 2:24:50	9.63	32.34	8/6/02 20:46:55	9.72	32.18	8/7/02 9:30:36	9.18	30.97	8/7/02 16:29:45	9.20	31,94
7/15/02 2:25:00	9.63	32.34	8/6/02 20:46:57	9.72	32.19	8/7/02 9:30:37	9.18	30.97	8/7/02 16:29:46	9.21	31.93
7/15/02 2:25:10	9,63	32.35	8/6/02 20:46:58	9,72	32.19	8/7/02 9:30:38	9.18	30.96	8/7/02 16:29:47 8/7/02 16:29:48	9.21 9.21	31.93 31.94
7/15/02 2:25:20	9.63	32.35	8/6/02 20:46:59	9.72	32.20	8/7/02 9:30:39 8/7/02 9:30:42	9.18 9.18	30.96 30.96	8/7/02 16:29:49	9.21	31.94
7/15/02 2:25:30	9.63	32.34	8/6/02 20:47:00 8/6/02 20:47:01	9.72 9.72	32.19 32.18	8/7/02 9:30:42	9.18	30,96	8/7/02 16:29:50	9.22	31.94
7/15/02 2:25:40 7/15/02 2:25:50	9.63 9.63	32.34 32.34	8/6/02 20:47:02	9,72	32.18	8/7/02 9:30:43	9.18	30.96	8/7/02 16:29:51	9.22	31.94
7/15/02 2:26:00	9.63	32.34	8/6/02 20:47:03	9.72	32.19	8/7/02 9:30:44	9.1B	30.96	8/7/02 16:29:52	9.22	31.94
7/15/02 2:26:10	9.63	32.34	8/6/02 20:47:04	9.72	32.19	8/7/02 9:30:44	9,18	30.96	8/7/02 16:29:53 8/7/02 16:29:54	9.22 9.22	31,94 31,95
7/15/02 2:26:20	9.63	32.34	8/6/02 20:47:05	9.72	32.20	8/7/02 9:30:45 8/7/02 9:30:46	9,18 9,18	30.96 30.96	8/7/02 16:29:55	9.22	31.95
7/15/02 2:26:30	9.63	32.34	8/6/02 20:47:06	9.72 9.72	32.19 32.20	8/7/02 9:30:47	9.17	30.95	8/7/02 16:29:56	9.23	31.95
7/15/02 2:26:40	9.63 9.63	32.34 32.34	8/6/02 20:47:07 8/6/02 20:47:08	9.72	32.19	8/7/02 9:30:48	9,18	30,96	8/7/02 16:29:59	9.23	31.95
7/15/02 2:26:50 7/15/02 2:27:00	9.63	32.34	8/6/02 20:47:09	9.72	32,19	8/7/02 9:30:49	9.18	30.95	B/7/02 16:29:59	9.23	31.95
7/15/02 2:27:10	9.63	32.34	8/6/02 20:47:10	9.72	32.19	8/7/02 9:30:50	9.17	30.96	8/7/02 16:30:00	9.23	31.97
7/15/02 2:27:20	9.63	32.35	8/6/02 20:47:11	9.72	32.19	8/7/02 9:30:51	9,18 9,17	30.95 30.96	8/7/02 16:30:01 8/7/02 16:30:01	9.23 9.23	31.97 31.97
7/15/02 2:27:30	9.63	32.34	8/6/02 20:47:12	9,72 9.72	32.20 32.20	8/7/02 9:30:52 8/7/02 9:30:53	9.17	30.97	8/7/02 16:30:02	9.23	31.99
7/15/02 2:27:40	9.63 9.63	32.35 32.34	8/6/02 20:47:13 8/6/02 20:47:14	9.72	32.19	8/7/02 9:30:54	9.17	30,95	8/7/02 16:30:03	9.24	31.98
7/15/02 2:27:50 7/15/02 2:28:00	9,63 9,63	32.34	8/6/02 20:47:15	9.72	32.20	8/7/02 9:30:55	9.17	30.96	8/7/02 16:30:04	9.24	31.98
7/15/02 2:28:10	9.63	32.35	8/6/02 20:47:16	9.73	32.20	8/7/02 9:30:56	9,18	30.96	8/7/02 16:30:05	9.24	31.98
7/15/02 2:28:20	9.63	32.35	8/6/02 20:47:17	9.72	32.20	8/7/02 9:30:57	9.18	30.95	8/7/02 16:30:06 8/7/02 16:30:07	9.24 9.24	31.98 31.99
7/15/02 2:28:30	9.63	32.34	8/6/02 20:47:18	9.73	32.21 32.20	8/7/02 9:30:58 8/7/02 9:30:59	9.18 9.18	30.96 30.95	8/7/02 16:30:08	9.24	31,99
7/15/02 2:28:40	9.63	32.34 32.35	8/6/02 20:47:19 8/6/02 20:47:20	9.73 9.73	32.20	8/7/02 9:31:00	9.18	30.95	8/7/02 16:30:09	9.24	32.00
7/15/02 2:28:50 7/15/02 2:29:00	9.63 9.63	32.35	8/6/02 20:47:21	9.73	32.19	8/7/02 9:31:01	9.17	30.95	8/7/02 16:30:10	9.25	32.00
7/15/02 2:29:10	9.63	32.35	8/6/02 20:47:24	9.72	32.20	B/7/02 9:31:02	9.17	30.96	8/7/02 16:30:11	9.25	32.00
7/15/02 2:29:20	9.63	32,35	8/6/02 20:47:24	9.73	32.20	8/7/02 9:31:03	9.17	30,96	8/7/02 16:30:12 8/7/02 16:30:13	9.25 9.25	32.01 32.01
7/15/02 2:29:30	9.63	32.35	8/6/02 20:47:25	9.73	32.19	8/7/02 9:31:04 8/7/02 9:31:05	9,17 9,17	30.94 30.95	8/7/02 16:30:14	9.25	32.00
7/15/02 2:29:40	9,63	32.35	8/6/02 20:47:26 8/6/02 20:47:26	9.73 9.72	32.19 32.19	8/7/02 9:31:06	9.17	30.96	8/7/02 16:30:15	9.26	32.00
7/15/02 2:29:50 7/15/02 2:30:00	9.63 9.63	32.35 32.35	8/6/02 20:47:27	9.73	32.20	8/7/02 9:31:07	9.17	30.96	8/7/02 16:30:16	9.26	32.00
7/15/02 2:30:00	9.63	32.35	8/6/02 20:47:28	9.73	32.21	8/7/02 9:31:08	9.17	30.96	B/7/02 16:30:17	9.26	32.01
7/15/02 2:30:20	9.63	32.35	8/6/02 20:47:29	9.73	32.20	8/7/02 9:31:09	9,18	30,96	8/7/02 16:30:18 8/7/02 16:30:19	9.26 9,26	32.01 32.01
7/15/02 2:30:30	9.63	32.35	8/6/02 20:47:30	9.73 9.73	32.20 32.20	8/7/02 9:31:10 8/7/02 9:31:11	9.17 9.17	30.96 30.97	8/7/02 16:30:20	9.26	32.01
7/15/02 2:30:40	9.63 9.62	32.35 32.35	8/6/02 20:47:31 8/6/02 20:47:32	9.73	32.20	8/7/02 9:31:12	9.17	30.97	8/7/02 16:30:21	9.26	32.02
7/15/02 2:30:50 7/15/02 2:31:00	9.62	32.34	8/6/02 20:47:33	9.73	32.19	8/7/02 9:31:13	9.17	30.96	8/7/02 16:30:22	9.27	32.02
7/15/02 2:31:10	9.62	32.35	8/6/02 20:47:34	9.73	32.21	8/7/02 9:31:14	9.17	30,95	8/7/02 16:30:23	9.27	32.01
7/15/02 2:31:20	9.62	32.35	8/6/02 20:47:35	9.73	32.20	8/7/02 9:31:15	9.17	30.96 30.95	8/7/02 16:30:24 8/7/02 16:30:25	9.27 9.27	32.02 32.02
7/15/02 2:31:30	9.62	32,35	8/6/02 20:47:36	9.73 9.73	32.21 32.21	8/7/02 9:31:16 8/7/02 9:31:17	9,17 9,17	30,95	8/7/02 16:30:26	9.27	32.01
7/15/02 2:31:40	9.62 9.62	32.35 32.35	8/6/02 20:47:37 8/6/02 20:47:38	9.73	32.21	8/7/02 9:31:18	9.17	30.95	8/7/02 16:30:27	9.27	32.02
7/15/02 2:31:50 7/15/02 2:32:00	9.62	32.35	8/6/02 20:47:39	9.73	32.20	8/7/02 9:31:21	9.17	30,96	8/7/02 16:30:28	9.27	32.02
7/15/02 2:32:10	9.62	32.35	8/6/02 20:47:40	9.73	32.21	8/7/02 9:31:21	9.17	30.96	8/7/02 16:30:29	9.27	32.03
7/15/02 2:32:20	9.62	32,35	8/6/02 20:47:41	9.73	32.20	8/7/02 9:31:22	9.17 9.17	30.97 30.96	8/7/02 16:30:30 8/7/02 16:30:31	9.28 9.27	32.03 32.03
7/15/02 2:32:30	9.62	32.34	8/6/02 20:47:42	9.73 9.73	32.21 32.20	8/7/02 9:31:23 8/7/02 9:31:23	9.17	30,90	8/7/02 16:30:32	9,28	32,04
7/15/02 2:32:40	9.62	32.34 32.35	8/6/02 20:47:43 8/6/02 20:47:44	9.73	32.20	8/7/02 9:31:24	9.17	30,96	8/7/02 16:30:33	9.28	32.03
7/15/02 2:32:50 7/15/02 2:33:00	9.62 9.62	32.30	8/6/02 20:47:45	9.73	32.21	8/7/02 9:31:25	9.17	30.96	8/7/02 16:30:34	9.28	32.03
7/15/02 2:33:10	9.62	32.34	8/6/02 20:47:46	9.73	32.20	8/7/02 9:31:26	9,17	30.96	8/7/02 16:30:35	9.28	32.03
7/15/02 2:33:20	9.62	32.34	8/6/02 20:47:47	9.73	32.21	8/7/02 9:31:27 8/7/02 9:31:28	9.17 9.17	30,95 30,96	8/7/02 16:30:38 8/7/02 16:30:38	9.28 9.28	32.04 32.05
7/15/02 2:33:30	9.62	32.34	8/6/02 20:47:48	9.73 9.73	32.20 32.21	8/7/02 9:31:29	9.17	30.96	8/7/02 16:30:39	9.29	32.05
7/15/02 2:33:40 7/15/02 2:33:50	9,62 9.62	32.34 32.34	8/6/02 20:47:49 8/6/02 20:47:50	9.73	32.20	8/7/02 9:31:30	9,17	30.96	8/7/02 16:30:40	9.28	32.05
7/15/02 2:33:50	9.62	32.34	8/6/02 20:47:51	9.73	32.23	8/7/02 9:31:31	9.17	30.96	8/7/02 16:30:40	9.29	32.05
7/15/02 2:34:10	9,62	32.34	8/6/02 20:47:52	9.74	32.20	8/7/02 9:31:32	9.17	30,96	8/7/02 16:30:41	9.29	32.05
7/15/02 2:34:20	9.62	32.34	8/6/02 20:47:53	9.74	32.20	8/7/02 9:31:33	9.17	30.97	8/7/02 16:30:42 8/7/02 16:30:43	9.29 9.29	32.04 32.05
7/15/02 2:34:30	9.62	32.34	8/6/02 20:47:54	9.74 9.73	32.21 32.20	8/7/02 9:31:34 8/7/02 9:31:35	9.17 9.17	30.97 30,96	8/7/02 16:30:44	9.29	32.04
7/15/02 2:34:40	9,62	32.34 32.33	8/6/02 20:47:55 8/6/02 20:47:56	9.73	32.20	8/7/02 9:31:36	9,17	30.96	8/7/02 16:30:45	9.29	32.06
7/15/02 2:34:50 7/15/02 2:35:00	9.62 9.62	32.33	B/6/02 20:47:57	9.73	32.20	8/7/02 9:31:37	9.17	30.96	8/7/02 16:30:46	9.30	32.05
7/15/02 2:35:10	9.62	32.33	8/6/02 20:47:58	9.74	32.23	8/7/02 9:31:38	9.17	30.96	8/7/02 16:30:47	9.29	32.05
7/15/02 2:35:20	9.62	32.33	8/6/02 20:47:59	9.73	32.23	8/7/02 9:31:39	9,17	30.95	8/7/02 16:30:48 8/7/02 16:30:49	9.30 9.30	32.06 32.06
7/15/02 2:35:30	9.62	32.33	8/6/02 20:48:00	9.73 9.73	32.23 32.20	8/7/02 9:31:40 8/7/02 9:31:41	9.17 9.17	30,96 30.95	8/7/02 16:30:49	9.30	32.05
7/15/02 2:35:40	9.62	32.33 32.32	8/6/02 20:48:03 8/6/02 20:48:03	9.73	32.20	8/7/02 9:31:42	9,17	30.96	8/7/02 16:30:51	9,30	32.05
7/15/02 2:35:50 7/15/02 2:36:00	9.62 9.62	32.32	8/6/02 20:48:04	9.74	32.21	8/7/02 9:31:43		30.96	8/7/02 16:30:52	9,30	32.05
7/15/02 2:36:10	9,61	32.32	8/6/02 20:48:05	9.74	32.21	8/7/02 9:31:44	9,17	30.96	8/7/02 16:30:53	9,30	32.05
7/15/02 2:36:20	9.61	32.31	8/6/02 20:48:05	9.73		8/7/02 9:31:45		30.96	8/7/02 16:30:54	9.30	32.05
7/15/02 2:36:30	9.61	32.31	8/6/02 20:48:06	9.73	32.21	8/7/02 9:31:46	9.16 9.17		8/7/02 16:30:55 8/7/02 16:30:56	9.30 9.31	32.06 32.06
7/15/02 2:36:40	9.61	32.31	8/6/02 20:48:07	9.74 9.73	32.20 32.21	8/7/02 9:31:47 8/7/02 9:31:48			8/7/02 16:30:57	9.31	32.06
7/15/02 2:36:50	9.61 9.61	32.31 32.30	8/6/02 20:48:08 8/6/02 20:48:09	9.73		8/7/02 9:31:49		30.96	8/7/02 16:30:5B	9.31	32,06
7/15/02 2:37:00 7/15/02 2:37:10	9.61	32.30	8/6/02 20:48:10	9.73		8/7/02 9:31:50	9.17	30,96	8/7/02 16:30:59	9.31	32.06
7/15/02 2:37:20	9.61	32.30	8/6/02 20:48:11	9.74		8/7/02 9:31:51	9.17	30,95	8/7/02 16:31:00	9.31	32.06
						· · · · · ·					

CRDT #23 Raw Data			Recovery #23 Raw Data			CRDT #24 Raw Data			Recovery #24 Raw Data		
Date & Time	mw24a m	w24b	Date	mw24a	mw24b	Date	mw 24a	mw 24b	Date	mw 24a	mw 24b
7/15/02 2:37:30	9.60	32.29	8/6/02 20:48:12	9.73	32.23	8/7/02 9:31:52	9.17 9.17	30.95 30.95	8/7/02 16:31:01 8/7/02 16:31:02	9,31 9.31	32.08 32.07
7/15/02 2:37:40	9.60	32.29 32.29	8/6/02 20:48:13 8/6/02 20:48:14	9.74 9.74	32.21 32.23	8/7/02 9:31:53 8/7/02 9:31:54	9.17	30.96	8/7/02 16:31:03	9.31	32.07
7/15/02 2:37:50 7/15/02 2:38:00	9,60 9,60	32.29	8/6/02 20:48:15	9.74	32.21	B/7/02 9:31:55	9.17	30.95	8/7/02 16:31:04	9,31	32.06
7/15/02 2:38:10	9.60	32.28	8/6/02 20:48:16	9.74	32.21	8/7/02 9:31:56	9.17	30.96	8/7/02 16:31:05	9,31	32.07
7/15/02 2:38:20	9.60	32.28	8/6/02 20:48:17	9.74	32.21	8/7/02 9:31:57	9.17 9.17	30.96 30.96	8/7/02 16:31:06 8/7/02 16:31:07	9.32 9.31	32.08 32.08
7/15/02 2:38:30	9.60	32.27	8/6/02 20:48:18	9.74 9.74	32.20 32.23	8/7/02 9:32:00 8/7/02 9:32:00	9.17	30.96	8/7/02 16:31:08	9,32	32.07
7/15/02 2:38:40 7/15/02 2:38:50	9,59 9,59	32.27 32.27	8/6/02 20:48:19 8/6/02 20:48:20	9.74	32.20	8/7/02 9:32:01	9.17	30.95	8/7/02 16:31:09	9.32	32.08
7/15/02 2:39:00	9.59	32.26	8/6/02 20:48:21	9.74	32,23	8/7/02 9:32:02	9.17	30.95	8/7/02 16:31:10	9.32	32.10
7/15/02 2:39:10	9.59	32,26	8/6/02 20:48:22	9.74	32.21	8/7/02 9:32:02	9.17 9.17	30.97 30.95	8/7/02 16:31:11 8/7/02 16:31:12	9,32 9.32	32.08 32.08
7/15/02 2:39:20	9.59	32.26	8/6/02 20:48:23 8/6/02 20:48:24	9.74 9.75	32.23 32.23	8/7/02 9:32:03 8/7/02 9:32:04	9.17	30.95	8/7/02 16:31:13	9.32	32.08
7/15/02 2:39:30 7/15/02 2:39:40	9.59 9.58	32.25 32.25	8/6/02 20:48:25	9.74	32,23	8/7/02 9:32:05	9,17	30.95	8/7/02 16:31:14	9.32	32,08
7/15/02 2:39:50	9.58	32.25	8/6/02 20:48:26	9.74	32.23	8/7/02 9:32:06	9.17	30,95	8/7/02 16:31:17	9.32	32.08
7/15/02 2:40:00	9.58	32.25	8/6/02 20:48:27	9.74	32.24	8/7/02 9:32:07	9.17 9.17	30.95 30.95	8/7/02 16:31:17 8/7/02 16:31:18	9,32 9.33	32.08 32.08
7/15/02 2:40:10	9.58	32.24	8/6/02 20;48:28 8/6/02 20:48:29	9.75 9.75	32.24 32.23	8/7/02 9:32:08 8/7/02 9:32:09	9.17	30.95	8/7/02 16:31:19	9.32	32.10
7/15/02 2:40:20 7/15/02 2:40:30	9.58 9.58	32.24 32.24	8/6/02 20:48:30	9.74	32.23	B/7/02 9:32:10	9.17	30.96	8/7/02 16:31:19	9.32	32.10
7/15/02 2:40:30	9.58	32.23	8/6/02 20:48:31	9,75	32.23	8/7/02 9:32:11	9,16	30.95	8/7/02 16:31:20	9.33	32.10
7/15/02 2:40:50	9.57	32.23	8/6/02 20:48:32	9.74	32.23	8/7/02 9:32:12	9.17 9.17	30.95 30.95	8/7/02 16:31:21 8/7/02 16:31:22	9.32 9.33	32.11 32.10
7/15/02 2:41:00	9.57	32.23	8/6/02 20:48:33	9,75 9,75	32.21 32.21	8/7/02 9:32:13 8/7/02 9:32:14	9.17	30.95	8/7/02 16:31:23	9.33	32.11
7/15/02 2:41:10	9.57 9.57	32.22 32.22	8/6/02 20:48:34 8/6/02 20:48:35	9.75	32.23	8/7/02 9:32:15	9.16	30.95	8/7/02 16:31:24	9.33	32.11
7/15/02 2:41:20 7/15/02 2:41:30	9.57	32.22	8/6/02 20:48:36	9.75	32.23	8/7/02 9:32:16	9.17	30.95	8/7/02 16:31:25	9.33	32.11
7/15/02 2:41:40	9.57	32.22	8/6/02 20:48:37	9.74	32.24	8/7/02 9:32:17	9,16	30.96 30.95	8/7/02 16:31:26 8/7/02 16:31:27	9.33 9.33	32.11 32.10
7/15/02 2:41:50	9.57	32.21	B/6/02 20:48:38	9.75 9,74	32.23 32.24	8/7/02 9:32:18 8/7/02 9:32:19	9.17 9.17	30.96	8/7/02 16:31:28	9,33	32.11
7/15/02 2:42:00 7/15/02 2:42:10	9,56 9,56	32.21 32.21	8/6/02 20:48:39 8/6/02 20:48:42	9.75	32.23	8/7/02 9:32:20	9.17	30.96	8/7/02 16:31:29	9.33	32.10
7/15/02 2:42:20	9,56	32.21	8/6/02 20:48:42	9.75	32.23	8/7/02 9:32:21	9.16	30.95	8/7/02 16:31:30	9.33	32,11
7/15/02 2:42:30	9,56	32.20	8/6/02 20:48:43	9.75	32.23	8/7/02 9:32:22	9.16	30.95 30.95	8/7/02 16:31:31 8/7/02 16:31:32	9.34 9.34	32.10 32.11
7/15/02 2:42:40	9.56	32.20	8/6/02 20:48:44	9,75 9,75	32.23 32.21	8/7/02 9:32:23 8/7/02 9:32:24	9.17 9.17	30.95	8/7/02 16:31:33	9.34	32.10
7/15/02 2:42:50 7/15/02 2:43:00	9.56 9.56	32.20 32.20	8/6/02 20:48:44 8/6/02 20:48:45	9,75	32.23	8/7/02 9:32:25	9.16	30.95	8/7/02 16:31:34	9,34	32.11
7/15/02 2:43:00	9.56	32.19	8/6/02 20:48:46	9.75	32,24	8/7/02 9:32:26	9.17	30.95	8/7/02 16:31:35	9,34	32.11
7/15/02 2:43:20	9.56	32.19	8/6/02 20:48:47	9.75	32.23	8/7/02 9:32:27	9.17	30.96	8/7/02 16:31:36 8/7/02 16:31:37	9.34 9.34	32.12 32.12
7/15/02 2:43:30	9.55	32.19	8/6/02 20:48:48	9.75 9.75	32.23 32.24	8/7/02 9:32:28 8/7/02 9:32:29	9.16 9.17	30.95 30.96	8/7/02 16:31:38	9.34	32.12
7/15/02 2:43:40	9,55 9,55	32.19 32.18	8/6/02 20:48:49 8/6/02 20:48:50	9.75	32.23	8/7/02 9:32:30	9.16	30.94	8/7/02 16:31:39	9 .34	32.12
7/15/02 2:43:50 7/15/02 2:44:00	9,55	32.18	8/6/02 20:48:51	9.75	32.24	8/7/02 9:32:31	9.17	30.95	8/7/02 16:31:40	9.34	32.12
7/15/02 2:44:10	9.55	32.18	8/6/02 20:48:52	9.75	32.23	8/7/02 9:32:32	9,17	30.94 30.95	8/7/02 16:31:41 8/7/02 16:31:42	9.35 9.35	32.11 32.12
7/15/02 2:44:20	9.55	32.18	8/6/02 20:48:53 8/6/02 20:48:54	9.75 9.75	32.24 32.23	8/7/02 9:32:33 8/7/02 9:32:34	9.16 9.16	30.95	8/7/02 16:31:43	9.33	32.12
7/15/02 2:44:30 7/15/02 2:44:40	9.55 9,55	32.17 32.17	8/6/02 20:48:55	9.75	32.24	8/7/02 9:32:35	9.16	30,95	8/7/02 16:31:44	9.35	32.12
7/15/02 2:44:50	9.54	32.17	8/6/02 20:48:56	9.75	32.23	8/7/02 9:32:36	9.16	30.95	8/7/02 16:31:45	9.34	32.11
7/15/02 2:45:00	9.54	32.17	8/6/02 20:48:57	9,75	32.23	8/7/02 9:32:39 8/7/02 9:32:39	9,16 9.16	30.96 30.95	8/7/02 16:31:46 8/7/02 16:31:47	9.35 9.35	32.12 32.12
7/15/02 2:45:10	9,54	32.17 32.16	8/6/02 20:48:58 8/6/02 20:48:59	9.75 9.75	32.23 32.24	8/7/02 9:32:40	9.16	30.95	8/7/02 16:31:48	9,35	32.12
7/15/02 2:45:20 7/15/02 2:45:30	9.54 9.54	32.16	8/6/02 20:49:00	9.75	32.24	8/7/02 9:32:41	9.17	30.96	8/7/02 16:31:49	9,35	32.12
7/15/02 2:45:40	9,54	32.16	8/6/02 20:49:01	9.75	32.24	8/7/02 9:32:41	9.17	30.96	8/7/02 16:31:50	9.35	32.12
7/15/02 2:45:50	9.54	32.16	8/6/02 20:49:02	9.76	32.23 32.24	8/7/02 9:32:42 8/7/02 9:32:43	9.17 9.16	30,95 30,94	8/7/02 16:31:51 8/7/02 16:31:52	9.35 9.35	32.12 32.13
7/15/02 2:46:00	9.54 9.54	32.16 32.15	8/6/02 20:49:03 8/6/02 20:49:04	9.75 9.75	32.24	8/7/02 9:32:44	9,17	30.94	8/7/02 16:31:53	9,36	32.12
7/15/02 2:46:10 7/15/02 2:46:20	9.54	32.15	8/6/02 20:49:05	9.75	32.23	8/7/02 9:32:45	9.17	30,95	8/7/02 16:31:56	9.36	32.13
7/15/02 2:46:30		32.15	8/6/02 20:49:06	9.75	32.24	8/7/02 9:32:46	9.16	30.95	8/7/02 16:31:56	9.36	32.13 32.13
7/15/02 2:46:40		32.15	8/6/02 20:49:07	9.75 9.75	32.24 32.24	8/7/02 9:32:47 8/7/02 9:32:48	9.16 9.16	30.96 30.95	8/7/02 16:31:57 8/7/02 16:31:58	9.36 9.36	32.13
7/15/02 2:46:50 7/15/02 2:47:00		32.14 32.14	8/6/02 20:49:08 8/6/02 20:49:09	9.75	32.24	8/7/02 9:32:49	9.17	30.96	8/7/02 16:31:58	9.36	32.13
7/15/02 2:47:00		32.14	8/6/02 20:49:10	9.75	32.24	8/7/02 9:32:50	9.16	30.95	8/7/02 16:31:59	9,36	32.12
7/15/02 2:47:20	9.53	32.14	8/6/02 20:49:11	9.75	32.25	8/7/02 9:32:51	9.16 9.16	30.95 30.95	8/7/02 16:32:00 8/7/02 16:32:01	9.36 9,36	32.13 32.13
7/15/02 2:47:30		32.14	8/6/02 20:49:12 8/6/02 20:49:13	9.75 9.76	32.24 32.23	8/7/02 9:32:52 8/7/02 9:32:53	9.16	30.95	8/7/02 16:32:02	9.36	32.13
7/15/02 2:47:40 7/15/02 2:47:50		32.14 32.13	8/6/02 20:49:14	9.75	32.24	8/7/02 9:32:54	9.16	30.95	8/7/02 16:32:03	9.36	32,14
7/15/02 2:48:00		32.13	8/6/02 20:49:15	9.76	32,24	8/7/02 9:32:55	9.16	30.94	8/7/02 16:32:04	9.36	32.13
7/15/02 2:48:10	9.52	32.13	8/6/02 20:49:16	9.75	32.24	8/7/02 9:32:56	9.16	30.95	8/7/02 16:32:05 8/7/02 16:32:06	9,36 9,36	32.12 32.13
7/15/02 2:48:20		32.13	8/6/02 20:49:17 8/6/02 20:49:18	9,76 9.75	32.24 32.24	8/7/02 9:32:57 8/7/02 9:32:58	9.16 9.16	30,95 30,96	8/7/02 16:32:07	9.36	32.13
7/15/02 2:48:30 7/15/02 2:48:40		32.13 32.13	8/6/02 20:49:18	9.76	32.25	8/7/02 9:32:59	9,16	30.95	8/7/02 16:32:08	9.36	32.13
7/15/02 2:48:50		32.12	8/6/02 20:49:21	9,76	32.25	8/7/02 9:33:00	9.16		8/7/02 16:32:09	9.36	32.14
7/15/02 2:49:00	9.52	32.12	8/6/02 20:49:22	9.76	32.25	8/7/02 9:33:01	9.16	30.95 30.94	8/7/02 16;32:10 8/7/02 16:32:11	9,36 9.36	32.13 32.14
7/15/02 2:49:10		32.12	8/6/02 20:49:23 8/6/02 20:49:23	9.76 9.76	32.25 32.26	8/7/02 9:33:02 8/7/02 9:33:03	9.16 9.16	30,94 30,95	8/7/02 16:32:11	9.36	32.14
7/15/02 2:49:20 7/15/02 2:49:30		32.12 32.12	8/6/02 20:49:23	9,76	32.24	8/7/02 9:33:04	9.16		8/7/02 16:32:13	9.37	32.15
7/15/02 2:49:30		32.12	8/6/02 20:49:25	9.76	32.24	8/7/02 9:33:05	9.16	30.95	8/7/02 16:32:14	9.36	32.15
7/15/02 2:49:50	9.51	32.11	8/6/02 20:49:26	9.76	32.25	8/7/02 9:33:06	9.16		8/7/02 16:32:15	9,37 9.37	32.14 32.15
7/15/02 2:50:00		32.11	8/6/02 20:49:27 8/6/02 20:49:28	9.76 9.76	32.24 32.25	8/7/02 9:33:07 8/7/02 9:33:08	9.16 9.16		8/7/02 16:32:16 8/7/02 16:32:17	9.37	32.15
7/15/02 2:50:10 7/15/02 2:50:20		32.11 32.11	8/6/02 20:49:20	9.76	32.25	8/7/02 9:33:09	9.16		8/7/02 16:32:18	9.37	32.15
7/15/02 2:50:20		32.11	8/6/02 20:49:30	9.76	32.24	8/7/02 9:33:10	9,16	30.95	8/7/02 16:32:19	9.37	32.15
7/15/02 2:50:40	9.51	32.11	8/6/02 20:49:31	9.76	32.25	8/7/02 9:33:11 8/7/02 9:33:12	9.16 9,16		8/7/02 16:32:20 8/7/02 16:32:21	9.37 9.37	32.15 32.15
7/15/02 2:50:50		32.11 32.10	8/6/02 20:49:32 8/6/02 20:49:33	9.76 9.76		8/7/02 9:33:12			8/7/02 16:32:22	9.37	32,14
7/15/02 2:51:00	, 9.01	96.10	0,0,02 20,90,00					/			

CRDT #23 Raw Data			Recovery #23 Raw Data			CRDT #24 Raw Data			Recovery #24 Raw Data		
Date & Time	mw24a m	w24b	Date	mw24a	mw24b	Date	mw 24a	mw 24b	Date	mw 24a	mw 24b
7/15/02 2:51:10	9.50	32.10	8/6/02 20:49:34	9.76	32.25	8/7/02 9:33:14	9.16	30.94	8/7/02 16:32:23	9,37	32.16
7/15/02 2:51:20	9.50	32.10	8/6/02 20:49:35	9.76	32.24	8/7/02 9:33:15	9.16	30.94 30.95	8/7/02 16:32:24 8/7/02 16:32:25	9.37 9.37	32.16 32.15
7/15/02 2:51:30	9,50	32.10	8/6/02 20:49:36	9.76	32.25 32.24	8/7/02 9:33:18 8/7/02 9:33:18	9.16 9.17	30.95	8/7/02 16:32:26	9.37	32.16
7/15/02 2:51:40	9,50	32.10	8/6/02 20:49:37 8/6/02 20:49:38	9.76 9.76	32.24	8/7/02 9:33:19	9.16	30.95	8/7/02 16:32:27	9.37	32.15
7/15/02 2:51:50	9.50 9.50	32.10 32.09	8/6/02 20:49:39	9.76	32.20	8/7/02 9:33:20	9.17	30,95	8/7/02 16:32:28	9,37	32.15
7/15/02 2:52:00 7/15/02 2:52:10	9.50	32.09	8/6/02 20:49:40	9.76	32.25	8/7/02 9:33:20	9.16	30.95	8/7/02 16:32:29	9.37	32.15
7/15/02 2:52:20	9.50	32.09	8/6/02 20:49:41	9.76	32.24	B/7/02 9:33:21	9.16	30.95	8/7/02 16:32:30	9.37	32.15
7/15/02 2:52:30	9.50	32.09	8/6/02 20:49:42	9.76	32.25	8/7/02 9:33:22	9.16	30.95	8/7/02 16:32:31	9.37	32.16
7/15/02 2:52:40	9.50	32.09	B/6/02 20:49:43	9.76	32.24	8/7/02 9:33:23	9,16	30.95	8/7/02 16:32:32 8/7/02 16:32:35	9.37 9.38	32.15 32.15
7/15/02 2:52:50	9.50	32.09	8/6/02 20:49:44	9.76	32.25	8/7/02 9:33:24	9.16 9.16	30.95 30.95	8/7/02 16:32:35	9.38	32.15
7/15/02 2:53:00	9.50	32.09	8/6/02 20:49:45 8/6/02 20:49:46	9.76 9.76	32.25 32.26	8/7/02 9:33:25 8/7/02 9:33:26	9.16	30,95	8/7/02 16:32:36	9,36	32.15
7/15/02 2:53:10 7/15/02 2:53:20	9.49 9.49	32:09 32.09	8/6/02 20:49:47	9.76	32,24	8/7/02 9:33:27	9.17	30.95	8/7/02 16:32:37	9.38	32.16
7/15/02 2:53:30	9,49	32.08	8/6/02 20:49:48	9.76	32.26	8/7/02 9:33:28	9,16	30.95	8/7/02 16:32:37	9.38	32.15
7/15/02 2:53:40	9.49	32.08	8/6/02 20:49:49	9.76	32.26	8/7/02 9:33:29	9.17	30.94	8/7/02 16:32:38	9,38	32.16
7/15/02 2:53:50	9.49	32.08	8/6/02 20:49:50	9.76	32,25	8/7/02 9:33:30	9.16	30.95	8/7/02 16:32:39	9.38	32.16
7/15/02 2:54:00	9.49	32.08	8/6/02 20:49:51	9.76	32.25	8/7/02 9:33:31	9.16	30.95 30.95	8/7/02 16:32:40 8/7/02 16:32:41	9.38 9.38	32.16 32.16
7/15/02 2:54:10	9.49	32.08	8/6/02 20:49:52	9.76	32.24 32.25	8/7/02 9:33:32 8/7/02 9:33:33	9.16 9.16	30.95	8/7/02 16:32:42	9.38	32.16
7/15/02 2:54:20	9.49 9.49	32.08 32.08	8/6/02 20:49:53 8/6/02 20:49:54	9.76 9.76	32.25	8/7/02 9:33:34	9,16	30.95	8/7/02 16:32:43	9.38	, 32.17
7/15/02 2:54:30 7/15/02 2:54:40	9.49	32.08	8/6/02 20:49:55	9.77	32.24	8/7/02 9:33:35	9,16	30.95	8/7/02 16:32:44	9.38	32.17
7/15/02 2:54:50	9.49	32.08	8/6/02 20:49:56	9.77	32.24	8/7/02 9:33:36	9.16	30.94	8/7/02 16:32:45	9.38	32.16
7/15/02 2:55:00	9.49	32.07	8/6/02 20:49:57	9.77	32.25	8/7/02 9:33:37	9.16	30.95	8/7/02 16:32:46	9.38	32.16
7/15/02 2:55:10	9.49	32.07	8/6/02 20:50:00	9.76	32.26	8/7/02 9:33:38	9.16	30.95	8/7/02 16:32:47	9.38	32.17 32.16
7/15/02 2:55:20	9.48	32.07	8/6/02 20:50:00	9.77	32.26	8/7/02 9:33:39	9.16 9.16	30.94 30.95	8/7/02 16:32:48 8/7/02 16:32:49	9.38 9.39	32.18
7/15/02 2:55:30	9,48	32.07	8/6/02 20:50:01	9.77	32.26 32.25	8/7/02 9:33:40 8/7/02 9:33:41	9.16	30.95	8/7/02 16:32:50	9.38	32.17
7/15/02 2:55:40	9.48 9.48	32.07 32.07	8/6/02 20:50:02 8/6/02 20:50:02	9 .77 9.77	32.26	8/7/02 9:33:42	9.16	30.95	8/7/02 16:32:51	9,39	32.17
7/15/02 2:55:50 7/15/02 2:56:00	9.48	32.07	8/6/02 20:50:03	9.76	32,25	8/7/02 9:33:43	9.16	30.95	8/7/02 16:32:52	9.39	32.17
7/15/02 2:56:10	9.48	32.07	8/6/02 20:50:04	9.77	32.26	8/7/02 9:33:44	9,16	30.94	8/7/02 16:32:53	9.38	32.17
7/15/02 2:56:20	9.48	32.06	8/6/02 20:50:05	9.76	32.25	8/7/02 9:33:45	9.16	30.96	8/7/02 16:32:54	9.39	32.17
7/15/02 2:56:30	9.48	32.06	8/6/02 20:50:06	9.77	32.26	8/7/02 9:33:46	9.16 9.16	30.95 30.94	8/7/02 16:32:55 8/7/02 16:32:56	9,39 9,39	32.17 32.17
7/15/02 2:56:40	9.48	32.06	8/6/02 20:50:07	9.77 9.76	32.25 32.26	8/7/02 9:33:47 8/7/02 9:33:48	9,16	30.94	8/7/02 16:32:57	9.39	32.18
7/15/02 2:56:50	9.48	32.06 32.06	8/6/02 20:50:08 8/6/02 20:50:09	9.76	32.25	8/7/02 9:33:49	9.16	30.94	8/7/02 16:32:58	9,39	32.17
7/15/02 2:57:00 7/15/02 2:57:10	9.48 9.48	32.06	8/6/02 20:50:10	9.77	32.25	8/7/02 9:33:50	9,16	30.94	8/7/02 16:32:59	9.40	32.17
7/15/02 2:57:20		32.06	8/6/02 20:50:11	9.77	32.24	8/7/02 9:33:51	9,16	30.95	8/7/02 16:33:00	9.39	32.18
7/15/02 2:57:30		32.06	8/6/02 20:50:12	9.77	32,24	8/7/02 9:33:52	9.16	30.94	8/7/02 16:33:01	9,39	32.18
7/15/02 2:57:40		32.06	8/6/02 20:50:13	9.77	32.25	8/7/02 9:33:53	9.16	30.95	8/7/02 16:33:02 8/7/02 16:33:03	9.39 9.40	32.17 32.17
7/15/02 2:57:50		32.05	8/6/02 20:50:14	9.77	32.24 32.26	8/7/02 9:33:54 8/7/02 9:33:57	9.16 9.16	30.95 30.94	8/7/02 16:33:04	9,39	32.17
7/15/02 2:58:00		32.05 32.05	8/6/02 20:50:15 8/6/02 20:50:16	9.77 9.77	32.25	8/7/02 9:33:57	9,16	30.94	8/7/02 16:33:05	9.40	32.17
7/15/02 2:58:10 7/15/02 2:58:20		32.05	8/6/02 20:50:17	9,77	32.25	8/7/02 9:33:58	9,16	30.95	8/7/02 16:33:06	9.40	32.17
7/15/02 2:58:30		32.05	8/6/02 20:50:18	9.77	32.25	8/7/02 9:33:59	9.16	30,94	8/7/02 16:33:07	9.39	32.18
7/15/02 2:58:40		32.05	B/6/02 20:50:19	9.77	32.26	8/7/02 9:33:59	9.16	30.94	8/7/02 16:33:08	9.40	32.18
7/15/02 2:58:50		32.05	8/6/02 20:50:20	9.77	32.26	8/7/02 9:34:00	9.16	30,95	8/7/02 16:33:09 8/7/02 16:33:10	9.39 9.40	32.18 32.18
7/15/02 2:59:00		32.05	8/6/02 20:50:21	9.77	32.26 32.25	8/7/02 9:34:01 8/7/02 9:34:02	9.16 9.16	30.94 30.95	8/7/02 16:33:11	9,40	32.10
7/15/02 2:59:10		32.05 32.05	8/6/02 20:50:22 8/6/02 20:50:23	9.77 9.77	32,25	8/7/02 9:34:03	9.16	30.94	8/7/02 16:33:14	9,40	32.19
7/15/02 2:59:20 7/15/02 2:59:30		32.05	8/6/02 20:50:24	9.77	32.25	8/7/02 9:34:04	9,16	30.95	8/7/02 16:33:14	9.40	32.20
7/15/02 2:59:40		32.05	8/6/02 20:50:25	9.77	32,25	8/7/02 9:34:05	9.16	30.96	8/7/02 16:33:15	9.40	32.18
7/15/02 2:59:50		32,04	8/6/02 20:50:26	9.77	32.24	8/7/02 9:34:06	9.16	30.95	8/7/02 16:33:16	9.40	32.19
7/15/02 3:00:00		32.04	8/6/02 20:50:27	9.77	32.25	8/7/02 9:34:07	9.16	30.95	8/7/02 16:33:16 8/7/02 16:33:17	9.40 9.41	32.19 32.20
7/15/02 3:00:10		32.04	8/6/02 20:50:28	9.77	32.25 32.25	8/7/02 9:34:08 8/7/02 9:34:09	9.16 9.16	30.94 30.95	8/7/02 16:33:18	9.40	32.18
7/15/02 3:00:20		32.04 32.04	8/6/02 20:50:29 8/6/02 20:50:30	9.77 9.77	32.25	8/7/02 9:34:10	9.16	30.95	8/7/02 16:33:19	9.40	32.18
7/15/02 3:00:30 7/15/02 3:00:40		32.04	8/6/02 20:50:31	9.77	32.26	8/7/02 9:34:11	9.16	30,95	8/7/02 16:33:20	9.40	32.18
7/15/02 3:00:50		32.04	8/6/02 20:50:32	9.77	32.25	8/7/02 9;34:12	9,16	30.95	8/7/02 16:33:21	9,40	32.18
7/15/02 3:01:00		32.04	8/6/02 20:50:33	9.77	32.25	8/7/02 9:34:13	9.16	30.94	8/7/02 16:33:22	9.40	32.18 32.19
7/15/02 3:01:10		32.04	8/6/02 20:50:34	9.77	32.26	8/7/02 9:34:14	9.16	30.94	8/7/02 16:33:23 8/7/02 16:33:24	9.40 9.40	32.19
7/15/02 3:01:20		32.04	8/6/02 20:50:35 8/6/02 20:50:36	9.77 9.77	32.27 32.27	8/7/02 9:34:15 8/7/02 9:34:16	9.16 9.16	30.95 30.93	8/7/02 16:33:24	9.40	32.19
7/15/02 3:01:30		32.04 32.04	B/6/02 20:50:39	9.78	32.26	B/7/02 9:34:17	9,16	30.95	8/7/02 16:33:26	9.41	32.19
7/15/02 3:01:40 7/15/02 3:01:50		32.04	8/6/02 20:50:39	9.78	32.27	8/7/02 9:34:18		30.95	B/7/02 16:33:27	9.41	32.18
7/15/02 3:02:00		32.03	8/6/02 20:50:40	9.78	32,27	8/7/02 9:34:19	9.16	30.95	8/7/02 16:33:28	9.41	32.19
7/15/02 3:02:10		32.03	8/6/02 20:50:41	9.77	32.27	8/7/02 9:34:20	9.16	30,94	8/7/02 16:33:29	9.41	32,18
7/15/02 3:02:20	9.46	32.03	8/6/02 20:50:41	9.78	32,26	8/7/02 9:34:21	9.16	30.94	8/7/02 16:33:30 8/7/02 16:33:31	9.41 9.40	32.20 32.19
7/15/02 3:02:30		32.03	8/6/02 20:50:42	9.77	32.27 32.27	8/7/02 9:34:22 8/7/02 9:34:23	9,16 9,16	30.94 30.94	8/7/02 16:33:31	9.40 9.41	32.19
7/15/02 3:02:40		32.03 32.03	8/6/02 20:50:43 8/6/02 20:50:44	9.77 9.77	32.27	8/7/02 9:34:23	9.16		8/7/02 16:33:33	9.41	32.20
7/15/02 3:02:50 7/15/02 3:03:00		32.03	8/6/02 20:50:44	9.77	32.27	8/7/02 9:34:25			8/7/02 16:33:34	9.41	32.20
7/15/02 3:03:00		32.03	8/6/02 20:50:46	9.77	32.27	8/7/02 9:34:26		30.94	8/7/02 16:33:35	9.41	32.20
7/15/02 3:03:20		32.03	8/6/02 20:50:47	9.77	32.27	8/7/02 9:34:27	9.16		8/7/02 16:33:36	9.41	32.20
7/15/02 3:03:30	9.46	32.03	8/6/02 20:50:48	9.77	32.26	8/7/02 9:34:28			8/7/02 16:33:37	9.41	32.19
7/15/02 3:03:40		32.03	8/6/02 20:50:49	9.78	32.27 32.26	8/7/02 9:34:29 8/7/02 9:34:30			8/7/02 16:33:38 8/7/02 16:33:39	9.41 9.41	32.20 32.19
7/15/02 3:03:50		32.03 32.03	6/6/02 20:50:50 8/6/02 20:50:51	9.77 9.78		8/7/02 9:34:30	9.16		8/7/02 16:33:40	9,41	32.19
7/15/02 3:04:00		32.03	8/6/02 20:50:51	9.78	32.26	8/7/02 9:34:32			8/7/02 16:33:41	9.41	32.20
7/15/02 3:04:10 7/15/02 3:04:20		32.03	8/6/02 20:50:53	9.77	32.26	8/7/02 9:34:33		30.94	8/7/02 16:33:42	9.41	32.20
7/15/02 3:04:30		32.02	8/6/02 20:50:54	9.78		8/7/02 9:34:36			8/7/02 16:33:43	9.41	32.20
7/15/02 3:04:40		32.02	8/6/02 20:50:55	9.78	32,26	8/7/02 9:34:36	9.16	30.94	8/7/02 16:33;44	9.41	32.20

bits mode mode mode bits mode <th< th=""><th>CRDT #23 Raw Data</th><th></th><th></th><th>Recovery #23 Raw Data</th><th></th><th></th><th>CRDT #24 Raw Data</th><th></th><th></th><th>Recovery #24 Raw Data</th><th></th><th></th></th<>	CRDT #23 Raw Data			Recovery #23 Raw Data			CRDT #24 Raw Data			Recovery #24 Raw Data		
Image and the second				Data	mu24a	mu24b	Date	mw 24a	mw 24b	Date	mw 24a	mw 24b
THERE 20:000 0.44 0.20 MERC 20:000 0.74 0.27 <th0.27< th=""> 0.27 0.27<td></td><td></td><td></td><td></td><td></td><td></td><td></td><td></td><td>30.94</td><td></td><td></td><td></td></th0.27<>									30.94			
ministry ministry			32.02									
mind size size <th< td=""><td></td><td></td><td></td><td></td><td></td><td></td><td></td><td></td><td></td><td></td><td></td><td></td></th<>												
THEOR 236-86 BLAC BLAC 20-51-61 0.74 32.28 PR/02 54-61 5.84 PR/02 54-51 5.44 32.20 THEOR 20050 0.46 32.20 BRAC 20-51-50 0.74 32.20 PR/02 54-51 0.44 2.14 1.14 2.14 2.14 1.14 2.14 1.14 2.14 2.14 1.14 1.14 2.14 1.14 2.14 1.14 1.14 2.14 1.14 1.14 2.14 1.14 1.14 1.14 1.14 1.14 1.14 1.14 1.14 1.14 1.14 1.14 1.14 1.14 1.14 1.14 1.14										8/7/02 16:33:49	9.41	32.20
min col b = 5 b = 200 min col b = 200 min col b = 200 b = 200 <thb< td=""><td></td><td></td><td></td><td></td><td>9.78</td><td>32.28</td><td></td><td></td><td></td><td></td><td></td><td></td></thb<>					9.78	32.28						
ministry abs bit bi	7/15/02 3:05:50											
Triescy 2002 0.46 32.02 RMT2 2015:09 0.79 32.27 RMT2 834:49 0.16 0.044 RMT2 835:59 1.42 32.01 Triescy 2002:0 0.46 32.02 RMT2 835:59 1.42 32.01 Triescy 2002:0 0.46 32.02 RMT2 834:44 0.16 0.044 RMT2 834:45 0.46 32.01 Triescy 2012:0 0.44 32.02 RMT2 834:44 0.16 0.044 RMT2 834:48 0.46 0.044 RMT2 834:48 0.46 0.044 RMT2 834:48 0.46 0.044 RMT2 834:48 0.46 0.044 0.0712 0.0324 0.042 0.220 Triescy 307:40 0.46 32.01 RMD2 20:113 0.79 0.227 RMT2 834:45 0.16 0.054 RMT2 834:46 0.16 0.054												
Trifeoz 3.88.80 9.46 32.22 MAX 25.27 MAX 25.44 9.16 33.84 9.16							8/7/02 9:34:45					
THESO 308-10 8.4 20.0 PR702 193-44 8.1e 50.4e PR702 193-57 64.2 32.20 THESO 307-10 8.45 32.0.1 BR02 205110 2.7e 7785 3449 0.1e 50.4e 87722 193-358 0.42 32.20 THESO 307-0 8.45 32.0.1 BR02 205110 2.7e 7778 943-92 0.1e 50.4e 87722 193-36 0.42 32.20 THESO 307-0 8.45 32.01 BR02 2051114 2.7e 2.72 87728 294-52 0.1e 50.5e 87772 193-367 0.45 32.01 87722 193-425 0.1e 50.5e 87772 193-367 0.45 32.01 87722 193-425 0.1e 50.5e 87772 193-367 0.45 32.01 87772 193-367 0.45 32.01 87772 193-367 0.47 13.04 0.42 32.21 THESO 30050 0.44 32.01 88022 205110 0.79 32.27 87772 293-457 0.16 30.45 8772 193-468 0.46 32.01 THESO 30050 0.44 32.0		9.45										
minute sec. minute minut minut minut												
THEOR 2677:0 8.45 32.01 8802 20:51:0 0.78 32.28 87/02 83.450 8.16 30.44 80.42 32.01 71602 307:0 9.46 32.01 8802 20:51:10 9.79 32.27 87/02 83.453 6.16 50.45 87/02 163.432 4.4 32.02 71602 307:0 9.46 32.01 8802 20:51:16 9.79 32.27 87/02 83.453 6.16 50.54 87/02 163.435 4.4 32.01 71602 307:00 0.46 32.01 8802 20:51:16 9.79 32.27 87/02 83.458 6.16 50.54 67/02 163.435 4.4 32.01 71692 308:00 0.46 32.01 8802 20:51:16 9.79 32.27 87/02 83.458 9.16 50.54 67/02 163.468 4.4 32.01 87/02 163.468 9.16 50.54 87/02 163.468 9.47 32.04 87/02 163.468 9.16 50.54 87/02 163.468 9.16 50.54 87/02 163.468 9.16 50.54 87/02 163.468 9.16 50.54 87/02 163.468									30.94			
THEQ2 3D7.20 8.46 3.2.1 BMC 2011 2 7.8 3.2.2 BTTQ2 24455 0.16 30.94 BTTQ2 12445 0.42 32.2.1 THEQ2 3D7.60 9.4.6 32.01 8662 20114 7.8 32.21 877.02 24455 8.16 30.94 BTTQ2 12445 8.16 30.94				8/6/02 20:51:10								
Thios Start By B Start By B Start By B Start By B By BB By B By B												
Tribble 201:50 B-R 22.28 B/T/2 28:45 8.16 SUD (00) 8.45 8.20 B/T/2 28:45 8.16 B/T/2 18:45 8.42 SUD (00) 8.45 SUD (00) SUD (00) <td></td> <td></td> <td></td> <td></td> <td></td> <td></td> <td></td> <td></td> <td></td> <td></td> <td></td> <td></td>												
Trible 2 30800 9.46 32.01 BM02 201116 9.76 32.27 BT/102 20161 9.76 32.27 BT/102 20162 <							8/7/02 9:34:54					
771502 308:10 8.4 2.2.01 8400 201:10 0.70 22.21 87702 28:457 0.16 30.68 87702 18:468 8.4 32.21 771502 30:840 9.44 32.01 8400 20:51:20 5.78 32.27 87702 28:458 8.16 30.44 87702 18:4468 9.42 32.21 771502 30:800 9.44 32.01 84002 20:51:20 5.78 32.27 87702 28:458 8.16 30.44 87702 18:3478 9.42 32.21 771502 30:800 9.44 32.01 84002 20:51:20 5.78 32.27 87702 28:500 1.16 30.45 87702 18:3414 9.42 32.21 771502 30:800 9.44 32.01 84002 20:51:20 5.79 32.28 87702 28:500 1.16 30.45 87702 18:3414 9.42 32.21 771602 30:601 9.44 32.01 84002 20:51:20 7.79 32.28 87702 28:500 1.16 30.44 87702 18:3414 9.42 32.21 771602 31:610 9.44 32.01 84002 20:51:30<		9.45	32.01									
Initial 2004 0.4 20.01 WR02 20:51:0 0.70 32.27 WT02 34:650 51:6 30.44 WT02 16:34:07 84.2 32.21 YT1902 30:650 8.44 32.01 84:602 20:51:20 57.8 32.22 87702 16:34:10 84.4 32.01 84:602 20:51:20 57.8 32.22 87702 16:34:10 84.4 32.21 YT1602 30:610 9.44 32.01 84:602 20:51:20 57.8 32.22 87702 16:34:10 84.4 32.21 YT1602 30:610 9.44 32.01 84:602 20:51:26 57.8 32.22 87702 16:34:16 9.42 32.21 YT1602 31:600 9.44 32.01 84:602 20:51:26 57.8 32.28 87702 35:65 1.6 30.94 87702 16:34:16 9.42 32.21 YT1602 31:000 9.44 32.01 84:602 20:51:36 57.8 32.28 87702 35:56 1.6 30.94 87702 16:34:16 9.42 32.21 YT1602 31:000 9.44 32.01 84:602 20:51:31 6.76 32.28												
Trings 200-0 0.4 32.01 BR02 2051:20 5.78 32.22 Br/102 2163:20 5.76 30.04 Br/702 153:406 6.42 32.21 Trings 200-00 0.44 32.01 BR02 2051:20 7.78 32.22 Br/702 153:400 6.16 30.05 Br/702 153:411 9.42 32.21 Trings 200-00 0.44 32.01 BR02 2051:24 7.78 32.22 Br/702 153:411 9.42 32.21 Trings 200-00 9.44 32.01 BR02 2051:24 5.79 32.22 Br/702 153:40 6.16 30.95 Br/702 153:41 9.42 32.21 Trings 200-00 9.44 32.01 BR02 2051:25 5.79 32.22 Br/702 153:40 6.16 30.95 Br/702 153:41 9.42 32.21 Trings 200-00 9.44 32.01 BR02 2051:30 5.79 32.28 Br/702 153:41 8.16 30.94 Br/702 153:42 9.42 32.21 Trings 21:00 9.44 32.01 BR02 2051:30 7.79 32.28 Br/702 153:42<											9.42	
Tribic 2006-0 B-44 32.01 BR02 20512 B-78 32.27 B772 335.00 B-16 30.85 B7772 1183.10 B-24 22.21 T11602 306-10 B-44 32.01 BR02 20512 B-78 32.27 B772 335.00 B-16 30.95 B7772 1183.11 B-42 32.21 T11602 306-01 B-44 32.01 BR02 20512.2 B-78 32.28 B7722 935.05 B-16 30.94 B7772 1183.11 B-42 32.21 T11602 306-00 B-44 32.01 BR02 20512 S-78 32.28 B7722 935.05 B-16 30.94 B7772 1183.11 B-42 32.21 T11602 3105.00 B-44 32.01 BR02 2051.21 S-78 32.28 B7722 935.00 B-16 30.94 B7772 1183.11 B-42 32.21 T11602 3105.00 B-44 32.01 BR02 2051.31 S-78 32.28 B7722 935.10 B-16 30.94 B7772 1183.11 B-42 32.21 T11602 311.10 B-44 32.01 BR02 2051.31 <												
7/1602 308/00 9.4 3.2.61 8000 201512 6.76 32.28 877/22 35302 0.16 30.96 877/21 1134111 9.42 32.21 7/1602 308/00 9.44 3.2.01 8000 201512 9.77 32.27 877/22 35304 9.16 30.96 877/21 1134111 9.42 32.21 7/1602 308/00 9.44 3.2.01 8000 201512 9.77 32.28 877/22 35304 9.16 30.94 877/21 11341414 9.42 32.21 7/1602 306/00 9.44 3.2.01 8000 201512 9.77 32.28 877/22 35506 9.16 30.94 877/21 1134111 9.42 32.21 7/1602 3106/00 9.44 3.2.01 8000 201512 9.77 32.28 877/22 35506 9.16 30.94 877/21 134111 9.42 32.21 7/1602 31100 9.44 3.2.01 8000 201513 9.79 32.28 877/22 93511 9.16 30.94 877/21 134141 9.42 32.21 7/1602 311100 9.44 3.2.01 8000 201513 9.79 32.28 877/22 93511 9.16 30.94 877/21 134242												
7/1502 304/10 844 32.01 BMBD 201512 9770 32.27 BYT02 35505 9.16 30.96 BYT02 163.412 9.42 32.21 7/1502 30500 9.44 32.01 BMD2 205125 9.78 32.28 BYT02 93505 9.16 30.94 BYT02 163.4114 9.42 32.21 7/1502 31600 9.44 32.01 BMD2 205127 9.79 32.28 BYT02 935.07 9.16 30.94 BYT02 163.4116 9.42 32.21 7/1502 31600 9.44 32.01 BMD2 205121 5.78 32.28 BYT02 935.10 9.16 30.94 BYT02 163.4116 9.42 32.21 7/1502 31610 9.44 32.01 BMD2 205131 5.79 32.28 BYT02 93.511 9.16 30.94 BYT02 163.4116 9.42 32.21 7/1502 31610 9.44 32.01 BMD2 205133 5.79 32.28 BYT02 93.511 9.16 30.94 BYT02 163.4116 9.42 32.21 7/1502 31110 9.44 32.01 BMD2 205133 5.79 32.28 BYT02 93.511 9.16 30.94 BYT02 163.427 9.42 <td></td> <td></td> <td></td> <td></td> <td></td> <td></td> <td></td> <td></td> <td></td> <td></td> <td></td> <td></td>												
171602 2005.00 9.4.4 22.01 BR02 2015:22 9.76 22.28 B77/22 235:46 9.76 22.28 B77/22 235:46 9.76 22.28 B77/22 235:46 9.76 22.28 B77/22 235:46 9.76 22.28 B77/22 235:47 9.75 22.28 B77/22 235:47 9.71 32.28 B77/22 235:41 9.16 30.34 B77/22 153:41 9.42 32.21 71502 311:00 9.44 32.01 B8602 205:131 9.76 32.28 B77/22 235:11 9.16 30.34 B77/22 153:42 32.20 B77/22 153:42 32.20 B77/22 153:42 32.21 71/20 235:11 9.16 30.34 B77/22 153:4											9.42	32.21
Tribic 3:06-00 9.4.4 32.01 BRIOZ 2015:25 8.7.6 32.28 B/7/02 19:30:5 9.1.5 30.1.5 01/02 16:31:16 9.4.2 22.28 Tribic 3:10:00 9.4.4 32.01 BRIOZ 2015:12 8.7.70 32.28 B/7/02 19:30:0 9.1.6 30.3.3 B/7/02 19:31:16 9.4.4 32.21 Tribic 3:10:00 9.4.4 32.01 BRIOZ 2015:12 9.7.70 32.28 B/7/02 19:30:0 9.1.6 30.3.4 B/7/02 19:31:16 9.4.4 32.21 Tribic 3:10:00 9.4.4 32.01 BRIOZ 2015:12 9.7.79 32.28 B/7/02 19:51:1 9.1.6 30.9.4 B/7/02 19:54:2 9.4.2 32.21 Tribic 3:10:10 9.4.4 32.01 BRIOZ 2015:31 9.7.79 32.28 B/7/02 19:51:5 9.1.6 30.9.4 B/7/02 19:54:23 9.4.2 32.21 Tribic 3:11:10 9.4.4 32.01 BRIOZ 2015:31 9.7.79 32.22 B/7/02 39:51:5 9.1.6 30.9.5 B/7/02 19:34:4:3 9.4.2 32.21 Tribic 3:11:10 9.4.4 32.01 BRIOZ 2015:13 9.7.79 32.27 B/7/02 39:51:5						32.29						
7/1602.306.00 9.4.4 2.2.1 8/7/02.103.00 9.4.4 2.2.1 8/7/02.103.00 9.4.4 2.2.1 8/7/02.103.00 9.4.4 2.2.1 8/7/02.103.00 9.4.4 2.2.1 8/7/02.103.00 9.4.4 2.2.1 8/7/02.103.00 9.4.4 2.2.1 8/7/02.103.00 9.4.4 2.2.1 8/7/02.103.00 9.4.4 2.2.2 8/7/02.103.00 9.4.4 2.2.2.1 8/7/02.103.00 9.4.4 2.2.2.2 8/7/02.215.10 9.1.6 30.0.4 8/7/02.103.41.2 9.4.2 2.2.2.2 8/7/02.215.10 9.1.6 30.0.4 8/7/02.103.41.2 9.4.2 2.2.2.2 8/7/02.215.10 9.1.6 30.0.4 8/7/02.103.41.2 9.4.2 2.2.2.2 8/7/02.215.10 9.1.6 30.0.4 8/7/02.103.41.2 9.4.2 32.2.2 8/7/02.215.10 9.1.6 30.0.4 8/7/02.103.41.2 9.4.2 32.2.2 8/7/02.215.10 9.1.6 30.0.4 8/7/02.103.41.2 9.4.3 32.2.2 8/7/02.215.10 9.1.6 30.0.4 8/7/02.103.42.2 9.4.3 32.2.2 8/7/02.215.10 9.1.6 30.0.4 8/7/02.103.42.2 9.4.3 32.2.2 8/7/02.215.10 1.6 30.0.4												
17 1002 51.40 52.41 57.69 52.26 677.02 53.506 51.66 30.94 877.02 163.31 877.02 163.31 877.02 163.31 877.02 163.31 877.02 163.31 877.02 163.31 877.02 163.31 877.02 163.31 877.02 163.31 877.02 163.31 877.02 163.31 877.02 163.31 877.02 163.31 163.30 877.02 163.32 177.02 163.32 177.02 163.31 163.30 877.02 163.32 14.2 22.21 177.02 163.31 163.30 877.02 163.32 14.2 22.22 177.02 163.31 163.30 167.32 14.4 22.23 177.02 163.30 167.32 16.30 163.30 167.32 16.30 163.30 167.32 16.30 16.30 167.32 16.30												
17/15/02 9.44 32.01 8/6/02 2051129 9.79 32.28 8/7/02 93510 9.16 30.94 8/7/02 163418 9.42 32.23 7/15/02 310:40 9.44 32.01 8/6/02 205133 9.79 32.28 8/7/02 93510 9.16 30.94 8/7/02 163421 9.42 32.21 7/15/02 311:00 9.44 32.01 8/6/02 205133 9.79 32.28 8/7/02 93512 0.16 30.94 8/7/02 163421 0.42 32.21 7/15/02 311:00 9.44 32.01 8/6/02 205133 9.79 32.28 8/7/02 93517 0.16 30.94 8/7/02 163422 0.42 32.21 7/15/02 311:10 9.44 32.01 8/6/02 205133 9.79 32.28 8/7/02 93517 0.16 30.94 8/7/02 163422 0.42 32.23 7/15/02 31:10:0 9.44 32.01 8/6/02 205133 9.79 32.27 8/7/02 93517 9.16 30.94 8/7/02 163422 0.42 32.23 7/15/02 31:10:0 9.44 32.01 8/6/02 205133 9.79 32.27 8/7/02 93522 9.16 30.94 8/7/02 163432<												
17/16/02.31:0:30 9.44 32.01 8/80/22.05:13.0 9.76 32.28 8/7/02.93:51:1 31.64 9/7/02.13:34:18 9.74 32.22 7/16/02.31:00 9.44 32.01 8/80/22.05:13:3 9.77 32.28 8/7/02.85:12 9.16 30.64 9/7/02.16:34:24 9.42 32.21 7/16/02.31:10 9.44 32.01 8/80/22.05:13:3 6.77 32.28 8/7/02.95:17 9.16 30.35 8/7/02.16:34:24 9.42 32.21 7/16/02.31:10 9.44 32.01 8/80/22.05:13:6 6.77 32.28 8/7/02.95:17 9.16 30.34 8/7/02.16:34:26 9.42 32.23 7/16/02.31:16 9.44 32.01 8/80/22.05:136 6.77 32.27 8/7/02.95:16 9.16 30.44 8/7/02.16:34:26 9.43 32.23 7/16/02.31:150 9.44 32.01 8/60/22.05:149 9.79 32.27 8/7/02.95:145 9.16 30.44 8/7/02.16:34:26 9.43 32.23 7/16/02.31:20 9.44 32.01 8/60/22.05:144 9.79 32.27 8/7/02.95:32.9 9.16 30.44 8/7/02						32.28						
PT/1502 9104 944 32.01 BRIDS 2051-32 9776 32.28 B7776 93.21 91.0 30.34 B7776 13.24 94.2 32.21 771502 311.00 94.4 32.01 BRIDS 205134 97.79 32.28 B7772 93.351 9.16 30.34 B7772 153.423 9.4.2 32.21 771502 311.10 94.4 32.01 BRIDS 205136 9.79 32.28 B7702 93.351 9.16 30.34 B7772 153.425 9.4.3 32.23 771502 311.40 94.4 32.01 BRIDS 205138 9.79 32.27 B7702 9.3.44 B7702 153.427 9.4.3 32.23 771502 31.21 9.44 32.01 BRIDS 205139 9.79 32.27 B7702 9.3.44 B7702 153.427 9.4.3 32.23 771502 31.24 9.44 32.00 BRIDS 205149 9.79 32.27 B7702 9.1.6 30.94 B7702 153.427 9.4.3 32.23 771502 31.22 9.44 32.	7/15/02 3:10:30											
17 1800 5 17.16 30.44 30.41 97702 153.42 22 97702 93.51 5 16 30.45 97702 153.42 94.2 32.23 77/16002 311120 9.44 32.01 96702 9573 5 9.79 32.28 87702 93.515 9.16 30.35 87702 153.42 9.42 32.23 77/1602 311120 9.44 32.01 96702 9576 32.27 87702 93.551 9.16 30.94 97702 153.425 9.42 32.23 77/1602 31120 9.44 32.01 86702 9.79 32.27 87702 9.551 9.16 30.94 97702 153.425 9.43 32.23 71/1602 312.20 9.44 32.01 86702 9.79 32.27 87702 9.16 30.94 97702 153.423 9.44 32.20 71/1602 312.20 9.44 32.00 86702 9.79 32.27 87702 9.16 30.94 87772 154.43 9.43 32.23												
THEOR 9.44 32.01 BKR02 2051;34 9.77 32.28 B/T/02 153:51 9.16 30.95 B/T/02 153:42 9.42 32.21 71/502 311:30 9.44 32.01 BKR02 2051;35 9.77 32.26 B/T/02 153:51 9.16 30.94 B/T/02 153:42 5.43 32.23 71/502 311:40 9.44 32.01 BKR02 2051;36 9.77 32.27 B/T/02 153:51 9.16 30.94 B/T/02 153:42 9.43 32.23 71/502 311:50 9.44 32.01 BKR02 2051;36 9.79 32.27 B/T/02 153:51 9.16 30.94 B/T/02 153:42 9.43 32.23 71/502 312:20 9.44 32.01 BKR02 2051;41 9.79 32.27 B/T/02 153:42 9.16 30.94 B/T/02 153:43 9.43 32.23 71/502 312:20 9.44 32.00 BKR02 2051;44 9.79 32.27 B/T/02 153:43 9.43 32.23 71/502 312:10 9.44 32.00 BKR02 2051;44 9.79 32.28 B/T/02 153:43 <td></td> <td></td> <td></td> <td></td> <td></td> <td></td> <td></td> <td></td> <td>30.94</td> <td></td> <td></td> <td></td>									30.94			
17/16/22 9/44 32.01 BH0/22 0.01 32.22 0.770 23.521 9.16 30.94 877/22 163.23 9.43 32.22 7/16/02 3114.00 9.44 32.01 BH0/22 20.23 37.7 37.7 32.27 877/02 93.5117 9.16 30.94 877/02 163.427 94.3 32.28 7/16/02 311.20 9.44 32.01 BH0/22 20.215 9.77 32.27 877/02 93.511 9.16 30.94 877/02 163.428 9.43 32.28 7/16/02 312.20 9.44 32.01 BH0/22 20.51.41 9.78 32.27 877/02 9.16 30.94 877/02 163.42 9.43 32.23 7/16/02 312.20 9.44 32.01 BH0/22 9.78 32.27 877/02 9.16 30.94 877/02 163.32 9.43 32.23 7/16/02 312.26 9.44 32.01 BH0/22 9.77 32.27 877/02 9.16 30.94 877/02 163.32 9.43 32.23				8/6/02 20:51:34								
71/16/22 91/14/20 94/4 32.00 80/02 20:11:30 97/9 32.27 87/70 29:35:17 9.16 30.95 87/70 21:63:42.29 9.42 32.23 71/16/02 311:150 9.44 32.01 80/02 20:11:30 9.79 32.26 87/702 9:35:19 9.16 30.94 87/702 16:34:29 9.43 32.23 71/16/02 311:20 9.44 32.01 80/02 20:51:41 9.79 32.27 87/702 9:35:21 9.16 30.94 87/702 16:34:32 9.42 32.23 71/16/02 312:20 9.44 32.00 86/02 20:51:41 9.79 32.27 87/702 9:35:23 9.16 30.94 87/702 16:34:33 9.43 32.23 71/16/02 312:26 9.44 32.00 86/02 20:51:44 9.79 32.28 87/702 9:35:26 9.16 30.94 87/702 16:34:34 9.43 32.23 71/16/02 313:10 9.44 32.00 86/02 20:51:44 9.79 32.28 87/702 9:35:27 9.16 30.94 87/702 16:34:37 9.43 32.23 71/16/02 313:10 9.44 32.00 86/												
ninxxxxxxxxxxxxxxxxxxxxxxxxxxxxxxxxxxx												
Trificiolog 9.44 32.01 8/6/02 20:51:39 9.79 32.28 67/70 23:55:20 9.66 30.94 8/7/10 10:34:22 9.43 32.23 7/16002 31:2:00 9.44 32.01 8/6/02 20:51:41 9.79 32.27 67/702 3:55:21 9.16 30.94 87/702 16:34:32 9.42 32.23 7/16002 31:2:00 9.44 32.00 8/6/02 20:51:43 8.79 32.27 67/702 3:55:23 9.16 30.94 87/702 16:34:33 9.43 32.23 7/1602 31:2:00 9.44 32.00 8/6/02 20:51:46 9.79 32.28 87/702 3:55:2 9.16 30.94 87/702 16:34:34 9.43 32.23 7/1602 31:3:10 9.44 32.00 8/6/02 20:51:47 9.79 32.28 87/702 3:55:27 9.16 30.94 87/702 16:34:37 9.43 32.23 7/1602 31:3:10 9.44 32.00 8/6/02 20:51:47 9.79 32.28 87/702 3:55:27 9.16 30.94 87/702 16:34:39 9.43 32.23 7/1602 31:3:10 9.44 <												
7/1602 312:10 9.44 32.01 8/02 8/02 8/02 9.45 32.27 8/070 9.352:1 9.16 30.45 8/0702 18:34:32 9.42 32.23 7/1602 312:30 9.44 32.00 8/072 05:31:43 9.78 32.27 8/070 9:35:23 9.16 30.94 8/072 18:34:33 9.43 32.23 7/1602 31:31:00 9.44 32.00 8/072 05:14:45 9.79 32.28 8/0702 9:55:24 9.16 30.94 8/072 18:34:34 9.43 32.23 7/1602 31:3:10 9.44 32.00 8/072 05:14:45 9.79 32.28 8/0702 9:35:27 9.16 30.94 8/072 18:34:35 9.43 32.23 7/1602 31:3:00 9.44 32.00 8/072 05:14:9 9.79 32.28 8/0702 9:35:29 9.16 30.94 8/072 18:34:38 9.43 32.23 7/1602 9.14 3.04 8/072 05:34:43 9.070 18:34:39 9.43 32.23 <												
71/1002 312/20 944 32.01 BR/02 20:51:42 9.75 32.27 B/702 93:522 9.16 30.95 B/702 16:34:32 9.43 32.23 71/1502 31:2:40 9.44 32.00 BR/02 20:51:44 9.75 32.27 B/702 93:52:2 9.16 30.94 B/702 16:34:33 9.43 32.23 71/1502 31:2:60 9.44 32.00 BR/02 20:51:46 9.79 32.28 B/702 93:52:5 9.16 30.94 B/702 16:34:35 9.42 32.23 71/1502 31:3:10 9.44 32.00 BR/02 20:51:46 9.79 32.28 B/702 93:52:9 9.16 30.94 B/702 16:34:35 9.43 32.23 71/1502 31:3:00 9.43 32.00 BR/02 20:51:46 9.79 32.28 B/702 93:52:9 9.16 30.94 B/702 16:34:37 9.43 32.23 71/1502 31:4:00 9.43 32.00 B/602 20:51:50 9.79 32.28 B/702 93:53:30 9.16 30.94 B/702 16:34:47 9.43 32.23 71/1502 31:4:00 9.43 32.00 B/602 20:51:50 9.79 32.28 B/702 93:53:30 9.16 30.94<												
7/1602.3:12:40 9.44 32.00 8/0702 20:51:43 9.79 32.27 8/7/02 9:55:24 9.16 30.94 8/7/02 16:34:33 9.43 32.23 7/1602.3:12:00 9.44 32.00 8/002 20:51:45 9.79 32.28 8/7/02 9:55:24 9.16 30.94 8/7/02 16:34:34 9.43 32.23 7/1502.3:13:10 9.44 32.00 8/002 20:51:46 9.79 32.28 8/7/02 9:55:27 9.16 30.94 8/7/02 16:34:36 9.43 32.23 7/1502.3:13:20 9.43 32.00 8/6/02 20:51:44 9.79 32.28 8/7/02 9:55:29 9.16 30.94 8/7/02 16:34:36 9.43 32.23 7/1502.3:13:40 9.43 32.00 8/6/02 20:51:51 9.79 32.28 8/7/02 9:53:31 9.16 30.94 8/7/02 16:34:36 9.43 32.23 7/1502.3:14:00 9.43 32.00 8/6/02 20:51:51 9.79 32.28 8/7/02 9:53:31 9.16 30.94 8/7/02 16:34:41 9.43 32.23 7/1502.3:14:10 9.43 32.00 8/6/02 20:51:51 9.79 32.28 8/7/02 9:53:33 9.16											9.43	32.23
71/502 31:2:6:0 9.44 32:01 8/802 20:5:1:4 9.76 32:2:8 8/702 9:5:5:2 9.16 30.94 8/702 10:3:3:3 9.43 32:2:3 71/502 3:1:3:0 9.44 32:00 8/602 20:5:1:4 9.79 32:28 8/702 9:5:5:2 9.16 30.94 8/702 16:3:4:35 9.42 32:23 71/502 3:1:3:0 9.44 3:2:00 8/602 20:5:1:49 9.79 32:28 8/702 9:3:28 9.16 30.94 8/702 16:3:43 9.43 32:23 71/502 3:1:5:0 9.43 3:2:00 8/602 20:5:1:5 9.79 32:28 8/702 9:5:3:2 9.16 30.94 8/702 16:3:44 9.43 32:23 71/502 3:14:10 9.43 3:2:00 8/602 20:5:15 9.79 32:28 8/702 9:5:3:3 9:16 30.94 8/702 16:3:44 9.43 32:23 71/502 3:14:20 9						32.27	8/7/02 9:35:23					
7/15/02 313:10 9.44 32.00 8/6/02 20:51:43 9.79 32.28 8/7/02 9:35:26 9.16 30.94 8/7/02 16:34:35 9.43 7/15/02 31:320 9.44 32.00 8/6/02 20:51:44 9.79 32.28 8/7/02 9:35:26 9.16 30.94 8/7/02 16:34:37 9.43 32.23 7/15/02 31:350 9.43 32.00 8/6/02 20:51:49 9.79 32.28 8/7/02 9:35:30 9.16 30.94 8/7/02 16:34:37 9.43 32.23 7/15/02 31:40 9.43 32.00 8/6/02 20:51:51 9.79 32.28 8/7/02 9:35:31 9.16 30.94 8/7/02 16:34:49 9.43 32.23 7/15/02 31:420 9.43 32.00 8/6/02 20:51:51 9.79 32.28 8/7/02 9:35:33 9.16 30.94 8/7/02 16:34:49 43 32.23 7/15/02 31:420 9.43 32.00 8/6/02 20:51:57 9.79 32.27 8/7/02 9:35:35	7/15/02 3:12:50	9.44										
7/15/02 31320 9.44 32.00 8//02 9.79 32.28 8//02 9.16 30.94 8//02 16.34:36 9.43 32.23 7/15/02 313:30 9.43 32.00 8//02 20.51:47 9.79 32.28 8//02 9.16 30.94 8//02 16.34:38 9.43 32.23 7/15/02 313:40 9.43 32.00 8//02 20.51:50 9.79 32.28 8//02 9.16 30.94 8//02 16.34:39 9.43 32.23 7/15/02 31:4:00 9.43 32.00 8//02 20.51:51 9.79 32.28 8//02 9.16 30.94 8//02 16.34:41 9.43 32.23 7/15/02 31:4:10 9.43 32.00 8//02 20:51:52 9.79 32.28 8//02 9.16 30.94 8//02 16.33:41 9.43 32.23 7/15/02 31:4:40 9.43 32.00 8//02 20:51:57 9.79 32.29 8//02 9:16 30.94 8//02 16:34:44 9.43 32.23 7/1												
7/16/02 9.43 32.00 8/6/02 20:51:44 9.79 32.28 8/7/02 9.16 30.94 8/7/02 16:33:89 9.43 32.23 7/15/02 313:50 9.43 32.00 8/6/02 20:51:50 9.79 32.28 8/7/02 9:55:31 9.16 30.94 8/7/02 16:34:39 9.43 32.23 7/15/02 31:4:10 9.43 32.00 8/6/02 20:51:51 9.79 32.28 8/7/02 9:55:31 9.16 30.94 8/7/02 16:34:41 9.43 32.23 7/15/02 31:4:10 9.43 32.00 8/6/02 20:51:57 9.79 32.28 8/7/02 9:55:35 9.16 30.94 8/7/02 16:34:44 9.43 32.23 7/15/02 31:4:40 9.43 32.00 8/6/02 20:51:57 9.79 32.27 8/7/02 9:53:35 9.16 30.94 8/7/02 16:3:44 9.43 32.24 7/15/02 31:6:0 9.43 32.00									30.94			
7/15/02 313:60 9.43 32.00 8/6/02 20:51:50 9.79 32.28 8/7/02 9:35:31 9.16 30.94 8/7/02 16:34:40 9.43 32.23 7/15/02 314:00 9.43 32.00 8/6/02 20:51:51 9.79 32.28 8/7/02 9:35:31 9.16 30.94 8/7/02 16:34:41 9.43 32.23 7/15/02 314:20 9.43 32.00 8/6/02 20:51:53 9.79 32.28 8/7/02 9:35:32 9.16 30.94 8/7/02 16:34:42 9.43 32.23 7/15/02 314:30 9.43 32.00 8/6/02 20:51:57 9.79 32.27 8/7/02 9:35:35 9.16 30.94 8/7/02 16:34:43 9.43 32.23 7/15/02 314:40 9.43 32.00 8/6/02 20:51:57 9.79 32.27 8/7/02 9:35:35 9.16 30.94 8/7/02 16:34:45 9.43 32.24 7/15/02 316:00 9.43 32.00 8/6/02 20:51:57 9.79 32.27 8/7/02 9:35:37 9.16 30.94 8/7/02 16:34:47 9.43 32.24 7/15/02 316:00 9.43 32.00 8/6/02 20:51:59 9.79 32.27 8/7/02 9:35:49 9.16												
7/15/02 314:00 9.43 32.00 8/6/02 20:51:51 9.77 32.28 8/7/02 9:53:31 9.16 30.94 8/7/02 16:34:40 9.43 32.23 7/15/02 31:4:20 9.43 32.00 8/6/02 20:51:52 9.79 32.28 8/7/02 9:53:33 9.16 30.94 8/7/02 16:34:44 9.43 32.23 7/15/02 31:4:20 9.43 32.00 8/6/02 20:51:54 9.79 32.29 8/7/02 9:53:33 9.16 30.94 8/7/02 16:34:44 9.43 32.23 7/15/02 31:4:40 9.43 32.00 8/6/02 20:51:57 9.79 32.27 8/7/02 9:53:55 9.16 30.94 8/7/02 16:34:44 9.43 32.24 7/15/02 31:5:00 9.43 32.00 8/6/02 20:51:59 9.79 32.27 8/7/02 9:53:35 9.16 30.94 8/7/02 16:34:45 9.43 32.23 7/15/02 31:5:00 9.43 32.00 8/6/02 20:51:59 9.79 32.27 8/7/02												
1/15/02 21:41:00 9:43 32:00 9/6/02 20:51:52 9:79 32:29 8/7/02 9:53:33 9:16 30.94 8/7/02 8/7/02 6:33:42 9:43 32:23 7/15/02 31:420 9:43 32:00 8/6/02 20:51:54 9:79 32:29 8/7/02 9:35:35 9:16 30.94 8/7/02 16:34:42 9:43 32:23 7/15/02 31:440 9:43 32:00 8/6/02 20:51:57 9:79 32:27 8/7/02 9:35:35 9:16 30.94 8/7/02 16:34:44 9:43 32:24 7/15/02 31:510 9:43 32:00 8/6/02 20:51:59 9:79 32:27 8/7/02 9:35:39 9:16 30.94 8/7/02 16:34:47 9:43 32:23 7/15/02 31:510 9:43 32:00 8/6/02 20:51:59 9:79 32:27 8/7/02 9:35:39 9:16 30.94 8/7/02 16:34:47 9:43 32:23 7/15/02 31:520 9:43 32:00 8/6/02 20:52:00 9:79 32:28											9.43	32.23
7/15/02 3:14:20 9.43 32.00 8/0/2 20:51:54 9.79 32.29 8/7/02 9:35:34 9.16 30.94 8/7/02 16:34:43 9.43 32.23 7/15/02 3:14:40 9.43 32.00 8/0/2 20:51:57 9.79 32.27 8/7/02 9:35:35 9.16 30.94 8/7/02 16:34:44 9.43 32.23 7/15/02 3:14:40 9.43 32.00 8/6/02 20:51:57 9.79 32.27 8/7/02 9:35:35 9.16 30.94 8/7/02 16:34:46 9.43 32.24 7/15/02 3:15:10 9.43 32.00 8/6/02 20:51:59 9.79 32.27 8/7/02 9:35:38 9.16 30.94 8/7/02 16:34:46 9.43 32.23 7/15/02 3:15:10 9.43 32.00 8/6/02 20:51:59 9.79 32.27 8/7/02 9:35:39 9.16 30.94 8/7/02 16:34:49 9.43 32.23 7/15/02 3:15:0 9.43 32.00 8/6/02 20:52:00 9.79 32.24 8/7/02 9:35:41 9.16 30.94 8/7/02 16:34:45 9.43 32.24 7/15/02 3:15:40 9.43 32.00 8/6/02 20:52:01 9.79 32.28 8/7/02 9:35:41 9.16 <td></td> <td></td> <td></td> <td>8/6/02 20:51:52</td> <td>9.79</td> <td></td> <td></td> <td></td> <td></td> <td></td> <td></td> <td></td>				8/6/02 20:51:52	9.79							
7/15/02 3:14:30 9:43 32:00 86/02 20:51:57 9:79 32:27 87/702 9:35:35 9:16 30.94 87/102 16:34:44 9:43 32:23 7/15/02 3:14:50 9:43 32:00 86/02 20:51:57 9:79 32:27 87/102 9:35:35 9:16 30.94 87/102 16:34:46 9:43 32:24 7/15/02 3:15:00 9:43 32:00 86/02 20:51:55 9:79 32:27 87/102 9:35:33 9:16 30.94 87/102 16:34:47 9:43 32:23 7/15/02 3:15:20 9:43 32:00 86/02 20:51:55 9:79 32:27 87/102 9:35:39 9:16 30.95 87/102 16:34:49 9:43 32:23 7/15/02 3:15:30 9:43 32:00 86/02 20:52:01 9:79 32:27 87/102 9:35:41 9:16 30.94 87/102 16:34:49 9:43 32:23 7/15/02 3:16:10 9:43 32:00 86/02 20:52:01 9:79 32:28 87/102												
THSU2 314:50 9.43 32.00 8/6/02 20:51:57 9.79 32.27 8/7/02 9:53:36 9.16 30.94 8/7/02 16:34:45 9.43 32.24 7/15/02 31:5:00 9.43 32.00 8/6/02 20:51:59 9.79 32.27 8/7/02 9:5:38 9.16 30.94 8/7/02 16:34:46 9.43 32.24 7/15/02 31:5:20 9.43 32.00 8/6/02 20:51:59 9.79 32.27 8/7/02 9:35:39 9.16 30.94 8/7/02 16:34:49 9.43 32.23 7/15/02 31:5:30 9.43 32.00 8/6/02 20:52:00 9.79 32.28 8/7/02 9:35:41 9.16 30.94 8/7/02 16:34:49 9.43 32.23 7/15/02 31:5:40 9.43 32.00 8/6/02 20:52:02 9.79 32.28 8/7/02 9:35:41 9.16 30.94 8/7/02 16:34:51 9.43 32.24 7/15/02 31:6:0 9.43 32.00 8/6/02 20:52:03 9.79 32.28 8/7/02												
7/15/02 3:15:00 9.43 32.00 8/6/02 20:51:58 9.79 32.27 8/7/02 9:35:37 9.16 30.94 8/7/02 16:34:47 9.43 32.23 7/15/02 3:15:10 9.43 32.00 8/6/02 20:51:59 9.79 32.27 8/7/02 9:35:39 9.16 30.94 8/7/02 16:34:47 9.43 32.23 7/15/02 3:15:30 9.43 32.00 8/6/02 20:52:00 9.79 32.27 8/7/02 9:35:40 9.16 30.94 8/7/02 16:34:49 9.43 32.23 7/15/02 3:15:30 9.43 32.00 8/6/02 20:52:01 9.80 32.28 8/7/02 9:35:41 9.16 30.94 8/7/02 16:34:51 9.43 32.24 7/15/02 3:15:50 9.43 32.00 8/6/02 20:52:02 9.79 32.28 8/7/02 9:35:42 9.16 30.94 8/7/02 16:34:51 9.43 32.24 7/15/02 3:16:10 9.43 32.00 8/6/02 20:52:03 9.79 32.28 8/7/02 9:35:43 9.16 30.93 8/7/02 16:34:55 9.43 32.23 7/15/02 3:16:20 9.43 32.00 8/6/02 20:52:05 9.79 32.28 8/7/02 9:35:45 9.16<							8/7/02 9:35:36	9.16	30.94			
7/15/02 315:10 9.43 32.00 8/0/02 20:11:15 0.10:10 9.16 30.94 8/7/02 16:34:48 9.43 32.23 7/15/02 315:30 9.43 32.00 8/6/02 20:55:20 9.79 32.28 8/7/02 9:35:39 9.16 30.94 8/7/02 16:34:49 9.43 32.23 7/15/02 315:50 9.43 32.00 8/6/02 20:52:01 9.80 32.28 8/7/02 9:35:42 9.16 30.94 8/7/02 16:34:50 9.43 32.24 7/15/02 315:50 9.43 32.00 8/6/02 0:52:02 9.79 32.28 8/7/02 9:35:42 9.16 30.94 8/7/02 16:34:52 9.43 32.23 7/15/02 31:61:0 9.43 32.00 8/6/02 20:52:05 9.79 32.28 8/7/02 9:35:45 9.16 30.93 8/7/02 16:34:53 9.43 32.23 7/15/02 31:6:20 9.43 32.00 8/6/02 20:52:05 9.79 32.28 8/7/02 9:35:45 9.16 30.93												
7/16/02 315:20 9.43 32.00 8/6/02 20:52:00 9.79 32.27 8/7/02 9:35:40 9.16 30.94 8/7/02 16:34:49 9.43 32.23 7/15/02 31:5:0 9.43 32.00 8/6/02 20:52:02 9.79 32.28 8/7/02 9:35:41 9.16 30.94 8/7/02 16:34:50 9.43 32.24 7/15/02 31:5:0 9.43 32.00 8/6/02 20:52:02 9.79 32.28 8/7/02 9:35:42 9.16 30.94 8/7/02 16:34:51 9.43 32.24 7/15/02 31:6:10 9.43 32.00 8/6/02 20:52:05 9.79 32.28 8/7/02 9:35:42 9.16 30.94 8/7/02 16:34:51 9.43 32.23 7/15/02 31:6:10 9.43 32.00 8/6/02 20:52:05 9.79 32.28 8/7/02 9:35:45 9.16 30.93 8/7/02 16:34:55 9.43 32.23 7/15/02 31:6:20 9.43 32.00 8/6/02 20:52:05 9.79 32.28 8/7/02 9:35:45 9.16 30.93 8/7/02 16:34:55 9.43 32.23 7/15/02 31:6:50 9.43 32.20 8/6/02 20:52:07 9.80 32.28 8/7/02 9:35:45 9.16 <td></td> <td></td> <td></td> <td></td> <td></td> <td></td> <td></td> <td></td> <td></td> <td></td> <td></td> <td></td>												
7/15/02 315/0 9.43 32.00 8/6/02 20:52:01 9.80 32.28 8/7/02 9:16 30.93 8/7/02 16:34:50 9.43 32.24 7/15/02 315:50 9.43 32.00 8/6/02 20:52:02 9.79 32.28 8/7/02 9:16 30.94 8/7/02 16:34:51 9.43 32.24 7/15/02 316:00 9.43 32.00 8/6/02 20:52:02 9.79 32.28 8/7/02 9:16 30.94 8/7/02 16:34:51 9.43 32.23 7/15/02 316:10 9.43 32.00 8/6/02 20:52:05 9.79 32.28 8/7/02 9:35:44 9.16 30.93 8/7/02 16:34:55 9.43 32.23 7/15/02 316:30 9.43 32.00 8/6/02 20:52:05 9.79 32.28 8/7/02 9:16 30.93 8/7/02 16:34:55 9.43 32.23 7/15/02 316:40 9.43 32.00 8/6/02 20:52:07 9.80 32.28 8/7/02 9:35:47 9.16 30.93 8/7/02 16											9.43	32.23
7/15/02 3:16:00 9.43 32.00 8/6/02 20:52:05 9.79 32.28 8/7/02 9:35:43 9.16 30.93 8/7/02 16:34:52 9.43 32.23 7/15/02 3:16:10 9.43 32.00 8/6/02 20:52:04 9.79 32.28 8/7/02 9:35:43 9.16 30.93 8/7/02 16:34:53 9.43 32.23 7/15/02 3:16:20 9.43 32.00 8/6/02 20:52:05 9.79 32.28 8/7/02 9:35:45 9.16 30.93 8/7/02 16:34:55 9.43 32.23 7/15/02 3:16:20 9.43 32.00 8/6/02 20:52:06 9.80 32.28 8/7/02 9:35:45 9.16 30.93 8/7/02 16:34:56 9.43 32.23 7/15/02 3:16:50 9.43 32.00 8/6/02 20:52:07 9.80 32.28 8/7/02 9:35:46 9.16 30.94 8/7/02 16:34:56 9.43 32.24 7/15/02 3:17:10 9.43 32.00 8/6/02 20:52:09 9.80 32.29 8/7/02 9:35:49 9.16 30.93 8/7/02 16:34:57 9.43 32.24 7/15/02 3:17:10 9.43 32.00 8/6/02 20:52:10 9.80 32.28 8/7/02 9:35:49 9.16<				8/6/02 20:52:01	9.80	32.28						
7/15/02 3161/02 94.3 32.00 8/6/02 05.21.05 9.79 32.28 8/7/02 935.44 9.16 30.93 8/7/02 16:34:55 9.43 32.23 7/15/02 316:10 9.43 32.00 8/6/02 20:52:05 9.79 32.28 8/7/02 935:44 9.16 30.93 8/7/02 16:34:55 9.43 32.23 7/15/02 316:30 9.43 32.00 8/6/02 20:52:06 9.80 32.28 8/7/02 935:44 9.16 30.93 8/7/02 16:34:55 9.43 32.23 7/15/02 316:40 9.43 32.00 8/6/02 20:52:06 9.80 32.28 8/7/02 9:35:47 9.16 30.93 8/7/02 16:34:55 9.43 32.24 7/15/02 317:10 9.43 32.00 8/6/02 20:52:09 9.80 32.29 8/7/02 9:35:48 9.16 30.93 8/7/02 16:34:55 9.43 32.24 7/15/02 317:10 9.42 32.00 8/6/02 20:52:10 9.80 32.28 8/7/02 <												
7/15/02 3:16:20 9.43 32.00 8/6/02 20:52:05 9.79 32.28 8/7/02 9:35:45 9.16 30.93 8/7/02 16:34:54 9.43 32.23 7/15/02 3:16:30 9.43 32.00 8/6/02 20:52:06 9.80 32.28 8/7/02 9:35:45 9.16 30.93 8/7/02 16:34:55 9.43 32.23 7/15/02 3:16:40 9.43 32.00 8/6/02 20:52:07 9.80 32.28 8/7/02 9:35:47 9.16 30.93 8/7/02 16:34:55 9.43 32.24 7/15/02 3:16:50 9.43 32.00 8/6/02 20:52:07 9.80 32.29 8/7/02 9:35:47 9.16 30.94 8/7/02 16:34:57 9.43 32.23 7/15/02 3:17:00 9.43 32.00 8/6/02 20:52:09 9.80 32.29 8/7/02 9:35:49 9.16 30.93 8/7/02 16:34:58 9.43 32.24 7/15/02 3:17:10 9.42 32.00 8/6/02 20:52:10 9.80 32.28 8/7/02 9:35:51 9.16 30.93 8/7/02 16:35:01 9.43 32.24 7/15/02 3:17:10 9.42 32.00 8/6/02 20:52:12 9.80 32.28 8/7/02 9:35:51 9.16<												
7/15/02 3:16:30 9.43 32.00 8/6/02 20:52:06 9.80 32.28 8/7/02 9:35:46 9.16 30.93 8/7/02 16:34:55 9.43 32.23 7/15/02 3:16:40 9.43 32.00 8/6/02 20:52:07 9.80 32.29 8/7/02 9:35:47 9.16 30.94 8/7/02 16:34:55 9.43 32.24 7/15/02 3:16:50 9.43 32.00 8/6/02 20:52:09 9.80 32.28 8/7/02 9:35:47 9.16 30.94 8/7/02 16:34:57 9.43 32.23 7/15/02 3:17:00 9.43 32.00 8/6/02 20:52:09 9.80 32.28 8/7/02 9:35:48 9.16 30.93 8/7/02 16:34:57 9.43 32.24 7/15/02 3:17:10 9.42 32.00 8/6/02 20:52:10 9.80 32.28 8/7/02 9:35:50 9.16 30.93 8/7/02 16:34:59 9.43 32.24 7/15/02 3:17:20 9.42 32.00 8/6/02 20:52:11 9.80 32.28 8/7/02 9:35:54 9.16 30.94 8/7/02 16:35:01 9.43 32.24 7/15/02 3:17:30 9.42 32.00 8/6/02 20:52:12 9.80 32.28 8/7/02 9:35:54 9.16<									30.93			
7/15/02 3:16:40 9.43 32.00 8/6/02 20:52:07 9.60 32.29 8/7/02 9:35:47 9.16 30.94 8/7/02 16:34:55 9.43 32.24 7/15/02 3:16:50 9.43 32.00 8/6/02 20:52:08 9.60 32.28 8/7/02 9:35:48 9.16 30.94 8/7/02 16:34:57 9.43 32.28 7/15/02 3:17:00 9.43 32.00 8/6/02 20:52:09 9.80 32.29 8/7/02 9:35:49 9.16 30.94 8/7/02 16:34:57 9.43 32.24 7/15/02 3:17:10 9.42 32.00 8/6/02 20:52:10 9.80 32.28 8/7/02 9:35:50 9.16 30.93 8/7/02 16:34:59 9.43 32.24 7/15/02 3:17:20 9.42 32.00 8/6/02 20:52:11 9.80 32.28 8/7/02 9:35:51 9.16 30.94 8/7/02 16:35:00 9.43 32.24 7/15/02 3:17:30 9.42 32.00 8/6/02 20:52:12 9.80 32.28 8/7/02 9:35:54 9.16 30.94 8/7/02 16:35:01 9.43 32.24 7/15/02 3:17:40 9.42 32.00 8/6/02 20:52:13 9.80 32.27 8/7/02 9:35:54 9.16<		9,43	32.00	8/6/02 20:52:06	9.80	32.28						
7/15/02 3:17:00 9.43 32.00 8/6/02 20:52:10 9.80 32.29 8/7/02 9:35:49 9.16 30.93 8/7/02 16:34:58 9.43 32.24 7/15/02 3:17:10 9.42 32.00 8/6/02 20:52:10 9.80 32.28 8/7/02 9:35:50 9.16 30.93 8/7/02 16:34:59 9.43 32.24 7/15/02 3:17:20 9.42 32.00 8/6/02 20:52:11 9.80 32.28 8/7/02 9:35:51 9.16 30.93 8/7/02 16:35:00 9.43 32.24 7/15/02 3:17:20 9.42 32.00 8/6/02 20:52:11 9.80 32.28 8/7/02 9:35:54 9.16 30.94 8/7/02 16:35:01 9.43 32.24 7/15/02 3:17:30 9.42 32.00 8/6/02 20:52:12 9.80 32.28 8/7/02 9:35:54 9.16 30.94 8/7/02 16:35:01 9.43 32.24 7/15/02 3:17:40 9.42 32.00 8/6/02 20:52:13 9.80 32.27 8/7/02 9:35:54 9.16 30.94 8/7/02 16:35:03 9.43 32.24 7/15/02 3:17:50 9.42 32.00 8/6/02 20:52:14 9.80 32.29 8/7/02 9:35:55 9.16<	7/15/02 3:16:40											
7/15/02 3:17:10 9.42 32.00 8/6/02 20:52:10 9.80 32.28 8/7/02 9:35:50 9.16 30.93 8/7/02 16:34:59 9.43 32.24 7/15/02 3:17:20 9.42 32.00 8/6/02 20:52:11 9.80 32.28 8/7/02 9:35:51 9.16 30.93 8/7/02 16:34:59 9.43 32.24 7/15/02 3:17:20 9.42 32.00 8/6/02 20:52:12 9.80 32.28 8/7/02 9:35:54 9.16 30.94 8/7/02 16:35:01 9.43 32.24 7/15/02 3:17:30 9.42 32.00 8/6/02 20:52:12 9.80 32.28 8/7/02 9:35:54 9.16 30.94 8/7/02 16:35:01 9.43 32.24 7/15/02 3:17:40 9.42 32.00 8/6/02 20:52:13 9.80 32.27 8/7/02 9:35:54 9.16 30.94 8/7/02 16:35:03 9.43 32.24 7/15/02 3:17:50 9.42 32.00 8/6/02 20:52:14 9.80 32.29 8/7/02 9:35:55 9.16 30.94 8/7/02 16:35:03 9.43 32.24 7/15/02 3:18:10 9.42 32.00 8/6/02 20:52:15 9.79 32.28 8/7/02 9:35:56 9.16<												
7/15/02 317:20 9.42 32.00 8/6/02 20:52:11 9.80 32.28 8/7/02 9:16 30.94 8/7/02 16:35:00 9.43 32.24 7/15/02 3:17:30 9.42 32.00 8/6/02 20:52:12 9.80 32.28 8/7/02 9:35:54 9.16 30.94 8/7/02 16:35:01 9.43 32.24 7/15/02 3:17:40 9.42 32.00 8/6/02 20:52:13 9.80 32.27 8/7/02 9:35:54 9.16 30.94 8/7/02 16:35:01 9.43 32.24 7/15/02 3:17:40 9.42 32.00 8/6/02 20:52:13 9.80 32.27 8/7/02 9:35:55 9.16 30.94 8/7/02 16:35:03 9.43 32.24 7/15/02 3:17:50 9.42 32.00 8/6/02 20:52:15 9.79 32.28 8/7/02 9:35:56 9.16 30.94 8/7/02 16:35:04 9.44 32.24 7/15/02 3:18:10 9.42						32.28	6/7/02 9:35:50	9.16	30.93	8/7/02 16:34:59		
7/15/02 3:17:30 9.42 32.00 8/6/02 20:52:12 9.80 32.28 8/7/02 9:35:54 9.16 30.94 8/7/02 16:35:01 9.43 52.24 7/15/02 3:17:40 9.42 32.00 8/6/02 20:52:13 9.80 32.27 8/7/02 9:35:54 9.16 30.94 8/7/02 16:35:02 9.44 32.24 7/15/02 3:17:40 9.42 32.00 8/6/02 20:52:14 9.80 32.29 8/7/02 9:35:55 9.16 30.94 8/7/02 16:35:03 9.43 32.24 7/15/02 3:17:50 9.42 32.00 8/6/02 20:52:15 9.79 32.28 8/7/02 9:35:56 9.16 30.94 8/7/02 16:35:04 9.44 32.24 7/15/02 3:18:10 9.42 32.00 8/6/02 20:52:15 9.79 32.28 8/7/02 9:35:56 9.16 30.94 8/7/02 16:35:04 9.44 32.24 7/15/02 3:18:10 9.42 32.00 8/6/02 20:52:15 9.79 32.29 8/7/02 9:35:56 9.16 30.94 8/7/02 16:35:05 9.44 32.24 7/15/02 3:18:10 9.42		9.42	32.00	8/6/02 20:52:11								
7/15/02 3:17:40 9.42 32.00 8/6/02 20:52:15 9.79 32.28 8/7/02 9:35:55 9.16 30.94 8/7/02 16:35:03 9.43 32.24 7/15/02 3:18:00 9.42 32.00 8/6/02 20:52:15 9.79 32.28 8/7/02 9:35:56 9.16 30.94 8/7/02 16:35:04 9.44 32.24 7/15/02 3:18:10 9.42 32.00 8/6/02 20:52:16 9.80 32.29 8/7/02 9:35:56 9.16 30.94 8/7/02 16:35:05 9.44 32.24	7/15/02 3:17:30											
7/15/02 3:18:00 9.42 32.00 8/6/02 20:52:15 9.79 32:28 8/7/02 9:35:56 9.16 30.94 8/7/02 16:35:04 9.44 32:24 7/15/02 3:18:10 9.42 32.00 8/6/02 20:52:16 9.80 32:29 8/7/02 9:35:56 9.16 30.94 8/7/02 16:35:05 9.44 32:24												
7/15/02 3:18:10 9.42 32.00 8/6/02 20:52:16 9.80 32.29 8/7/02 9:35:56 9.16 30.94 8/7/02 16:35:05 9.44 32:24					9.79	32.28	8/7/02 9:35:56	9,16	30.94			
7/15/02 3:18:20 9.42 32.00 8/6/02 20:52:17 9.80 32.29 8/1/02 9:35:57 9.16 30.95 6/1/02 10:35:06 9.44 52.24	7/15/02 3:18:10	9.42	32.00									
	7/15/02 3:18:20	9.42	32.00	8/6/02 20:52:17	8.90	32.29	01102 9:33:57	5.10	0,00	5///02 10:00:00	0.44	

i

1

	0	
Date & Time mw24a mw24b Date mw24a mw24b Date mw 24a mw 24b	Date mw	24a mw 24b
7/15/03 318:30 9.42 32.00 8/6/02 20:52:18 9.80 32.29 8/7/02 9:35:58 9.16 30.94 8/7/02 1		9.43 32.25
7/15/02 3:18:40 9.42 31.99 8/6/02 20:52:19 9.80 32.28 8/7/02 9:35:59 9.15 30.93 8//02 1		9.44 32.24 9.44 32.24
//15/02 3:18:50 9:42 32:00 0/02 20:32:20 3:15 02:20 0/02 0:32:00 0/00 0/00 0/00 0/00 0/00 0/00 0/00		9.44 32.25
(115/02 3; 19:00 5:42 32:00 5:00 5:00 5:00 0:00 0:00 0:00 0:00		9.44 32.24
7/15/02 3:19:20 9.42 31.99 8/6/02 20:52:23 9.80 32.28 8/7/02 9:36:03 9.15 30.94 8/7/02 1		9.44 32.25
7/15/02 3:19:30 9.42 31.99 8/6/02 20:52:24 9.80 32.27 8/7/02 9:36:04 9.16 30.94 8/7/02 1		9.44 32.24 9.45 32.24
(/15/02 3:19:40 9:42 31:55 00/02 20:52 20 5:00 02:20 0:00 02:00 0:00:00 0:00		9.45 32.24 9.45 32.24
		9.44 32.25
7/15/02 3:20:10 9.42 31.99 8/6/02 20:52:28 9.80 32.30 8/7/02 9:36:08 9.16 30.94 8/7/02 1		9.45 32.24
7/15/02 3:20:20 9.42 31.99 8/6/02 20:52:29 9.80 32.29 8/7/02 9:36:09 9.16 30.93 8/7/02 9:36:04 9.16 30.94 9.16 30.94 9.16 30.94 9.16 30.94 9.16 9.16 9.16 9.16 9.16 9.16 9.16 9.16		9,44 32.24 9.45 32.24
7/15/02 3:20:30 9,42 31.39 7/02 20:00:00 00 00 00 00 00 00:00 0120 012		9.45 32.25
7/15/02 3:20:40 9.42 31.99 8/6/02 20:52:31 9.80 32.28 8/7/02 9:36:11 9.15 30.94 8/7/02 7/15/02 3:20:50 9.42 31.99 8/6/02 20:52:32 9.80 32.30 8/7/02 9:36:12 9.15 30.94 8/7/02 9/15/02 9:36:12 9.15 30.94 8/7/02 9/15/02		9.44 32.24
7/15/02 3:21:00 9.41 31.99 8/6/02 20:52:33 9.80 32.29 8/7/02 9:36:13 9.16 30.93 8/7/02		9.45 32.25
7/15/02 3:21:10 9.41 31.99 8/6/02 20:52:36 9.80 32.30 8/7/02 9:36:14 9.16 30.93 8/7/02		9.45 32.24 9.44 32.25
7/15/02 3:21:20 9:41 31:59 0/0/22 20:02:07 0:00 20:00 0:00 0:00 0:20:00 0:00		9.45 32.24
		9.44 32.24
7/15/02 3:21:50 9:41 31.99 8/6/02 20:52:38 9:80 32.28 8/7/02 9:36:18 9:15 30.93 8/7/02		9.45 32.25
7/15/02 3:22:00 9.41 31.99 8/6/02 20:52:39 9.80 32.29 8/7/02 9:36:19 9.15 30.94 8/7/02 1		9.45 32.25 9.45 32.25
7/15/02 3:22:10 9:41 31:59 0/0/02 20:02:40 0:00 02:20 07/02 0:22:01 0:15 30.93 8/7/02		9,45 32.23
7/15/02 5.22.20 5.41 51.55 61.62 20 20 10 0.00 20 20 00 9/7/02 0.26.02 9.15 30.93 8/7/02 1		9.45 32.25
7/15/02 3:22:30 9.41 31,99 8/6/02 20:52:43 9.80 32:30 8/7/02 9:36:23 9.16 30.91 8/7/02 1		9.45 32.24
7/15/02 3:22:50 9.41 31.99 8/6/02 20:52:44 9.60 32:29 8/7/02 9:36:24 9.16 30.93 8/7/02 9:36:24 9.16 30.93		9.45 32.25 9.45 32.24
7/15/02 3:23:00 9.41 31:59 Biolog 20:52:40 8:00 02:20 0.15 0.00 03 PZ/02		9.45 32.24
7/15/02 3:23:10 9:41 31:59 00/02 20:52:10 0:00 00 00 00 00 00:02 0:52:00 0:00 00 00:00 00		9.45 32.24
7/15/02 3:23:30 9.41 31.99 8/6/02 20:52:48 9.80 32:30 8/7/02 9:36:28 9.15 30.93 8/7/02		9.45 32.25
7/15/02 3:23:40 9.41 31.99 8/6/02 20:52:49 9.80 32.28 8/7/02 9:36:29 9.15 30.93 8/7/02		9.45 32.25 9.45 32.26
//15/02 3:23:50 9:41 51:55 50 50 50 50 50 50 50 50 50 50 50 50 5		9.45 32.25
//15/02 3:24:00 9:41 31:59 0/002 20:52 10 0:00 00 00 07/02 0:26:32 0:16 30 P1 8/7/02 0:		9.45 32.26
7/15/02 3:24:20 9.41 31,99 8/6/02 20:52:53 9.80 32.29 8/7/02 9:36:34 9.16 30.93 8/7/02		9.45 32.25
7/15/02 3:24:30 9.41 31.99 8/6/02 20:52:54 9.80 32.29 8/7/02 9:36:35 9.15 30.93 8/7/02		9.45 32.25 9.45 32.25
7/15/02 3(24:40 9:41 31:55 0)(002 20:52 5:55 0.20 0) 0 00 00 00 00 00 0 0 0 0 0 0 0 0 0		9.45 32.25
7/16/02 3:24:50 9:41 31:39 0.00/02 20:52:50 0.00 02:20 0.00 02:20 0.00 02:00 00 00 00 00 00 00 00 00 00 00 00 00		9.45 32.26
7/15/02 3:25:10 9.41 31.99 8/6/02 20:52:58 9.81 32.29 8/7/02 9:36:38 9.15 30.93 8/7/02		9.45 32.25
7/15/02 3:25:20 9.41 31.99 8/6/02 20:52:59 9.80 32.29 8/7/02 9:36:39 9.15 30.93 8/7/02		9.45 32.26 9.45 32.25
7/15/02 3:25:30 9:40 31:59 0:0002 00 ct 0 4 0.20 00 20 0:004 0 45 30 93 87/02		9,45 32.26
		9,46 32.26
7/15/02 3:26:00 9.40 31.98 8/6/02 20:53:03 9.81 32:29 8/7/02 9:36:43 9.16 30.93 8/7/02		9.46 32.26
7/15/02 3:26:10 9.40 31.98 8/6/02 20:53:04 9.80 32:30 8/7/02 9:36:44 9.15 30.93 8/7/02		9.45 32.26 9.45 32.26
7/15/02 3:26:20 3:40 31:50 0/02 2:35:50 0:50 0:50 0:50 0:50 0:50 0:50 0:5		9.45 32.25
		9.45 32.26
7/15/02 3:26:50 9.40 31.99 8/6/02 20:53:08 9.80 32.30 8/7/02 9:36:48 9.15 30.93 8/7/02		9.45 32.26
3/15/02 3.2/100 3.40 31.00 0100 0100 0 0 0 0 0 0 0 0 0 0 0 0 0		9.46 32.26 9.45 32.26
(715/02/3:27:10 9:40 31:35 0/0/02/20:00:10 0:07 0:00 0:07 0:00 0:07 0:07 0:		9.45 32.26
7/15/02 3:27:30 9:40 31.98 8/6/02 20:53:12 9:81 32.29 8/7/02 9:36:52 9:15 30:93 8/7/02	16:36:01	9.46 32.27
7/15/02 3:27:40 9.40 31.98 8/6/02 20:53:15 9.81 32.31 8/7/02 9:36:53 9.15 30.93 8/7/02		9.46 32.26
7/10/02 3.21.30 3.40 C1.00 SIGUE C0 10 0.01 0.01 P/7/02 0.30/EE D 1E 30.02 P/7/02		9.46 32.26 9.46 32.27
		9,46 32.26
7/15/02 3:98:20 9.40 31.98 8/6/02 20:53:17 9.81 32.30 8/7/02 9:36:57 9.15 30.91 8/7/02		9,46 32.26
7/15/02 3:28:30 9.40 31.98 8/6/02 20:53:18 9.81 32.29 8/7/02 9:36:58 9.15 30.91 8/7/02		9.46 32.27
// 15/02 5.20.40 5.40 51.55 51.50 20.57 00 0.01 20.00 BIZ/02 0.27.00 0.45 20.03 BIZ/02		9.46 32.27 9.46 32.26
		9,46 32.26
7/15/02 3:25:00 9:40 31.98 8/6/02 20:53:22 9.81 32:30 8/7/02 9:37:02 9:15 30.91 8/7/02		9.46 32.26
7/15/02 3:29:20 9.40 31.98 8/6/02 20:53:23 9.81 32.30 8/7/02 9:37:03 9.15 30.93 8/7/02		9.46 32.26 9.46 32.28
		9.46 32.28 9.46 32.27
		9.46 32.27
7/15/02 3:30:00 9:39 31.98 8/6/02 20:53:27 9:81 32:30 8/7/02 9:37:07 9:15 30.93 8/7/02		9.46 32.27
7/15/02 3:30:10 9.39 31.98 8/6/02 20:53:28 9.81 32.30 8/7/02 9:37:08 9.15 30.93 8/7/02		9.46 32.26 9.46 32.27
		9.46 32.26
	16:36:20	9.46 32.26
7/15/02 3:30:50 9.39 31.98 8/6/02 20:53:32 9.81 32:30 8/7/02 9:37:13 9.15 30.94 8/7/02		9.46 32.28
7/15/02 3:31:00 9.39 31.98 8/6/02 20:53:33 9.81 32.31 8/7/02 9:37:14 9.16 30.91 8/7/02		9.46 32.26 9.46 32.27
(15/02 3.51.10 2.30 G1/00 D1/02 25 20 25 0 D1 20 04 9/2/02 0.27.45 0 45 20 02 BZ/02		9.46 32.27
	16:36:25	9.46 32.27
7/15/02 3:31:40 9.39 31.98 8/6/02 20:53:37 9.81 32.30 8/7/02 9:37:17 9.15 30.94 8/7/02		9.46 32.26
7/15/02 3:31:50 9.39 31.98 8/6/02 20:53:38 9.81 32.31 8/7/02 9:37:18 9.15 30.93 8/7/02		9.46 32.26 9.46 32.26
7/15/02 3:32:00 9.39 31.98 8/6/02 20:53:39 9.81 32.30 8/7/02 9:37:19 9.15 30.93 8/7/02	10.00169	

1

CRDT #23 Raw Data			Recovery #23 Raw Data			CRDT #24 Raw Data			Recovery #24 Raw Data		
Date & Time my	w24a m	1w24b	Date	mw24a	mw24b	Date	mw 24a	mw 24b	Date	mw 24a	mw 24b
7/15/02 3:32:10	9.39	31,98	8/6/02 20:53:40	9,81	32.31	8/7/02 9:37:20	9.15	30.94	8/7/02 16:36:30	9.46	32.27
7/15/02 3:32:20	9.39	31.98	8/6/02 20:53:41	9.81	32.31	8/7/02 9:37:21	9.15	30.93	8/7/02 16:36:31	9.46	32.27
7/15/02 3:32:30	9.39	31.98	8/6/02 20:53:42	9.81	32.32	8/7/02 9:37:22	9.15	30.93	8/7/02 16:36:31 8/7/02 16:36:32	9.47 9.46	32.28 32.27
7/15/02 3:32:40	9.39	31,98	8/6/02 20:53:43	9.81	32.31	8/7/02 9:37:23 8/7/02 9:37:24	9.15 9.15	30.91 30.93	8/7/02 16:36:33	9.46	32.27
7/15/02 3:32:50	9.39	31.98	8/6/02 20:53:44	9.81 9.81	32.31 32.31	8/7/02 9:37:25	9.15	30.93	8/7/02 16:36:34	9.46	32.27
7/15/02 3:33:00	9.39	31.98 31.98	8/6/02 20:53:45 8/6/02 20:53:46	9.81	32.31	8/7/02 9:37:26	9.15	30,93	8/7/02 16:36:35	9,46	32.26
7/15/02 3:33:10 7/15/02 3:33:20	9.39 9,39	31.98	8/6/02 20:53:47	9.81	32.31	8/7/02 9:37:27	9.15	30.93	8/7/02 16:36:36	9.46	32.26
7/15/02 3:33:30	9.39	31.98	8/6/02 20:53:48	9.81	32.31	8/7/02 9:37:28	9.15	30.91	8/7/02 16:36:37	9.46	32.27
7/15/02 3:33:40	9.39	31.98	8/6/02 20:53:49	9.81	32.31	8/7/02 9:37:29	9.15	30.93	8/7/02 16:36:38	9.46	32.26
7/15/02 3:33:50	9.39	31.98	8/6/02 20:53:50	9.81	32.32	8/7/02 9:37:30	9.15	30.93	8/7/02 16:36:39	9.46	32.27 32.26
7/15/02 3:34:00	9.39	31,98	8/6/02 20:53:51	9.81	32.30	8/7/02 9:37:31	9.15 9.15	30.94 30.93	6/7/02 16:36:40 8/7/02 16:36:41	9.47 9.47	32.26
7/15/02 3:34:10	9,39	31.98	8/6/02 20:53:54	9.81	32.31 32.31	8/7/02 9:37:32 8/7/02 9:37:33	9,15	30.93	8/7/02 16:36:42	9.47	32.26
7/15/02 3:34:20	9.39 9.39	31.98 31.98	8/6/02 20:53:54 8/6/02 20:53:55	9.81 9.81	32.31	8/7/02 9:37:34	9,15	30.93	8/7/02 16:36:43	9.46	32.28
7/15/02 3:34:30 7/15/02 3:34:40	9.39	31.98	8/6/02 20:53:56	9.81	32.31	8/7/02 9:37:35	9.15	30.93	8/7/02 16:36:44	9.47	32.26
7/15/02 3:34:50	9,39	31.98	8/6/02 20:53:56	9.81	32.31	8/7/02 9:37:36	9,15	30.93	8/7/02 16:36:45	9.46	32.27
7/15/02 3:35:00	9.39	31.98	8/6/02 20:53:57	9.81	32.30	8/7/02 9:37:37	9,15	30.93	8/7/02 16:36:46	9.47	32.28
7/15/02 3:35:10	9,39	31.98	8/6/02 20:53:58	9.61	32.31	8/7/02 9:37:38	9.15	30.93	8/7/02 16:36:47 8/7/02 16:36:48	9.46 9.47	32.27 32.28
7/15/02 3:35:20	9.39	31.98	8/6/02 20:53:59	9.81	32.30	8/7/02 9:37:39 8/7/02 9:37:40	9.15 9.15	30.93 30.93	8/7/02 16:36:49	9.46	32.20
7/15/02 3:35:30	9.38	31.98	8/6/02 20:54:00	9.81 9.81	32.31 32.31	8/7/02 9:37:41	9.15	30.93	B/7/02 16:36:50	9.47	32.27
7/15/02 3:35:40	9.38 9.39	31.98 31.98	8/6/02 20:54:01 8/6/02 20:54:02	9,81	32.32	8/7/02 9:37:42	9,15	30.93	B/7/02 16:36:51	9.47	32.28
7/15/02 3:35:50 7/15/02 3:36:00	9.39	31.98	8/6/02 20:54:03	9,82	32.31	8/7/02 9:37:43	9.15	30.93	8/7/02 16:36:52	9.47	32.28
7/15/02 3:36:10	9.39	31.98	8/6/02 20:54:04	9.81	32.31	8/7/02 9:37:44	9.15	30.91	8/7/02 16:36:53	9.47	32.28
7/15/02 3:36:20	9.39	31.98	8/6/02 20:54:05	9.82	32.31	8/7/02 9:37:45	9.15	30.93	8/7/02 16:36:54	9.47	32.27
7/15/02 3:36:30	9.39	31.98	8/6/02 20:54:06	9.82	32.31	8/7/02 9:37:46	9,15	30.93	8/7/02 16:36:55	9,47	32.28
7/15/02 3:36:40	9.39	31.98	8/6/02 20:54:07	9.82	32.30	8/7/02 9:37:47	9.15	30.93	8/7/02 16:36:56 8/7/02 16:36:57	9.47 9.47	32.27 32.27
7/15/02 3:36:50	9.39	31.98	8/6/02 20:54:08	9.82	32.31 32.30	8/7/02 9:37:48 8/7/02 9:37:51	9.15 9.15	30.93 30.93	8/7/02 16:36:58	9.47	32.27
7/15/02 3:37:00	9.38	31.97	8/6/02 20:54:09 8/6/02 20:54:10	9.82 9.82	32.30	8/7/02 9:37:51	9.15	30.93	8/7/02 16:36:59	9.47	32.28
7/15/02 3:37:10	9.38 9.38	31.98 31.97	8/6/02 20:54:11	9,81	32.30	8/7/02 9:37:52	9.15	30.93	8/7/02 16:37:00	9.47	32.28
7/15/02 3:37:20 7/15/02 3:37:30	9.38	31.97	8/6/02 20:54:12	9.82	32.30	8/7/02 9:37:53	9.15	30.94	8/7/02 16:37:01	9,47	32.28
7/15/02 3:37:40	9,38	31.98	8/6/02 20:54:13	9.82	32.31	8/7/02 9:37:53	9.15	30.94	8/7/02 16:37:02	9.47	32.28
7/15/02 3:37:50	9.38	31.97	8/6/02 20:54:14	9,81	32.30	8/7/02 9:37:54	9,15	30.93	8/7/02 16:37:03	9.47	32.28
7/15/02 3:38:00	9.38	31.97	8/6/02 20:54:15	9.82	32.31	8/7/02 9:37:55	9.15	30.93	8/7/02 16:37:04	9.47	32.28 32.27
7/15/02 3:38:10	9.38	31.97	8/6/02 20:54:16	9.82	32.30	8/7/02 9:37:56	9.15 9.15	30.93 30.93	8/7/02 16:37:05 8/7/02 16:37:08	9.47 9.47	32.28
7/15/02 3:38:20	9.38	31.97	8/6/02 20:54:17 8/6/02 20:54:18	9.82 9.82	32.31 32.30	6/7/02 9:37:57 8/7/02 9:37:58	9.15	30.93	8/7/02 16:37:08	9.47	32,29
7/15/02 3:38:30	9,38 9,38	31.97 31.97	8/6/02 20:54:19	9.82	32.30	8/7/02 9:37:59	9.15	30.93	8/7/02 16:37:09	9.47	32.28
7/15/02 3:38:40 7/15/02 3:38:50	9.38	31.98	8/6/02 20:54:20	9.82	32.31	8/7/02 9:38:00	9.15	30.93	8/7/02 16:37:10	9.47	32.28
7/15/02 3:39:00	9.38	31.97	8/6/02 20:54:21	9.82	32.31	8/7/02 9:38:01	9,15	30.93	8/7/02 16:37:10	9.47	32.29
7/15/02 3:39:10	9.38	31.97	8/6/02 20:54:22	9.82	32,31	8/7/02 9:38:02	9.15	30.93	8/7/02 16:37:11	9.47	32.29
7/15/02 3:39:20	9.38	31.97	8/6/02 20:54:23	9.82	32.31	8/7/02 9:38:03	9.15	30.91	8/7/02 16:37:12	9.47 9.47	32.2B 32.29
7/15/02 3:39:30	9.38	31.97	8/6/02 20:54:24	9.82	32.32	8/7/02 9:38:04	9.15 9.15	30.93 30.93	8/7/02 16:37:13 8/7/02 16:37:14	9.47 9.47	32.29
7/15/02 3:39:40	9.38	31.97	8/6/02 20:54:25	9,82 9.82	32.31 32.31	8/7/02 9:38:05 8/7/02 9:38:06	9.15	30.93	8/7/02 16:37:15	9.47	32.28
7/15/02 3:39:50	9.38 9.38	31.97 31.97	8/6/02 20:54:26 8/6/02 20:54:27	9.82	32.31	8/7/02 9:38:07	9,15	30.93	8/7/02 16:37:16	9.47	32.28
7/15/02 3:40:00 7/15/02 3:40:10	9,38	31.97	8/6/02 20:54:28	9.62	32.30	8/7/02 9:38:08	9.15	30.91	8/7/02 16:37:17	9,47	32.27
7/15/02 3:40:20	9,38	31.97	8/6/02 20:54:29	9.82	32.31	8/7/02 9:38:09	9.15	30.91	8/7/02 16:37:18	9.48	32.29
7/15/02 3:40:30	9,38	31.97	8/6/02 20:54:30	9.82	32.31	8/7/02 9:38:10	9.15	30.93	8/7/02 16:37:19	9.47	32.28
7/15/02 3:40:40	9.38	31.97	8/6/02 20:54:33	9.82	32.31	8/7/02 9:38:11	9.15	30.93	8/7/02 16:37:20	9.47	32.29
7/15/02 3:40:50	9.38	31.97	8/6/02 20:54:33	9.82	32.32	8/7/02 9:38:12	9.15 9.15	30.91 30.93	8/7/02 16:37:21 8/7/02 16:37:22	9.47 9.47	32.28 32.28
7/15/02 3:41:00	9.38	31.97	8/6/02 20:54:34 8/6/02 20:54:35	9.82 9.82	32.31 32.32	8/7/02 9:38:13 8/7/02 9:38:14	9,15	30.91	8/7/02 16:37:23	9.47	32.28
7/15/02 3:41:10	9.38	31.97 31.97	8/6/02 20:54:35	9.82	32.32	8/7/02 9:38:15	9,15	30.91	8/7/02 16:37:24	9,47	32.27
7/15/02 3:41:20 7/15/02 3:41:30	9.38 9.38	31.97	8/6/02 20:54:36	9.62	32.31	8/7/02 9:38:16	9,15	30.91	8/7/02 16:37:25	9.47	32.29
7/15/02 3:41:40	9.38	31.97	8/6/02 20:54:37	9.82	32.32	8/7/02 9:38:17	9.15	30.91	8/7/02 16:37:26	9.47	32.28
7/15/02 3:41:50	9,38	31.97	8/6/02 20:54:38	9.82	32,31	8/7/02 9:38:18	9.15	30.93	8/7/02 16:37:27	9,47	32.28
7/15/02 3:42:00	9.38	31.97	8/6/02 20:54:39	9.82	32.32	8/7/02 9:38:19	9.15	30.93	8/7/02 16:37:28 8/7/02 16:37:29	9.48 9.47	32.28 32.29
7/15/02 3:42:10	9.37	31.97	8/6/02 20:54:40	9.82 9.82	32.32 32.32	8/7/02 9:38:20 8/7/02 9:38:21	9.15 9.15	30.93 30,91	8/7/02 16:37:30	9.47 9.48	32.29
7/15/02 3:42:20	9.37	31.97	8/6/02 20:54:41 8/6/02 20:54:42	9.82	32.32	8/7/02 9:38:22	9,15	30.93	8/7/02 16:37:31	9,47	32.28
7/15/02 3:42:30 7/15/02 3:42:40	9.37 9.37	31.97 31.97	8/6/02 20:54:42	9,82	32.31	8/7/02 9:38:23	9.15	30.91	8/7/02 16:37:32	9.48	32.29
7/15/02 3:42:50	9.37	31.97	8/6/02 20:54:44	9.82	32.31	8/7/02 9:38:24	9.15	30.91	8/7/02 16:37:33	9.48	32.29
7/15/02 3:43:00	9.37	31.97	8/6/02 20:54:45	9.63	32.32	8/7/02 9:38:25	9.15	30.91	8/7/02 16:37:34	9.48	32.28
7/15/02 3:43:10	9.37	31.97	8/6/02 20:54:46	9,83	32.32	8/7/02 9:38:26	9.15	30.91	8/7/02 16:37:35	9.47	32.28
7/15/02 3:43:20	9,37	31.97	8/6/02 20:54:47	9.83	32.32	8/7/02 9:38:27	9.15	30.93	B/7/02 16:37:36	9.48	32.29
7/15/02 3:43:30	9.37	31.97	8/6/02 20:54:48	9.82	32.32	8/7/02 9:38:30 8/7/02 9:38:30	9.15 9.15	30.93 30,93	8/7/02 16:37:37 8/7/02 16:37:38	9.47 9.48	32.29 32.28
7/15/02 3:43:40	9.37	31.97	8/6/02 20:54:49 8/6/02 20:54:50	9.83 9.83	32.31 32,32	8/7/02 9:38:31	9,15	30,93	8/7/02 16:37:39	9.48	32.28
7/15/02 3:43:50	9.37 9.37	31.97 31.97	8/6/02 20:54:50	9.83	32.32	8/7/02 9:38:32	9.15	30.91	8/7/02 16:37:40	9.48	32,28
7/15/02 3:44:00 7/15/02 3:44:10	9.37	31.97	8/6/02 20:54:52	9.83	32.32	8/7/02 9:38:32	9.15	30.91	8/7/02 16:37:41	9.48	32.29
7/15/02 3:44:20	9.37	31.97	8/6/02 20:54:53	9.83	32.31	8/7/02 9:38:33	9.15	30.93	8/7/02 16:37:42	9.49	32.29
7/15/02 3:44:30	9.37	31.97	8/6/02 20:54:54	9.83	32.32	8/7/02 9:38:34	9.15	30.91	8/7/02 16:37:43	9.48	32.28
7/15/02 3:44:40	9,37	31.97	8/6/02 20:54:55	9.83	32.31	8/7/02 9:38:35	9.15		8/7/02 16:37:44	9.48	32,28
7/15/02 3:44:50	9.37	31.97	8/6/02 20:54:56	9,83	32.32	8/7/02 9:38:36	9.15		8/7/02 16:37:47	9.48	32.29 32.30
7/15/02 3:45:00	9.37	31.97	8/6/02 20:54:57	9.82 9.83	32.32 32.32	8/7/02 9:38:37 8/7/02 9:38:38	9,15 9,15	30.91 30.93	8/7/02 16:37:47 8/7/02 16:37:48	9.48 9.49	32,30
7/15/02 3:45:10	9,37	31.97 31.97	8/6/02 20:54:58 8/6/02 20:54:59	9.83	32.32	8/7/02 9:38:39	9.15		8/7/02 16:37:49	9.49	32.29
7/15/02 3:45:20 7/15/02 3:45:30	9.37 9.37	31.97	8/6/02 20:55:00	9.83	32,31	8/7/02 9:38:40	9.15		8/7/02 16:37:49	9.49	32.29
7/15/02 3:45:40	9.37	31.97	8/6/02 20:55:01	9,83	32.32	8/7/02 9:38:41	9.15		8/7/02 16:37:50	9.49	32.29
,,,		-									

CRDT #23 Raw Data			Recovery #23 Raw Data			CRDT #24 Raw Data			Recovery #24 Raw Data		
Date & Time	mw24a m	1w24b	Date	mw24a	mw24b	Date	mw 24a	mw 24b	Date	mw 24a	mw 24b
7/15/02 3:45:50	9.37	31.97	8/6/02 20:55:02	9.83	32.32	8/7/02 9:38:42	9.16	30.91	8/7/02 16:37:51	9.49	32.29
7/15/02 3:46:00	9.37	31.97	8/6/02 20:55:03	9.83	32.32	8/7/02 9:38:43	9.15	30.91	8/7/02 16:37:52 8/7/02 16:37:53	9.48 9.49	32.29 32.29
7/15/02 3:46:10	9.37	31.97	8/6/02 20:55:04	9.83	32.32	8/7/02 9:38:44 8/7/02 9:38:45	9.15 9.15	30,93 30,93	8/7/02 16:37:54	9.48	32.30
7/15/02 3:46:20	9.37	31.97	8/6/02 20:55:05 8/6/02 20:55:06	9.83 9.83	32.32 32.32	8/7/02 9:38:46	9.15	30.91	8/7/02 16:37:55	9,49	32,29
7/15/02 3:46:30	9.37 9.36	31.97 31.97	8/6/02 20:55:07	9.83	32.32	8/7/02 9:38:47	9,15	30.91	8/7/02 16:37:56	9.49	32.30
7/15/02 3:46:40 7/15/02 3:46:50	9.36	31.97	8/6/02 20:55:08	9,83	32.31	8/7/02 9:38:48	9.15	30.93	8/7/02 16:37:57	9.49	32.29
7/15/02 3:47:00	9.36	31.97	8/6/02 20:55:09	9,83	32.32	8/7/02 9:38:49	9.15	30.93	8/7/02 16:37:58	9.49	32.29
7/15/02 3:47:10	9.36	31.97	8/6/02 20:55:12	9.83	32.32	8/7/02 9:38:50	9.15	30.91	8/7/02 16:37:59	9.48 9.4 9	32.29 32.28
7/15/02 3:47:20	9,36	31.97	8/6/02 20:55:12	9.83	32.33	8/7/02 9:38:51 8/7/02 9:38:52	9.15 9.15	30.91 30.91	8/7/02 16:38:00 8/7/02 16:38:01	9.49	32.29
7/15/02 3:47:30	9.36	31.97 31.97	8/6/02 20:55:13 8/6/02 20:55:14	9.83 9,83	32.32 32.33	8/7/02 9:38:53	9,15	30.93	8/7/02 16:38:02	9,49	32.29
7/15/02 3:47:40 7/15/02 3:47:50	9.36 9,36	31:97	8/6/02 20:55:14	9.83	32.32	8/7/02 9:38:54	9.15	30.93	8/7/02 16:38:03	9.49	32.29
7/16/02 3:48:00	9.36	31.97	8/6/02 20:55:15	9,83	32.31	8/7/02 9:38:55	9.15	30.93	8/7/02 16:38:04	9.49	32.29
7/15/02 3:48:10	9.36	31.97	8/6/02 20:55:16	9,83	32.31	B/7/02 9:38:56	9.15	30.91	8/7/02 16:38:05	9.49 9.49	32.29 32.29
7/15/02 3:48:20	9.36	31.97	8/6/02 20:55:17	9.83	32.32	6/7/02 9:38:57 8/7/02 9:38:58	9.15 9.15	30.91 30.91	8/7/02 16:38:06 8/7/02 16:38:07	9.49	32.28
7/15/02 3:48:30	9.36	31.97	8/6/02 20:55:18 8/6/02 20:55:19	9.83 9.84	32.32 32.32	8/7/02 9:38:59	9.15	30.91	8/7/02 16:38:08	9.49	32.29
7/15/02 3:48:40 7/15/02 3:48:50	9.36 9.36	31.97 31.97	8/6/02 20:55:20	9.84	32.32	8/7/02 9:39:00	9.15	30.93	8/7/02 16:38:09	9.49	32.29
7/15/02 3:49:00	9.36	31.97	8/6/02 20:55:21	9.84	32.32	8/7/02 9:39:01	9.15	30.91	8/7/02 16:38:10	9.49	32.29
7/15/02 3:49:10	9.36	31.97	8/6/02 20:55:22	9.83	32,34	8/7/02 9:39:02	9.15	30.93	8/7/02 16:38:11	9.49	32.30
7/15/02 3:49:20	9.36	31.97	8/6/02 20:55:23	9.84	32.32	8/7/02 9:39:03	9.15 9,15	30.91 30.91	8/7/02 16:38:12 8/7/02 16:38:13	9.49 9.49	32.29 32.29
7/15/02 3:49:30	9.36	31.97	8/6/02 20:55:24	9.84 9.84	32.31 32.32	8/7/02 9:39:04 8/7/02 9:39:05	9,15	30.91	8/7/02 16:38:14	9.49	32.30
7/15/02 3:49:40	9.36	31 <i>.</i> 97 31.97	8/6/02 20:55:25 8/6/02 20:55:26	9.84	32.32	8/7/02 9:39:06	9.15	30.93	8/7/02 16:38:15	9.49	32.29
7/15/02 3:49:50 7/15/02 3:50:00	9.36 9.36	31.97	8/6/02 20:55:27	9.84	32.32	8/7/02 9:39:09	9.15	30.93	8/7/02 16:38:16	9.49	32.29
7/15/02 3:50:10	9.36	31.97	8/6/02 20:55:28	9.83	32,32	8/7/02 9:39:09	9.15	30.93	8/7/02 16:38:17	9.49	32.29
7/15/02 3:50:20	9.36	31.97	8/6/02 20:55:29	9.84	32.32	8/7/02 9:39:10	9.15	30.93	8/7/02 16:38:18	9,49 9,49	32.29 32.29
7/15/02 3:50:30	9.36	31.97	8/6/02 20:55:30	9,84	32,32 32,32	8/7/02 9:39:11 8/7/02 9:39:11	9.15 9.15	30.93 30.94	8/7/02 16:38:19 8/7/02 16:38:20	9.49	32.29
7/15/02 3:50:40	9.36 9,36	31.97 31.97	8/6/02 20:55:31 8/6/02 20:55:32	9.84 9.84	32.32	8/7/02 9:39:12	9.15	30.93	8/7/02 16:38:21	9.49	32.30
7/15/02 3:50:50 7/15/02 3:51:00	9.36	31.97	8/6/02 20:55:33	9,84	32.32	8/7/02 9:39:13	9.15	30,93	8/7/02 16:38:22	9.49	32.30
7/15/02 3:51:10	9.35	31.97	8/6/02 20:55:34	9.84	32.33	8/7/02 9:39:14	9.15	30.93	8/7/02 16:38:23	9.49	32.29
7/15/02 3:51:20	9,35	31.97	8/6/02 20:55:35	9.84	32.31	8/7/02 9:39:15	9,15	30.91	8/7/02 16:38:26	9.49 9.49	32.31 32.29
7/15/02 3:51:30	9.35	31.97	8/6/02 20:55:36	9,84	32.31	8/7/02 9:39:16 8/7/02 9:39:17	9.15 9.15	30.93 30.91	8/7/02 16:38:26 8/7/02 16:38:27	9.49	32.25
7/15/02 3:51:40	9.35	31.97 31.97	8/6/02 20:55:37 8/6/02 20:55:38	9.84 9.84	32.31 32.32	8/7/02 9:39:18	9,15	30.91	8/7/02 16:38:28	9.49	32.30
7/15/02 3:51:50 7/15/02 3:52:00	9.35 9.35	31.97	8/6/02 20:55:39	9.84	32.32	8/7/02 9:39:19	9.15	30.91	8/7/02 16:38:28	9.49	32.31
7/15/02 3:52:00	9,35	31.97	8/6/02 20:55:40	9,84	32.32	8/7/02 9:39:20	9.15	30,93	8/7/02 16:38:29	9.49	32.29
7/15/02 3:52:20	9.35	31.97	8/6/02 20:55:41	9.84	32.32	8/7/02 9:39:21	9.15	30.93	8/7/02 16:38:30	9.49	32,30
7/15/02 3:52:30	9,35	31.97	8/6/02 20:55:42	9.84	32.32	8/7/02 9:39:22	9.15 9.15	30.91 30.91	8/7/02 16:38:31 8/7/02 16:38:32	9.49 9.49	32.29 32.30
7/15/02 3:52:40		31.97	8/6/02 20:55:43 8/6/02 20:55:44	9.84 9.84	32.32 32.33	8/7/02 9:39:23 8/7/02 9:39:24	9.15	30.91	8/7/02 16:38:33	9,49	32.29
7/15/02 3:52:50	9,35 9,35	31.97 31.97	8/6/02 20:55:45	9.84	32.32	8/7/02 9:39:25	9,15	30.93	8/7/02 16:38:34	9,49	32.29
7/15/02 3:53:00 7/15/02 3:53:10		31.97	8/6/02 20:55:46	9.84	32.32	8/7/02 9:39:26	9.15	30,91	8/7/02 16:38:35	9.49	32.30
7/15/02 3:53:20	_	31.97	8/6/02 20:55:47	9,84	32.32	8/7/02 9:39:27	9.15	30.93	8/7/02 16:38:36	9.50	32.29
7/15/02 3:53:30		31.97	8/6/02 20:55:48	9.84	32.32	8/7/02 9:39:28 8/7/02 9:39:29	9,15 9,15	30.93 30,91	8/7/02 16:38:37 8/7/02 16:38:38	9.50 9.50	32.30 32.30
7/15/02 3:53:40		31.97	8/6/02 20:55:51 8/6/02 20:55:51	9.84 9.84	32.33 32.33	8/7/02 9:39:30	9.15	30.91	8/7/02 16:38:39	9.50	32,29
7/15/02 3:53:50 7/15/02 3:54:00		31.97 31.97	8/6/02 20:55:52	9.84	32.34	8/7/02 9:39:31	9.15	30.91	8/7/02 16:38:40	9.50	32.30
7/15/02 3:54:10		31.97	8/6/02 20:55:53	9,64	32,33	8/7/02 9:39:32	9.15	30.93	8/7/02 16:38:41	9.50	32.29
7/15/02 3:54:20		31.97	8/6/02 20:55:53	9.84	32.33	8/7/02 9:39:33	9.15	30.91	8/7/02 16:38:42	9.50 9.50	32.30 32.29
7/15/02 3:54:30		31.97	8/6/02 20:55:54	9.84	32.32 32.32	8/7/02 9:39:34 8/7/02 9:39:35	9.15 9.15	30.91 30.91	8/7/02 16:38:43 8/7/02 16:38:44	9.50	32.29
7/15/02 3:54:40		31.97 31.97	8/6/02 20:55:55 8/6/02 20:55:56	9.84 9.84	32.32	8/7/02 9:39:36	9.15	30.93	8/7/02 16:38:45	9.50	32.30
7/15/02 3:54:50 7/15/02 3:55:00		31.97	8/6/02 20:55:57	9.84	32,32	8/7/02 9:39:37	9,15	30.91	8/7/02 16:38:46	9.49	32,30
7/15/02 3:55:10		31.97	8/6/02 20:55:58	9.84	32.33	6/7/02 9:39:38	9.15	30.93	8/7/02 16:38:47	9,50	32.30
7/15/02 3:55:20	9.35	31.97	8/6/02 20:55:59	9.84	32.33	8/7/02 9:39:39	9.15	30.91	8/7/02 16:38:48 8/7/02 16:38:49	9.49 9.50	32.29 32.30
7/15/02 3:55:30		31.97	8/6/02 20:56:00	9.84 9.84	32.32 32.32	8/7/02 9:39:40 8/7/02 9:39:41	9,15 9,15	30.91 30.91	8/7/02 16:38:49 8/7/02 16:38:50	9.50	32.30
7/15/02 3:55:40 7/15/02 3:55:50		31.97 31.97	8/6/02 20:56:01 8/6/02 20:56:02	9.84 9.84	32.32	8/7/02 9:39:42	9.15	30,93	8/7/02 16:38:51	9.50	32.29
7/15/02 3:56:00		31.97	8/6/02 20:56:03	9.84	32.32	8/7/02 9:39:43	9,15	30.91	8/7/02 16:38:52	9.50	32.29
7/15/02 3:56:10		31.97	8/6/02 20:56:04	9.84	32.32	8/7/02 9:39:44	9.15	30.93	8/7/02 16:38:53	9.50	32,31
7/15/02 3:56:20		31.97	8/6/02 20:56:05	9.84	32,32	8/7/02 9:39:45	9.15	30,91	8/7/02 16:38:54	9.50 9.50	32.30 32.31
7/15/02 3:56:30		31.97	8/6/02 20:56:06	9.84 9.84	32.32 32.32	8/7/02 9:39:48 8/7/02 9:39:48	9,15 9,15	30,93 30,94	8/7/02 16:38:55 8/7/02 16:38:56	9.50	32.31
7/15/02 3:56:40		31.97 31.97	8/6/02 20:56:07 8/6/02 20:56:08	9.84	32.32	8/7/02 9:39:49	9.15	30.93	8/7/02 16:38:57	9.50	32.31
7/15/02 3:56:50 7/15/02 3:57:00		31.97	8/6/02 20:56:09	9.84	32.33	8/7/02 9:39:50	9,15	30,93	8/7/02 16:38:58	9.50	32.31
7/15/02 3:57:10		31,97	8/6/02 20:56:10	9.84	32.32	8/7/02 9:39:50	9.15	30.93	8/7/02 16:38:59	9.50	32.29
7/15/02 3:57:20	9.34	31.97	8/6/02 20:56:11	9.84	32.33	8/7/02 9:39:51	9.15	30,93	8/7/02 16:39:00	9.50 9.50	32.30 32.31
7/15/02 3:57:30		31.97	8/6/02 20:56:12	9.84 9.84	32.33 32.32	8/7/02 9:39:52 8/7/02 9:39:53	9.15 9.15	30.91 30.91	8/7/02 16:39:01 8/7/02 16:39:02	9.50	32.31
7/15/02 3:57:40		31.97 31.97	8/6/02 20:56:13 8/6/02 20:56:14	9.64	32.32	8/7/02 9:39:54	9.15	30.93	8/7/02 16:39:05	9.50	32.31
7/15/02 3:57:50 7/15/02 3:58:00		31.97	8/6/02 20:56:15	9.84	32.32	8/7/02 9:39:55	9.15	30.91	8/7/02 16:39:05	9.50	32.31
7/15/02 3:58:10		31.97	8/6/02 20:56:16	9,84	32.32	8/7/02 9:39:56	9,15	30.93	8/7/02 16:39:06	9.50	32.31
7/15/02 3:58:20	9,34	31.97	8/6/02 20:56:17	9,84	32.32	8/7/02 9:39:57	9.15	30.91	8/7/02 16:39:07	9.50	32.31
7/15/02 3:58:30		31.97	8/6/02 20:56:18	9.85	32.33 32.33	8/7/02 9:39:58 8/7/02 9:39:59	9.15 9.15	30.93 30.91	8/7/02 16:39:07 8/7/02 16:39:08	9.50 9.50	32.32 32.31
7/15/02 3:58:40		31.97 31.97	8/6/02 20:56:19 8/6/02 20:56:20	9.84 9.84	32.33 32.33	8/7/02 9:39:59	9,15		8/7/02 16:39:09	9.50	32.31
7/15/02 3:58:50 7/15/02 3:59:00		31.97	8/6/02 20:56:21	9.84		8/7/02 9:40:01	9.15	30.93	8/7/02 16:39:10	9.50	32.32
7/15/02 3:59:10		31.97	8/6/02 20:56:22	9.84	32.33	8/7/02 9:40:02	9.15		8/7/02 16:39:11	9.50	32.30
7/15/02 3:59:20		31.97	8/6/02 20:56:23	9.84	32.33	8/7/02 9;40:03	9.15	30. 9 1	8/7/02 16:39:12	9.50	32,30

N:\HYDRO\NAPLES\GGATE 99.0010.007\APT Report\CRDT\gg24crdt-ali2.xis / gg24crdt-ali2.xis / App D

CRDT #23 Raw Data			Recovery #23 Raw Data			CRDT #24 Raw Data			Recovery #24 Raw Data		
Date & Time	mw24a r	nw24b	Date	mw24a	mw24b	Date	mw 24a	mw 24b	Date	mw 24a	mw 24b
7/15/02 3:59:30	9.34	31,96	8/6/02 20:56:24	9.85	32.32	8/7/02 9:40:04	9.15	30.91	8/7/02 16:39:13	9.50	32.30
7/15/02 3:59:40	9.34	31.96	8/6/02 20:56:25	9.84	32.33	8/7/02 9:40:05	9.15 9.15	30.91	8/7/02 16:39:14 8/7/02 16:39:15	9.50 9,50	32.30 32.31
7/15/02 3:59:50	9.34	31.97	8/6/02 20:56:26	9.85 9.84	32.34 32.33	8/7/02 9:40:06 8/7/02 9:40:07	9,15	30,93 30,91	8/7/02 16:39:16	9.50	32.31
7/15/02 4:00:00	9.34 9.34	31.96 31.96	8/6/02 20:56:27 8/6/02 20:56:30	9.84 9.85	32.33	8/7/02 9:40:08	9.15	30.91	8/7/02 16:39:17	9.50	32.31
7/15/02 4:00:10 7/15/02 4:00:20	9.34	31.96	8/6/02 20:56:30	9.85	32.34	8/7/02 9:40:09	9.15	30.93	8/7/02 16:39:18	9.50	32.30
7/15/02 4:00:30	9.34	31.97	8/6/02 20:56:31	9.85	32.34	8/7/02 9:40:10	9.15	30.91	8/7/02 16:39:19	9.50	32.31
7/15/02 4:00:40	9.34	31.96	8/6/02 20:56:32	9.85	32.33	8/7/02 9:40:11	9.15	30.91 30.93	8/7/02 16:39:20 8/7/02 16:39:21	9.50 9.50	32.31 32.31
7/15/02 4:00:50	9.34	31.96	8/6/02 20:56:32 8/6/02 20:56:33	9.85 9.85	32.33 32.32	8/7/02 9:40:12 8/7/02 9:40:13	9.15 9.15	30.93	8/7/02 16:39:22	9.50	32.31
7/15/02 4:01:00	9.34 9.34	31.96 31.97	8/6/02 20:56:33	9.85	32.32	8/7/02 9:40:14	9.15	30.91	8/7/02 16:39:23	9.51	32.32
7/15/02 4:01:10 7/15/02 4:01:20	9.34	31.97	8/6/02 20:56:35	9,85	32.33	8/7/02 9:40:15	9,15	30.91	8/7/02 16:39:24	9.50	32.31
7/15/02 4:01:30	9,34	31,96	8/6/02 20:56:36	9.85	32.33	8/7/02 9:40:16	9.15	30.93	8/7/02 16:39:25	9.50	32.31 32.32
7/15/02 4:01:40		31.96	8/6/02 20:56:37	9.85	32.33	8/7/02 9:40:17	9.15 9.15	30.91 30.93	8/7/02 16:39:26 8/7/02 16:39:27	9.60 9.50	32.32
7/15/02 4:01:50		31.96	8/6/02 20:56:38 8/6/02 20:56:39	9.85 9.85	32.33 32.33	8/7/02 9:40:18 8/7/02 9:40:19	9.15	30.93	8/7/02 16:39:28	9.50	32.32
7/15/02 4:02:00 7/15/02 4:02:30		31.96 31.97	8/6/02 20:56:40	9,84	32.33	8/7/02 9:40:20	9,15	30.91	8/7/02 16:39:29	9.51	32.31
7/15/02 4:02:30		31.97	8/6/02 20:56:41	9.85	32.32	8/7/02 9:40:21	9.15	30,93	8/7/02 16:39:30	9,50	32.31
7/15/02 4:03:30		31.97	8/6/02 20:56:42	9,85	32.33	8/7/02 9:40:22	9.15	30.93	8/7/02 16:39:31	9.50 9.50	32.31 32.32
7/15/02 4:04:00		31.96	8/6/02 20:56:43	9.85	32.33	8/7/02 9:40:23 8/7/02 9:40:24	9,15 9,15	30.93 30.91	8/7/02 16:39:32 8/7/02 16:39:33	9,50	32.32
7/15/02 4:04:30		31.96 31.96	8/6/02 20:56:44 8/6/02 20:56:45	9.84 9.85	32.33 32,34	8/7/02 9:40:27	9.15	30.93	8/7/02 16:39:34	9,50	32.31
7/15/02 4:05:00 7/15/02 4:05:30		31.96	8/6/02 20:56:46	9.85	32.32	8/7/02 9:40:27	9.15	30.93	8/7/02 16:39:35	9.50	32.32
7/15/02 4:06:00		31.96	8/6/02 20:56:47	9.84	32.34	8/7/02 9:40:28	9.15	30.93	8/7/02 16:39:36	9.50	32.31
7/15/02 4:06:30		31.97	8/6/02 20:56:48	9.85	32.33	8/7/02 9:40:29	9.15	30.94	8/7/02 16:39:37 8/7/02 16:39:38	9.50 9.51	32.33 32.32
7/15/02 4:07:00		31.96	8/6/02 20:56:49	9.85	32.33 32.33	6/7/02 9:40:29 8/7/02 9:40:30	9.15 9.15	30.91 30.93	8/7/02 16:39:39	9.51	32.32
7/15/02 4:07:30		31.96 31.96	8/6/02 20:56:50 8/6/02 20:56:51	9.85 9.85	32.33	8/7/02 9:40:31	9,15	30.94	8/7/02 16:39:40	9.51	32.32
7/15/02 4:08:00 7/15/02 4:08:30		31,96	8/6/02 20:56:52	9,65	32.34	8/7/02 9:40:32	9.15	30.93	8/7/02 16:39:41	9.51	32.32
7/15/02 4:09:00		31.97	8/6/02 20:56:53	9.85	32.34	8/7/02 9:40:33	9.15	30.93	8/7/02 16:39:44	9.50	32.31
7/15/02 4:09:30	9.33	31.96	8/6/02 20:56:54	9.85	32.34	8/7/02 9:40:34	9,15	30.93 30.93	8/7/02 16:39:44 8/7/02 16:39:45	9.50 9.51	32.31 32.31
7/15/02 4:10:00		31.96	6/6/02 20:56:55 8/6/02 20:56:56	9,85 9,85	32.34 32.33	8/7/02 9:40:35 8/7/02 9:40:36	9.15 9.15	30.93	8/7/02 16:39:46	9.50	32.31
7/15/02 4:10:30 7/15/02 4:11:00		31.97 31.97	8/6/02 20:56:57	9.85	32.34	B/7/02 9:40:37	9,15	30.91	8/7/02 16:39:46	9.51	32.31
7/15/02 4:11:30		31.96	8/6/02 20:56:58	9.85	32.33	8/7/02 9:40:38	9.15	30.91	B/7/02 16:39:47	9.50	32.31
7/15/02 4:12:00		31.97	8/6/02 20:56:59	9.85	32.33	8/7/02 9:40:39	9.15	30.91	8/7/02 16:39:48	9.51	32.32 32.32
7/15/02 4:12:30		31.96	8/6/02 20:57:00	9,85	32.34	8/7/02 9:40:40	9,15 9,15	30.93 30.91	8/7/02 16:39:49 8/7/02 16:39:50	9.51 9.51	32.32
7/15/02 4:13:00		31.96	8/6/02 20:57:01 8/6/02 20:57:02	9.85 9.85	32.33 32.33	8/7/02 9:40:41 8/7/02 9:40:42	9,15	30.91	8/7/02 16:39:51	9.50	32.33
7/15/02 4:13:30 7/15/02 4:14:00		31.97 31.97	8/6/02 20:57:03	9.85	32,34	8/7/02 9:40:43	9.15	30,93	8/7/02 16:39:52	9.51	32.32
7/15/02 4:14:30		31.96	8/6/02 20:57:04	9.85	32.33	8/7/02 9:40:44	9.15	30.93	8/7/02 16:39:53	9,50	32.32
7/15/02 4:15:00	9.33	31.96	8/6/02 20:57:05	9.85	32.34	8/7/02 9:40:45	9.15	30.93	8/7/02 16:39:54	9.51 9.51	32.32 32.33
7/15/02 4:15:30		31.97	8/6/02 20:57:06	9.85	32.33 32.34	8/7/02 9:40:46 8/7/02 9:40:47	9.15 9.15	30.91 30.94	8/7/02 16:39:55 8/7/02 16:39:56	9.51	32.33
7/15/02 4:16:00		31.96 31.97	8/6/02 20:57:09 8/6/02 20:57:09	9.85 9.85	32.34	8/7/02 9:40:47	9.15	30.93	8/7/02 16:39:57	9.51	32,33
7/15/02 4:16:30 7/15/02 4:17:00		31.96	8/6/02 20:57:10	9.85	32.34	8/7/02 9:40:49	9.15	30.93	8/7/02 16:39:58	9.51	32.32
7/15/02 4:17:30		31,96	8/6/02 20:57:11	9,85	32.34	8/7/02 9:40:50	9.15	30.91	8/7/02 16:39:59	9,51	32.32
7/15/02 4:18:00	9.33	31.96	8/6/02 20:57:11	9.85	32.34	8/7/02 9:40:51	9.15	30.93 30.91	8/7/02 16:40:00 8/7/02 16:40:01	9.51 9.51	32.32 32.32
7/15/02 4:18:30		31.96	8/6/02 20:57:12	9.85 9.85	32.34 32.34	8/7/02 9:40:52 8/7/02 9:40:53	9.15 9.15	30.91	8/7/02 16:40:02	9.51	32.33
7/15/02 4:19:00		31.96 31.96	8/6/02 20:57:13 8/6/02 20:57:14	9,85	32.34	8/7/02 9:40:54	9.15	30.93	8/7/02 16:40:03	9.51	32.33
7/15/02 4:19:30 7/15/02 4:20:00		31.96	8/6/02 20:57:15	9.85	32.35	8/7/02 9:40:55	9.15	30.93	8/7/02 16:40:04	9.51	32.33
7/15/02 4:20:30		31.96	8/6/02 20:57:16	9.85	32.34	8/7/02 9:40:56	9.15	30,93	8/7/02 16:40:05	9.51	32.34
7/15/02 4:21:00		31.96	8/6/02 20:57:17	9.85	32.35	8/7/02 9:40:57	9.15 9,15	30.93 30.93	8/7/02 16:40:06 8/7/02 16:40:07	9.51 9,51	32.32 32.33
7/15/02 4:21:30		31.96	8/6/02 20:57:18 8/6/02 20:57:19	9.85 9.85	32.34 32.34	8/7/02 9:40:58 8/7/02 9:40:59	9.15	30,94	8/7/02 16:40:08	9.51	32.32
7/15/02 4:22:00 7/15/02 4:22:30		31.96 31.96	8/6/02 20:57:20	9,65	32.33	8/7/02 9:41:00	9.15	30.93	8/7/02 16:40:09	9.51	32.33
7/15/02 4:23:00		31.96	8/6/02 20:57:21	9.86	32,34	8/7/02 9:41:01	9.15	30.91	8/7/02 16:40:10	9.51	32.33
7/15/02 4:23:30		31.96	8/6/02 20:57:22	9.85	32.33	8/7/02 9:41:02	9.15	30.93	8/7/02 16:40:11	9,51	32.33
7/15/02 4:24:00		31.96	8/6/02 20:57:23	9,85	32.35	8/7/02 9:41:03 8/7/02 9:41:06	9.15 9.15	30.91 30.93	8/7/02 16:40:12 8/7/02 16:40:13	9.51 9.51	32.33 32.33
7/15/02 4:24:30		31.96 31.97	8/6/02 20:57:24 8/6/02 20:57:25	9.86 9.85	32.34 32.34	8/7/02 9:41:06	9,15	30.91	8/7/02 16:40:14	9.51	32.32
7/15/02 4:25:00 7/15/02 4:25:30		31.96	8/6/02 20:57:26	9.85	32.35	8/7/02 9:41:07	9.15	30.93	8/7/02 16:40:15	9.51	32.33
7/15/02 4:28:00		31.96	8/6/02 20:57:27	9.85	32,33	8/7/02 9:41:08	9.15	30.93	8/7/02 16:40:16	9.51	32.33
7/15/02 4:26:3		31.96	8/6/02 20:57:28	9.85	32.34	8/7/02 9:41:08	9,15	30.93	8/7/02 16:40:17	9.51	32.32
7/15/02 4:27:0		31.97	8/6/02 20:57:29	9.85	32.35	8/7/02 9:41:09	9.15 9.15	30.93 30.91	8/7/02 16:40:18 8/7/02 16:40:19	9.51 9.51	32.32 32.33
7/15/02 4:27:3		31.96 31.96	8/6/02 20:57:30 8/6/02 20:57:31	9.85 9.85	32.34 32.35	8/7/02 9:41:10 8/7/02 9:41:11	9.15	30.93	8/7/02 16:40:10	9.51	32.33
7/15/02 4:28:0 7/15/02 4:28:3		31.97	8/6/02 20:57:32	9.85	32.33	8/7/02 9:41:12		30.93	8/7/02 16:40:23	9.51	32.32
7/15/02 4:29:0		31.97	8/6/02 20:57:33	9.85	32,34	8/7/02 9:41:13	9.15		8/7/02 16:40:23	9.51	32.33
7/15/02 4:29:3	0 9.30	31.96	8/6/02 20:57:34	9.85	32.34	8/7/02 9:41:14	9.15		8/7/02 16:40:24	9.51	32.33
7/15/02 4:30:0		31.96	8/6/02 20:57:35	9.86	32.34	8/7/02 9:41:15 8/7/02 9:41:16	9.15 9.15		8/7/02 16:40:25 8/7/02 16:40:25	9.51 9.51	32.32 32.32
7/15/02 4:30:3		31.96 31.96	8/6/02 20:57:36 8/6/02 20:57:37	9.86 9.85	32.34 32.34	8/7/02 9:41:16 8/7/02 9:41:17	9.15		8/7/02 16:40:25	9.51	32.32
7/15/02 4:31:0 7/15/02 4:31:3		31.96	8/6/02 20:57:38	9.65		8/7/02 9:41:18			8/7/02 16:40:27	9.51	32.32
7/15/02 4:32:0			8/6/02 20:57:39	9.85	32,34	8/7/02 9:41:19	9.15	30.93	8/7/02 16:40:28	9.52	32.33
7/15/02 4:32:3	0 9.30	31.96	8/6/02 20:57:40	9.86		8/7/02 9:41:20			8/7/02 16:40:29	9.52	32.32
7/15/02 4:33:0			8/6/02 20:57:41	9.85		8/7/02 9:41:21 8/7/02 9:41:22	9.15 9.15		8/7/02 16:40:30 8/7/02 16:40:31	9.51 9.51	32.33 32.32
7/15/02 4:33:3			8/6/02 20:57:42 8/6/02 20:57:43	9.85 9.85		8/7/02 9:41:22			8/7/02 16:40:32	9.52	32.32
7/15/02 4:34:0 7/15/02 4:34:3			8/6/02 20:57:44	9.85		8/7/02 9:41:24			B/7/02 16:40:33	9.52	32.32
7/15/02 4:35:0			8/6/02 20:57:45	9.86		8/7/02 9:41:25			8/7/02 16:40:34	9.51	32.33

CRDT #23 Raw Data			Recovery #23 Raw Data			CRDT #24 Raw Data			Recovery #24 Raw Data		
Date & Time	mw24a n	nw24b	Date	mw24a	mw24b	Date	mw 24a	mw 24b	Date	mw 24a	mw 24b
7/15/02 4:35:30	9,29	31.97	8/6/02 20:57:48	9.86	32.34	8/7/02 9:41:26	9.15	30.93	8/7/02 16:40:35 8/7/02 16:40:36	9,51 9.51	32.33 32.34
7/15/02 4:36:00	9.29	31.96	8/6/02 20:57:48	9.85	32.34 32.33	8/7/02 9:41:27 8/7/02 9:41:28	9.15 9.15	30,91 30,93	8/7/02 16:40:37	9.51	32.33
7/15/02 4:36:30	9.29	31.97 31.97	8/6/02 20:57:49 8/6/02 20:57:50	9,86 9,86	32.33	8/7/02 9:41:29	9.15	30.91	8/7/02 16:40:38	9.51	32.33
7/15/02 4:37:00 7/15/02 4:37:30	9.29 9.29	31.97	8/6/02 20:57:50	9.86	32.33	8/7/02 9:41:30	9.15	30.93	8/7/02 16:40:39	9.51	32.33
7/15/02 4:38:00	9.29	31.97	8/6/02 20:57:51	9.86	32.34	8/7/02 9:41:31	9.15	30.91	8/7/02 16:40:40	9.51	32.33
7/15/02 4:38:30	9.29	31.96	8/6/02 20:57:52	9,86	32.35	8/7/02 9:41:32	9.15	30.91 30.91	8/7/02 16:40:41 8/7/02 16:40:42	9,52 9.52	32.34 32.33
7/15/02 4:39:00	9.28	31.96	8/6/02 20:57:53	9.85	32.35 32.37	8/7/02 9:41:33 8/7/02 9:41:34	9.15 9.15	30.91	8/7/02 16:40:43	9.52	32.33
7/15/02 4:39:30	9.28	31.97 31.97	8/6/02 20:57:54 8/6/02 20:57:55	9.86 9.86	32.37	8/7/02 9:41:35	9.15	30.91	8/7/02 16:40:44	9,52	32.33
7/15/02 4:40:00 7/15/02 4:40:30	9.28 9.28	31.97	8/6/02 20:57:56	9.66	32,35	8/7/02 9:41:36	9.15	30.91	8/7/02 16:40:45	9.52	32.33
7/15/02 4:41:00	9,28	31.97	8/6/02 20:57:57	9.86	32.35	8/7/02 9:41:37	9.15	30.91	8/7/02 16:40:46	9.52 9.52	32.33 32.33
7/15/02 4:41:30	9.28	31.97	8/6/02 20:57:58	9,86	32.34	8/7/02 9:41:38	9,15 9,15	30.91 30.91	8/7/02 16:40:47 8/7/02 16:40:48	9.52	32.33
7/15/02 4:42:00	9.28	31.97	8/6/02 20:57:59 8/6/02 20:58:00	9.86 9.86	32.35 32.35	6/7/02 9:41:39 8/7/02 9:41:40	9.15	30.93	8/7/02 16:40:49	9.52	32.33
7/15/02 4:42:30 7/15/02 4:43:00	9.28 9.28	31.96 31.97	8/6/02 20:58:01	9,86	32,35	8/7/02 9:41:41	9,15	30.91	8/7/02 16:40:50	9.51	32.33
7/15/02 4:43:30	9.28	31.97	8/6/02 20:58:02	9,86	32,34	8/7/02 9:41:42	9.15	30.93	8/7/02 16:40:51	9.52	32.33
7/15/02 4:44:00	9.28	31.97	8/6/02 20:58:03	9.86	32.35	8/7/02 9:41:45	9.15	30.91	8/7/02 16:40:52 8/7/02 16:40:53	9.52 9.52	32.33 32.33
7/15/02 4:44:30	9.28	31.97	8/6/02 20:58:04	9.86	32.34 32.35	8/7/02 9:41:45 8/7/02 9:41:46	9.15 9.15	30.91 30.93	8/7/02 16:40:54	9.52	32.33
7/15/02 4:45:00	9.28	31.97 31.97	8/6/02 20:58:05 8/6/02 20:58:06	9.86 9.86	32.35	8/7/02 9:41:47	9.15	30.93	8/7/02 16:40:55	9.52	32.34
7/15/02 4:45:30 7/15/02 4:46:00	9.28 9.28	31.97	8/6/02 20:58:07	9.86	32.34	8/7/02 9:41:47	9.15	30,93	8/7/02 16:40:56	9,52	32.33
7/15/02 4:46:30	9.28	31.96	8/6/02 20:58:08	9,86	32,34	8/7/02 9:41:48	9.15	30.93	8/7/02 16:40:57	9.52	32,34 32,32
7/15/02 4:47:00	9.28	31.97	8/6/02 20:58:09	9,86	32,37	8/7/02 9:41:49	9.15	30.90 30.91	8/7/02 16:40:58 8/7/02 16:40:59	9.52 9.52	32.32
7/15/02 4:47:30	9.28	31.96	8/6/02 20:5B:10	9.86	32.35 32.37	8/7/02 9:41:50 8/7/02 9:41:51	9.15 9.15	30.91	8/7/02 16:41:02	9.52	32.33
7/15/02 4:48:00	9.28	31.96 31.96	8/6/02 20:58:11 8/6/02 20:58:12	9.86 9.85	32.37	8/7/02 9:41:52	9,15	30,91	8/7/02 16:41:02	9.52	32.33
7/15/02 4:48:30 7/15/02 4:49:00	9.28 9,28	31.96	8/6/02 20:58:13	9.86	32.35	6/7/02 9:41:53	9.15	30.93	8/7/02 16:41:03	9.52	32.33
7/15/02 4:49:30	9.28	31.96	8/6/02 20:58:14	9.86	32.34	8/7/02 9:41:54	9.15	30.93	8/7/02 16:41:04	9.52	32.33 32.33
7/15/02 4:50:00	9.28	31.96	8/6/02 20:58:15	9.86	32.35	8/7/02 9:41:55	9.15 9.15	30.93 30.91	8/7/02 16:41:04 8/7/02 16:41:05	9.52 9.52	32.33
7/15/02 4:50:30	9.28	31.96	8/6/02 20:58:16	9.86 9.86	32.35 32.34	8/7/02 9:41:56 8/7/02 9:41:57	9.15	30.93	8/7/02 16:41:06	9.52	32.33
7/15/02 4:51:00	9.28 9.28	31.96 31.96	8/6/02 20:58:17 8/6/02 20:58:18	9.86	32.34	8/7/02 9:41:58	9.15	30.93	8/7/02 16:41:07	9,52	32.33
7/15/02 4:51:30 7/15/02 4:52:00	9.28	31,96	8/6/02 20:58:19	9,86	32.35	8/7/02 9:41:59	9,15	30,93	8/7/02 16:41:08	9.52	32.34
7/15/02 4:52:30	9.28	31,96	8/6/02 20:58:20	9.86	32.35	8/7/02 9:42:00	9,15	30.91	8/7/02 16:41:09	9.52 9.52	32.34 32.33
7/15/02 4:53:00	9.28	31.96	8/6/02 20:58:21	9.86	32.35	8/7/02 9:42:01	9.15 9.15	30.91 30.91	8/7/02 16:41:10 8/7/02 16:41:11	9.52	32.33
7/15/02 4:53:30	9.27	31,96	8/6/02 20:58:22 8/6/02 20:58:23	9.86 9.86	32,35 32,35	8/7/02 9:42:02 8/7/02 9:42:03	9.15	30.93	B/7/02 16:41:12	9.52	32.33
7/15/02 4:54:00 7/15/02 4:54:30	9.27 9.27	31.96 31.96	8/6/02 20:58:24	9.86	32.35	8/7/02 9:42:04	9,15	30.91	8/7/02 16:41:13	9.52	32.35
7/15/02 4:55:00		31.96	8/6/02 20:58:27	9.86	32.34	8/7/02 9:42:05	9.15	30.93	8/7/02 16:41:14	9.52	32.33
7/15/02 4:55:30	9.27	31.96	8/6/02 20:58:27	9,86	32,34	8/7/02 9:42:06	9.15	30.91 30.91	8/7/02 16:41:15 8/7/02 16:41:16	9.52 9.52	32.34 32.34
7/15/02 4:56:00		31.96	8/6/02 20:58:28	9.86 9.86	32.34 32.35	8/7/02 9:42:07 8/7/02 9:42:08	9.15 9.15	30.91	8/7/02 16:41:17	9.53	32,33
7/15/02 4:56:30		31.97 31.96	8/6/02 20:58:29 8/6/02 20:58:29	9.60 9.86	32.35	8/7/02 9:42:09	9.15	30.93	8/7/02 16:41:18	9.52	32.34
7/15/02 4:57:00 7/15/02 4:57:30		31,96	8/6/02 20:58:30	9.86	32.37	8/7/02 9:42:10	9.15	30.91	8/7/02 16:41:19	9.52	32.34
7/15/02 4:58:00		31.96	8/6/02 20:58:31	9.86	32.35	8/7/02 9:42:11	9.15	30.93	8/7/02 16:41:20	9.52	32.34 32.33
7/15/02 4:58:30	9.27	31.96	8/6/02 20:58:32	9.86	32.35	8/7/02 9:42:12	9.15 9.15	30.91 30. 9 3	8/7/02 16:41:21 8/7/02 16:41:22	9.52 9.52	32.33
7/15/02 4:59:00		31.96	8/6/02 20:58:33 8/6/02 20:58:34	9.86 9.86	32.37 32.35	8/7/02 9:42:13 8/7/02 9:42:14	9.15	30.91	8/7/02 16:41:23	9,53	32.34
7/15/02 4:59:30 7/15/02 5:00:00		31.96 31.96	8/6/02 20:58:35	9,86	32.37	8/7/02 9:42:15	9,15	30.93	8/7/02 16:41:24	9.53	32.34
7/15/02 5:00:30		31.96	8/6/02 20:58:36	9.87	32.35	8/7/02 9:42:16	9.15	30.91	8/7/02 16:41:25	9.53	32.34
7/15/02 5:01:00		31.96	8/6/02 20:58:37	9.86	32.37	8/7/02 9:42:17	9.15	30.91	8/7/02 16:41:26 8/7/02 16:41:27	9.53 9.52	32.34 32.34
7/15/02 5:01:30		31.96	8/6/02 20:58:38	9.87 9.87	32.35 32.37	8/7/02 9:42:18 8/7/02 9:42:19	9.15 9.15	30.90 30.93	8/7/02 16:41:28	9.53	32,34
7/15/02 5:02:00		31,96 31,96	8/6/02 20:58:39 8/6/02 20:58:40	9,86	32.37	8/7/02 9:42:20	9.15	30.91	8/7/02 16:41:29	9,52	32.34
7/15/02 5:03:00 7/15/02 5:04:00		31.95	8/6/02 20:58:41	9.86	32.35	8/7/02 9:42:21	9.15		8/7/02 16:41:30	9.53	32.34
7/15/02 5:05:00			8/6/02 20:58:42	9.87	32.35	8/7/02 9:42:24	9.15	30.91	8/7/02 16:41:31	9.52 9.52	32.34 32.34
7/15/02 5:06:00			8/6/02 20:58:43	9.87	32.35	8/7/02 9:42:24 8/7/02 9:42:25	9.15 9.15		8/7/02 16:41:32 8/7/02 16:41:33	9.53	32.35
7/15/02 5:07:00			8/6/02 20:58:44 8/6/02 20:58:45	9.86 9.87	32.37 32.35	8/7/02 9:42:26	9.15		8/7/02 16:41:34	9,52	32.34
7/15/02 5:08:00 7/15/02 5:09:00			8/6/02 20:58:46	9,86	32.34	8/7/02 9:42:26		30.91	8/7/02 16:41:35	9.52	32.34
7/15/02 5:10:00			8/6/02 20:58:47	9.87	32.35	8/7/02 9:42:27	9,15		8/7/02 16:41:36	9.52	32.34
7/15/02 5:11:00	9.25		8/6/02 20:58:48	9.87	32,35	8/7/02 9:42:28			8/7/02 16:41:37 8/7/02 16:41:38	9.53 9.53	32.34 32.34
7/15/02 5:12:00			8/6/02 20:58:49	9.87 9.87	32.35 32.34	8/7/02 9:42:29 8/7/02 9:42:30			8/7/02 16:41:41	9.53	32.34
7/15/02 5:13:00			8/6/02 20:58:50 8/6/02 20:58:51	9.87	32.34	8/7/02 9:42:31	9.15		8/7/02 16:41:41	9.53	32.35
7/15/02 5:14:00 7/15/02 5:15:00	-		8/6/02 20:58:52	9.87	32.35	8/7/02 9:42:32			8/7/02 16:41:42	9,53	32.35
7/15/02 5:16:00			8/6/02 20:58:53	9.87		8/7/02 9:42:33			8/7/02 16:41:43	9.53	32.37
7/15/02 5:17:00	9.27	31.96	8/6/02 20:58:54	9.67		8/7/02 9:42:34			8/7/02 16:41:43 8/7/02 16:41:44	9.53 9.53	32.35 32.34
			8/6/02 20:58:55 8/6/02 20:58:56	9.87 9.87		8/7/02 9:42:35 8/7/02 9:42:36			B/7/02 16:41:45	9,53	32.33
			8/6/02 20:58:57	9.87		8/7/02 9:42:37			8/7/02 16:41:46	9,53	32.33
			8/6/02 20:58:58	9.87	32.37	8/7/02 9:42:38			8/7/02 16:41:47	9.53	32.35
			8/6/02 20:58:59	9.87		B/7/02 9:42:39			8/7/02 16:41:48	9.53	32.34
			8/6/02 20:59:00	9,87		8/7/02 9:42:40 8/7/02 9:42:41			8/7/02 16:41:49 8/7/02 16:41:50	9.53 9.53	32.34 32.34
			8/6/02 20:59:01 8/6/02 20:59:02	9.87 9.87		8/7/02 9:42:42			8/7/02 16:41:51	9.53	
			8/6/02 20:59:02	9.87		8/7/02 9:42:43			8/7/02 16:41:52	9.53	32.34
			8/6/02 20:59:06	9.87	32,37	8/7/02 9:42:44			8/7/02 16:41:53	9.53	32,34
			8/6/02 20:59:06	9,87		8/7/02 9:42:45			8/7/02 16:41:54 8/7/02 16:41:55	9.53 9.53	32.34 32.34
			8/6/02 20:59:07 8/6/02 20:59:08	9.87 9.87		8/7/02 9:42:46 8/7/02 9:42:47			8/7/02 16:41:55	9.53	
			5/0/02 20.0 3 .00	6.01	JLIOT	C. TOL DITEIT	2,10	20.00			

CRDT #23 Raw Data			Recovery #23 Raw Data			CRDT #24 Raw Data			Recovery #24 Raw Data		
Date & Time	mw24a	mw24b	Date	mw24a	mw24b	Date	mw 24a	mw 24b	Date	mw 24a	mw 24b
Date of Thine	111112-10	11112-12	8/6/02 20:59:08	9.87	32.37	8/7/02 9:42:48	9.15	30.91	8/7/02 16:41:57	9.53	32.34
			8/6/02 20:59:09	9.87	32.35	8/7/02 9:42:49	9.15 9.15	30.91 30.91	8/7/02 16:41:58 8/7/02 16:41:59	9.53 9.53	32.34 32.34
			8/6/02 20:59:10 8/6/02 20:59:11	9.87 9.87	32.37 32.34	8/7/02 9:42:50 8/7/02 9:42:51	9.15	30.91	8/7/02 16:42:00	9.53	32.34
			8/6/02 20:59:12	9.87	32.34	8/7/02 9:42:52	9.15	30.93	8/7/02 16:42:01	9,53	32.34
			8/6/02 20:59:13	9.87	32.35	B/7/02 9:42:53	9,15	30.91	8/7/02 16:42:02	9,53	32.35
			8/6/02 20:59:14	9.87	32.37	8/7/02 9:42:54	9.15	30.91	8/7/02 16:42:03	9,53 9,53	32.34 32.35
			8/6/02 20:59:15	9.87 9.67	32.37 32.37	8/7/02 9:42:55 8/7/02 9:42:56	9.15 9.15	30.93 30.93	8/7/02 16:42:04 8/7/02 16:42:05	9.53	32.35
			8/6/02 20:59:16 8/6/02 20:59:17	9.87	32.37	8/7/02 9:42:57	9.15	30.91	8/7/02 16:42:06	9.53	32.35
			8/6/02 20:59:18	9.87	32.35	8/7/02 9:42:58	9.15	30.91	8/7/02 16:42:07	9.53	32.35
			8/6/02 20:59:19	9.88	32.37	6/7/02 9:42:59 8/7/02 9:43:00	9,15 9.15	30.91 30.93	8/7/02 16:42:08 8/7/02 16:42:09	9.53 9.53	32.35 32,35
			8/6/02 20:59:20 8/6/02 20:59:21	9,87 9,88	32.37 32.37	8/7/02 9:43:03	9.15	30.90	8/7/02 16:42:10	9.53	32.35
			8/6/02 20:59:22	9.88	32.37	8/7/02 9:43:03	9.15	30.91	8/7/02 16:42:11	9.53	32.34
			8/6/02 20:59:23	9.87	32.37	8/7/02 9:43:04	9.15	30.93	8/7/02 16:42:12 8/7/02 16:42:13	9.53 9.53	32.37 32.34
			8/6/02 20:59:24 8/6/02 20:59:25	9.88 9.87	32.37 32.37	8/7/02 9:43:05 8/7/02 9:43:05	9.15 9.15	30.91 30.91	8/7/02 16:42:14	9.53	32.34
			8/6/02 20:59:26	9,87	32.37	8/7/02 9:43:06	9.15	30.91	8/7/02 16:42:15	9.53	32.35
			8/6/02 20:59:27	9.88	32.37	8/7/02 9:43:07	9,15	30.93	8/7/02 16:42:16	9.53	32.35
:			8/6/02 20:59:28	9,88 9,87	32,35 32,37	8/7/02 9:43:08 8/7/02 9:43:09	9.15 9.15	30.93 30.93	8/7/02 16:42:17 8/7/02 16:42:20	9.53 9.53	32.34 32.35
			8/6/02 20:59:29 8/6/02 20:59:30	9.87 9.88	32.37	8/7/02 9:43:10	9.15	30,93	8/7/02 16:42:20	9.53	32,35
			8/6/02 20:59:31	9.87	32.35	8/7/02 9:43:11	9.15	30.93	8/7/02 16:42:21	9.54	32.38
			8/6/02 20:59:32	9.86	32.35	8/7/02 9:43:12	9.15	30.91	8/7/02 16:42:22 8/7/02 16:42:22	9.53 9.54	32.35 32.37
			8/6/02 20:59:33 8/6/02 20:59:34	9.88 9.88	32.37 32.35	8/7/02 9:43:13 8/7/02 9:43:14	9.15 9.15	30.93 30.93	8/7/02 16:42:23	9.53	32.34
			8/6/02 20:59:35	9.87	32.35	8/7/02 9:43:15	9.15	30.91	8/7/02 16:42:24	9.53	32,35
			8/6/02 20:59:36	9.88	32.35	8/7/02 9:43:16	9.15	30.94	8/7/02 16:42:25	9,53	32.35
			8/6/02 20:59:37	9.88	32.35	8/7/02 9:43:17 8/7/02 9:43:18	9,15 9,15	30.91 30.93	8/7/02 16:42:26 8/7/02 16:42:27	9.53 9.53	32.35 32.35
			8/6/02 20:59:38 8/6/02 20:59:39	9.88 9.88	32.37 32.35	8/7/02 9:43:19	9.15	30,91	8/7/02 16:42:28	9.53	32.35
			8/6/02 20:59:40	9.88	32.37	8/7/02 9:43:20	9.15	30.91	8/7/02 16:42:29	9.53	32.35
			8/6/02 20:59:41	9,88	32.35 32.35	8/7/02 9:43:21 8/7/02 9:43:22	9,15 9,15	30.93 30.91	8/7/02 16:42:30 8/7/02 16:42:31	9.54 9.53	32.35 32.35
			8/6/02 20:59:42 8/6/02 20:59:45	9.87 9.88	32.30	8/7/02 9:43:23	9.15	30.91	8/7/02 16:42:32	9.53	32.35
			8/6/02 20:59:45	9,88	32.37	8/7/02 9:43:24	9,15	30.91	8/7/02 16:42:33	9.53	32.35
			8/6/02 20:59:46	9.66 9.88	32.37 32.37	8/7/02 9:43:25 8/7/02 9:43:26	9,15 9,15	30,91 30,91	8/7/02 16:42:34 8/7/02 16:42:35	9.54 9.54	32.35 32,35
			8/6/02 20:59:47 8/6/02 20:59:47	9.88	32.37	8/7/02 9:43:27	9.15	30.91	8/7/02 16:42:36	9,54	32.37
			8/6/02 20:59:48	9.88	32.37	8/7/02 9:43:28	9.15	30.93	8/7/02 16:42:37	9.54	32.35 32.35
			8/6/02 20:59:49	9.88 9.88	32.37 32.37	8/7/02 9:43:29 8/7/02 9:43:30	9.15 9.15	30.93 30.93	8/7/02 16:42:38 8/7/02 16:42:39	9.53 9.53	32.33
			8/6/02 20:59:50 8/6/02 20:59:51	9.68	32.37	8/7/02 9:43:31	9.15	30.91	8/7/02 16:42:40	9.53	32.35
			8/6/02 20:59:52	9.88	32.37	B/7/02 9:43:32	9.15	30.93	8/7/02 16:42:41	9,53	32.35
			8/6/02 20:59:53	9.88 9.88	32.38 32.35	8/7/02 9:43:33 8/7/02 9:43:34	9.15 9.15	30.93 30.93	8/7/02 16:42:42 8/7/02 16:42:43	9.53 9.53	32.37 32.37
			8/6/02 20:59:54 8/6/02 20:59:55	9.88	32.35	8/7/02 9:43:35	9.15	30.93	8/7/02 16:42:44	9.54	32.35
			8/6/02 20:59:56	9.88	32.35	8/7/02 9:43:36	9.15	30,93	8/7/02 16:42:45	9.54	32.37
			8/6/02 20:59:57	9,88 9,88	32.35 32.37	8/7/02 9:43:37 8/7/02 9:43:38	9.15 9.15	30,91 30,93	8/7/02 16:42:46 8/7/02 16:42:47	9.54 9.54	32.35 32.37
			8/6/02 20:59:58 8/6/02 20:59:59	9.88	32.37	8/7/02 9:43:39	9.15	30.93	B/7/02 16:42:48	9.54	32.37
			8/6/02 21:00:00	9.88	32.37	8/7/02 9:43:42	9.15	30.93	8/7/02 16:42:49	9.54	32.35
			8/6/02 21:00:02	9.8B 9.8B	32,37 32.37	8/7/02 9:43:42 8/7/02 9:43:44	9.15 9.15	30.91 30.91	8/7/02 16:42:50 8/7/02 16:42:52	9.54 9.54	32.37 32.37
			8/6/02 21:00:04 8/6/02 21:00:06	9.86	32.37	8/7/02 9:43:46	9,15	30.93	8/7/02 16:42:54	9.54	32.35
			8/6/02 21:00:08	9.88	32.37	8/7/02 9:43:48	9,15	30.91	8/7/02 16:42:56	9.54 9.54	32.37 32.35
			8/6/02 21:00:10 8/6/02 21:00:12	9.88 9.88	32.37 32.38	8/7/02 9:43:50 8/7/02 9:43:52	9.15 9.15	30.91 30.93	8/7/02 16:42:58 8/7/02 16:43:00	9.54	32.35
			B/6/02 21:00:14	9.88	32,38	8/7/02 9:43:54	9.15	30.93	8/7/02 16:43:02	9.54	32.35
			8/6/02 21:00:16	9,89	32.37	8/7/02 9:43:56	9.15	30.91	8/7/02 16:43:05	9.54	32.37
			8/6/02 21:00:18 8/6/02 21:00:20	9.88 9.88	32.35 32.37	8/7/02 9:43:58 8/7/02 9:44:00	9.15 9.15	30.93 30.91	8/7/02 16:43:06 8/7/02 16:43:08	9.54 9.54	32.37 32.35
			8/6/02 21:00:22	9,88	32.37	8/7/02 9:44:02	9.15	30.91	8/7/02 16:43:10	9.54	32.37
			8/6/02 21:00:24	9.86	32.37	8/7/02 9:44:04	9.15	30.91	8/7/02 16:43:12	9.54	32.37
			8/6/02 21:00:26 8/6/02 21:00:28	9.89 9.89	32.37 32.37	8/7/02 9:44:06 8/7/02 9:44:08	9.15 9.15	30.91 30.93	8/7/02 16:43:14 8/7/02 16:43:16	9.54 9.54	32.37 32.34
			8/6/02 21:00:30	9.88	32.37	8/7/02 9:44:10	9,15	30.93	8/7/02 16:43:18	9.54	32.35
			8/6/02 21:00:32	9.88	32.38	8/7/02 9:44:12	9.15	30.91	8/7/02 16:43:20	9.54	32.34
			8/6/02 21:00:34 8/6/02 21:00:36	9.88 9.89	32.38 32.37	8/7/02 9:44:14 8/7/02 9:44:16	9.15 9.15	30.93 30.91	8/7/02 16:43:22 8/7/02 16:43:24	9.54 9.54	32.35 32.35
			8/6/02 21:00:36	9.66	32.37	8/7/02 9:44:18	9,15	30.91	8/7/02 16:43:26	9.54	32.35
			8/6/02 21:00:40	9.89	32.37	8/7/02 9:44:20	9.15	30.93	8/7/02 16:43:28	9.54 D.54	32.35
			8/6/02 21:00:42 8/6/02 21:00:45	9.89 9.89	32.39 32.38	8/7/02 9:44:22 8/7/02 9:44:24	9.15 9.15		8/7/02 16:43:30 8/7/02 16:43:32	9.54 9.54	32.35 32.37
			8/6/02 21:00:46	9.89	32.38	8/7/02 9:44:26	9.15	30.91	8/7/02 16:43:34	9.54	32.35
			8/6/02 21:00:48	9.89	32.37	8/7/02 9:44:28			8/7/02 16:43:36	9.54	32.35
			8/6/02 21:00:50 8/6/02 21:00:52	9.89 9.89	32,38 32,38	8/7/02 9:44:30 8/7/02 9:44:32			8/7/02 16:43:38 8/7/02 16:43:40	9.54 9.54	32.35 32.35
			8/6/02 21:00:54	9.89	32.3B	8/7/02 9:44:34	9,15	30,91	8/7/02 16:43:42	9.54	32,35
			8/6/02 21:00:56	9.89	32.38	8/7/02 9:44:36			8/7/02 16:43:44	9.54 9.54	
			8/6/02 21:00:58	9.89	32.39	8/7/02 9:44:38	9.15	30.91	8/7/02 16:43:46	3,04	32.31

	CRDT #23 Raw Data			Recovery #23 Raw Data			CRDT #24 Raw Data			Recovery #24 Raw Data		
	Date & Time	mw24a	mw24b	Date	mw24a	mw24b	Date	mw 24a	mw 24b	Date	mw 24a	mw 24b
L	Jate of Line	11112-40	10112-10	8/6/02 21:01:00	9.89	32.38	8/7/02 9:44:40	9.15	30.90	8/7/02 16:43:48	9.54	32.37
				B/6/02 21:01:02	9.89	32.37	8/7/02 9:44:42	9.15	30.93	8/7/02 16:43:50	9.54	32.37
				8/6/02 21:01:04	9.89	32.38	8/7/02 9:44:44	9.15	30.91	8/7/02 16:43:52	9.55 9.55	32.35 32.37
				8/6/02 21:01:06	9.89	32.38	8/7/02 9:44:46 8/7/02 9:44:48	9,15 9.15	30.93 30.91	8/7/02 16:43:54 8/7/02 16:43:56	9.55	32.35
				8/6/02 21:01:08 8/6/02 21:01:10	9.89 9,69	32.38 32.38	B/7/02 9:44:50	9.15	30.91	B/7/02 16:43:58	9.54	32.35
				8/6/02 21:01:12	9.89	32.38	8/7/02 9:44:52	9.15	30.93	8/7/02 16:44:00	9.54	32.37
				8/6/02 21:01:14	9,89	32.38	8/7/02 9:44:54	9.15	30.91	8/7/02 16:44:02	9.55	32.35
				8/6/02 21:01:16	9.89	32.38	8/7/02 9:44:56	9.15	30.91	8/7/02 16:44:04	9.54	32.37
				8/6/02 21:01:18	9.89	32.39	8/7/02 9:44:58	9.15	30.91 30.93	8/7/02 16:44:06 8/7/02 16:44:08	9.55 9.54	32.37 32.37
				8/6/02 21:01:20	9.90 9.90	32.39 32.38	8/7/02 9:45:01 8/7/02 9:45:02	9.15 9.15	30.93	8/7/02 16:44:10	9,55	32.37
				8/6/02 21:01:22 8/6/02 21:01:24	9.90 9.90	32.30	8/7/02 9:45:04	9,15	30.93	8/7/02 16:44:12	9.55	32.37
				8/6/02 21:01:26	9.90	32.38	8/7/02 9:45:06	9,15	30.91	B/7/02 16:44:14	9.55	32.37
				8/6/02 21:01:28	9.90	32.38	8/7/02 9:45:08	9.15	30.91	B/7/02 16:44:16	9.55	32.37
				8/6/02 21:01:30	9.90	32.38	8/7/02 9:45:10	9.15 9.15	30.91 30.91	8/7/02 16:44:18 8/7/02 16:44:20	9,55 9.65	32.37 32.37
				8/6/02 21:01:32	9,90 9.89	32.38 32.38	8/7/02 9:45:12 8/7/02 9:45:14	9.15	30.91	8/7/02 16:44:22	9.55	32,38
				8/6/02 21:01:34 8/6/02 21:01:36	9.89	32.38	8/7/02 9:45:16	9.15	30.93	8/7/02 16:44:24	9.55	32.37
				B/6/02 21:01:38	9.90	32.39	8/7/02 9:45:18	9.15	30,93	8/7/02 16:44:27	9.55	32.37
				8/6/02 21:01:40	9,90	32.39	8/7/02 9:45:20	9.15	30.90	8/7/02 16:44:28	9.55	32.38
				8/6/02 21:01:42	9.90	32.38	8/7/02 9:45:22	9.15 9.15	30.93 30.91	8/7/02 16:44:30 8/7/02 16:44:32	9.55 9,55	32.37 32.38
				8/6/02 21:01:44	9.90 9.90	32.39 32.38	8/7/02 9:45:24 8/7/02 9:45:26	9.15	30.91	B/7/02 16:44:34	9.55	32.37
				8/6/02 21:01:46 8/6/02 21:01:48	9.90	32.38	8/7/02 9:45:28	9.15	30.91	8/7/02 16:44:35	9.55	32.38
				8/6/02 21:01:50	9,90	32.38	8/7/02 9:45:30	9.15	30.91	8/7/02 16:44:38	9.55	32.37
				8/6/02 21:01:52	9.90	32.38	8/7/02 9:45:32	9.15	30.91	8/7/02 16:44:40	9.55 9.55	32,38 32.35
				8/6/02 21:01:54	9.90	32.39	8/7/02 9:45:34 8/7/02 9:45:36	9.15 9.15	30,91 30,91	8/7/02 16:44:42 8/7/02 16:44:44	9.55	32.35
				8/6/02 21:01:56 8/6/02 21:01:58	9.90 9.90	32.38 32.38	8/7/02 9:45:38	9.15	30.91	8/7/02 16:44:46	9,55	32.37
				8/6/02 21:02:00	9.90	32.38	8/7/02 9:45:40	9.15	30.91	8/7/02 16:44:48	9.55	32,37
				8/6/02 21:02:02	9,90	32.38	8/7/02 9:45:42	9.15	30.91	8/7/02 16:44:50	9,55	32.37
				8/6/02 21:02:04	9.90	32.39	8/7/02 9:45:44	9.15 9.15	30.90 30.91	8/7/02 16:44:52 8/7/02 16:44:54	9.55 9.55	32.37 32,37
				8/6/02 21:02:07	9.90 9.90	32.39 32.3 9	8/7/02 9:45:46 8/7/02 9:45:48	9.15	30.91	8/7/02 16:44:56	9.55	32,38
				8/6/02 21:02:08 8/6/02 21:02:10	9,90	32.39	8/7/02 9:45:50	9.15	30.91	8/7/02 16:44:58	9.56	32,37
				8/6/02 21:02:12	9,90	32.39	8/7/02 9:45:52	9.15	30.90	8/7/02 16:45:00	9.56	32.37
				8/6/02 21:02:14	9.90	32,40	8/7/02 9:45:54	9.15	30.91	8/7/02 16:45:02	9,56	32.37
				8/6/02 21:02:16	9.90	32.38	8/7/02 9:45:56	9.15 9.15	30.91 30.91	8/7/02 16:45:04 8/7/02 16:45:06	9.56 9.55	32.37 32.37
				8/6/02 21:02:18 8/6/02 21:02:20	9,90 9.91	32.40 32.39	8/7/02 9:45:58 8/7/02 9:46:00	9.15	30.93	8/7/02 15:45:08	9.56	32.37
				8/6/02 21:02:22	9.91	32.39	8/7/02 9:46:02	9.15	30.91	8/7/02 16:45:10	9,56	32.38
				8/6/02 21:02:24	9.90	32.39	8/7/02 9:46:04	9.15	30.91	8/7/02 16:45:12	9.56	32,38
				8/6/02 21:02:26	9,90	32.38	8/7/02 9:46:06	9.15	30,91	8/7/02 16:45:14	9.56 9.56	32.38 32.38
				8/6/02 21:02:28	9.91 9.90	32.39 32.38	8/7/02 9:46:08 8/7/02 9:46:10	9.15 9.15	30,91 30,93	8/7/02 16:45:16 8/7/02 16:45:18	9,56	32.38
				8/6/02 21:02:30 8/6/02 21:02:32	9.90	32.38	8/7/02 9:46:12	9,15	30.91	8/7/02 16:45:20	9.56	32.37
				- 8/6/02 21:02:34	9.90	32.39	8/7/02 9:46:14	9.15	30,93	8/7/02 16:45:22	9.56	32.38
				8/6/02 21:02:36	9,91	32.38	8/7/02 9:46:16	9,15	30.91	8/7/02 16:45:24	9.56	32.38
				8/6/02 21:02:38	9.90	32.40	B/7/02 9:46:18	9.15 9.15	30,91 30,93	8/7/02 16:45:26 8/7/02 16:45:28	9.56 9.56	32.38 32.37
				8/6/02 21:02:40 8/6/02 21:02:42	9,90 9.91	32.39 32.40	8/7/02 9:46:20 8/7/02 9:46:23	9.15	30.91	8/7/02 16:45:30	9.56	32.37
				8/6/02 21:02:44	9.90	32.40	8/7/02 9:46:24	9.15	30.93	8/7/02 16:45:32	9.56	32.38
				8/6/02 21:02:46	9.91	32.39	8/7/02 9:46:26	9.15	30,93	8/7/02 16:45:34	9.56	32,37
				8/6/02 21:02:48	9,91	32.39	8/7/02 9:46:28	9.15 9.15	30.93 30.91	8/7/02 16:45:36 8/7/02 16:45:38	9.56 9.56	32.38 32.38
				8/6/02 21:02:50 8/6/02 21:02:52	9.91 9.91	32.39 32.39	8/7/02 9:46:30 8/7/02 9:46:32	9.15	30.91	8/7/02 16:45:40	9.56	32,38
				B/6/02 21:02:54	9.91	32.39	8/7/02 9:46:34	9.15	30.91	8/7/02 16:45:42	9,56	32.38
				8/6/02 21:02:56	9.91	32.39	8/7/02 9:46:36	9.15	30,91	8/7/02 16:45:44	9.56	32.38
				8/6/02 21:02:58	9,91	32.39	8/7/02 9:46:38	9.15	30.91	8/7/02 16:45:46 8/7/02 16:45:49	9.56 9,56	32.38 32.38
				8/6/02 21:03:00 8/6/02 21:03:02	9.91 9.91	32.40 32.39	8/7/02 9:46:40 8/7/02 9:46:42	9.15 9.15	30.90 30.91	8/7/02 16:45:50	9,56	32.38
				8/6/02 21:03:02	9.91	32.39	8/7/02 9:46:44	9.15	30.91	8/7/02 16:45:52	9.56	32.38
				8/6/02 21:03:06	9.91	32.39	8/7/02 9:46:46	9.15	30.91	8/7/02 16:45:54	9.56	32.38
				8/6/02 21:03:08	9,91	32.39	8/7/02 9:46:48	9.15	30.90	8/7/02 16:45:56	9,56	32.38
				8/6/02 21:03:10	9.91	32.40	8/7/02 9:46:50 8/7/02 9:46:52	9.15 9.15	30.91 30.90	8/7/02 16:45:58 8/7/02 16:46:00	9.56 9.56	32,39 32.38
				8/6/02 21:03:12 8/6/02 21:03:14	9.91 9.91	32.39 32.40	8/7/02 9:46:54	9.15	30.90	8/7/02 16:46:02	9.56	32.3B
				8/6/02 21:03:14	9.91	32.39	8/7/02 9:46:56	9,15	30.91	8/7/02 16:46:04	9.56	32,38
				8/6/02 21:03:18	9.92	32.40	8/7/02 9:46:58	9.15	30.90	8/7/02 16:46:06	9.56	32.38
				8/6/02 21:03:20	9.91	32.40	8/7/02 9:47:00 8/7/02 9:47:02	9.15	30.90	8/7/02 16:46:08 8/7/02 16:46:10	9.56 9.56	32.38 32.38
				8/6/02 21:03:22 8/6/02 21:03:24	9.91 9.92	32.39 32.40	8/7/02 9:47:02 8/7/02 9:47:04	9.15 9.15	30.90 30.90	8/7/02 16:46:10	9.56	32.30
				8/6/02 21:03:24	9.92	32.40	8/7/02 9:47:04	9.15	30.90	8/7/02 16:46:14	9.56	32.39
				B/6/02 21:03:29	9,92	32.39	8/7/02 9:47:08	9,15	30,91	8/7/02 16:46:16	9.56	32.39
				8/6/02 21:03:30	9.92	32.40	8/7/02 9:47:10		30.91	8/7/02 16:46:18	9.56	32,39
				8/6/02 21:03:32	9.92	32.39 32.39	8/7/02 9:47:12 8/7/02 9:47:14	9.15 9.15	30,90 30,91	8/7/02 16:46:20 8/7/02 16:46:22	9.56 9.56	32.38 32.39
				8/6/02 21:03:34 8/6/02 21:03:36	9.92 9.92	32.39	8/7/02 9:47:14		30.91	8/7/02 16:46:22	9.56	32.39
				8/6/02 21:03:38	9,92	32.38	8/7/02 9:47:18		30.91	8/7/02 16:46:26	9.56	32.38
				8/6/02 21:03:40	9.92	32.39	8/7/02 9:47:20		30,90	8/7/02 16:46:28	9.56	32.38
				8/6/02 21:03:42	9.92	32.39	8/7/02 9:47:22	9.15	30.90	8/7/02 16:46:30	9.57	32.38

CRDT #23 Raw Data			Recovery #23 Raw Data			CRDT #24 Raw Data			Recovery #24 Raw Data		
Date & Time	mw24a	mw24b	Date	mw24a	mw24b	Date	mw 24a	mw 24b	Date	mw 24a	mw 24b
Date & Time	11112-74		8/6/02 21:03:44	9.92	32.40	8/7/02 9:47:24	9.15	30.91	B/7/02 16:46:32	9.57	32.39
			8/6/02 21:03:46	9.92	32.40	8/7/02 9:47:26	9.15	30.90	8/7/02 16:46:34	9.57	32.39
			8/6/02 21:03:48	9.92	32.39	8/7/02 9:47:28	9,15 9,15	30.91 30.91	6/7/02 16:46:36 8/7/02 16:46:38	9.57 9.57	32.39 32.38
			8/6/02 21:03:50	9.92 9.92	32.40 32.39	8/7/02 9:47:30 8/7/02 9:47:32	9.15	30.91	8/7/02 16:46:40	9.57	32.38
			8/6/02 21:03:52 8/6/02 21:03:54	9.92	32.39	8/7/02 9:47:34	9,15	30.91	8/7/02 16:46:42	9,57	32.38
			8/6/02 21:03:56	9.92	32.40	8/7/02 9:47:36	9,15	30.91	8/7/02 16:46:44	9.57	32.38
			8/6/02 21:03:58	9.92	32.39	8/7/02 9:47:38	9.15	30,90	8/7/02 16:46:46	9.57	32.38
			8/6/02 21:04:00	9.92	32.41	B/7/02 9:47:40	9.15	30.91	8/7/02 16:46:48	9.57	32.39
			8/6/02 21:04:02	9.92	32.40	8/7/02 9:47:42	9.15 9.15	30,91 30,91	8/7/02 16:46:50 8/7/02 16:46:52	9.57 9.57	32,38 32,39
			8/6/02 21:04:04 8/6/02 21:04:06	9.92 9.92	32.41 32.40	8/7/02 9:47:45 8/7/02 9:47:46	9,15	30.91	8/7/02 16:46:54	9.57	32.38
			8/6/02 21:04:08	9.92	32.40	8/7/02 9:47:48	9.15	30.91	8/7/02 16:46:56	9.57	32.38
			8/6/02 21:04:10	9.92	32.41	8/7/02 9:47:50	9.15	30.91	8/7/02 16:46:58	9.57	32.38
			8/6/02 21:04:12	9.92	32.40	8/7/02 9:47:52	9,15	30.91	8/7/02 16:47:00	9.57	32.38 32.39
			8/6/02 21:04:14	9.92	32.39	8/7/02 9:47:54	9.15 9.15	30.91 30.91	8/7/02 16:47:02 8/7/02 16:47:04	9.57 9.57	32.39
			8/6/02 21:04:16	9.92 9.92	32.40 32.39	8/7/02 9:47:56 8/7/02 9:47:58	9.15	30.90	8/7/02 16:47:06	9,58	32,38
			8/6/02 21:04:18 8/6/02 21:04:20	9.92	32.40	8/7/02 9:48:00	9.15	30.91	8/7/02 16:47:08	9.57	32.39
			8/6/02 21:04:22	9,92	32.40	8/7/02 9:48:02	9.15	30.91	8/7/02 16:47:11	9.57	32.39
			8/6/02 21:04:24	9.92	32.41	B/7/02 9:4B:04	9.15	30.91	8/7/02 16:47:12	9,58	32.39
			8/6/02 21:04:26	9.92	32.41	8/7/02 9:48:06	9.15 9.15	30.91 30.91	8/7/02 16:47:14 8/7/02 16:47:16	9,58 9.58	32.39 32.38
			8/6/02 21:04:28	9.92 9.92	32.40 32.40	8/7/02 9:48:08 8/7/02 9:48:10	9.15	30.90	8/7/02 16:47:18	9.58	32.39
			8/6/02 21:04:30 8/6/02 21:04:32	9.92	32.40	8/7/02 9:48:12	9.15	30.91	8/7/02 16:47:20	9.58	32.38
			8/6/02 21:04:34	9.92	32.40	8/7/02 9:48:14	9.15	30.91	8/7/02 16:47:22	9.58	32.38
			8/6/02 21:04:36	9.93	32.40	8/7/02 9:48:16	9.15	30,91	8/7/02 16:47:24	9.58	32,38
			8/6/02 21:04:38	9.92	32.40	8/7/02 9:48:18	9.15	30.91	8/7/02 16:47:26	9,58	32.39 32.39
			8/6/02 21:04:40	9.92	32.40	8/7/02 9:48:20 8/7/02 9:48:22	9.15 9.15	30.91 30.90	8/7/02 16:47:28 8/7/02 16:47:30	9.58 9.58	32.39
			8/6/02 21:04:42 8/6/02 21:04:44	9.92 9.92	32.41 32.41	8/7/02 9:48:24	9.15	30.90	8/7/02 16:47:32	9.58	32,38
			8/6/02 21:04:46	9.93	32.40	8/7/02 9:48:26	9.15	30,91	8/7/02 16:47:34	9.58	32,39
			8/6/02 21:04:48	9.92	32.41	8/7/02 9:48:28	9,15	30. 9 1	8/7/02 16:47:36	9,58	32.39
			8/6/02 21:04:51	9.92	32.40	8/7/02 9:48:30	9.15	30.90	8/7/02 16:47:38	9.58	32.39
			8/6/02 21:04:52	9.93	32.40	8/7/02 9:48:32	9.15 9.15	30.90 30.90	8/7/02 16:47:40 8/7/02 16:47:42	9.58 9,58	32.39 32.39
			8/6/02 21:04:54 8/6/02 21:04:56	9,93 9.92	32.41 32.41	8/7/02 9:48:34 8/7/02 9:48:36	9.15	30.90	8/7/02 16:47:44	9,58	32.39
			8/6/02 21:04:58	9.93	32.41	8/7/02 9:48:38	9.15	30,90	8/7/02 16:47:46	9.58	32.39
			8/6/02 21:05:00	9,93	32.41	8/7/02 9:48:40	9.15	30.90	8/7/02 16:47:48	9,58	32.38
			8/6/02 21:05:02	9.93	32.41	8/7/02 9:48:42	9.15	30.90	8/7/02 16:47:50	9,58	32.39
			8/6/02 21:05:04	9.93	32.41	8/7/02 9:48:44	9.15	30.90 30.91	8/7/02 16:47:52 8/7/02 16:47:54	9.58 9.58	32.39 32,39
			8/6/02 21:05:06	9.93 9.93	32.42 32.41	6/7/02 9:48:46 8/7/02 9:48:48	9.15 9.15	30.90	8/7/02 16:47:56	9,58	32.39
			B/6/02 21:05:08 8/6/02 21:05:10	9.93	32.41	8/7/02 9:48:50	9.15	30.90	8/7/02 16:47:58	9.58	32.39
			8/6/02 21:05:12	9,93	32.41	8/7/02 9:48:52	9.15	30.90	8/7/02 16:48:00	9.58	32,38
			8/6/02 21:05:14	9.93	32.41	8/7/02 9:48:54	9.15	30.91	8/7/02 16:48:02	9.58	32.39
			8/6/02 21:05:16	9.93	32.40	8/7/02 9:48:56	9.15	30,90	8/7/02 16:48:04 8/7/02 16:48:06	9.58 9.58	32.39 32.39
			8/6/02 21:05:18	9.93 9.93	32.40 32.40	8/7/02 9:48:58 8/7/02 9:49:00	9.15 9.15	30.90 30,91	8/7/02 16:48:08	9.58	32.39
			8/6/02 21:05:20 8/6/02 21:05:22	9.93	32.40	8/7/02 9:49:02	9,15	30.90	8/7/02 16:48:10	9.58	32,39
			8/6/02 21:05:24	9.93	32.40	8/7/02 9:49:04	9.15	30.91	8/7/02 16:48:12	9,56	32.38
			8/6/02 21:05:26	9.93	32.41	8/7/02 9:49:07	9.15	30.93	8/7/02 16:48:14	9.58	32.39
			8/6/02 21:05:28	9.93	32.40	8/7/02 9:49:08	9.15 9.15	30.93 30.91	8/7/02 16:48:16 8/7/02 16:48:18	9.58 9.59	32.39 32.39
			8/6/02 21:05:30	9.93 9.93	32.41 32.40	8/7/02 9:49:10 8/7/02 9:49:12	9.15	30,90	8/7/02 16:48:20	9.59	32.39
			8/6/02 21:05:32 8/6/02 21:05:34	9.93	32.40	8/7/02 9:49:14	9,15	30.91	8/7/02 16:48:22	9.59	32.39
			8/6/02 21:05:36	9.93	32.41	8/7/02 9:49:16	9,15	30.90	8/7/02 16:48:24	9.58	32.39
			8/6/02 21:05:38	9.93	32.40	8/7/02 9:49:18	9.15	30.91	8/7/02 16:48:26	9.59	32.39
			8/6/02 21:05:40	9.93	32.42	8/7/02 9:49:20	9.15 9.15	30,91 30,90	8/7/02 16:48:28 8/7/02 16:48:30	9.59 9.58	32.39 32.39
			8/6/02 21:05:42 8/6/02 21:05:44	9.93 9,93	32.40 32.41	8/7/02 9:49:22 B/7/02 9:49:24	9.15	30.90	8/7/02 16:48:33	9.59	32.39
			8/6/02 21:05:46	9.93	32.41	8/7/02 9:49:26	9.15	30,91	8/7/02 16:48:34	9.58	32.40
			8/6/02 21:05:4B	9.93	32.40	8/7/02 9:49:28	9.15	30.90	8/7/02 16:48:36	9.58	32,39
			8/6/02 21:05:50	9.93	32.41	8/7/02 9:49:30	9.15	30,91	8/7/02 16:48:38	9.58	32,39
			8/6/02 21:05:52	9.93	32.41	8/7/02 9:49:32 8/7/02 9:49:34	9.15 9.15	30,91 30.91	8/7/02 16:48:40 8/7/02 16:48:42	9.59 9.59	32.39 32.39
			8/6/02 21:05:54 8/6/02 21:05:56	9.93 9.93	32.41 32.41	8/7/02 9:49:36	9.15		8/7/02 16:48:44	9.58	32.39
			8/6/02 21:05:58	9,93	32.41	B/7/02 9:49:3B	9.15	30.91	8/7/02 16:48:46	9.58	32.39
			8/6/02 21:06:00	9.93	32.41	8/7/02 9:49:40	9.15	30.91	8/7/02 15:48:48	9.59	32,39
			8/6/02 21:06:02	9,93	32.40	8/7/02 9:49:42	9.15	30,91	8/7/02 16:48:50	9,59	32.39
			8/6/02 21:06:04	9.93	32.41	8/7/02 9:49:44 8/7/02 9:49:46	9,15 9.15	30.91 30.91	8/7/02 16:48:52 8/7/02 16:48:54	9.59 9.59	32.39 32.39
			8/6/02 21:06:06 8/6/02 21:06:08	9.93 9.93	32.41 32.42	8/7/02 9:49:48	9.15	30.91	8/7/02 16:48:54	9.59	32.39
			8/6/02 21:06:10			8/7/02 9:49:50	9,15		8/7/02 16:48:58	9,59	32.39
			8/6/02 21:06:13			8/7/02 9:49:52	9.15	30.90	8/7/02 16:49:00	9.59	32.39
			8/6/02 21:06:14	9.94	32.41	8/7/02 9:49:54	9.15		8/7/02 16:49:02	9.59	32.40
			8/6/02 21:06:16			8/7/02 9:49:56	9.15		8/7/02 16:49:04	9.59 9.59	32.39 32.39
			8/6/02 21:06:18	9.94 9.93		8/7/02 9:49:58 8/7/02 9:50:00	9.15 9.15		8/7/02 16:49:06 8/7/02 16:49:08	9.59	32.39
			8/6/02 21:06:20 8/6/02 21:06:22			8/7/02 9:50:00			8/7/02 16:49:10	9,59	32.39
			8/6/02 21:06:24			8/7/02 9:50:04	9,15		8/7/02 16:49:12	9.59	32.39
			8/6/02 21:06:26			8/7/02 9:50:06	9,15	30,90	8/7/02 16:49:14	9.59	32.39

CRDT #23 Raw Data			Recovery #23 Raw Data			CRDT #24 Raw Data			Recovery #24 Raw Data		
Date & Time	mw24a	mw24b	Date	mw24a	mw24b	Date	mw 24a	mw 24b	Date	mw 24a	mw 24b
540 4 1111			8/6/02 21:06:28	9.94	32.42	8/7/02 9:50:08	9.15	30.91	8/7/02 16:49:16	9.59 9.59	32.39 32.39
			8/6/02 21:06:30	9.94	32.41	8/7/02 9:50:10	9.15 9.15	30.90 30.91	8/7/02 16:49:18 8/7/02 16:49:20	9.59	32.39
			8/6/02 21:06:32	9.94	32.41 32.41	8/7/02 9:50:12 8/7/02 9:50:14	9.15	30.91	8/7/02 16:49:22	9.59	32.39
			8/6/02 21:06:34 8/6/02 21:06:36	9.94 9,94	32.40	8/7/02 9:50:16	9,15	30.91	8/7/02 16:49:24	9.59	32.39
			8/6/02 21:06:3B	9.94	32.40	8/7/02 9:50:18	9.15	30.91	8/7/02 16:49:26	9.59	32.39
			8/6/02 21:06:40	9.94	32.41	8/7/02 9:50:20	9.15	30.93	8/7/02 16:49:28	9.59	32.39
			8/6/02 21:06:42	9.94	32.41	8/7/02 9:50:22	9.15	30.91	8/7/02 16:49:30	9.59 9.59	32.39 32.39
			8/6/02 21:06:44	9.94	32.41	8/7/02 9:50:24	9.15 9.15	30.91 30.91	8/7/02 16:49:32 8/7/02 16:49:34	9.59	32.39
			8/6/02 21:06:46	9.94 9.94	32.41 32.42	8/7/02 9:50:26 8/7/02 9:50:29	9.15	30.90	8/7/02 16:49:36	9.59	32.40
			8/6/02 21:06:48 8/6/02 21:06:50	9.94	32.42	8/7/02 9:50:30	9,15	30.91	8/7/02 16:49:38	9.59	32.39
			8/6/02 21:06:52	9.94	32.42	8/7/02 9:50:32	9,15	30.91	8/7/02 16:49:40	9.59	32.39
			8/6/02 21:06:54	9.94	32.42	8/7/02 9:50:34	9.15	30.91	8/7/02 16:49:42	9.59	32.39
			8/6/02 21:06:56	9.94	32.42	8/7/02 9:50:36	9.15 9.15	30.91 30.91	8/7/02 16:49:44 8/7/02 16:49:46	9.59 9.59	32.40 32.39
			B/6/02 21:06:58	9.94	32.42 32.41	8/7/02 9:50:38 8/7/02 9:50:40	9.15	30.90	8/7/02 16:49:48	9.59	32.40
			8/6/02 21:07:00 8/6/02 21:07:02	9.94 9.94	32.41	8/7/02 9:50:42	9,15	30.93	8/7/02 16:49:50	9.59	32.39
			8/6/02 21:07:04	9.94	32.41	8/7/02 9:50:44	9.15	30.91	8/7/02 16:49:52	9.59	32.40
			8/6/02 21:07:06	9,94	32.41	B/7/02 9:50:46	9,15	30,91	8/7/02 16:49:55	9.59	32.40
			8/6/02 21:07:08	9.94	32.43	8/7/02 9:50:48	9.15	30.91 30.91	8/7/02 16:49:56 8/7/02 16:49:58	9.59 9.59	32.40 32.39
			8/6/02 21:07:10	9.94 9.94	32.43 32.42	8/7/02 9:50:50 8/7/02 9:50:52	9.15 9,15	30.91	8/7/02 16:50:00	9.59	32.40
			8/6/02 21:07:12 8/6/02 21:07:14	9.94	32.43	8/7/02 9:50:54	9.15	30.91	8/7/02 16:50:02	9.59	32.39
			8/6/02 21:07:16	9,94	32.42	8/7/02 9:50:56	9,15	30.91	8/7/02 16:50:04	9.59	32.39
			8/6/02 21:07:18	9.94	32.42	8/7/02 9:50:58	9.15	30.91	8/7/02 16:50:06	9,59	32.39
			8/6/02 21:07:20	9,94	32.43	8/7/02 9:51:00	9,15	30.91 30.91	8/7/02 16:50:08 8/7/02 16:50:10	9.59 9.59	32.40 32.39
			8/6/02 21:07:22	9.94 9.94	32.41 32.42	8/7/02 9:51:02 8/7/02 9:51:04	9,15 9,15	30.91	8/7/02 16:50:12	9,59	32.39
			8/6/02 21:07:24 8/6/02 21:07:26	9,94	32.41	8/7/02 9:51:06	9.15	30.91	8/7/02 16:50:14	9.59	32.39
			8/6/02 21:07:28	9.95	32.42	8/7/02 9:51:08	9,15	30.93	8/7/02 16:60:16	9.59	32.39
			8/6/02 21:07:30	9.94	32.42	8/7/02 9:51:10	9.15	30.91	8/7/02 16:50:18	9.59 9.59	32.39 32.39
			8/6/02 21:07:32	9.94	32.42	8/7/02 9:51:12 8/7/02 9:51:14	9.15 9.15	30.91 30.91	8/7/02 16:50:20 8/7/02 16:50:22	9.59	32.39
			8/6/02 21:07:35 8/6/02 21:07:36	9.94 9.95	32.41 32.42	8/7/02 9:51:16	9.15	30.91	8/7/02 16:50:24	9,59	32.39
			8/6/02 21:07:38	9.94	32.42	8/7/02 9:51:18	9.15	30.93	8/7/02 16:50:26	9.5 9	32.40
			8/6/02 21:07:40	9.95	32.41	8/7/02 9:51:20	9,15	30.91	8/7/02 16:50:28	9.60	32.39
			8/6/02 21:07:42	9.95	32.41	8/7/02 9:51:22	9.15 0.16	30.93 30.91	8/7/02 16:50:30 8/7/02 16:50:32	9.59 9.59	32.39 32.40
			8/6/02 21:07:44	9.94 9.94	32.41 32.41	8/7/02 9:51:24 8/7/02 9:51:26	9.15 9.15	30.91	8/7/02 16:50:34	9.59	32.40
			8/6/02 21:07:46 8/6/02 21:07:48	9.94	32.41	8/7/02 9:51:28	9,15	30.93	B/7/02 16:50:36	9.60	32.40
			8/6/02 21:07:50	9,94	32.41	8/7/02 9:51:30	9,15	30,90	8/7/02 16:50:38	9.59	32.40
			8/6/02 21:07:52	9.95	32.41	8/7/02 9:51:32	9.15	30.91	8/7/02 16:50:40	9.60 9.59	32.40 32.40
			8/6/02 21:07:54	9.95	32.41	8/7/02 9:51:34 8/7/02 9:51:36	9.15 9.15	30.91 30.91	8/7/02 16:50:42 8/7/02 16:50:44	9.59	32.40
			8/6/02 21:07:56 8/6/02 21:07:58	9.95 9.94	32.41 32.42	8/7/02 9:51:38	9.15	30.91	8/7/02 16:50:46	9.59	32.39
			8/6/02 21:08:00	9.94	32.41	8/7/02 9:51:40	9.15	30.91	8/7/02 16:50:48	9.60	32.40
			8/6/02 21:08:02	9.95	32.41	8/7/02 9:51:42	9.15	30.93	8/7/02 16:50:50	9.59	32.40
			8/6/02 21:08:04	9.95	32.42	8/7/02 9:51:44 8/7/02 9:51:46	9,15 9,15	30.91 30.91	8/7/02 16:50:52 8/7/02 16:50:54	9.60 9.60	32.40 32.39
			8/6/02 21:08:06	9.95 9.95	32.42 32.41	8/7/02 9:51:48	9.15	30.91	8/7/02 16:50:56	9,60	32.39
			8/6/02 21:08:08 8/6/02 21:08:10	9.94	32.42	B/7/02 9:51:51	9,15	30.91	8/7/02 16:50:58	9.60	32.40
			8/6/02 21:08:12	9.95	32.43	8/7/02 9:51:52	9.15	30,90	8/7/02 16:51:00	9.60	32.39
			8/6/02 21:08:14	9.95	32.43	8/7/02 9:51:54	9.15	30.91	8/7/02 16:51:02	9.60 9.60	32.40 32.39
			8/6/02 21:08:16 8/6/02 21:08:18	9.95 9.95	32.43 32.43	8/7/02 9:51:56 8/7/02 9:51:58	9.15 9.15	30.91 30.91	8/7/02 16:51:04 8/7/02 16:51:06	9.60 9,60	32.39
			8/6/02 21:08:10	9.95	32.43	8/7/02 9:52:00	9.15	30,91	8/7/02 16:51:08	9.60	32.40
			8/6/02 21:08:22	9.95	32,42	8/7/02 9:52:02	9.15	30.90	8/7/02 16:51:10	9.60	32.40
			8/6/02 21:08:24	9.95	32.42	8/7/02 9:52:04	9.15	30.91	8/7/02 16:51:12	9.60	32.39
			8/6/02 21:08:26	9.95	32.42	8/7/02 9:52:06 8/7/02 9:52:08	9.15 9.15	30.91 30.90	B/7/02 16:51:14 8/7/02 16:51:17	9,60 9.60	32.40 32.40
			8/6/02 21:08:28 8/6/02 21:08:30	9.95 9.95	32.41 32.43	8/7/02 9:52:08	9.15	30.90	8/7/02 16:51:18	9.60	32.40
			B/6/02 21:08:32	9.95	32,42	8/7/02 9:52:12	9.15	30.91	8/7/02 16:51:20	9.60	32.40
			8/6/02 21:08:34	9.95	32.42	8/7/02 9:52:14	9.15	30.91	8/7/02 16:51:22	9.60	32.40
			8/6/02 21:08:36	9.95	32.43	8/7/02 9:52:16	9.15		8/7/02 16:51:24	9.60	32.40 32.39
			8/6/02 21:08:38	9.95	32.43	8/7/02 9:52:18	9.15 9.15		8/7/02 16:51:26 8/7/02 16:51:28	9.60 9.60	32.39
			8/6/02 21:08:40 8/6/02 21:08:42	9.95 9.95	32.43 32.43	8/7/02 9:52:20 8/7/02 9:52:22	9.15		8/7/02 16:51:30	9.60	32.40
			8/6/02 21:08:44	9.95	32.43	8/7/02 9:52:24	9.15	30.91	8/7/02 16:51:32	9.60	32.40
			8/6/02 21:08:46	9.95	32.42	8/7/02 9:52:26	9,15		8/7/02 16:51:34	9.60	32.40
			8/6/02 21:08:48	9.95	32.43	8/7/02 9:52:28	9.15		8/7/02 16:51:36 8/7/02 16:51:38	9,60 9.60	32.40 32.40
			8/6/02 21:08:50	9.95 9.95	32.42 32.43	8/7/02 9:52:30 8/7/02 9:52:32	9.15 9.15		8/7/02 16:51:38	9.60	32.40
			8/6/02 21:08:52 8/6/02 21:08:54	9.95	32.43	8/7/02 9:52:34	9,15		8/7/02 16:51:42	9.60	32.41
		_	8/6/02 21:08:57	9.95	32.43	8/7/02 9:52:36	9,15	30.91	8/7/02 16:51:44	9.60	32.40
		-	8/6/02 21:08:58	9,95	32.42	8/7/02 9:52:38	9.15		8/7/02 16:51:46	9.60	32.41
			8/6/02 21:09:00	9.95	32.42	8/7/02 9:52:40	9.15		8/7/02 16:51:48 8/7/02 16:51:50	9.60 9.60	32.40 32.41
			8/6/02 21:09:02 8/6/02 21:09:04	9.95 9.95	32.42 32.43	8/7/02 9:52:42 8/7/02 9:52:44	9.15 9,15		B/7/02 16:51:50 B/7/02 16:51:52	9.60	32.41
			8/6/02 21:09:06	9.95	32,43	8/7/02 9:52:46	9.15		8/7/02 16:51:54	9.60	32.41
			8/6/02 21:09:08	9.96	32.42	8/7/02 9:52:48	9.15		8/7/02 16:51:56	9.60	32.40
			8/6/02 21:09:10	9.96	32.43	8/7/02 9:52:50	9.15	30.91	8/7/02 16:51:58	9.60	32.41

CRDT #23 Raw Data			Recovery #23 Raw Data			CRDT #24 Raw Data			Recovery #24 Raw Data		
Date & Time	mw24a	mw24b	Date	mw24a	mw24b	Date	mw 24a	mw 24b	Date	mw 24a	mw 24b
			8/6/02 21:09:12	9.96	32.43	8/7/02 9:52:52	9.15	30,91 30,91	8/7/02 16:52:00 8/7/02 16:52:02	9.60 9.60	32.41 32.40
			8/6/02 21:09:14	9,95	32.43	8/7/02 9:52:54 8/7/02 9:52:56	9.15 9.15	30.91	8/7/02 16:52:02	9.60	32.40
			8/6/02 21:09:16	9.96 9.95	32.43 32.43	8/7/02 9:52:58	9.15	30.91	8/7/02 16:52:06	9.60	32.41
			8/6/02 21:09:18 8/6/02 21:09:20	9.95	32.43	8/7/02 9:53:00	9.15	30.91	8/7/02 16:52:08	9.60	32.40
			8/6/02 21:09:22	9,96	32.43	8/7/02 9:53:02	9,15	30.91	8/7/02 16:52:10	9.60	32.40
			8/6/02 21:09:24	9.95	32.43	8/7/02 9:53:04	9.15	30.91	8/7/02 16:52:12	9,61	32.41
			8/6/02 21:09:26	9.96	32.43	8/7/02 9:53:06	9.15	30.91	8/7/02 16:52:14	9.60	32.41
			8/6/02 21:09:28	9.95	32.43	8/7/02 9:53:08	9.15	30.91	8/7/02 16:52:16	9.60	32.41 32.41
			8/6/02 21:09:30	9.95	32.43	8/7/02 9:53:10	9.15 9.15	30.90 30.91	8/7/02 16:52:18 8/7/02 16:52:20	9.61 9.60	32.40
			8/6/02 21:09:32	9.95 9.95	32.43 32.43	8/7/02 9:53:13 8/7/02 9:53:14	9.15	30.91	B/7/02 16:52:22	9.60	32.41
			8/6/02 21:09:34 8/6/02 21:09:36	9.95	32.43	8/7/02 9:53:16	9.15	30.91	8/7/02 16:52:24	9.60	32.41
			8/6/02 21:09:38	9.95	32.43	B/7/02 9:53:18	9.15	30.93	8/7/02 16:52:26	9.61	32.40
			8/6/02 21:09:40	9.95	32.43	8/7/02 9:53:20	9.15	30.91	8/7/02 16:52:28	9.60	32.40
			8/6/02 21:09:42	9.96	32.44	8/7/02 9:53:22	9.15	30.91	B/7/02 16:52:30	9,61	32.40 32.41
			8/6/02 21:09:44	9.96	32.43	8/7/02 9:53:24	9.15 9.15	30.91 30.93	8/7/02 16:52:32 8/7/02 16:52:34	9.61 9.61	32.41
			8/6/02 21:09:46	9.96	32.43 32.42	8/7/02 9:53:26 8/7/02 9:53:28	9,15	30.91	8/7/02 16:52:36	9.61	32,40
			8/6/02 21:09:48 8/6/02 21:09:50	9.96 9.96	32.42	8/7/02 9:53:30	9.15	30.91	8/7/02 16:52:39	9.60	32.41
			8/6/02 21:09:52	9,96	32,43	8/7/02 9:53:32	9.15	30.91	8/7/02 16:52:40	9.61	32.40
			8/6/02 21:09:54	9.96	32.42	B/7/02 9:53:34	9.15	30.90	8/7/02 16:52:42	9.61	32.40
			8/6/02 21:09:56	9.96	32.43	8/7/02 9:53:36	9.15	30.93	8/7/02 16:52:44	9.61	32.41
			8/6/02 21:09:58	9.96	32.42	8/7/02 9:53:38	9.15	30.91 30.91	8/7/02 16:52:46 8/7/02 16:52:48	9.61 9.61	32.40 32.40
			8/6/02 21:10:00	9.96	32.43	8/7/02 9:53:40 8/7/02 9:53:45	9.15 9.15	30.91	8/7/02 16:52:50	9.61	32.40
			8/6/02 21:10:05 8/6/02 21:10:10	9.96 9.96	32.42 32.43	8/7/02 9:53:50	9.15	30.90	8/7/02 16:52:55	9.60	32.40
			8/6/02 21:10:15	9,96	32.42	8/7/02 9:53:55	9.15	30.90	8/7/02 16:53:00	9,61	32.40
			8/6/02 21:10:20	9.96	32,43	8/7/02 9:54:00	9.15	30.90	8/7/02 16:53:05	9.61	32.40
			8/6/02 21:10:25	9.97	32.43	8/7/02 9:54:05	9.15	30,90	8/7/02 16:53:10	9.61	32.40
			8/6/02 21:10:30	9.97	32.43	8/7/02 9:54:10	9.15	30.91	8/7/02 16:53:15	9.61 9.61	32.40 32.40
			8/6/02 21:10:35	9.96	32.44	8/7/02 9:54:15	9.15 9.15	30.91 30.91	8/7/02 16:53:20 8/7/02 16:53:25	9.61	32.40
			8/6/02 21:10:40	9,97 9,96	32.42 32.43	8/7/02 9:54:20 8/7/02 9:54:25	9.15	30.91	8/7/02 16:53:30	9.61	32.40
			8/6/02 21:10:45 8/6/02 21:10:50	9.97	32.43	8/7/02 9:54:30	9.15	30.90	8/7/02 16:53:35	9.61	32.40
		•	8/6/02 21:10:55	9.97	32.43	8/7/02 9:54:35	9.15	30.91	8/7/02 16:53:40	9,61	32.40
			8/6/02 21:11:00	9.97	32.42	8/7/02 9:54:40	9,15	30.91	8/7/02 16:53:45	9.61	32,41
			8/6/02 21:11:05	9.97	32,44	8/7/02 9:54:45	9.15	30.91	8/7/02 16:53:50	9.61	32.40 32.40
			8/6/02 21:11:10	9.97	32.43	6/7/02 9:54:50 B/7/02 D/E4/EF	9,15 9,15	30.91 30.90	8/7/02 16:53:55 8/7/02 16:54:00	9.61 9.62	32.40
			8/6/02 21:11:15	9.97 9 <i>.</i> 97	32.43 32.44	8/7/02 9:54:65 8/7/02 9:55:00	9.15	30.93	8/7/02 16:54:05	9.61	32.41
			8/6/02 21:11:20 8/6/02 21:11:25	9.97	32.44	8/7/02 9:55:05	9.15	30.93	8/7/02 16:54:10	9.62	32.41
			8/6/02 21:11:30	9.97	32.42	8/7/02 9:55:10	9,15	30.91	8/7/02 16:54:15	9.61	32.42
			8/6/02 21:11:35	9.97	32.44	8/7/02 9:55:15	9,15	30.91	8/7/02 16:54:20	9.62	32.40
			8/6/02 21:11:40	9.97	32,43	8/7/02 9:55:20	9.15	30.91	8/7/02 16:54:25	9.61	32,41
			8/6/02 21:11:45	9.97	32.44	8/7/02 9:55:25	9,15	30.90	8/7/02 16:54:30 8/7/02 16:54:35	9.62 9.62	32.41 32.41
			8/6/02 21:11:50	9.97	32.43 32,44	8/7/02 9:55:30 8/7/02 9:55:35	9.15 9.15	30.91 30.91	8/7/02 16:54:40	9.62	32.40
			8/6/02 21:11:55 8/6/02 21:12:00	9.97 9.97	32,44	8/7/02 9:55:40	9.15	30.90	8/7/02 16:54:45	9,62	32.42
			8/6/02 21:12:05	9.98	32.43	8/7/02 9:55:45	9.15	30.91	8/7/02 16:54:50	9.62	32.41
			8/6/02 21:12:10	9.97	32.44	8/7/02 9:55:50	9.15	30,91	B/7/02 16:54:55	9.62	32.41
			8/6/02 21:12:15	9,98	32.43	8/7/02 9:55:55	9.15	30.91	8/7/02 16:55:00	9.62	32.41
			8/6/02 21:12:20	9.97	32,44	8/7/02 9:56:00	9.15	30.91 30.91	8/7/02 16:55:05 8/7/02 16:55:10	9.62 9.62	32.41 32.42
			8/6/02 21:12:25	9.97	32.44	8/7/02 9:56:05 8/7/02 9:56:10	9.15 9.15	30.91	8/7/02 16:55:15	9.62	32.42
			8/6/02 21:12:30 8/6/02 21:12:35	9.97 9.98	32.44 32.44	8/7/02 9:56:15	9.15	30.93	8/7/02 16:55:20	9.62	32.41
			8/6/02 21:12:40	9,98	32.43	8/7/02 9:56:20	9.15	30.91	8/7/02 16:55:25	9.62	32.40
			8/6/02 21:12:45	9.98	32.44	8/7/02 9:56:25	9.15	30.93	8/7/02 16:55:30	9.62	32.41
			8/6/02 21:12:50	9.98	32.44	8/7/02 9:56:30	9,15	30.91	8/7/02 16:55:35	9.62	32.42
			8/6/02 21:12:55	9.98	32.44	8/7/02 9:56:35	9.15	30.93 30.91	8/7/02 16:55:40 8/7/02 16:55:45	9.62 9.62	32.42 32.41
			8/6/02 21:13:00 8/6/02 21:13:05	9.98 9.98	32.44 32.44	8/7/02 9:56:40 8/7/02 9:56:45	9.15 9.15	30.93	8/7/02 16:55:50	9.62	32.41
			8/6/02 21:13:03	9.98	32.45	8/7/02 9:56:50	9.15	30.90	8/7/02 16:55:55	9.62	32.41
			8/6/02 21:13:15	9.98	32.45	8/7/02 9:56:55	9,15	30.91	8/7/02 16:56:00	9.62	32.40
			8/6/02 21:13:20	9,98	32.44	8/7/02 9:57:00	9.15	30.91	8/7/02 16:56:05	9,62	32.41
			8/6/02 21:13:25	9.98	32.45	8/7/02 9:57:05	9.15	30.90	8/7/02 16:56:10	9.62	32.43
			8/6/02 21:13:30	9.98	32.45	8/7/02 9:57:10	9.15	30,93	8/7/02 16:56:15	9.62	32.41 32.41
			8/6/02 21:13:35	9.98	32.44	8/7/02 9:57:15 8/7/02 9:57:20	9,15 9,15	30.91 30.91	8/7/02 16:56:20 8/7/02 16:56:25	9.63 9.62	32.41
			8/6/02 21:13:40 8/6/02 21:13:45	9,98 9,98	32.43 32.44	8/7/02 9:57:25	9.15	30.91	8/7/02 16:56:30	9.62	32.41
			8/6/02 21:13:50	9.98	32.44	8/7/02 9:57:30	9.15	30.91	8/7/02 16:56:35	9.62	32.41
			8/6/02 21:13:55	9.98	32.45	8/7/02 9:57:35	9.15	30,93	8/7/02 16:56:40	9.62	32.42
			8/6/02 21:14:00	9.98	32.45	8/7/02 9:57:40	9.15	30.91	8/7/02 16:56:45	9.62	32.42
			8/6/02 21:14:05	9.98	32.45	8/7/02 9:57:45	9.15	30.91	8/7/02 16:56:50	9.62	32.41
			8/6/02 21:14:10	9.98	32.44 32.44	8/7/02 9:57:50 8/7/02 9:57:55	9.15 9.15	30.91 30.91	8/7/02 16:56:55 8/7/02 16:57:00	9,63 9.63	32.42 32.41
			8/6/02 21:14:15 8/6/02 21:14:20	9.98 9.98	32.44 32.45	8/7/02 9:58:00	9.15		8/7/02 16:57:05	9.63	32.43
			8/6/02 21:14:20	9,99	32.45	8/7/02 9:58:05	9.15		8/7/02 16:57:10	9,63	32.41
			8/6/02 21:14:30	9.99	32.44	8/7/02 9:58:10	9.15		8/7/02 16:57:15	9.63	32.42
			8/6/02 21:14:35	9,99	32.44	8/7/02 9:58:15	9.15		8/7/02 16:57:20	9.63	32.41
			8/6/02 21:14:40	9.99	32.43	8/7/02 9:58:20	9.15		8/7/02 16:57:25	9.63	32.41
			8/6/02 21:14:45	9,99	32.44	8/7/02 9:58:25	9.15	30,91	8/7/02 16:57:30	9.63	32.41

ł

CRDT #23 Raw Data			Recovery #23 Raw Data			CRDT #24 Raw Data			Recovery #24 Raw Data		
Date & Time	mw24a	mw24b	Date	mw24a	mw24b	Date	mw 24a	mw 24b	Date	mw 24a	mw 24b
			8/6/02 21:14:50	9.98	32.44	8/7/02 9:58:30	9.15	30.93	8/7/02 16:57:35	9.63 9.63	32.42 32.42
			8/6/02 21:14:55	9.99	32,45 32.44	8/7/02 9:58:35 8/7/02 9:58:40	9.15 9.15	30.93 30.93	8/7/02 16:57:40 8/7/02 16:57:45	9.63	32,41
			8/6/02 21:15:00 8/6/02 21:15:05	9.99 9,99	32.44	8/7/02 9:58:45	9.15	30,91	8/7/02 16:57:50	9.63	32.41
			B/6/02 21:15:10	9.99	32.45	8/7/02 9:58:50	9.15	30.91	8/7/02 16:57:55	9.63	32.41
			8/6/02 21:15:15	9.99	32.45	8/7/02 9:58:55	9.15	30.91	8/7/02 16:58:00	9.63	32.41
			8/6/02 21:15:20	9.99	32.44	8/7/02 9:59:00	9,15	30.91	8/7/02 16:58:05	9.63 9.63	32.42 32.42
			8/6/02 21:15:25	9.99	32.44	8/7/02 9:59:05 8/7/02 9:59:10	9.15 9.15	30.91 30.93	8/7/02 16:58:10 8/7/02 16:58:15	9.63	32.42
			8/6/02 21:15:30 8/6/02 21:15:35	9.99 9,99	32.45 32.44	8/7/02 9:59:15	9,15	30.91	8/7/02 16:58:20	9.63	32.42
			8/6/02 21:15:40	9.99	32.44	8/7/02 9:59:20	9.15	30.90	8/7/02 16:58:25	9.63	32.41
			8/6/02 21:15:45	9,99	32.44	8/7/02 9:59:25	9.15	30.91	8/7/02 16:5B:30	9,63	32.41
			8/6/02 21:15:50	9.99	32.44	8/7/02 9:59:30 8/7/02 9:59:35	9.15 9.15	30.91 30.93	6/7/02 16:58:35 8/7/02 16:58:40	9.64 9.64	32.43 32.41
			8/6/02 21:15:55 8/6/02 21:16:00	9,99 9.99	32.45 32.45	8/7/02 9:59:40	9.15	30.91	8/7/02 16:58:45	9.63	32.41
			8/6/02 21:16:05	9.99	32.44	8/7/02 9:59:45	9,15	30.90	8/7/02 16:58:50	9.63	32.41
			8/6/02 21:16:10	9,99	32.45	8/7/02 9:59:50	9.15	30.91	8/7/02 16:58:55	9.63	32.42
			8/6/02 21:16:15	9.99	32.46	B/7/02 9:59:55	9.15	30,91	8/7/02 16:59:00 8/7/02 16:59:05	9.63 9.64	32.41 32.43
			8/6/02 21:16:20	9.99 9.99	32.44 32.45	8/7/02 10:00:00 8/7/02 10:00:05	9.15 9.15	30.91 30.91	8/7/02 16:59:10	9.63	32.42
			8/6/02 21:16:25 8/6/02 21:16:30	9,99	32.46	8/7/02 10:00:10	9.15	30,91	8/7/02 16:59:15	9.64	32.43
			8/6/02 21:16:35	9,99	32.46	B/7/02 10:00:15	9.15	30.91	B/7/02 16:59:20	9.63	32.42
			8/6/02 21:16:40	9.99	32.44	8/7/02 10:00:20	9.15	30.91	8/7/02 16:59:25	9.63	32.42
			8/6/02 21:16:45	10.00	32.46	8/7/02 10:00:25	9.15	30.91 30.93	8/7/02 16:59:30 8/7/02 16:59:35	9.64 9.64	32.43 32.41
			8/6/02 21:16:50 8/6/02 21:16:55	9.99 10.00	32.45 32.45	8/7/02 10:00:30 8/7/02 10:00:35	9.15 9.15	30.93	8/7/02 16:59:40	9,63	32.42
			8/6/02 21:16:55	10.00	32.45	8/7/02 10:00:40	9.15	30.91	8/7/02 16:59:45	9.64	32.41
			8/6/02 21:17:05	10.00	32.46	8/7/02 10:00:45	9,15	30.93	8/7/02 16:59:50	9.64	32.42
			8/6/02 21:17:10	10.00	32.45	8/7/02 10:00:50	9.15	30.93	8/7/02 16:59:55	9,64	32.43 32.43
			8/6/02 21:17:15	10.00	32.44	8/7/02 10:00:55	9.15 9.15	30.91 30,91	8/7/02 17:00:00 8/7/02 17:00:05	9.64 9,64	32.43
			8/6/02 21:17:20 8/6/02 21:17:25	10.00 10.00	32.46 32.45	8/7/02 10:01:00 8/7/02 10:01:05	9.15	30.90	8/7/02 17:00:10	9.64	32.42
			8/6/02 21:17:30	10.00	32.44	8/7/02 10:01:10	9.15	30.91	8/7/02 17:00:15	9.64	32.42
			8/6/02 21:17:35	10.00	32.45	8/7/02 10:01:15	9.15	30,93	8/7/02 17:00:20	9,64	32.42
			8/6/02 21:17:40	10.01	32.44	8/7/02 10:01:20	9.15	30.93	8/7/02 17:00:25	9.64 9.64	32.42 32.43
			8/6/02 21:17:45	10.00	32.45	8/7/02 10:01:25 8/7/02 10:01:30	9,15 9,15	30,93 30,91	8/7/02 17:00:30 8/7/02 17:00:35	9,64	32.43
			8/6/02 21:17:50 8/6/02 21:17:55	10.00 10.01	32.45 32.46	8/7/02 10:01:35	9,15	30.91	B/7/02 17:00:40	9.64	32.43
			8/6/02 21:18:00	10.00	32.45	8/7/02 10:01:40	9.15	30,93	8/7/02 17:00:45	9,64	32.43
			8/6/02 21:18:05	10.00	32.46	8/7/02 10:01:45	9.15	30.93	8/7/02 17:00:50	9.64	32.43
			8/6/02 21:18:10	10.00	32.46	8/7/02 10:01:50	9,15	30.93 30.91	8/7/02 17:00:55 8/7/02 17:01:00	9.64 9.64	32.43 32.43
			8/6/02 21:18:15	10.01 10.00	32.46 32.46	8/7/02 10:01:55 8/7/02 10:02:00	9.15 9.15	30.91	8/7/02 17:01:05	9.64	32.42
			8/6/02 21:18:20 8/6/02 21:18:25	10.00	32.45	8/7/02 10:02:05	9.15	30.91	8/7/02 17:01:10	9.64	32.43
			8/6/02 21:18:30	10.01	32.45	8/7/02 10:02:10	9.15	30.93	8/7/02 17:01:15	9.64	32.43
			8/6/02 21:18:35	10.01	32.46	8/7/02 10:02:15	9.15	30.91	8/7/02 17:01:20	9.64	32.42
			8/6/02 21:18:40	10.01	32.46	8/7/02 10:02:20 8/7/02 10:02:25	9.15 9.15	30.93 30.91	8/7/02 17:01:25 8/7/02 17:01:30	9.64 9.64	32.44 32.43
			8/6/02 21:18:45 8/6/02 21:18:50	10.01 10.01	32.46 32.46	8/7/02 10:02:30	9.15	30.93	8/7/02 17:01:35	9.64	32.43
			8/6/02 21:18:55	10.01	32,45	8/7/02 10:02:35	9.15	30,93	8/7/02 17:01:40	9,64	32.43
			8/6/02 21:19:00	10.01	32.46	8/7/02 10:02:40	9.15	30.91	8/7/02 17:01:45	9.64	32.43
			8/6/02 21:19:05	10.01	32.46	8/7/02 10:02:45	9,15	30.93	8/7/02 17:01:50 8/7/02 17:01:55	9.64 9.64	32.42 32.43
			8/6/02 21:19:10 8/6/02 21:19:15	10,01 10.01	32.46 32.46	8/7/02 10:02:50 8/7/02 10:02:55	9,15 9.15	30.91 30.90	8/7/02 17:02:00	9,64	32.42
			8/6/02 21:19:10	10.01	32.46	8/7/02 10:02:00	9.15	30.90	B/7/02 17:02:05	9.64	32.43
			8/6/02 21:19:25	10.01	32.45	8/7/02 10:03:05	9.15	30.91	8/7/02 17:02:10	9.64	32.42
			8/6/02 21:19:30	10.01	32.46	8/7/02 10:03:10	9.15	30.91	8/7/02 17:02:15	9.64 9.65	32.43 32.42
			8/6/02 21:19:35		32.45 32.45	8/7/02 10:03:15 8/7/02 10:03:20	9.15 9.15	30.91 30.91	8/7/02 17:02:20 8/7/02 17:02:25	9.65	32.42
			8/6/02 21:19:40 8/6/02 21:19:45	10.01 10.01	32.45 32.46	8/7/02 10:03:25	9,15	30.91	8/7/02 17:02:30	9.65	32.42
			8/6/02 21:19:50	10.01	32.45	8/7/02 10:03:30	9.15	30.93	8/7/02 17:02:35	9.65	32.43
			8/6/02 21:19:55	10.01	32.46	8/7/02 10:03:35	9.15	30.90	8/7/02 17:02:40	9.64	32.42
			8/6/02 21:20:00	10.01	32.46	8/7/02 10:03:40	9.15	30.91	8/7/02 17:02:45 8/7/02 17:02:50	9.65 9.65	32.43 32.42
			8/6/02 21:20:10 8/6/02 21:20:20	10.01 10.02	32.47 32.46	8/7/02 10:03:50 8/7/02 10:04:00	9,15 9.15	30.91 30.91	8/7/02 17:03:00	9.65	32.43
			8/6/02 21:20:30	10.01	32.46	8/7/02 10:04:10	9.15	30.91	8/7/02 17:03:10	9.65	32.43
			8/6/02 21:20:40	10.01	32.47	8/7/02 10:04:20	9.15	30.90	8/7/02 17:03:20	9,66	32.42
			8/6/02 21:20:50	10,02	32.45	8/7/02 10:04:30	9.15	30.90	8/7/02 17:03:30	9.65	32.43
			8/6/02 21:21:00	10.02	32.45 32.45	8/7/02 10:04:40 8/7/02 10:04:50	9.15 9.15		8/7/02 17:03:40 8/7/02 17:03:50	9.65 9.65	32.42 32.43
			8/6/02 21:21:10 8/6/02 21:21:20	10.02 10.02	32.45	8/7/02 10:04:50	9.15	30.91	B/7/02 17:04:00	9,66	32.42
			8/6/02 21:21:30		32.46	8/7/02 10:05:10	9.15		8/7/02 17:04:10	9.65	32.43
			8/6/02 21:21:40	10.02	32.46	8/7/02 10:05:20	9.15		8/7/02 17:04:20	9.66	32.42
			8/6/02 21:21:50	10.02	32.46	8/7/02 10:05:30	9,15		8/7/02 17:04:30	9.66	32.43 32.43
			8/6/02 21:22:00	10.02	32.47 32.46	8/7/02 10:05:40 8/7/02 10:05:50	9.15 9.15		8/7/02 17:04:40 8/7/02 17:04:50	9,66 9,66	32.43
			8/6/02 21:22:10 8/6/02 21:22:20	10.02 10.02	32.45	8/7/02 10:06:00	9,15		8/7/02 17:05:00	9.66	32.43
			8/6/02 21:22:30	10.02	32.47	8/7/02 10:06:10	9.15	30,93	8/7/02 17:05:10	9.66	32.43
			8/6/02 21:22:40	10.03	32.47	8/7/02 10:06:20	9,15		8/7/02 17:05:20	9.66	32.43
			8/6/02 21:22:50		32.47	8/7/02 10:06:30	9.15		8/7/02 17:05:30 8/7/02 17:05:40	9.66 9.66	32.43 32.42
			8/6/02 21:23:00 8/6/02 21:23:10		32.46 32.46	8/7/02 10:06:40 8/7/02 10:06:50	9.15 9.15		8/7/02 17:05:50	9,66 9,66	32.42
			0/0/02 21.20:10	,0,00	02.70		0.10				

ζ.

CRDT #23 Raw Data			Recovery #23 Raw Data			CRDT #24 Raw Data			Recovery #24 Raw Data		
Date & Time	mw24a	mw24b	Date	mw24a	mw24b	Date	mw 24a	mw 24b	Date	mw 24a	mw 24b
Date & Fille	1000-12		8/6/02 21:23:20	10,03	32.46	8/7/02 10:07:00	9.15	30,93	8/7/02 17:06:00	9.66	32.43
			8/6/02 21:23:30	10.03	32.46	8/7/02 10:07:10	9.15 9.15	30.91 30.91	8/7/02 17:06:10 8/7/02 17:06:20	9.66 9.66	32.42 32.43
			8/6/02 21:23:40 8/6/02 21:23:50	10.03 10.03	32.47 32.46	8/7/02 10:07:20 8/7/02 10:07:30	9.15	30.93	8/7/02 17:06:30	9.66	32.44
			8/6/02 21:23:50	10.03	32.46	8/7/02 10:07:40	9.15	30.91	8/7/02 17:06:40	9.66	32.44
			8/6/02 21:24:10	10.03	32.47	B/7/02 10:07:50	9.15	30.91	8/7/02 17:06:50	9.67	32.43
			8/6/02 21:24:20	10.03	32.47	8/7/02 10:08:00	9.15	30.93	8/7/02 17:07:00	9.66	32.43 32.42
			8/6/02 21:24:30	10.03	32.48	8/7/02 10:08:10	9.15 9.15	30.93 30.91	8/7/02 17:07:10 8/7/02 17:07:20	9.66 9.67	32.42
			8/6/02 21:24:40 8/6/02 21:24:50	10.04 10.03	32.47 32.47	8/7/02 10:08:20 8/7/02 10:08:30	9,15	30.91	8/7/02 17:07:30	9.67	32.42
			8/6/02 21:25:00	10.03	32.46	8/7/02 10:08:40	9.15	30.91	8/7/02 17:07:40	9.67	32.43
			8/6/02 21:25:10	10.04	32.46	6/7/02 10:08:50	9,15	30.91	8/7/02 17:07:50	9.67	32.43
			8/6/02 21:25:20	10.03	32.47	8/7/02 10:09:00	9.15 9.15	30.91 30.90	8/7/02 17:08:00 8/7/02 17:08:10	9.67 9.67	32.44 32.43
			8/6/02 21:25:30 8/6/02 21:25:40	10.04 10.03	32.48 32.48	8/7/02 10:09:10 8/7/02 10:09:20	9.16	30.91	8/7/02 17:08:20	9.67	32.43
			8/6/02 21:25:50	10.03	32.47	8/7/02 10:09:30	9.15	30.91	8/7/02 17:08:30	9.67	32.43
			8/6/02 21:26:00	10.04	32.47	8/7/02 10:09:40	9,15	30.91	8/7/02 17:08:40	9.67	32.43
			8/6/02 21:26:10	10.04	32.48	8/7/02 10:09:50	9.15	30,91	8/7/02 17:08:50	9.67	32.42 32.43
			8/6/02 21:26:20	10.04	32.47	8/7/02 10:10:00	9.15 9.16	30.91 30.91	6/7/02 17:09:00 8/7/02 17:09:10	9.67 9.67	32.43
			8/6/02 21:26:30 8/6/02 21:26:40	10.05 10.04	32.47 32.46	8/7/02 10:10:10 8/7/02 10:10:20	9.15	30,93	8/7/02 17:09:20	9.67	32.43
			8/6/02 21:26:50	10.04	32.47	8/7/02 10:10:30	9.15	30.90	8/7/02 17:09:30	9 .67	32.43
			8/6/02 21:27:00	10.04	32.48	8/7/02 10:10:40	9.15	30.91	8/7/02 17:09:40	9.67	32.43
			8/6/02 21:27:10	10.05	32.47	8/7/02 10:10:50	9,15	30,91	8/7/02 17:09:50	9.67	32.43
			8/6/02 21:27:20	10.04	32.48	8/7/02 10:11:00	9,15	30,91	8/7/02 17:10:00 8/7/02 17:10:10	9.67 9.68	32.43 32.43
			8/6/02 21:27:30	10.04	32.47	6/7/02 10:11:10 8/7/02 10:11:20	9.15 9.15	30.93 30.91	8/7/02 17:10:20	9.67	32.44
			8/6/02 21:27:40 8/6/02 21:27:50	10.04 10.05	32.48 32.48	8/7/02 10:11:30	9.15	30,91	8/7/02 17:10:30	9.67	32.43
			8/6/02 21:28:00	10.05	32.48	8/7/02 10:11:40	9.15	30.93	8/7/02 17:10:40	9.67	32.43
			8/6/02 21:28:10	10.05	32.48	8/7/02 10:11:50	9.15	30.93	8/7/02 17:10:50	9.67	32.44
			8/6/02 21:28:20	10.05	32.47	8/7/02 10:12:00	9.15	30.91	8/7/02 17:11:00 8/7/02 17:11:10	9.67 9.68	32.44 32.44
			8/6/02 21:28:30	10.05	32.47	8/7/02 10:12:10 8/7/02 10:12:20	9.15 9.15	30.91 30.91	8/7/02 17:11:20	9.68	32.43
			8/6/02 21:28:40 8/6/02 21:28:50	10.05 10.05	32.47 32.47	6/7/02 10:12:30	9.15	30.91	8/7/02 17:11:30	9.67	32.43
			8/6/02 21:29:00	10.05	32.48	8/7/02 10:12:40	9.15	30.93	8/7/02 17:11:40	9.68	32.44
			8/6/02 21:29:10	10.05	32.47	8/7/02 10:12:50	9,15	30.93	B/7/02 17:11:50	9.68	32.43
			8/6/02 21:29:20	10.05	32.47	8/7/02 10:13:00	9,15	30.91	8/7/02 17:12:00	9.68	32.43 32.43
			8/6/02 21:29:30	10.05	32.47	8/7/02 10:13:10	9.15 9.15	30.93 30.91	8/7/02 17:12:10 8/7/02 17:12:20	9.68 9.68	32.43
			8/6/02 21:29:40 8/6/02 21:29:50	10.05 10.05	32.47 32.48	8/7/02 10:13:20 8/7/02 10:13:30	9.15	30.90	8/7/02 17:12:30	9.68	32.43
			8/6/02 21:29:30	10.05	32.48	8/7/02 10:13:40	9,16	30.91	8/7/02 17:12:40	9.68	32,43
			8/6/02 21:30:10	10.05	32.48	8/7/02 10:13:50	9.15	30.90	8/7/02 17:12:50	9.68	32.44
			8/6/02 21:30:20	10.05	32.48	8/7/02 10:14:00	9.16	30.90	8/7/02 17:13:00	9.6B	32.44
			8/6/02 21:30:30	10.06	32.48	8/7/02 10:14:10	9.15	30.90	8/7/02 17:13:10 8/7/02 17:13:20	9,68 9.68	32.44 32.44
			8/6/02 21:30:40	10.06 10.06	32.47 32.47	8/7/02 10:14:20 8/7/02 10:14:30	9.15 9.15	30,91 30,91	8/7/02 17:13:30	9.68	32.44
			8/6/02 21:30:50 8/6/02 21:31:00	10.06	32.47	B/7/02 10:14:40	9.15	30.91	8/7/02 17:13:40	9.68	32.44
			8/6/02 21:31:10	10.06	32.50	8/7/02 10:14:50	9.15	30.91	8/7/02 17:13:50	9.68	32.43
			8/6/02 21:31:20	10.05	32.48	8/7/02 10:15:00	9.15	30.91	8/7/02 17:14:00	9.68	32.43
			8/6/02 21:31:30	10.06	32.48	8/7/02 10:15:10	9.15	30.91 30.93	8/7/02 17:14:10 8/7/02 17:14:20	9.68 9.68	32.44 32.43
			8/6/02 21:31:40 8/6/02 21:31:50	10.06 10.06	32.48 32.47	8/7/02 10:15:20 8/7/02 10:15:30	9.15 9.15	30.93	8/7/02 17:14:30	9.68	32.44
			8/6/02 21:32:00	10.06	32.47	8/7/02 10:15:40	9.15	30,93	8/7/02 17:14:40	9.68	32.44
			B/6/02 21:32:10	10.06	32.47	B/7/02 10:15:50	9.15	30.91	8/7/02 17:14:50	9.68	32.44
			8/6/02 21:32:20	10.06	32.47	8/7/02 10:16:00	9,15	30.91	8/7/02 17:15:00	9.69 9.68	32.44 32.43
			8/6/02 21:32:30	10.06	32.47	8/7/02 10:16:10	9.15	30.91 30.91	8/7/02 17:15:10 8/7/02 17:15:20	9.68	32.43
			8/6/02 21:32:40 8/6/02 21:32:50	10.06 10.06	32.48 32.47	8/7/02 10:16:20 8/7/02 10:16:30	9.15 9.15	30.91	8/7/02 17:15:30	9.69	32.44
			8/6/02 21:33:00	10.06	32.48	8/7/02 10:16:40	9.15	30,90	8/7/02 17:15:40	9.68	32.44
			8/6/02 21:33:10	10.06	32.50	8/7/02 10:16:50	9.15	30,91	8/7/02 17:15:50	9.69	32.45
			8/6/02 21:33:20	10.06	32,4B	8/7/02 10:17:00	9,15	30.90	8/7/02 17:16:00	9.69 9.68	32.44 32.43
			8/6/02 21:33:30	10.06	32.48 32.47	8/7/02 10:17:10 8/7/02 10:17:20	9.16 9.15	30.91 30,93	8/7/02 17:16:10 8/7/02 17:16:20	9.69	32.43
			8/6/02 21:33:40 8/6/02 21:33:50	10.06 10.06	32.47	8/7/02 10:17:30	9,15	30.93	8/7/02 17:16:30	9.69	32.43
			8/6/02 21:33:00	10.06	32.50	8/7/02 10:17:40	9,15	30.91	8/7/02 17:16:40	9.69	32.43
			8/6/02 21:34:10	10,06	32.47	8/7/02 10:17:50	9.15	30,91	8/7/02 17:16:50	9.69	32.45
			8/6/02 21:34:20	10.06	32.48	8/7/02 10:18:00	9,15	30.91	8/7/02 17:17:00	9.69 9.68	32.43 32.44
			8/6/02 21:34:30	10.06	32.48	8/7/02 10:18:10 8/7/02 10:18:20	9.15 9.15	30.93 30.93	6/7/02 17:17:10 6/7/02 17:17:20	9.69	32.44
			8/6/02 21:34:40 8/6/02 21:34:50	10.07 10.06	32.48 32.48	8/7/02 10:18:30	9.15	30.93	8/7/02 17:17:30	9.69	32.44
			8/6/02 21:35:00	10.00	32,48	8/7/02 10:18:40	9.15	30.91	8/7/02 17:17:40	9.69	32.45
			B/6/02 21:35:30	10.07	32.48	8/7/02 10:19:10	9.15	30.93	8/7/02 17:17:50	9.69	32.44
			8/6/02 21:36:00	10.07	32.47	8/7/02 10:19:40	9.15	30.91	8/7/02 17:18:20	9.69	32.44
			8/6/02 21:36:30	10.07	32.4B	8/7/02 10:20:10	9.15	30,93 30.91	8/7/02 17:18:50 8/7/02 17:19:20	9.69 9.69	32.45 32.44
			8/6/02 21:37:00 8/6/02 21:37:30	10.07 10.07	32.48 32.48	8/7/02 10:20:40 8/7/02 10:21:10	9.15 9.15	30.91	8/7/02 17:19:50	9.69	32.44
			8/6/02 21:37:30	10.07	32.40	8/7/02 10:21:40	9.15		8/7/02 17:20:20	9.70	32.44
			8/6/02 21:38:30	10.07	32.50	8/7/02 10:22:10	9.15	30.93	8/7/02 17:20:50	9.69	32.44
			8/6/02 21:39:00	10.07	32.50	8/7/02 10:22:40	9.15	30.91	8/7/02 17:21:20	9,69	32.44
			8/6/02 21:39:30	10.07	32,50	8/7/02 10:23:10	9.15 9.15	30.93 30.93	8/7/02 17:21:50 8/7/02 17:22:20	9.70 9.70	32.45 32.44
			8/6/02 21:40:00 8/6/02 21:40:30	10.08 10.08	32.48 32.48	8/7/02 10:23:40 8/7/02 10:24:10	9.15		8/7/02 17:22:50	9.70	32.45
			0/0/02 Z 1,40:30	10,00	02.70		5.10				

CRDT #23 Raw Data			Recovery #23 Raw Data			CRDT #24 Raw Data			Recovery #24 Raw Data		
Date & Time	mw24a	mw24b	Date	mw24a	mw24b	Date	mw 24a	mw 24b	Date	mw 24a	mw 24b
Date of Time	11112-14		8/6/02 21:41:00	10.08	32.50	8/7/02 10:24:40	9.15	30.93	8/7/02 17:23:20	9.70	32.45
			8/6/02 21:41:30	10.09	32.50	8/7/02 10:25:10	9.15	30.94	8/7/02 17:23:50	9.71	32.45
			8/6/02 21:42:00	10.08	32.50	8/7/02 10:25:40	9,15	30.93	8/7/02 17:24:20	9,70 9,70	32.45 32.45
			8/6/02 21:42:30	10.09	32.47	8/7/02 10:26:10	9.15 9.15	30.93 30.93	8/7/02 17:24:50 8/7/02 17:25:20	9.71	32.45
			8/6/02 21:43:00	10.09	32.50	8/7/02 10:26:40 8/7/02 10:27:10	9,15	30.93	8/7/02 17:25:50	9.71	32.46
			8/6/02 21:43:30 8/6/02 21:44:00	10.09 10.09	32.50 32.48	8/7/02 10:27:40	9.15	30.93	8/7/02 17:26:20	9.71	32.46
			8/6/02 21:44:30	10.09	32.50	8/7/02 10:28:10	9,15	30.93	8/7/02 17:26:50	9.71	32.46
			8/6/02 21:45:00	10.09	32.50	8/7/02 10:28:40	9,15	30.93	8/7/02 17:27:20	9.71	32.45
			8/6/02 21:45:30	10.09	32.48	8/7/02 10:29:10	9.15	30.94	8/7/02 17:27:50	9,71	32.46
			8/6/02 21:46:00	10,09	32.50	8/7/02 10:29:40	9.15	30.93	8/7/02 17:28:20	9.71 9.71	32.45 32.44
			8/6/02 21:46:30	10.09	32.50	8/7/02 10:30:10	9.15 9.15	30.94 30.94	8/7/02 17:28:50 8/7/02 17:29:20	9.71	32.45
			8/6/02 21:47:00 8/6/02 21:47:30	10.10 10.10	32.48 32.50	8/7/02 10:30:40 8/7/02 10:31:10	9.15	30,94	8/7/02 17:29:50	9.71	32.46
			8/6/02 21:48:00	10.10	32.50	8/7/02 10:31:40	9.15	30.93	8/7/02 17:30:20	9.72	32.45
			8/6/02 21:48:30	10.10	32,48	8/7/02 10:32:10	9.15	30.94	8/7/02 17:30:50	9.71	32.45
			8/6/02 21:49:00	10.10	32.50	8/7/02 10:32:40	9,15	30.94	8/7/02 17:31:20	9.71	32.44
			8/6/02 21:49:30	10.10	32.50	8/7/02 10:33:10	9.15	30.94	8/7/02 17:31:50	9.72 9.72	32.45 32.45
			8/6/02 21:50:00	10.10	32.48	8/7/02 10:33:40	9.15 9.15	30.94 30.95	8/7/02 17:32:20 8/7/02 17:32:50	9.72	32.44
			8/6/02 21:51:00 8/6/02 21:52:00	10.10 10.10	32.48 32.50	8/7/02 10:34:40 8/7/02 10:35:40	9.15	30.94	8/7/02 17:33:50	9.72	32.46
			8/6/02 21:53:00	10.10	32.50	8/7/02 10:36:40	9.15	30.94	8/7/02 17:34:50	9.72	32.46
			8/6/02 21:54:00	10.10	32.50	8/7/02 10:37:40	9.15	30.94	8/7/02 17:35:50	9.72	32.46
			8/6/02 21:55:00	10.11	32.51	8/7/02 10:38:40	9.15	30.94	B/7/02 17:36:50	9.72	32.45
			8/6/02 21:56:00	10.11	32.48	8/7/02 10:39:40	9,15	30.94	8/7/02 17:37:50	9.72	32.45
			B/6/02 21:57:00	10.11	32.48	8/7/02 10:40:40	9.15	30.94	8/7/02 17:38:50 8/7/02 17:39:50	9,73 9,73	32.46 32.45
			8/6/02 21:58:00	10.11	32.51 32.51	8/7/02 10:41:40 8/7/02 10:42:40	9.15 9.15	30.94 30.94	8/7/02 17:40:50	9.73	32.46
			8/6/02 21:59:00 8/6/02 22:00:00	10.11 10.11	32.51	8/7/02 10:43:40	9.15	30.93	8/7/02 17:41:50	9,73	32.45
			8/6/02 22:01:00	10.12	32.50	8/7/02 10:44:40	9.15	30.94	8/7/02 17:42:50	9.73	32.47
			8/6/02 22:02:00	10.11	32.51	8/7/02 10:45:40	9.15	30.93	8/7/02 17:43:50	9.73	32.45
			8/6/02 22:03:00	10.12	32.51	8/7/02 10:46:40	9.15	30.95	8/7/02 17:44:50	9,73	32.46
			8/6/02 22:04:00	10.12	32.51	8/7/02 10:47:40	9,15	30.95	6/7/02 17:45:50 8/7/02 17:46:50	9.74 9.74	32.47 32.47
			8/6/02 22:05:00	10.12	32,50	8/7/02 10:48:40	9.15 9.15	30,96 30,94	8/7/02 17:47:50	9.74	32.47
			8/6/02 22:06:00 8/6/02 22:07:00	10.12 10.13	32.51 32.50	8/7/02 10:49:40 8/7/02 10:50:40	9.15	30.95	8/7/02 17:48:50	9.74	32.47
			8/6/02 22:08:00	10.13	32.50	8/7/02 10:51:40	9,15	30.95	8/7/02 17:49:50	9.74	32.47
			8/6/02 22:09:00	10.13	32.52	8/7/02 10:52:40	9.15	30.94	8/7/02 17:50:50	9,74	32.45
			8/6/02 22:10:00	10.13	32.51	8/7/02 10:53:40	9,15	30.94	8/7/02 17:51:50	9.74	32.47
			8/6/02 22:11:00	10.13	32.50	8/7/02 10:54:40	9.15	30.94	8/7/02 17:52:50	9.75	32.46
			8/6/02 22:12:00	10.14	32.51	8/7/02 10:55:40	9.15	30.95 30.95	8/7/02 17:53:50 8/7/02 17:54:50	9,75 9.75	32.47 32.47
			8/6/02 22:13:00	10.14	32.50 32.51	8/7/02 10:56:40 8/7/02 10:57:40	9,15 9,15	30.95	8/7/02 17:55:50	9.75	32.46
			8/6/02 22:14:00 8/6/02 22:15:00	10.14 10.14	32.50	8/7/02 10:58:40	9.15	30,94	8/7/02 17:56:50	9.75	32.47
			8/6/02 22:16:00	10.14	32.50	8/7/02 10:59:40	9.15	30.95	8/7/02 17:57:50	9,75	32.46
			8/6/02 22:17:00	10.14	32.50	B/7/02 11:00:40	9,15	30.94	8/7/02 17:58:50	9,75	32.47
			8/6/02 22:18:00	10.14	32.51	8/7/02 11:01:40	9.15	30.95	8/7/02 17:59:50	9.75	32.47
			- 8/6/02 22:19:00	10.14	32.50	8/7/02 11:02:40	9.15	30.95	8/7/02 18:00:50	9.75 9.75	32.47 32.47
			8/6/02 22:20:00	10.14	32.50 32.50	8/7/02 11:03:40 8/7/02 11:04:40	9.15 9.15	30.95 30.95	8/7/02 18:01:50 8/7/02 18:02:50	9.76	32.46
			8/6/02 22:21:00 8/6/02 22:22:00	10.14 10.14	32.50	8/7/02 11:05:40	9.15	30,95	8/7/02 18:03:50	9.75	32.47
			8/6/02 22:23:00	10.14	32.50	8/7/02 11:06:40	9.15	30,94	8/7/02 18:04:50	9.76	32.47
			8/6/02 22:24:00	10.14	32,51	8/7/02 11:07:40	9.15	30.95	8/7/02 18:05:50	9.76	32.48
			8/6/02 22:25:00	10.15	32.51	8/7/02 11:08:40	9,15	30.96	8/7/02 18:06:50	9.76	32.46
			8/6/02 22:26:00	10.14	32.51	8/7/02 11:09:40	9.15	30.95	8/7/02 18:07:50 8/7/02 18:08:50	9,76	32.48 32.48
			8/6/02 22:27:00	10.14	32.52 32.51	8/7/02 11:10:40 8/7/02 11:11:40	9.15 9.15	30.94 30.95	8/7/02 18:09:50	9.76 9.76	32.46
			8/6/02 22:28:00 8/6/02 22:29:00	10.14 10.14	32.51	8/7/02 11:12:40	9.15	30.95	B/7/02 18:10:50	9,76	32.47
			8/6/02 22:29:00	10.14	32.50	8/7/02 11:13:40	9,15	30,95	8/7/02 18:11:50	9.77	32.47
			8/6/02 22:31:00	10.15	32.51	8/7/02 11:14:40	9.15	30.96	8/7/02 18:12:50	9.77	32.48
			8/6/02 22:32:00	10.15	32.50	8/7/02 11:15:40	9.15	30.96	8/7/02 18:13:50	9.77	32.47
			8/6/02 22:33:00	10.15	32.51	8/7/02 11:16:40	9.15	30.94	8/7/02 18:14:50	9.77	32.48 32.47
			8/6/02 22:34:00	10.15 10.15	32.50 32.50	8/7/02 11:17:40 8/7/02 11:18:40	9.15 9.15	30.95 30.95	8/7/02 18:15:50 8/7/02 18:16:50	9,77 9,77	32.47 32.47
			8/6/02 22:35:00 8/6/02 22:36:00	10.15	32.50	8/7/02 11:19:40	9.15		8/7/02 18:17:50	9.77	32.47
			8/6/02 22:37:00	10.15	32.52	8/7/02 11:20:40	9,15		8/7/02 18:18:50	9.77	32.46
			8/6/02 22:38:00	10.15	32,51	8/7/02 11:21:40	9.15	30.95	8/7/02 18:19:50	9.78	32.48
			8/6/02 22:39:00	10.16	32.51	8/7/02 11:22:40	9,15		8/7/02 18:20:50	9.78	32.47
			8/6/02 22:40:00	10.15	32.51	8/7/02 11:23:40	9.14	30.95	8/7/02 18:21:50	9.78	32.47 32.48
			8/6/02 22:41:00	10.16 10.15	32.50 32.51	8/7/02 11:24:40 8/7/02 11:25:40	9,14 9,15		8/7/02 18:22:50 8/7/02 18:23:50	9,78 9.78	32.46
			8/6/02 22:42:00 8/6/02 22:43:00	10.15	32.51	8/7/02 11:26:40	9.13		8/7/02 18:24:50	9.78	32.48
			8/6/02 22:44:00	10.16	32.51	8/7/02 11:27:40	9.14		8/7/02 18:25:50	9.79	32.47
			8/6/02 22:45:00	10.16	32.51	8/7/02 11:28:40	9,15		8/7/02 18:26:50	9.79	32.46
			8/6/02 22:46:00	10.16	32,51	8/7/02 11:29:40	9,15		8/7/02 18:27:50	9.79	32.47
			8/6/02 22:47:00	10.16	32.51	8/7/02 11:30:40	9.14		8/7/02 18:28:50	9,79	32.48
			8/6/02 22:48:00		32.52	8/7/02 11:31:40	9.14		8/7/02 18:29:50 8/7/02 18:30:50	9.79 9.79	32.47 32.48
			8/8/02 22:49:00 8/6/02 22:50:00	10.16 10.16	32.51 32.52	8/7/02 11:32:40 8/7/02 11:33:40	9.14 9.14	30.94 30.95	8/7/02 18:30:50	9.79	32.48
			8/6/02 22:55:00	10.16	32.52	8/7/02 11:38:40	9.14		8/7/02 18:32:50	9.79	32.46
			8/6/02 23:00:00		32,52	8/7/02 11:43:40	9,14	30.95	8/7/02 18:37:50	9.80	32.47
			8/6/02 23:05:00	10.17	32.51	8/7/02 11:48:40	9.13	30.96	8/7/02 18:42:50	9.80	32.50

CRDT #23 Raw Data			Recovery #23 Raw Data			CRDT #24 Raw Data			Recovery #24 Raw Data		
Date & Time	mw24a	mw24b	Date	mw24a	mw24b	Date	mw 24a	mw 24b	Date	mw 24a	mw 24b
			8/6/02 23:10:00	10.17	32.51	8/7/02 11:53:40	9.13	30.96	B/7/02 18:47:50	9.80	32.48
			8/6/02 23:15:00	10.17	32.51	8/7/02 11:58:40	9.13	30.96	8/7/02 18:52:50	9.80 9.81	32.48 32.48
			8/6/02 23:20:00	10.18	32.52	8/7/02 12:03:40 8/7/02 12:08:40	9.13 9.13	30.96 30.97	8/7/02 18:57:50 8/7/02 19:02:50	9.81	32.48
			8/6/02 23:25:00	10.19 10.19	32.52 32.52	B/7/02 12:03:40	9.13	30,97	8/7/02 19:07:50	9,81	32.50
			8/6/02 23:30:00 8/6/02 23:35:00	10.19	32.52	8/7/02 12:18:40	9.12	30.95	8/7/02 19:12:50	9.81	32.50
			8/6/02 23:40:00	10.20	32.52	8/7/02 12:23:40	9.12	30.94	8/7/02 19:17:50	9.81	32.50
			8/6/02 23:45:00	10.20	32.52	8/7/02 12:28:40	9.12	30.96	8/7/02 19:22:50	9.81	32.51
			8/6/02 23:50:00	10.21	32.51	8/7/02 12:33:40	9.12	30.96	8/7/02 19:27:50	9,62	32.50
			8/6/02 23:55:00	10.21	32.52	8/7/02 12:38:40	9.12	30.96	8/7/02 19:32:50	9.82	32.51
			8/7/02 0:00:00	10.22	32.53	8/7/02 12:43:40	9.12	30.96	8/7/02 19:37:50	9.83	32.51
			8/7/02 0:05:00	10.21	32,52	8/7/02 12:48:40	9,12 9.11	30.96 30.94	8/7/02 19:42:50 8/7/02 19:47:50	9.84 9.84	32.52 32.50
		-	8/7/02 0:10:00	10.21 10.22	32.53 32.52	8/7/02 12:53:40 8/7/02 12:58:40	9.11	30,93	8/7/02 19:52:50	9.84	32.51
			8/7/02 0:15:00 8/7/02 0:20:00	10.22	32.52	8/7/02 13:03:40	9,10	30.93	8/7/02 19:57:50	9.85	32.52
			8/7/02 0:25:00	10.22	32.53	8/7/02 13:08:40	9.10	30,93	8/7/02 20:02:50	9.85	32.51
			8/7/02 0:30:00	10.22	32.54	8/7/02 13:13:40	9.10	30.93	8/7/02 20:07:50	9.86	32.50
			8/7/02 0:35:00	10.23	32.53	8/7/02 13:18:40	9.10	30.94	8/7/02 20:12:50	9.86	32.51
			8/7/02 0:40:00	/10.22	32.53	8/7/02 13:23:40	9.10	30.94	8/7/02 20:17:50	9.86	32.51
			8/7/02 0:45:00	10.22	32.54	8/7/02 13:28:40	9.09	30.93 30.94	8/7/02 20:22:50 8/7/02 20:27:50	9.87 9.86	32.52 32.51
			8/7/02 0:50:00	10.23	32.54 32.53	8/7/02 13:33:40 8/7/02 13:38:40	9.08 9.08	30.95	8/7/02 20:32:50	9,87	32.52
			8/7/02 0:55:00 8/7/02 1:00:00	10.23 10.23	32.55	8/7/02 13:43:40	9.08	30.95	8/7/02 20:37:50	9.87	32.52
			8/7/02 1:05:00	10.23	32.54	8/7/02 13:48:40	9.07	30.97	8/7/02 20:42:50	9.87	32.52
			8/7/02 1:10:00	10.23	32.54	8/7/02 13:53:40	9.07	30.97	8/7/02 20:47:50	9.87	32.52
			8/7/02 1:15:00	10.23	32.54	8/7/02 13:58:40	9.07	30,96	8/7/02 20:52:50	9.87	32.53
			8/7/02 1:20:00	10,23	32.54	8/7/02 14:03:40	9.07	30.96	B/7/02 20:57:50	9.87	32.53
			8/7/02 1:25:00	10.24	32.54	8/7/02 14:08:40	9.06	30.94	8/7/02 21:02:50	9.87	32.52
			8/7/02 1:30:00	10.24	32.53	8/7/02 14:13:40	9.06	30,95	8/7/02 21:07:50	9.87 9.87	32.53 32.52
			8/7/02 1:35:00	10.24	32.54	8/7/02 14:18:40 8/7/02 14:23:40	9.05 9.05	30,96 30.95	8/7/02 21:12:50 8/7/02 21:17:50	9.88	32.52
			8/7/02 1:40:00 8/7/02 1:45:00	10.24 10.24	32,55 32,54	8/7/02 14:28:40	9.05	30.94	8/7/02 21:22:50	9.88	32.53
			8/7/02 1:50:00	10.24	32.55	8/7/02 14:33:40	9.05	30.95	8/7/02 21:27:50	9.87	32.54
			8/7/02 1:55:00	10.24	32.54	8/7/02 14:38:40	9.04	30,95	8/7/02 21:32:50	9,88	32.54
			8/7/02 2:00:00	10.24	32.55	8/7/02 14:43:40	9.04	30.96	8/7/02 21:37:50	9.88	32.53
			8/7/02 2:05:00	10.24	32.55	8/7/02 14:48:40	9.04	30.94	8/7/02 21:42:50	9,88	32.54
			8/7/02 2:10:00	10.23	32.55	8/7/02 14:53:40	9.03	30.95	8/7/02 21:47:50	9.88	32.54
			8/7/02 2:15:00	10.24	32.56	8/7/02 14:58:40	9.03	30.94	8/7/02 21:52:50	9.88	32.53
			8/7/02 2:20:00	10.23	32.55	8/7/02 15:03:40	9.03 9.03	30.96 30.96	8/7/02 21:57:50 8/7/02 22:02:50	9.89 9.89	32.54 32.53
			6/7/02 2:25:00 8/7/02 2:30:00	10.23 10.23	32.55 32.55	8/7/02 15:08:40 8/7/02 15:13:40	9.03	30.97	8/7/02 22:07:50	9.89	32.53
			8/7/02 2:35:00	10.23	32.56	8/7/02 15:18:40	9.03	30.97	8/7/02 22:12:50	9.90	32.53
			8/7/02 2:40:00	10.23	32.56	8/7/02 15:23:40	9.02	30.97	8/7/02 22:17:50	9.90	32.54
			8/7/02 2:45:00	10.24	32.55	8/7/02 15:28:40	9.02	30.97	8/7/02 22:22:50	9,90	32.53
			8/7/02 2:50:00	10.23	32.56	8/7/02 15:33:40	9.02	30.98	8/7/02 22:27:50	9.90	32.53
			8/7/02 2:55:00	10.24	32.56	8/7/02 15:38:40	9.02	30.95	8/7/02 22:32:50	9.90	32.53
			8/7/02 3:00:00	10.23	32.56	8/7/02 15:43:40	9.02	30.96	8/7/02 22:37:50	9.90	32.54
			8/7/02 3:05:00	10.23	32,56	8/7/02 15:48:40	9.02	30.97	8/7/02 22:42:50	9.90 9.91	32.54 32.54
			B/7/02 3:10:00	10.23	32.56 32.56	8/7/02 15:53:40 8/7/02 15:58:40	9.03 9.03	30.95 30.95	8/7/02 22:47:50 8/7/02 22:52:50	9.91	32.54
			8/7/02 3:15:00 8/7/02 3:20:00	10.23 10.23	32.56	8/7/02 16:03:40	9.04	30.95	8/7/02 22:57:50	9.91	32.54
			8/7/02 3:25:00	10.23	32.56	ENTOL TOTODINO	0.01	00100	8/7/02 23:02:50	9.91	32.54
			8/7/02 3:30:00	10.23	32.56				8/7/02 23:07:50	9,92	32.54
			8/7/02 3:35:00	10.23	32.56				8/7/02 23:12:50	9.92	32.54
			8/7/02 3:40:00	10.23	32.56				8/7/02 23:17:50	9.92	32.54
			8/7/02 3:45:00	10.23	32.56				8/7/02 23:22:50	9.92	32.54
			B/7/02 3:50:00	10.23	32.56				8/7/02 23:27:50	9.92 9.92	32.54 32.54
			8/7/02 3:55:00	10.23	32.56				8/7/02 23:32:50 8/7/02 23:37:50	9.92	32.54 32.54
			8/7/02 4:00:00 8/7/02 4:05:00	10.22 10.22	32.56 32.56				B/7/02 23:42:50	9.93	32.54
			8/7/02 4:10:00	10.22	32.57				8/7/02 23:47:50	9.93	32.54
			8/7/02 4:15:00	10.22	32.56				8/7/02 23:52:50	9.93	32.55
			8/7/02 4:20:00	10.22	32.56				8/7/02 23:57:50	9.93	32.54
			8/7/02 4:25:00	10.22	32.56				8/8/02 0:02:50	9.94	32.54
			8/7/02 4:30:00	10.22	32.56				8/8/02 0:07:50	9.94	32.55
			8/7/02 4:35:00	10.23	32.56				8/8/02 0:12:50	9.94	32.55
			8/7/02 4:40:00	10.22	32,56				8/8/02 0:17:50 8/8/02 0:22:50	9.94 9.94	32.54 32.55
			8/7/02 4:45:00 8/7/02 4:50:00	10.22 10.22	32.56 32.56				8/8/02 0:22:50	9.94	32.55
			B/7/02 4:55:00	10.22	32.56				8/8/02 0:32:50	9.94	32.55
			8/7/02 5:00:00	10.22	32.55				8/8/02 0:37:50	9.94	32.55
			8/7/02 5:05:00	10.22	32.56				8/8/02 0:42:50	9.94	32.55
			8/7/02 5:10:00	9,97	31.15				B/8/02 0:47:50	9.94	32.55
			8/7/02 5:15:00	9.80	31.03				8/8/02 0:52:50	9,94	32.55
			8/7/02 5:20:00	9.76	30.98				8/8/02 0:57:50	9,95	32.55
			8/7/02 5:25:00	9.73	30,96				B/B/02 1:02:50	9.95	32.55
			8/7/02 5:30:00	9.71 9.70	30.95 30.93				8/8/02 1:07:50 8/8/02 1:12:50	9.95 9.95	32.55 32.55
			8/7/02 5:35:00 8/7/02 5:40:00	9.70	30.93				8/8/02 1:12:50	9.95	32.55
			B/7/02 5:45:00	9.67	30,93				8/8/02 1:22:50	9.95	32.56
			8/7/02 5:50:00	9.67	30.91				8/8/02 1:27:50	9,95	32.56
			8/7/02 5:55:00	9.67	30.91				8/8/02 1:32:50	9.95	32,56

Ţ

CRDT #23 Raw Data			Recovery #23 Raw Data			CRDT #24 Raw Data				Recovery #24 Raw Data		
Date & Time	mw24a	mw24b	Date	mw24a	mw24b		Date	mw 24a	mw 24b	Date	mw 24a	mw 24b
			8/7/02 6:00:00	9.66	30,90					8/8/02 1:37:50	9,95	32.56
			8/7/02 6:05:00	9.65	30.91					8/8/02 1:42:50	9.95	32,56
			8/7/02 6:10:00	9.65	30.93					8/8/02 1:47:50	9.96	32.55
			8/7/02 6:15:00	9.64	30.91					8/8/02 1:52:50	9.96	32.56
			8/7/02 6:20:00	9.64	30.94					8/8/02 1:57:50	9,96	32.56
			8/7/02 6:25:00	9.64	30.93					8/8/02 2:02:50	9,96	32.56
			8/7/02 6:30:00	9.64	30.91					8/8/02 2:07:50	9.97	32.55
			8/7/02 6:35:00	9.64	30.91					8/8/02 2:12:50	9.97	32.56
			8/7/02 6:40:00	9.64	30.90					8/8/02 2:17:50	9.97	32.56
			8/7/02 6:45:00	9,63	30.89					8/8/02 2:22:50	9.97	32.56
			8/7/02 6:50:00	9.63	30.91					8/8/02 2:27:50	9.97	32.56
			8/7/02 6:55:00	9.63	30.91					8/8/02 2:32:50	9.97	32.56
			8/7/02 7:00:00	9.63	30.90					8/8/02 2:37:50	9.97	32.56
			8/7/02 7:05:00	9.63	30.90					8/8/02 2:42:50	9.97	32.56
			8/7/02 7:10:00	9.62	30,90					8/8/02 2:47:50	9.97	32.56
			8/7/02 7:15:00	9.62	30.89					8/8/02 2:52:50	9.97	32.56
			8/7/02 7:20:00	9,62	30.89					8/8/02 2:57:50	9,97	32.56
			8/7/02 7:25:00	9.61	30,69					8/8/02 3:02:50	9.97	32.56
			8/7/02 7:30:00	9,61	30.89					8/8/02 3:07:50 8/8/02 3:12:50	9.97 9.97	32.56 32.57
			8/7/02 7:35:00	9.60	30.89					8/8/02 3:17:50	9.97	32.57
			8/7/02 7:40:00	9.59	30,68					8/8/02 3:22:50	9.97 9.97	32.57
			8/7/02 7:45:00	9.58	30.68					8/8/02 3:27:50	9.97	32.57
			8/7/02 7:50:00	9.57	30.88					8/8/02 3:32:50	9.97	32.57
			8/7/02 7:55:00	9.55	30.90					8/8/02 3:32:50	9.97	32.57
			8/7/02 8:00:00	9.54	30,90 30,89					8/8/02 3:42:50	9.97	32.57
			8/7/02 8:05:00	9.53						8/8/02 3:47:50	9.97	32.56
			8/7/02 8:10:00	9.51	30,89 30,90					8/8/02 3:52:50	9.97	32.57
			8/7/02 8:15:00	9.50 9.48	30.90					8/8/02 3:57:50	9.98	32.57
			8/7/02 8:20:00	9.48 9.46	30.90					8/8/02 4:02:50	9.97	32.57
			8/7/02 8:25:00	9.46 9.45	30.89					8/8/02 4:07:50	9.98	32.56
			8/7/02 8:30:00	9.45 9.43	30.90					8/8/02 4:12:50	9,98	32.57
			8/7/02 8:35:00 8/7/02 8:40:00	9.43 9.41	30.91					8/8/02 4:17:50	9.98	32.57
			0///02 0.40300	9.41	30.80					8/8/02 4:22:50	9,98	32.56
										8/8/02 4:27:50	9,98	32.56
										0,0/02 4.21,00	2,30	02,00

0/0/02 0.21.00	3.31	10.20
8/8/02 3:32:50	9.97	32.57
8/8/02 3:37:50	9.97	32.57
8/8/02 3:42:50	9.97	32.57
8/8/02 3:47:50	9.97	32.56
8/8/02 3:52:50	9.97	32.57
8/8/02 3:57:50	9.98	32,57
8/8/02 4:02:50	9.97	32.57
8/8/02 4:07:50	9.98	32.56
8/8/02 4:12:50	9.98	32.57
8/8/02 4:17:50	9.98	32.57
8/8/02 4:22:50	9.98	32.56
8/8/02 4:27:50	9,98	32,56
8/8/02 4:32:50	9.98	32.56
8/8/02 4:37:50	9,98	32,56
8/8/02 4:42:50	9.98	32.56
8/8/02 4:47:50	9,98	32.56
8/8/02 4:52:50	9.98	32.56
8/8/02 4:57:50	9.98	32.57
8/8/02 5:02:50	9,97	32.57
8/8/02 5:07:50	9.97	32.57
8/8/02 5:12:50	9.97	32.57
8/8/02 5:17:50	9.97	32,56
8/8/02 5:22:50	9.97	32.57
8/8/02 5:27:50	9.97	32.57
8/8/02 5:32:50	9.97	32,56
8/8/02 5:37:50	9,96	32.57
8/8/02 5:42:50	9.96	32.57
8/8/02 5:47:50	9,96	32.58
8/8/02 5:52:50	9.96	32,58
8/8/02 5:57:50	9.96	32.57
8/8/02 6:02:50	9.96	32.56
8/8/02 6:07:50	9.96	32.57
8/8/02 6:12:50	9.96	32.57
8/8/02 6:17:50	9.97	32.57
8/8/02 6:22:50	9,96	32.56
8/8/02 6:27:50	9.97	32.56
8/8/02 6:32:50	9.97	32.56
8/8/02 6:37:50	9.97	32.56
8/8/02 6:42:50	9.97	32,57
8/8/02 6:47:50	9.97	32.57
8/8/02 6:52:50	9.97	32.56
8/8/02 6:57:50	9.97	32.56
8/8/02 7:02:50	9,97	32,57
8/8/02 7:07:50	9.97	32,57
8/8/02 7:12:50	9.97	32.56
8/8/02 7:17:50	9.97	32,56
8/8/02 7:22:50	9.97	32,56
8/8/02 7:27:50	9.97	32.57
8/8/02 7:32:50	9.97	32.57
8/8/02 7:37:50	9.97	32,56
8/8/02 7:42:50	9.97	32.56
8/8/02 7:47:50	9.97	32.56
8/8/02 7:52:50	9.97	32.56
8/8/02 7:57:50	9.97	32.56
8/8/02 8:02:50	9,88	31.43
8/8/02 8:07:50	9.59	31.04
8/8/02 8:12:50	9.52	30.93
8/8/02 8:17:50	9.48	30.86
8/8/02 8:22:50	9.45	30.81
0.0102 0.22.00	0.40	00.01

1

APPENDIX F

APPENDIX F SLUG TEST DATA

SLUG-TEST DATA REDUCTION USING THE BOUWER & RICE (1989) METHOD

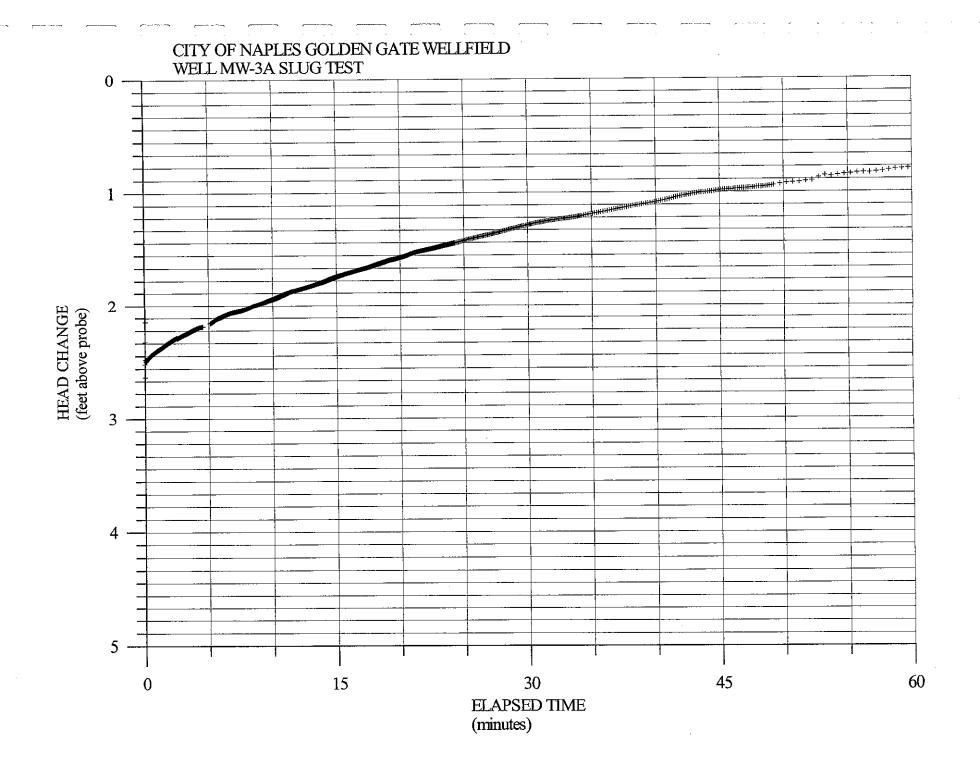
Le/ Kh ¥2 LW1 WL1 Diameter T1 **T2** ¥1 Diameter Le In(Re/rw) Re(ft) Lw(ft) | t(sec) | in(Y1/Y2) | TW C (ft/day) (ft BTOC) RW(in) (sec) (ft) (ft) rw(ft) WELL No. rc(in) (ft) (ft) (sec) 0.05 5.948 2.490 2.350 0.417 16.53 157 0.058 24.00 1.855 2.659 31 188 GG MW-3C 4.0000 10 20.4 3.87 10 0.07 5.427 2.490 2.250 0.417 14.11 190 0.101 24.00 1.855 2,567 5 GG MW-3A 4.0000 10 20 5.89 10 195 0.22 5.770 0.417 15.68 190 0.324 24.00 1.855 2.628 4.0000 5 195 2.420 1.750 GG MW-3E 10 20 4,32 10 3.12 24.00 1.855 2.650 5.896 55 1.690 0.560 0.417 16.28 45 1.105 GG MW-11A in 4.0000 10 20 3.72 10 10 1.370 0.090 0.417 16.28 80 2.723 24.00 1.855 2.650 5.896 4.33 GG MW-11 out 4.0000 10 20 3.72 10 10 90 0.159 24.00 1.855 2.609 5.661 0.11 15.17 174 4.0000 10 20 4.83 10 22 196 2.520 2.150 0.417 GG MW-8A

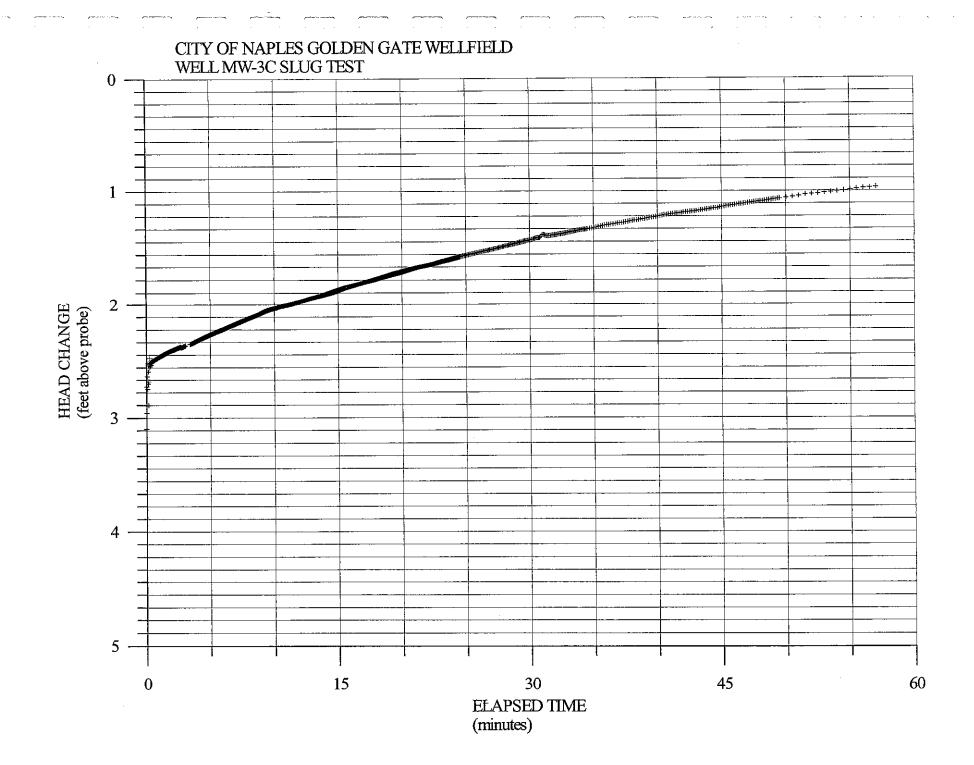
- C = CONSTANT DEVELOPED ANALYTICALLY BY B&R. C = F(Le/rw).
- rw = RADIUS OF THE GRAVEL PACK OR DEVELOPED ZONE, IN INCHES

- HEAD CHANGE IS DISSIPATED
- Re = RADIUS OF INFLUENCE OR DISTANCE OVER WHICH
- WL1 = depth to water
- LW1 = Depth to bottom of screen (btoc)
- LW = LENGTH OF THE WELL BELOW STATIC WATER LEVEL, IN FEET
- Le = LENGTH OF SCREEN IN FEET
- rc = RADIUS OF THE CASING IN FEET
- t = (t2 t1) IN SECONDS
- Y2 = Y (DRAWDOWN OR RECOVERY, IN FEET) AT TIME 12
- Y1 = Y (DRAWDOWN OR RECOVERY, IN FEET) AT TIME t1

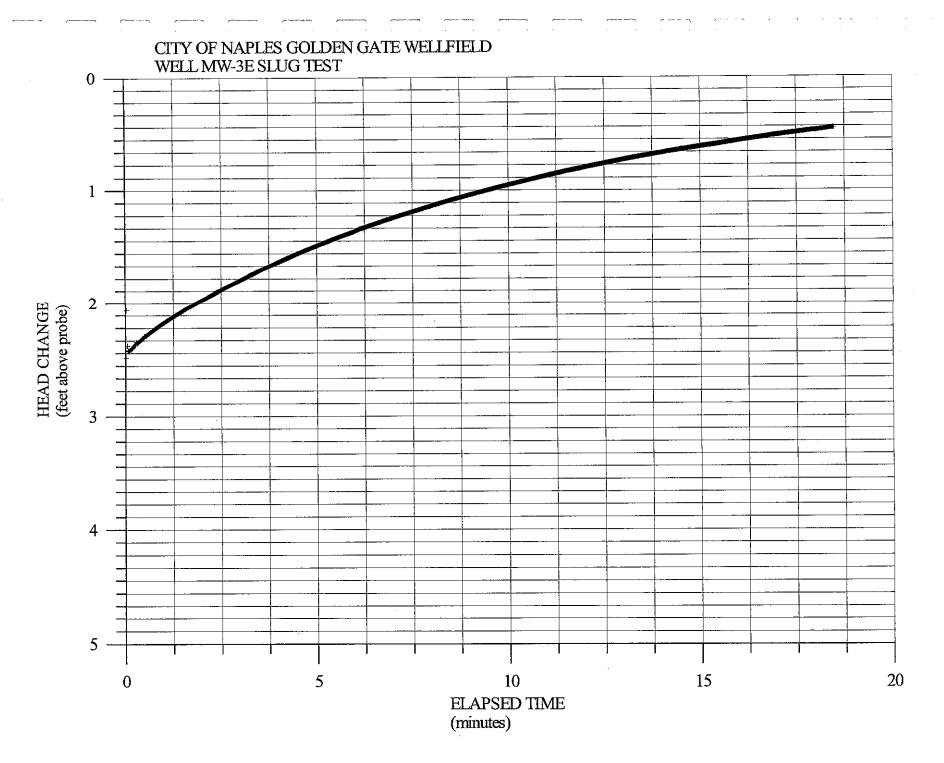
- $\ln(\text{Re/rw}) = 1/[(1.1/\ln(\text{Lw/rw}) + C/(\text{Le/rw})]$
- $k = (rc^{2*}ln(Re/rw)/2*Le)*ln(Y1/Y2)/t$
- Broward County

WHERE:

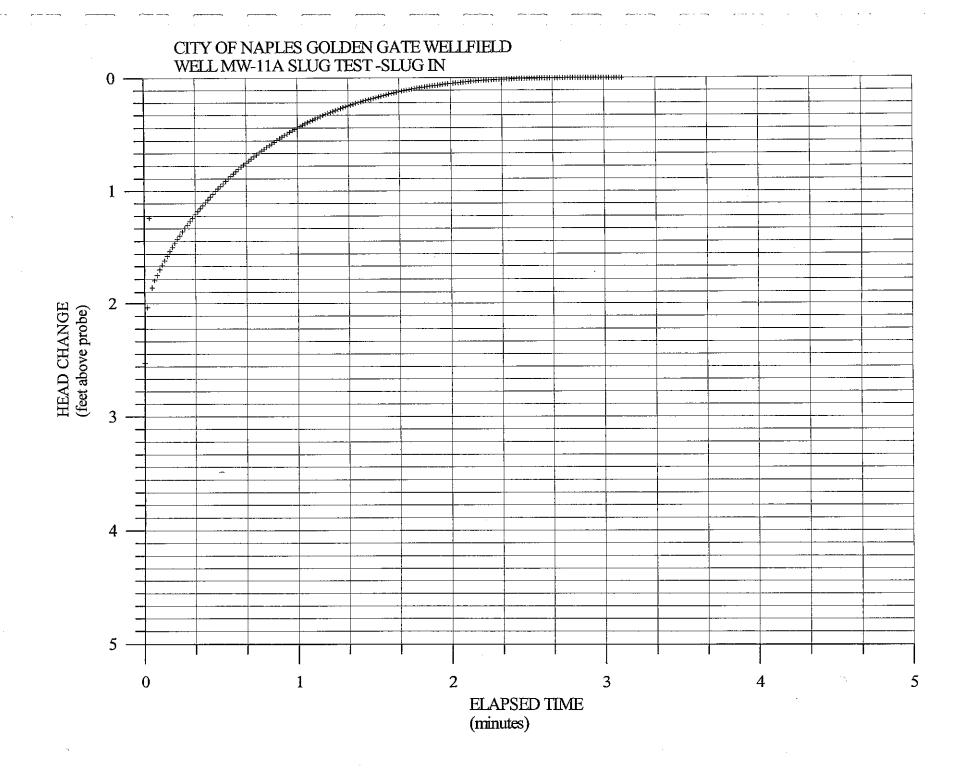


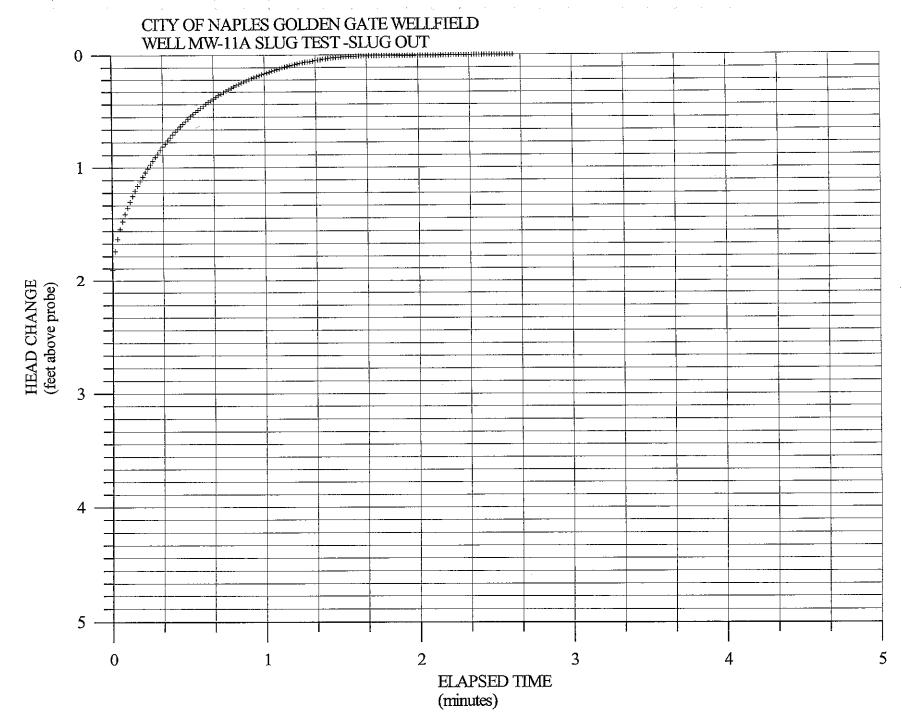


.



ŧ





.

• •

-,