Specific Purpose Survey of the Monitoring Wells
OSF-62

Osceola County, Florida

South Florida Water Management District's Purchase Order number PC P602214

Keith and Schnars project number 16434.07, Task 22003

> Report Date: August 15, 2006 Submittal: First

> > Prepared for:

South Florida Water Management District

Prepared by:



2525 Drane Field Road Suite #7 Lakeland, FL 33811 Ph. (863) 646-4771 Fax (863) 464-3378 Licensed Business (L.B.) 1337

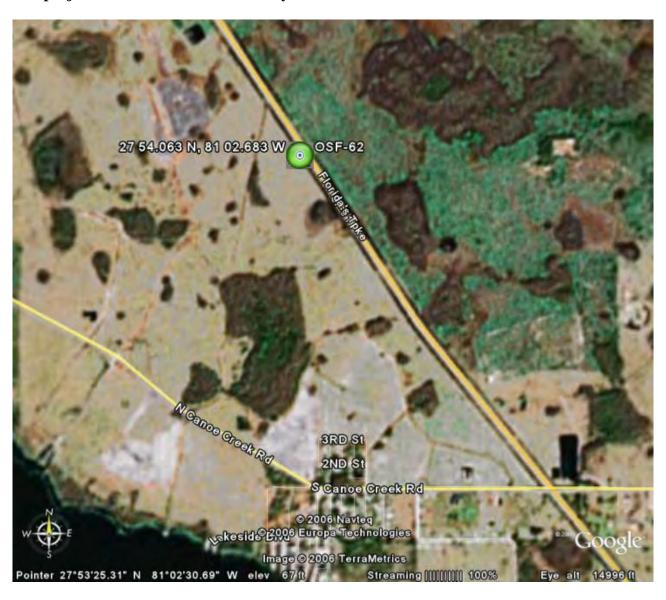
TABLE OF CONTENTS

Purpose	1
Project location	1
Deliverables	2
Datum	2
Leveling Methods	2
Vertical Control	3
Project Results	4-5
Project Photos	6-11
Surveyor's Certificate	12

PURPOSE

To establish vertical data (NAVD 1988 and NGVD 1929) on the Monitoring Wells at the structure.

LOCATION OF PROJECTThe project is located in Osceola County.



ITEMS DELIVERED TO THE DISTRICT

- 1. Electronic copy of field notes.
- 2. Electronic copy of all computation sheets.
- 3. CORPSMET 95 file.
- 4. Site photographs.
- 5. Surveyor's Report.

DATUM FOR THE PROJECT

The vertical datum for the project is North American Datum of 1988 (NAVD '88). National Geodetic Survey vertical control monuments with published NAVD '88 elevations were used as the basis for this survey. The National Geodetic Vertical Datum of 1929 (NGVD '29) shown were computed using CORPSCON version 6.0 program.

LEVELING METHODS

Benchmark OSF-62 was constructed at the site. The elevations were established from Benchmark Q199 using a Topcon DL-102C Digital Level and adjusted using Tripod Data Systems Survey Link DC with Geodetic and Digital Level modules 7.5.5.

VERTICAL CONTROL

BM Q 199	Elevation:	NAVD 1988	66.91'	NGVD 1929	
Found in National Geodetic Survey Database	Latitude	27°53'09" (Scaled)			
State/County FL/Osceola	Longitude	81°03'36" (Scaled)			
USGS QUAD Lake Marian NE (1972)					
Horiz. Order (Preliminary) Class (Preliminary)		DESCRIBED BY CO	AST AND GE	ODETIC SURVEY 19	60



DESCRIBED BY COAST AND GEODETIC SURVEY 1960 $4.6\,\mathrm{MI}\:\mathrm{NW}$ FROM KENANSVILLE. $4.65\,\mathrm{MILES}\:\mathrm{WEST}\:\mathrm{AND}$ NORTHWEST ALONG STATE ROAD 523 FROM THE JUNCTION OF U.S. HIGHWAY 441 AT KENANSVILLE, AT THE JUNCTION OF A DRIVE LEADING SOUTHWEST TO THE LUCKY L. RANCH, 52 FEET SOUTHWEST OF THE CENTER LINE OF ROAD, 49 1/2 FEET NORTHWEST OF THE CENTER LINE OF THE NORTHWEST ONE OF TWO DRIVES, 1 1/2 FEET NORTHEAST OF A FENCE LINE, 2 FEET SOUTHEAST OF A STEEL WITNESS POST, ABOUT 1 1/2 FEET BELOW THE LEVEL OF THE HIGHWAY, AND SET IN TOP OF A CONCRETE POST PROJECTING 4 INCHES.

PROJECT RESULTS

Monitoring Well (GW-1)	Monitoring Well (GW-2)
Monitoring Well OSF-62: Reference mark: Set mark on S. side PVC pipe With initials K&S.	Monitoring Well OSF-62: Reference mark: Set mark on N. side PVC pipe With initials K&S.
New Reference Mark El. 74.012' (NGVD '29) (Wrote -1.198' to NAVD 1988).	New Reference Mark El. 74.809' (NGVD '29) (Wrote -1.198' to NAVD 1988).
Initials: <u>K&S</u> <u>B.M., R.F.,</u>	Initials: <u>K&S</u> <u>B.M., R.F.,</u>
Date: 7/26/06	Date: 7/26/06
written at the mark: El. 74.02' Date: None By: None	written at the mark: El. 74.78' Date: None By: None
Reference Mark location: <u>Top of PVC Pipe</u>	Reference Mark location: <u>Top of PVC Pipe</u>

PROJECT RESULTS

Monitoring Well (GW-3)

Monitoring Well OSF-62:

Reference mark:

Set mark on S. side PVC pipe

With initials K&S.

New Reference

Mark El. **71.829'**

(NGVD '29)

(Wrote -1.198' to NAVD 1988).

Initials:

K&S

B.M., R.F.,

Date:

<u>7/26/06</u>

written at the mark:

El. **71.83**'


Date: None

By: None

Reference Mark location:

Top of PVC Pipe

PROJECT PHOTO



PROJECT PHOTO

MONITORING WELL GW-1



PROJECT PHOTO

MONITORING WELL GW-2

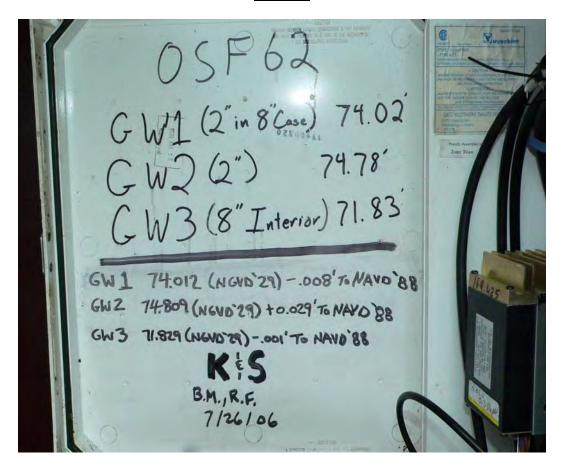


PROJECT PHOTO

MONITORING WELL GW-3




PROJECT PHOTO



SURVEYOR'S REPORT PROJECT PHOTO





Comments:

Party Chief: B. Miller Field Book: 1163 Page 17, 20-23

Bench Mark: "Q 199" El. 66.91', Vertical Datum: NAVD1988

Offset: 1.207' SFWMD VALUE (add this value to convert to NGVD 1929)
Offset: 1.207' NGS VALUE (add this value to convert to NGVD 1929)

NAVD 88 - North American Vertical Datum of 1988 NGVD29 -National Geodetic Vertical Datum of 1929 NAD 83-99 (Horizontal Datum) North American Datum

NGS- National Geodetic Survey

SFWMD- South Florida Water Management District

PVC-Polyvinyl Chloride

SURVEYOR'S CERTIFICATION

I hereby certify that this Specific Purpose Survey meets applicable portions of the Minimum Technical Standards set forth by the Florida Board of Professional Surveyors and Mappers in Chapter 61-G17, Florida Administrative Code. This report is prepared for the sole and specific use of the South Florida Water Management District and is not assignable.

KEITH and SCHNARS, PA. L.B. number 1337

	L.D. Humber 1337
	By:
Date of Survey	Kenneth T. Glass, PSM
July 26, 2006	Professional Surveyor and Mapper
	State of Florida
	Certificate No. 5713

```
I denti fi cati on_I nformati on:
          Ci tati on:
                    Citation_Information:
                              Originator: Kenneth T. Glass, P.S.M. (ed.)
                              Publication_Date: 20060726
Publication_Time: Unknown
Title: S.F.W.M.D. Monitoring Well
Edition: OSF-62
                              Series_Information:
                              Publication_Information:
                                        Publication Place: Not Published
                                        Publisher: None
                              Online_Linkage: kglass@keithandschnars.com
                              Larger_Work_Či tati on:
                                        Ci tati on_I nformati on:
                                                   Seri es_Informati on:
                                                  Publication_Information:
          Description:
                    Abstract:
                              South Florida Water Management District
                              Structure OSF-62
                    Purpose:
                              To establish reference elevations in NAVD 1988 and
                              NGVD 1929 datum at the Monitoring Well(s).
          Time_Period_of_Content:
                    Time_Peri od_Information:
                              Si ngl e_Date/Ti me:
                                        Cal endar_Date: 20060726
                              Range_of_Dates/Times:
                              Mul tiple_Dates/Times:
                    Currentness_Reference: Publication Date
          Status:
                    Progress: Complete
                    Maintenance_and_Update_Frequency: Unknown
          Spati al _Domai n:
                    Boundi ng_Coordi nates:
                              West_Bounding_Coordinate: 81°02'41"
                              East_Bounding_Coordinate: 81°02'41"
                              North_Boundi ng_Coordi nate: 27°54' 03. 8"
South_Boundi ng_Coordi nate: 27°54' 03. 8"
          Keywords:
                    Theme:
                              Theme_Keyword_Thesaurus: Specific Purpose Survey
                              Theme_Keyword: Monitoring Well(s)
                    PI ace:
                              Place_Keyword_Thesaurus: Osceola County
Place_Keyword: S.F.W.M.D. Monitoring Well OSF-62
Place_Keyword: SEC. O5 - T3OS - R33E
                    Stratum:
                    Temporal:
          Access_Constraints: Key needed to gain access to Monitoring Wells. Use_Constraints: Call South Florida Water Management District for key.
          Point_of_Contact:
                    Contact_Information:
                              Contact_Person_Pri mary:
                                        Contact_Person: Howard J. Ehmke
                                        Contact_Organization: South Florida Water Management
District
                              Contact_Organization_Primary:
Contact_Position: P.S.M.
Contact_Address:
                                        Address_Type: mailing and physical address
                                        Address:
                                                  Acceler 8
                                                  Suite 150
                                                   2301 Centerpark West Drive
                                        City: West Palm Beach
                                        State_or_Province: Florida
Postal_Code: 33409
                                        Country: USA
```

Page 1

```
0SF 62. gen
```

Contact_Voi ce_Tel ephone: (561) 242-5520 ext 4064 Contact_Electronic_Mail_Address: hehmke@sfwmd.gov

Hours_of_Service: 8:00 am to 5:00 pm EST

Securi ty_Information:

Cross_Reference:

Ci tati on_Informati on:

Series_Information: Publication_Information:

Data_Quality_Information:

Attribute_Accuracy:

Attri bute_Accuracy_Report:

The horizontal location of the benchmark was taken from a hand held G.P.S. unit. The vertical data was collected using a Wild DL-102C Level. Coordinates are based on the Florida State Plane Coordinate System, East Zone, NAD 83/90. Elevations are based on NAVD 1988 with an offset supplied to convert to NGVD 1929.

Logi cal _Consi stency_Report:

Vertical data on the monitoring well was established

using the site bench mark.

Completeness_Report:

74.012' (NGVD 1929) OSF-62 Well (GW-1)

Offset written at wells (-) 1.198' to NAVD 1988.

 $74.\,809'$ (NGVD 1929) OSF-62 WeII (GW-2) . Offset written at wells (-) 1.198' to NAVD 1988.

71.829' (NGVD 1929) OSF-62 Well (GW-3)

Offset written at wells (-) 1.198' to NAVD 1988.

OSF-62 2006 was the site benchmark used for this

survey. NAVD 1988 elevation 67.421' Positional_Accuracy:

Hori zontal Posi ti onal Accuracy:

Horizontal_Positional_Accuracy_Report:
The horizontal position of the benchmark

was established using a hand held GPS. Quanti tati ve_Hori zontal _Posi ti onal _Accuracy_Assessment:

Horizontal_Positional_Accuracy_Value: Lat. 27°54'03.8"

Long. 81°02'41.0"

Horizontal_Positional_Accuracy_Explanation: Value derived

by hand-held GPS unit.

Vertical_Positional_Accuracy:

Verti cal _Posi ti onal _Accuracy_Report:

The onsite benchmark was used to establish the elevations on the monitoring well(s) in this report.

Quanti tati ve_Verti cal _Posi ti onal _Accuracy_Assessment:

Vertical_Positional_Accuracy_Value: 0.058 ft. NAVD88 Vertical_Positional_Accuracy_Explanation: Better than

0.03ft. x sq. root of miles of the level loop.

Li neage:

Source_Information:

Source_Ci tati on:

Ci tati on_Informati on:

Seri es_I nformati on:

Publication_Information:

Larger_Work_Ci tati on:

Citation_Information:

Series_Information: Publication_Information:

Source_Ti me_Peri od_of_Content:

Time_Period_Information:

Si ngl e_Date/Ti me:

Range_of_Dates/Times:

Mul tiple_Dates/Times:

Process_Step:

Process_Description:

Differential leveling was performed using a Wild DL-102C level. The onsite bench mark OSF62 2006 was used to

determine the monitoring well elevation. Elevations

```
were written at the wells in NGVD 1929 with an offset
                                      provided to convert the elevations to NAVD 1988.
                             Process_Date: 20060726
                             Process_Contact:
                                      Contact_Information:
                                                Contact_Person_Pri mary:
Contact_Organi zati on_Pri mary:
Contact_Address:
Spatial _Data_Organization_Information:
         Spatial_Reference_Information:
                   Horizontal Coordinate System Definition:
                             Geographic:
                                      Latitude_Resolution: 27°54'03.8"
                                      Longi tude_Resol uti on: 81°02' 41.0"
                                      Geographic_Coordinate_Units: Degrees, minutes, and decimal
seconds
                             Geodetic_Model:
                   Vertical_Coordinate_System_Definition:
                             Al ti tude_System_Defi ni ti on:
                             Depth_System_Definition:
Enti ty_and_Attri bute_I nformati on:
         Detailed_Description:
                   Enti ty_Type:
                   Attri bute:
                             Attribute_Domain_Values:
                             Attribute_Value_Accuracy_Information:
         Overview_Description:
Distribution_Information:
Distributor:
                   Contact_Information:
                             Contact_Person_Pri mary:
                            Contact_Address:
                                      Address_Type: mailing and physical address
Address: 2525 Drane Field Rd., Suite 7
                                      City: Lakel and
                            State_or_Province: Florida
Postal_Code: 33811
Country: Polk
Contact_Voice_Telephone: (863)-646-4771
                             Contact_Facsi mi l e_Tel ephone: (863)-646-3378
                             Contact_El ectronic_Mail_Address: kglass@keithandschnars.com
                             Hours_of_Service: 8:00-\overline{5}:00 est.
         Distribution_Liability: None
         Standard_Order_Process:
Di gi tal_Form:
                             Di gi tal _Transfer_I nformati on:
Di gi tal _Transfer_Opti on:
                                      Online_Option:
                                                Computer_Contact_Information:
                                                          Network_Address:
                                                          Di al up_l nstructi ons:
                                      OffLi ne_Opti on:
                                                Recording_Capacity:
         Available_Time_Period:
                   Time_Period_Information:
Single_Date/Time:
                             Range_of_Dates/Times:
                             Mul tiple_Dates/Times:
Metadata_Reference_Information:
         Metadata Date: 20060809
         Metadata_Contact:
                   Contact_Information:
                            Contact_Person_Pri mary:
Contact_Person: Kenneth T. Glass, P.S.M.
Contact_Organization: Keith and Schnars, P.A.
                             Contact_Organi zati on_Pri mary:
                                                  Page 3
```

0SF 62. gen

OSF 62.gen Contact_Position: Director of Surveying and Mapping Lakeland

Contact_Address:

Contact_Address:

Address_Type: mailing and physical address
Address: 2525 Drane Field Rd., Suite 7

City: Lakeland
State_or_Province: FL
Postal_Code: 33811
Country: USA
Contact_Voice_Telephone: (863) 646-4771
Contact_Facsimile_Telephone: (863) 646-3378
Contact_Electronic_Mail_Address: kglass@keithandschnars.com
Hours_of_Service: 8:00 am to 5:00 pm EST

Metadata_Standard_Name: FGDC Content Standards for Digital Geospatial Metadata
Metadata_Standard_Version: 19940608
Metadata_Security_Information:

	The second secon	1163/40
SAME CREW		
7/76/2006		
05F-62 REDO		
BY BS MEAN HI	F3 MEAN	ELEVI ADJ. ELEV REMARKS
G.43		[] [] [] [] [] [] [] [] [] []
BM DSF 62 6.29 \$ 6.290 70-924		131.634 POURED CONE, MON. W/ S. F. W.M.D. BRASS DISK
6.75		
18,87		la communicación de mande de la completa de la comp La completa de la comp
	The state of the s	A Company of the second of the company of the second of th
of the second Complete (1987) is the second of the second	0.98	72.814
WELL PIPEL	090 H 0.897	701027 2" PYC PIPE NE OF ABOVE GROUND VAULT
	2.69	LEVO ZOTE
omeny test of seven tradition of the experience	2.69	74.01Z
	er en en en en e n en	= 1.198 To 1440 88
	.σ. <u>1</u> 4	73611
DELL FIREZ	0.10	70 BEN 2" PVC PIPE SE OF ABOVE GROUND VAULT
	0,06	ACND 29.
	0.30	72.022 74.809
Big bloom management of a commission was summarized as a state of the	to the formation and the second secon	88 avan 87
3.28 73.858	3./3	72.63
DELL PEPE 3 3,23 3.227 71-07	3,080	수 있는 그 사람들은 사람들이 되는 것이 되었다. 그 사람들은 사람들은 사람들은 사람들은 사람들은 사람들은 사람들은 사람들은
	3.03	57.844 8" PVC PIPE IN ABOVE GROUND VAULT
3.17 9.68	7,24	HAVE ZEE PLANTED TO THE PLANTED TO T
en de la companya de La companya de la co	Long Committee after a few and the committee of the commi	61.942 71.829
anders der seiner der s Der seiner der seiner	0.21	73 /-a - 1.198 TO NAVO 88
enter de la companya		
WELL TIPE Z	0.25 0 0.250	70-824 2" PVC PIPE SE OF ABOVE GROUND VALLT
and the second of the second o	0.21	THE REPORT OF THE PROPERTY OF
A CONTRACT AND	0.75	1921019 74.80G
The state of the s		FINS 88
and the second s	1.13	72,815
DECL PIPE /	1.04 1.043	70.028 2" PUC PIPE NE OF ABOUE GROUND VAULT
	0.96	NAVD 253
	3.13	74,013
and the second of the second o		-1.198 To WAYD 88
	6.58	67.421
By 05 62	6.44 à 6.437	64.634 64.634 POURED CONC. MON. W/S. F. W.M.D.
	6.29	FLAT HAVD 88 BRASS DISK
	19.31	



SOUTH FLORIDA WATER MANAGEMENT DISTRICT

Rev. 4/01


COUNTY	PROJECT			DESIGNATION				
OSCEOLA			Structure OSF-62					
SECTION 5	TOWNSHIP 30 SOUTH			RANGE 33 EAST				
GEOGRAPHIC INDEX OF QUAD	•							
Established by KEITH AND SCHNA	ARS	NAME OF QUADRANGLE						
Recovered by		LAKE MARIAN NE						
SET CLASS "C" MONUNENT WITH BRASS DISK.	SFWMD							
SURVEYOR B. MILLER (Keith and DATE 07/14/2006	Schnars)	FIELD I	BOOK, 1163,	pgs. 17,	20-23			
HORIZONTAL DATUM: 1983 with	1999 correcti	on, Z	ONE East					
VERTICAL DATUM: NGVD 192	9 and NAVD 1	1988						
CONTROL ACCURACY: HORIZO	NTAL HAND-HEL	D GPS,	3 rd Order V	ERTICAL				
STATE PLANE COORDINATES	X = 641721	•	Y = 1296735		EL. (NGVD 1929)			
					68.619'			
					EL. (NAVD 1988)			
					67.421'			
LATITUDE <u>27º 54' 03.8"</u>			LO	NGITUDE	81º 02' 41.0"			
	DESC	RIPTION	N					
South Florida Water Management Dis	strict brass disk se	t in concr	rete monumer	nt stampe	d OSF 62 / 2006			
The benchmark is located on the 3.5					1 a T 3			
To reach the mark from the intersection A distance of 18 miles to mile marker								
edge of pavement of the south bound								
Notable Land marks:	Notable Land marks:							

SKETCH



SOUTH FLORIDA WATER MANAGEMENT DISTRICT

Rev. 4/01





The NGS Data Sheet

See file dsdata.txt for more information about the datasheet.

```
AF6159 DESIGNATION - Q 199
AF6159 PID - AF615
 AF6159
          PID
                              AF6159
          STATE/COUNTY- FL/OSCEOLA
 AF6159
          USGS QUAD - LAKE MARIAN NE (1972)
 AF6159
 AF6159
                                         *CURRENT SURVEY CONTROL
 AF6159
 AF6159
                                                       081 03 36.
 AF6159* NAD 83(1986) - 27 53 09.
                                                (N)
                                                                            (W)
                                                                                      SCALED
                                                                  66.91
 AF6159* NAVD 88
                                      20.393
                                                (meters)
                                                                                      ADJUSTED
                                                                            (feet)
 AF6159
          GEOID HEIGHT-
 AF6159
                                       -27.23
                                                 (meters)
                                                                                      GEOID03
          DYNAMIC HT -
 AF6159
                                        20.363 (meters)
                                                                   66.81
                                                                            (feet)
                                                                                      COMP
 AF6159
          MODELED GRAV-
                                  979,159.4
                                                                                      NAVD 88
                                                 (mgal)
 AF6159
 AF6159
          VERT ORDER - SECOND
                                          CLASS 0
 AF6159
 AF6159. The horizontal coordinates were scaled from a topographic map and have
 AF6159.an estimated accuracy of +/- 6 seconds.
 AF6159. The orthometric height was determined by differential leveling
 AF6159.and adjusted by the National Geodetic Survey in June 1991..
 AF6159
 AF6159. The geoid height was determined by GEOID03.
 AF6159
AF6159. The dynamic height is computed by dividing the NAVD 88 AF6159. geopotential number by the normal gravity value computed on the AF6159. Geodetic Reference System of 1980 (GRS 80) ellipsoid at 45
 AF6159.degrees latitude (q = 980.6199 \text{ gals.}).
 AF6159
 AF6159. The modeled gravity was interpolated from observed gravity values.
 AF6159
                                                               Units Estimated Accuracy MT (+/- 180 meters Scaled)
 AF6159;
                                   North
                                                     East
 AF6159; SPC FL E
                                                 194,090.
                               393,560.
 AF6159
 AF6159
                                          SUPERSEDED SURVEY CONTROL
 AF6159
 AF6159
          NGVD 29 (??/??/92)
                                      20.764
                                                                  68.12
                                                                            (f) ADJ UNCH
                                                                                                 2 0
                                               (m)
 AF6159
 AF6159.Superseded values are not recommended for survey control. AF6159.NGS no longer adjusts projects to the NAD 27 or NGVD 29 datums.
 AF6159. See file dsdata.txt to determine how the superseded data were derived.
 AF6159
 AF6159_U.S. NATIONAL GRID SPATIAL ADDRESS: 17RML940845(NAD 83)
 AF6159_MARKER: DB = BENCH MARK DISK
 AF6159_SETTING: 7 = SET IN TOP OF CONCRETE MONUMENT
AF6159_SP_SET: SET IN TOP OF CONCRETE MONUMENT
AF6159_STAMPING: Q 199 1960
AF6159_STABILITY: C = MAY HOLD, BUT OF TYPE COMMONLY SUBJECT TO
 AF6159+STABILITY: SURFACE MOTION
 AF6159
 AF6159
          HISTORY
                          - Date
                                        Condition
                                                              Report By
          HISTORY
                          - 1960
 AF6159
                                        MONUMENTED
 AF6159
 AF6159
                                          STATION DESCRIPTION
 AF6159
 AF6159'DESCRIBED BY COAST AND GEODETIC SURVEY 1960
 AF6159'4.6 MI NW FROM KENANSVILLE.
 AF6159'4.65 MILES WEST AND NORTHWEST ALONG STATE ROAD 523 FROM THE
AF6159'JUNCTION OF U.S. HIGHWAY 441 AT KENANSVILLE, AT THE JUNCTION AF6159'OF A DRIVE LEADING SOUTHWEST TO THE LUCKY L. RANCH, 52 FEET AF6159'SOUTHWEST OF THE CENTER LINE OF ROAD, 49 1/2 FEET NORTHWEST OF AF6159'THE CENTER LINE OF THE NORTHWEST ONE OF TWO DRIVES, 1 1/2 FEET
AF6159 NORTHEAST OF A FENCE LINE, 2 FEET SOUTHEAST OF A STEEL WITNESS AF6159 POST, ABOUT 1 1/2 FEET BELOW THE LEVEL OF THE HIGHWAY, AND SET
 AF6159'IN TOP OF A CONCRETE POST PROJECTING 4 INCHES.
```

*** retrieval complete. Elapsed Time = 00:00:00

The NGS Data Sheet

```
See file dsdata.txt for more information about the datasheet.
```

```
AF6158 DESIGNATION - R 199
 AF6158
         PID
                          AF6158
         STATE/COUNTY- FL/OSCEOLA
AF6158
         USGS QUAD - LAKE MARIAN NE (1972)
 AF6158
 AF6158
                                   *CURRENT SURVEY CONTROL
 AF6158
 AF6158
                                                081 04 26.
 AF6158* NAD 83(1986) - 27 53 32.
                                          (N)
                                                                  (W)
                                                                           SCALED
 AF6158* NAVD 88
                                 20.671
                                                         67.82
                                                                           ADJUSTED
                                          (meters)
                                                                  (feet)
 AF6158
 AF6158
         GEOID HEIGHT-
                                  -27.25
                                           (meters)
                                                                           GEOID03
 AF6158
         DYNAMIC HT -
                                   20.640 (meters)
                                                          67.72
                                                                  (feet)
                                                                          COMP
 AF6158
         MODELED GRAV-
                             979,156.7
                                                                           NAVD 88
                                           (mgal)
 AF6158
 AF6158
         VERT ORDER - SECOND
                                     CLASS 0
 AF6158
 AF6158. The horizontal coordinates were scaled from a topographic map and have
 AF6158.an estimated accuracy of +/- 6 seconds.
 AF6158
 AF6158. The orthometric height was determined by differential leveling
 AF6158.and adjusted by the National Geodetic Survey in June 1991..
 AF6158
 AF6158. The geoid height was determined by GEOID03.
 AF6158
AF6158. The dynamic height is computed by dividing the NAVD 88 AF6158. geopotential number by the normal gravity value computed on the AF6158. Geodetic Reference System of 1980 (GRS 80) ellipsoid at 45
 AF6158.degrees latitude (g = 980.6199 \text{ gals.}).
 AF6158
 AF6158. The modeled gravity was interpolated from observed gravity values.
 AF6158
                                                              Estimated Accuracy
 AF6158;
                                                       Units
                              North
                                              East
 AF6158; SPC FL E
                           394,270.
                                           192,730.
                                                          MT
                                                              (+/- 180 meters Scaled)
 AF6158
 AF6158
                                    SUPERSEDED SURVEY CONTROL
 AF6158
 AF6158
        NGVD 29 (??/??/92) 21.041 (m)
                                                         69.03 (f) ADJ UNCH
                                                                                    2. 0
 AF6158
AF6158.Superseded values are not recommended for survey control. AF6158.NGS no longer adjusts projects to the NAD 27 or NGVD 29 datums.
 AF6158. See file dsdata.txt to determine how the superseded data were derived.
 AF6158
 AF6158_U.S. NATIONAL GRID SPATIAL ADDRESS: 17RML927852(NAD 83)
 AF6158_MARKER: DB = BENCH MARK DISK
 AF6158_SETTING: 7 = SET IN TOP OF CONCRETE MONUMENT
AF6158_SP_SET: SET IN TOP OF CONCRETE MONUMENT AF6158_STAMPING: R 199 1960
 AF6158_STABILITY: C = MAY HOLD, BUT OF TYPE COMMONLY SUBJECT TO
AF6158+STABILITY: SURFACE MOTION AF6158_SATELLITE: THE SITE LOCATION WAS REPORTED AS SUITABLE FOR
 AF6158+SATELLITE: SATELLITE OBSERVATIONS - April 30, 2005
 AF6158
 AF6158
         HISTORY
                       - Date
                                   Condition
                                                      Report By
 AF6158
                      - 1960
         HISTORY
                                   MONUMENTED
                                                      CGS
 AF6158
         HISTORY
                      - 1963
                                   GOOD
                                                      NGS
 AF6158
         HISTORY
                       - 20050430 GOOD
                                                      GEOCAC
 AF6158
 AF6158
                                    STATION DESCRIPTION
 AF6158
 AF6158'DESCRIBED BY COAST AND GEODETIC SURVEY 1960
 AF6158'5.5 MI NW FROM KENANSVILLE.
 AF6158'5.5 MILES WEST AND NORTHWEST ALONG STATE ROAD 523 FROM THE
 AF6158'JUNCTION OF U.S. HIGHWAY 441 AT KENANSVILLE, ON THE OUTSIDE OF A
 AF6158'SLIGHT CURVE WITH TANGENTS EXTENDING EAST AND NORTHWEST THAT IS
 AF6158'THE NORTHWEST END OF A S CURVE NORTHWEST AND SOUTHEAST, 50 FEET
 AF6158'SOUTHWEST OF THE CENTER LINE OF ROAD, 4 1/2 FEET EAST OF POWER
```

```
AF6158'LINE POLE NO. 17-612-41-11, 3 FEET SOUTHEAST OF A HIGHWAY AF6158'RIGHT-OF-WAY POST, 1 1/2 FEET NORTHEAST OF A FENCE LINE, 2 FEET AF6158'NORTHWEST OF A STEEL WITNESS POST, ABOUT 2 FEET BELOW THE LEVEL AF6158'OF THE ROAD, AND SET IN THE TOP OF A CONCRETE POST PROJECTING
AF6158'4 INCHES.
AF6158
AF6158
                                                  STATION RECOVERY (1963)
AF6158
AF6158'RECOVERY NOTE BY NATIONAL GEODETIC SURVEY 1963
AF6158'RECOVERED IN GOOD CONDITION.
AF6158
AF6158
                                                  STATION RECOVERY (2005)
AF6158
AF6158'RECOVERY NOTE BY GEOCACHING 2005 (MAG)
AF6158'RECOVERED IN GOOD CONDITION.
*** retrieval complete.
Elapsed Time = 00:00:00
```

Closure Report for file V:\PROJECTS-NEW FORMAT\16434.07 - SFWMD - Monitoring Well Sites\TASK 2

Job No. / Task No. : 1643407 / 22003 OSF 62 BENCHRUN

Benchmark No. : R 199
Starting BM Elev. : 67.820
Ending BM Elev. : 66.910
Unadjusted Ending Elev.: 66.938
Closure Error : 0.028
Length of Level Run : 4,677.740
Allowable Error : 0.028
Units : Feet

Closure is within allowable tolerances

Adjustment proportional to total distance

Pt.#	Unadj. Elev.	Adj. Elev.	Description
======	========		_==========
R 199	67.820		
TBM1	70.226	70.225	
TBM2	69.300	69.296	
TBM3	68.874	68.867	
TBM4	68.779	68.770	
TBM5	68.761	68.749	
TBM6	68.473	68.458	
TBM7	68.468	68.451	
TBM8	68.433	68.413	
TBM9	67.991	67.968	
TBM10	68.323	68.298	
TBM11	68.109	68.081	
Q 199	66.938	66.910	

Job No. / Task No. : 1643407 / 22003 OSF 62 BENCHRUN

Benchmark No. : Q 199
Starting BM Elev. : 66.910
Ending BM Elev. : 67.820
Unadjusted Ending Elev.: 67.878
Closure Error : 0.058
Length of Level Run : 37,606.020
Allowable Error : 0.080
Units : Feet

Closure is within allowable tolerances

Adjustment proportional to total distance

Pt.		Unadj. Elev.	_	Elev.		scripti	
=====		=========	=====		=====		
_	199	66.910					
	3M12	67.900		7.899			
	3M13	67.953		7.952			
	3M14	68.088		3.086			
	3M15	67.927		7.924			
	BM16	68.343		3.340			
	3M17	68.947		3.943			
	3M18	68.293		3.288			
	3M19	68.566		3.560			
	3M20	68.812		3.806			
	3M21	68.969		3.962			
	3M22	69.500		.492			
	3M23	65.131		5.123			
	3M24	67.278		7.270			
	3M25	68.012		3.003			
	3M26	68.025		3.015			
	3M27	68.246		3.235			
	BM28	67.769		7.758			
	3M29	67.590		7.578			
	3M30	68.725		3.712			
	3M31	68.512		3.499			
	BM32	68.329		3.315			
	3M33	66.655		6.640			
	BM34	66.731		716			
	BM35	67.547		7.531			1.1
	3M36	69.075		0.058			
	3M37	70.617		.600			
	3M38	70.737		719			
	3M39	70.133		.114			
	3M40	69.431		.412			
	3M41	72.790		770			
	BM42	73.058		.038			
	3M43	72.584		.563			
	3M44	72.198		176			
	3M45	72.154		.131			
	3M46	72.164		1.141			
	3M47	72.092		.068			
	3M48 7 62	68.667		1.643			
	3M49	67.446 69.346		.421 .321			
	3M50	68.969		3.944			
	3M51	69.217		1.191			
	3M52	69.145		0.118			
	3M53	68.559		.531			
		68.384		3.356			
	3M54 3M55	67.873		.844			
	3M56	65.710		6.680			
	3M57	67.582		7.552			
	3M58	66.848		.332			
	3M59	68.270		1.238			
	3M60	67.226		1.230			
	3M61	67.802		7.769			
	3M62	69.100		.066			
		07.100	9,2				

TBM63	68.626	68.592				
TBM64	67.834	67.799				
TBM65	68.180	68.144				
TBM66	69.055	69.019				
TBM67	69.076	69.039				
TBM68	68.713	68.675				
TBM69	68.611	68.572				
TBM70	70.839	70.800				
TBM71	71.150	71.110				
TBM72	70.738	70.697				
TBM73	70.233	70.192				
TBM74	69.693	69.651				
TBM75	69.787	69.744				
TBM76	69.440	69.396				
TBM77	69.006	68.962				
TBM78	68.587	68.542				
TBM79	68.411	68.365				
TBM80	68.164	68.118				
TBM81	68.072	68.025				
TBM82	68.206	68.158				
TBM83	67.924	67.876			•	
TBM84	68.306	68.257				•
TBM85	68.377	68.327				
TBM86	68.445	68.395				
TBM87	69.167	69.116				
TBM88	68.307	68.255				
TBM89	68.415	68.363				
TBM90	68.454	68.401				
TBM91	68.474	68.420				
TBM92	68.843	68.789				
TBM93	69.039	68.984				
TBM94	69.262	69.206				
TBM95	70.177	70.121				
TBM96	69.696	69.639				
TBM97	69.379	69.321				
R 199	67.878	67.820				