REGISTRATION WORKSHEET - G3ANW Addendum Site Name: **G3ANW** Today's Date: 6/15/2009 Type Recorder: CR-10 Activity: Addendum Effective Date: 6/11/2009 Start Date of Data: K. Snyder/SCADA Bus. Area: SCADA/IM Agency: SFWMD Internal Order: Customer: Fund: Elvie Ebanks Agency: SFWMD Project Manager: Bus. Area: **7314** Contract #: Project Name: Legal Mandate: Short Common Name / Description: Proj. Mgr. Notes: Addendum added to update surveying data and establish Ref. Elev. for GW well... Site Directions: See SCADA file folder for G3ANW..... Site Address (if any): Transportation: Airboat Lock type or combination: Abloy S Stand-Alone Recorder (Non-Flow Site) Structure Type: Recorder Location/Purpose: Array ID Configuration table attached SURVEY INFORMATION B.M. Elevation: 13.30 ft Date: 6/6/2007 Stamp: G3ANW NGVD 29 Agency: SFWMD Type: **IROD** Datum: Located 5.7 from Staff Gage/Rod in PVC pipe with logo cap.... Benchmark Location/ Description COMMUNICATIONS INFORMATION

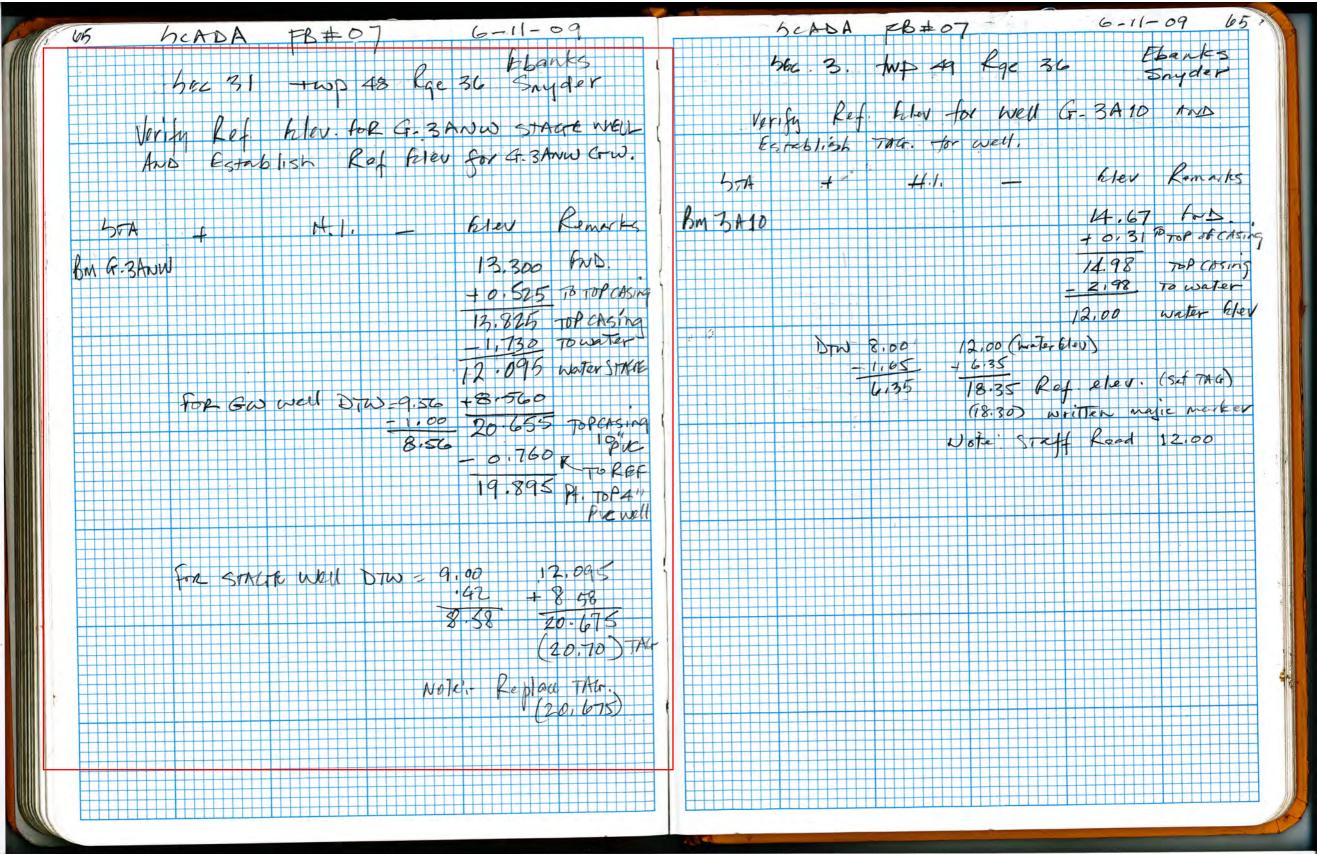
C	Communicatio	ons System:	Loggernet Server:		Loggernet IP Ac	ddress:	
Tower:		Communication Type:		R.F. Code/Modem	n Address:	R.F. Access Point:	
Pho	one Number:						
RT	ΓU Address:	Gateways:					
WEL	LL INFORMAT	TION					

	Customer			Top of	Bottom	Ground	Benchmark	Benchmark	
Sensor	Ref	Ref Elev	Elev Date	Well	of Well	Elev	Elev	Datum	Ref Elevation Location
STG1		20.675 ft	6/11/2009	20.675 ft			13.30ft	NGVD 29	X mark set top of well platform under cover and denoted by brass tag
GW1		19.895 ft	6/11/2009	19.895 ft			13.30 ft	NGVD 29	Mark set top of 4" PVC well (Remove coupling) denoted by brass tag

			Meas Pt									
	GW Land	Depth of	Above	Type of								
Sensor	Elevation	Well	вм	Well	GW Sens	or location	1					
STG1												
GW1												

ADDITIONAL GPS INFORMATION

Item/Parm	Lat	Long	X-Coord	Y-Coord	Sec	Township	Range	Quad	Basin	County	Description
STG1	26 15 59	80 46 46			31	48	36	Goddens Strand		Broward	
GW1											













15 TO NAVD 1988

06.11 2009



SOUTH FLORIDA WATER MANAGEMENT DISTRICT

Rev. 4/01

COUNTY Broward	PROJECT G	BANW Well Site	DESIGN	ATION								
			"G3ANV	V 2007"								
SECTION None	TOWNSHIP	<u>None</u>	RANGE	<u>None</u>								
GEOGRAPHIC INDEX OF QUAD												
Established by Keith and Associat	tes	NAME OF QUADRANGLE										
		Goddens Strand										
SURVEYOR <u>D. Ferels</u> DATE	09/10/2007	FIELD BOOKS 273 PAGE 54 and 279 PAGE 20										
HORIZONTAL DATUM: 1983/99	ZONE E											
VERTICAL DATUM: NGVD 1929 and NAVD 1988 Benchmark was established by GPS												
CONTROL ACCURACY: HORIZON	NTAL Third	VERTICAL Thir	d									
STATE PLANE COORDINATES	X 728423.2	Y 702587.7		NGVD 1929 EL. <u>13.3'</u>								
				NAVD 1988 EL. <u>11.9'</u>								
LATITUDE 26°15'59.1"		LON	NGITUDE	-80°46'46.2"								
	DESCRIPTION											
To Reach:												
Benchmark is accessible only by buggy, a												
75 and 4.7 miles east of Lemon Grove Ros of 10' ± encased in a 6" PVC pipe backfille												
The benchmark and PVC pipe are located												
				gaaga								
Notable Land marks:												
_												

SKETCH

See Attached photos.



SOUTH FLORIDA WATER MANAGEMENT DISTRICT

Rev. 4/01



G3ANW WELL SITE



09/7/07
Keith and Associates, Inc.
Site Benchmark G3ANW 2007

G3ANW WELL SITE

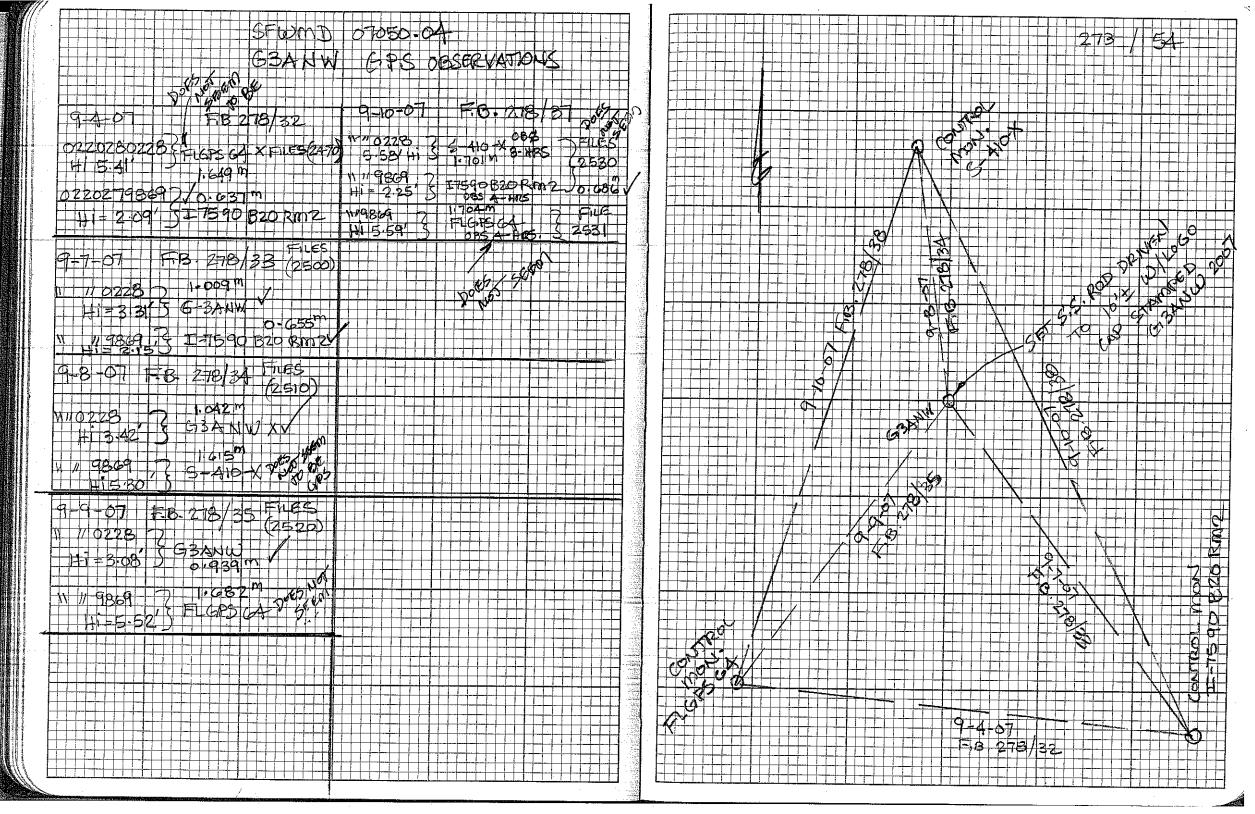


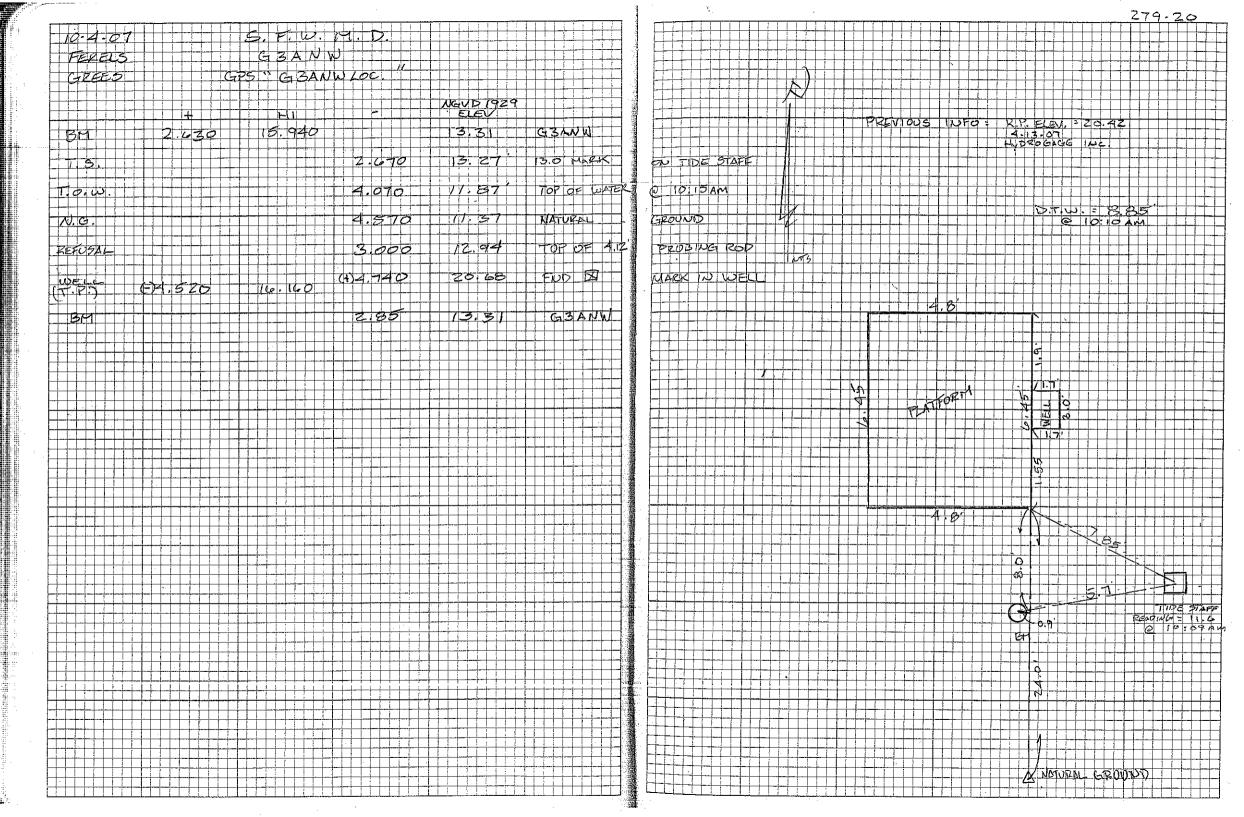
09/7/07 Keith and Associates, Inc. Site Benchmark G3ANW 2007

G3ANW WELL SITE



09/7/07 Keith and Associates, Inc. Staff Gauge







South Florida Water Management District Benchmark Database

Report run on: March 17, 2008 3:37 PM

Designation: G3ANW

County: BROWARD

USGS Quad: GODDENS STRAND

Project: G3ANW WELL SITE

Sec: 31 Twp: 48 Rge: 36

Status:

NAD 1927 Coordinates:

N =

E =

Adjustment:

NAD 1983 Coordinates:

X = 728423.200

Y = 702587.700

Adjustment:

Order: Class: Latitude: 261559.100 Scaled values only

Longitude: 804646.200

Monument By: KEITH AND ASSOCIATES

Year: 2007 Type: H/V

Stamping: G3ANW 2007

Party Chief: Field Book 273 Page: 54

Page. 54

NGVD 1929 Elevation: 13.300

Order: 3 Class:

NAVD 1988

Elevation: 11.900

Order: 3 Class:

Description:

TO REACH: BENCHMARK IS ACCESSIBLE ONLY BY BUGGY, AIRBOAT OR HELICOPTER AND IS LOCATED APPROXIMATELY 7.3 MILES NORTH OF INTERSTATE 75 AND 4.7 MILES EAST OF LEMON GROVE ROAD (C.R. 833). THE BENCHMARK IS A STAINLESS STEEL ROD DRIVEN TO REFUSAL AT A DEPTH OF 10' ± ENCASED IN A 6" PVC PIPE BACKFILLED WITH ROCK WITH A 6" LOGO CAP GLUED ATOP AND STAMPED G3ANW 2007. THE BENCHMARK AND PVC PIPE ARE LOCATED 8.0' EAST OF THE S.E. CORNER OF THE WELL PLATFORM AND 5.7' S.W. OF THE STAFF GAUGE.