2	BCB	18 82	3	11-13-98			30	26	F8 83		1-13-98	11111
						-						
	Lides Co	ATD FOR DO		Dest Farme	4							
574		+1		éné.	Br			Commé	~ · · S			
					30.37			0.5.6.5.	3m 58 DT.			<u>e</u> 1,
	7.02	37.39			NAD 1729			X	AS P	ER Der	11 ASSC.	
	45.0							·\			_	
17			4.72	32.67					- (58u	JTM 195	Z	
X			2.54						(NOW			
	4.00	30.67				· · · ·				HE I	2-19-02	
	3.20										HIT HUDSON \$ MORES	J
13			4.22	32.45							& Mollis	SEL
			3.04								7	
	4.15	34.40				1						
	3.11											
17			4.00	32.00								
			2,60									
	2.49	34.49										
	4,77		1 00									
17			4.22	30.27								
	A		3,04									
	3.01	33.88										
	3.65											
2			3.67	30 21								
			2,71			i i						
	5.00	35.2										
	.4. 00		1.1									
13			4.17	31.00								
			2.11									
	5.90	37.04										
	1.67											
		Lidies Contr	D FR. 13									
												6

6	308	18 23	11-	13.98	
13					
		Levies Contro	FR. Per 17	2	
STA		1		- المتعار	Br
- D.L		HT 37.04		Ca Lation -	Der
		31.04	5.57		
7				31.47	
			1,49		
	4.73 2,53	36.20			
	2,55				
R			4.59	21 1 1	
N 10			2,07	31.61	
	4.79				
	4.79 2.47	36,40			
-			4 31		
P			4.81 2.45	31.59	
	1 1 1				
	2.85	36.00			
	6.05		00		
Br			U.33 0.93	29.07	29.07
Pr			0.93		
		RETURN	LENELS		
	. 4.37	2			
	0.89	36.04			
12			4.45	31.59	
11			281	31.27	
	4.79				
	2.47	34.38			
	6 - (170		
17			4.79 2,47	31,59	
	1		6,41		
	4.75	30.34			
	2.51		1		
12			4.36	31.48	
			2,40	0 0	
	5.74	27 07			
	5.74	37.22			
		RETARN LEVELS C	->. T. V	*	
		-			

SET BALLEI A SEDMD. ALUM CAP IN A 11/4' I FITE SET IN CONC. 0.3' BELOD GRUND STAMPED BUT LEN 1998" MARK IS BUD MILES DEST OF THE JET. OF SE 29 6 SR 82. TO REACH PROCEED THE GATE & ENTRANCE TO DIDERT FROM GROVE. MARE SUPPER LEFT, NEPDING ERST. O.T.MI TO N.E. COR OF GROVE ON PO' BEND W D. TO THE SOUTH CONTINUE SOUTH ON TO 0.4 M. TO STA. LOCATON ON RIGHT. & DELL STE, DFB. MORE IS SET IN THE E OF A TORT RAMP FROM THE ROLL DD. TO TOP OF A RETAIND LEVEE 21.1' DEST OF A METEL DIT FOST IN SEC. 35 TOP, 455 ROE, 27E,

11-18.98

An

F8 83

Comments

Zab

	3m	10	T	1				LP.	STA	2
	1,20	0.20 1.90 0.00	5.06	2,84 2,42	00.Ë	N 19 - 19	4 54 3.22			308
		37.52	30.15 30.55	34.80	34 64	33.82	35.4	31.22	RETURN LEVE	FB 83
Zetal Lis	7.15 0.11	4,3) 2,95	3.77 3,49	4. uz 2.u4	4.18		4.93	U.V2 V.V4	-s Cowito Fe.	
	30.37 30.77 -	31, 34 32:24	31.09	30.02	29.44		30.721	31.10	Fo. 13	-13.93
	30, 37								Br	
	3	1	1		1	- (-	1			
	R									Bal
	_ % 3		· · · · · · · · · · · · · · · · · · ·							3
	orm 73. 12									78 83
	Lillol									/
	0.00						\$ MORESSE!	MT HUDSON		1.13.93
1										

(E)	BCB	F8 83	11-13-98	Zeb #83 11-13.78
		10 0 0	ER Port To Bmy LCZ	
		Fran Bre Pos		Comments
STA	*	utz -		
			32.24	A'X' Cot N J.2 BOUT & BASIC OF FRE TRANSMOSION
	3.90	36.14		TOLE AS THE TRAI & ASSRE DECK.P. SHELT. DESIGNATION "TOM 30 - 15"
P		4.	38 31.56	AS PER DENIASSC,
14		2.1	a 8 31.26	
	4.16	35.12		AT Mollisse:
R		4.	42 2120	\$ \$ \$ \$ \$ \$ \$ \$ \$ \$ \$ \$ \$ \$ \$ \$ \$ \$ \$
		2.	84 31.30	
	3.45	34.75		
		3.	89	
TP		3.	37 30.86	
	4,71	35.57		
	2.55		49	
TP		2,	49 31.08	
	4.00	35.08		
	3:2.0	4	05 2102	
1P			31.03	
	3.97 3.29	35.00		
	3.27		12	
TP		4. 3.	30.87	
	4.17 3.09	35.04		
-0	207		52	
TP		2:	52 74 30.52	
	4.26	34.78		
	3.00			
TP		4. 2.	59 30.11	
	4.20 3.06	34.31		
	3.06			

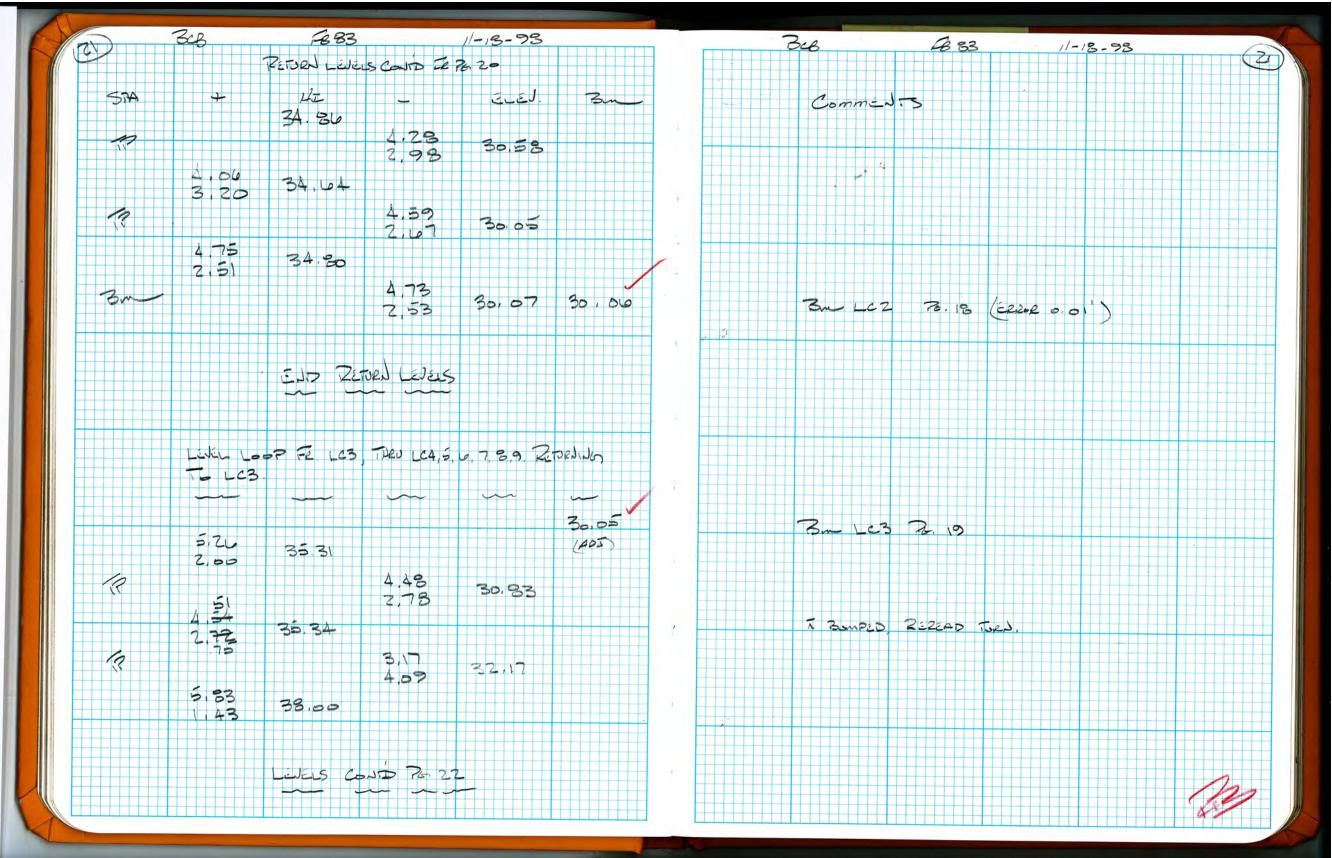
0	BCB	18 8:	3 ,/-	-13-93			B	CB			PB+	83)	1.13.98	2
2			D FZ 72. 15													/ /0	•
			12 12, 12														\pm
STA	+	HI 34:31		E.i.l.	Bin			Co	mme	175							-
		34.31															#
17			4.54	29.77													+
	1.99		2.12			- 4				4:							#
	4.99 2.27	34.76															
			11-21														
4D			4.21 3.05	30.55					2								#
1P	493		000														#
	4.93	35.48								1.11							#
			5.45					TOP	071	4"I,P.	ince	ncrete	2,0.	3'bel	ou gra	ring SI	ur\$
TBM			1.81	30.03	30,03	1			¢								
						. <u>8</u> 7 - 2	/ <u>.</u>										
			1														
	<u> </u>	vin hev	e s														#
BM	5.39																
	1.87	35.42															
YD	1.0 (5.00														+
			5.00	30.42													
	4.32	34.74															#
	2.94	JT. /T												1			
TP			4.99 2.27	29.75													
	1 11		2.27	~ // />													#
	4.51 2.15	34.26															#
	8.15		1411														
P			4.14 3×10	30.10													+
	4.70																#
	4.70 2.56	34.80															#
			4.28														#
P			4,28	30.52													-
	4.40 2.86	34.92					2 .										
	2.86																#
																	#
	Ret	om Level	s Contid P	E 17													
			P P	2.10													1

BCB FB#83 F 11.13.98 IB #83 BCB 11.13.98 T Return Levels Cont & Sim PG 16 Comments M.I. Eleo. SHA B.M. + 3492 P 4.05 30.87 3.21 100 -4.23 35.10 303 4.12 TP 30.98 4.00 34.98 3.98 YP 31.00 3.28 4.58 1 35.58 4.83 T 30.75 4.10 3.16 34.85 3.64 TP 31.21 4.48 35.69 24.16 3.10 TP 31.53 4.55 36.08 2.71 3.84 T.B.M. 32.24 32.24 "TBM 30-15" PG-15 (Ecror 0.00") End Revin Levels m m Al

B Zeb	+6 93	11-18-93	B1B -8 83 11-18-98
Linder			
STA +			Comments 757 57 114: I.P. IN CONC. 78. 14
4.4. 2.8	5 32 24		(Norie: CRD DAS NOT SET IN T.P. DIEN WE APRILED D'LEVELS
Bu		38 30.00 30.00	Bun LC2 A SIDME AND CAP IN A 11/4" T.P.
4.7. 2.5	Z 54.30	75 30.05	SET N CONC. 0.3' BLOD GEND STRAPED' BALL21898" MARK IS 1.40 mi. 5" ON MEN ENTRANCE RD. TO AFFICE CONLIDEDT EREMS (CO-OP3 GROVE), BLO MI, WEST
4,73 2,53	34.78	<u> </u>	DE JUT OF HOY 29 0 82, 12 D. LOGIL OF RO IN LING DI THE PROJECTED E OF A LARM- DITCH LEODING ÉAST. Die, 3 IDP, AUS RAE 27E
17 4.72 2.54	2.	73 30.25	
TP 4.55	4.	82 44 30.15	
12	<u>لا</u>	23 35,47	
2.54	35,19	12	
4.45	35,47	09 31.02	
3.98	4. 2.	50 30,97	
	Levies Conto	725 19	

	BCB	A8 83	μ	- 13-93	1 1 1 1 1 1 1 1 1 1 1 1 1 1 1 1 1 1 1 1	3CB	F8 83	11-12-98	
		Lévics Cont	D Fe. 72. 13						
STA	4	45 34.95		تحسك	Bu	Conmed	13		
<u>P</u>	4.49	35.83	8.9 3,95	31.34				HT HUDSON T. GRANAM B. MORRISSE!	
17	2,77		4,36	31,47				\$ Modelisse?	
10	4.01	35,48	107						
	6.30	36.91	4,67 2,39	30.01		4 AZ			
17			5.90	30,95					
19	2.30	35.35	4.13	31,22					
	2.30	35,62	3,13	50.22	1				
Br			5.57	30.05	30,045	I.7. 52T	1 Cosc. 014' 7	n. 7. Aun. CAP , à A 1 SED GIZID. STAMPED	>
		RETSEN	ليتباتين محم			3m LC3 Go Dist	1998" To REACH!	TR. THE DET. OF HON 29 TO ENTRANCE TO D.C. BOCLED SONTH ON ENTR	De e
	5.49	35.54				20.2.25	Mi. To MAIN OFFIC RECELY REDSS	is MARK IS IN DEST	2060
10	,		4.32 2.94	31.22			467		
	A.19 3.10	35 30							
		RETORN LEVEL	S CONTÀ 78.						

	303	18 8		-18-93				 Bal			18 8	3		11-	18-7	8	-	
		RETSEN LEJE	S CONTO JE	8.19			·			2	4							Ŧ
-																		Æ
STA	+	H-E		. لاتت ا	Bun		- and a	Co	mme	236.								-
		45 35.38											12	*				Æ
12			4.45	30193														T.
			2.81	301 /2						4								1
	9.53 3.73	37.40							- 100									T.
	0.73	51.40				ī. —							11					+
1.2			6.98															+
11			9.090 0.300	30,58											M.			1
	4.82	nr h				-									X Ho T Gre	AN AN		+
	4.82 2.44	35.40													6 m	12.00	J	+
10			3.97												e me	166,23	-1	+
			3,29	31,43		-												+
	4.22	35.05				5	1											+
	4.22 3.04	22102																+
10			4.29 2.97			-												+
11			297	31.36		-												+
	3.00																	+
	3,00	34.76																+
10	7 -		4.00															+
11			4,00	30,96														+
	4.40																	+
	2.86	35,36																+
12			2.21															Ŧ
			4.41	30:95														+
	4.11 3.15																	+
	3.15	35.00																+
10			4.39															+
1.4			4.39	30,67														Ŧ
	4.01					1												F
	3.25	34.03																F
			4,30															F
			4.30 2.99	30.33														F
	4.49						-											F
	2.73	34,86																F
																		F
	-					1												F
	K	JORN LEUTL	5 Conto 18	. 21						-							/	1
																	1	



	ZCB	-6 83.	11-18	- 93	328	F8 83	11-18-93
		استناتده (CONTO TE. Pr.	21			
STA	4	Цт	-	ELEL BL	Com	ments	
		38.00	4.04				
TP .			2.62	33.30			
	4.07	38.03				× 1	W HUDSON
12	6.37		2.41		* · · · · · · · · · · · · · · · · · · ·		A MBERISSE! Ø GRALAM
			4.41 2.85	33.62			
	4,53 2,73	38.15					
12	6113		4.50				
12			2,70	33.65			
	ماہ . 4 00 . 2	3831					
12			4.50	33.81			
~~~~	4.1.07		2,70	23, 50			
	20.4	38,43					
Bri			5.50	32.93 32.93			
			1.70		1	CA SUT, P SEDM	D RLOM COP in a 11/4" and GRAD, STRMPED "B.
	5.19	38.12					A. SH OF CO-OP3 OFFICE
10			2,00	33.52	02 C.6	AT TOP OF LEVISE PE	>. W Sic 9, TOP 465, 24: 27E
	4.55	38.07	2,00				
	4.55	50.01	<i>b</i> <del>-</del>				. 083 OFF16E
1,8			4.35	33.72			
	4.69	38.41					Chrovi
1	2.57		5.0				- 22 ekapü
12			5.0	33.31			
	4.70	38.01					
	6170				التساذ	is BETENTION POND	
		المتاتدة وه	ND 72 73		{ Bu uch }		<u> </u>
						CARALES 5	- Da 107

	368	-68 83	11-18-95	Зсв	FB 83	11-18-93
sta P	+	Lévius Couto UI 38.01	4.40 33.55	Commi		
[P	4.97 2.59	38.22	2,55 33.51 2,55			
	4.69	38.20				H HUDSON b GERHAM T MORRISSE!
[P	4.23	37,84	4.39 2.67 33.61			
(P	4.5L 2.75	38.01	4.34 2.92 33.50			
<u>P</u>			4.78 33,23			
10	4.64	37.87	4.41 33.40	5.3~	- LCS, A S.E.DMD	ALUM CAP W A 1414" Z
2	4.33 2.93	31.79		15 0,0 x	0.3 Binow Gento. 577 UL Sin of Let w is Upep CURVE w To)	PMPED BALLES MAR
	A.52 2.74	38.29				
Þ	4,38	38.44	4.23 3.03 34.00			
		Linters Contro	76-24			

	3CB	13 33	1	1-18-93			BCB		FB	83		11-18-9	<b>9</b> 8	
		Linters Co	NTD TR. PG ?	23										
574		4/5		. لتتعيت	Bm		Pon	medes						
	4	38.44					- Cerr							
17			4.09	34.35					10				1	
			3,17	04.55								K/ h	loosod Leeren 10 lasse	
	A.M.B.	38.49					1	- All		-		1 G	eppen	1
	3.15		1.72									\$ M	6 ERISSE	55
TP .			4,72	33.76				~						
	4.61	20 27												
	4.61	38.37												
12			4.39	33.98										
	1 1 1 1		4.81											
	2.00	38.44				<u></u>								
10			4.80	33.78										
12			2.40	22.15										
	4.61	38.39									2			
	2.02		1 Di											
P			4.34 2.92	34.05										
	4.30	38.35												
	2.96	20120									-			
19			4.10 3,10	34.19										
	1 54		5,10		/									
	4.54	38.73												
Br			5.52	33.21	33,22		2							
			1.74		ADS )			LC 6 501						
	497 2.29	38.13			C		mark 19	5 0. <b>5 3</b> M	, gut e		5 J	10 10	POFL	EJZÉ
6			1 43				6 OPP.	02 2021	2 = 2	-4 12	SEC. 15	, TWP 4	105, 26	é 22 é
12			4.43 2.84	33 75										
	4.48	38.23			· · · ·									
	2,78	,,,,,,												
		Livis Co	ND 72.25											

2	368	TB B	3	1-19-92		Beb	B	23	11-19-98	
		Lieviers Com								
						1	medis			
STA	4	LAZ	-	énél. Br-		Con				
		38.23	0.01							
17			3.84	34.39			4		IT woson	
			7,44				- 14 · · · · · · · · · · · · · · · · · ·		T. GRANAM	-
	0.79	30.00							A LOSSON T GRAMAN O Moressi	
10			4.42	2 2						
P			4.42	30.76						
	4.25 M.01	35.01								
	3.01	20,01								
P			4.63	30.38						
			2.63		1. 1. 1. 1. 1. 1. 1. 1. 1. 1. 1. 1. 1. 1					
	4.18 3.08	34,50								
	3.08	•	1 21							
19			4.36	30.20						
	AAA		6.70							
	4.44 2.82	34.64								
10			4.90	20 24						
- International Action of the			4.90	29,74						
	4.80	34.54								
	2.40	24.24								
12			4,73 2,53	29,31						
			2,23							
	4.79 2.47	2A,60								
10	6.41		1 910							
12			4.30 2.40	29.74						
	4 74									
	4.74 2.52	34.48								
10			4.08	30.40						
1,			4.08	20,40						
	4.65 Z.61	35.05								
	2,61	22102								
		Lites C	0. J.D B. 210							
4			n m							

$\begin{array}{cccccccccccccccccccccccccccccccccccc$	20 30	в	FB 83	11-19-1	73		BCB	GB 83	11-19-98	1-
$\begin{array}{cccccccccccccccccccccccccccccccccccc$										C
$\begin{array}{cccccccccccccccccccccccccccccccccccc$		+	14E 35.05	4.52		Bin	Co,	nmillis	199 ch \	
$\begin{array}{cccccccccccccccccccccccccccccccccccc$		4.92 2.34	35.45			(		× 4	T Gepisson	
$\begin{array}{cccccccccccccccccccccccccccccccccccc$	19			3.10	1.29					
$\begin{array}{cccccccccccccccccccccccccccccccccccc$	10	4.30	36 59							
R $4.55$ $31.24$ $4.58$ $35.82$ $5.79$ $3n$ $5.79$ $5.79$ $4.81$ $5.79$ $5.79$ $1.47$ $30.03$ $30.04$ $2.45$ $34.84$ $(ass)$ $2.45$ $34.84$ $(ass)$ $4.31$ $34.84$ $(ass)$ $2.45$ $34.84$ $(ass)$ $4.12$ $34.94$ $(ass)$ $4.304$ $3.00$ $30.44$ $4.12$ $34.76$ $3.00$ $4.12$ $34.76$ $3.00$ $4.12$ $34.76$ $3.00$ $4.12$ $34.76$ $3.00$ $4.12$ $34.76$ $3.00$ $4.12$ $34.76$ $3.00$ $4.12$ $34.76$ $3.00$ $4.12$ $34.76$ $3.00$ $4.12$ $34.76$ $3.00$ $4.12$ $34.76$ $3.00$ $4.12$ $34.76$ $3.90$ $3.90$ $3.90$ $31.81$ $1.12$ $1.20$	Ň.	4.41	35,79	3,05	1758					
$3n^{2}$ $5.79$ $1.477$ $30.03$ $30.04$ $3n^{2}$ $3n$	17			4.55						
4.81 2.43 4.81 2.43 4.20 3.00 4.12 3.00 3.00 3.00 3.00 3.00 3.00 3.00 3.00 3.00 3.00 3.00 3.00 3.00 3.00 3.00 3.00 3.00 3.00 3.00 3.00 3.00 3.00 3.00 3.00 3.00 3.00 3.00 3.00 3.00 3.00 3.00 3.00 3.00 3.00 3.00 3.00 3.00 3.00 3.00 3.00 3.00 3.00 3.00 3.00 3.00 3.00 3.00 3.00 3.00 3.00 3.00 3.00 3.00 3.00 3.00 3.00 3.00 3.00 3.00 3.00 3.00 3.00 3.00 3.00 3.00 3.00 3.00 3.00 3.00 3.00 3.00 3.00 3.00 3.00 3.00 3.00 3.00 3.00 3.00 3.00 3.00 3.00 3.00 3.00 3.00 3.00 3.00 3.00 3.00 3.00 3.00 3.00 3.00 3.00 3.00 3.00 3.00 3.00 3.00 3.00 3.00 3.00 3.00 3.00 3.00 3.00 3.00 3.00 3.00 3.00 3.00 3.00 3.00 3.00 3.00 3.00 3.00 3.00 3.00 3.00 3.00 3.00 3.00 3.00 3.00 3.00 3.00 3.00 3.00 3.00 3.00 3.00 3.00 3.00 3.00 3.00 3.00 3.00 3.00 3.00 3.00 3.00 3.00 3.00 3.00 3.00 3.00 3.00 3.00 3.00 3.00 3.00 3.00 3.00 3.00 3.00 3.00 3.00 3.00 3.00 3.00 3.00 3.00 3.00 3.00 3.00 3.00 3.00 3.00 3.00 3.00 3.00 3.00 3.00 3.00 3.00 3.00 3.00 3.00 3.00 3.00 3.00 3.00 3.00 3.00 3.00 3.00 3.00 3.00 3.00 3.00 3.00 3.00 3.00 3.00 3.00 3.00 3.00 3.00 3.00 3.00 3.00 3.00 3.00 3.00 3.00 3.00 3.00 3.00 3.00 3.00 3.00 3.00 3.00 3.00 3.00 3.00 3.00 3.00 3.00 3.00 3.00 3.00 3.00 3.00 3.00 3.00 3.00 3.00 3.00 3.00 3.00 3.00 3.00 3.00 3.00 3.00 3.00 3.00 3.00 3.00 3.00 3.00 3.00 3.00 3.00 3.00 3.00 3.00	30	2.68	35,82	5.79						
4.12 4.12 4.3) 4.3) 4.3) 4.30 $30.64$ 4.3) 4.30 $31.81$ 4.30 $31.81$ 4.30 $31.81$ 4.30 $31.81$ 4.30 $31.81$ 4.30 $31.81$ 4.30 $31.81$ 4.30 $31.81$ 15m + 1.74 $527 + 5/8$ ; $12 - 3/8$ ; $72 - 6/8$ ; $12 - 3/8$ ; $72 - 6/8$ ; $12 - 3/8$ ; $72 - 6/8$ ; $12 - 3/8$ ; $72 - 6/8$ ; $12 - 3/8$ ; $72 - 6/8$ ; $12 - 3/8$ ; $72 - 6/8$ ; $12 - 3/8$ ; $72 - 6/8$ ; $12 - 3/8$ ; $12 - 3/8$ ; $12 - 3/8$ ; $12 - 3/8$ ; $12 - 3/8$ ; $12 - 3/8$ ; $12 - 3/8$ ; $12 - 3/8$ ; $12 - 3/8$ ; $12 - 3/8$ ; $12 - 3/8$ ; $12 - 3/8$ ; $12 - 3/8$ ; $12 - 3/8$ ; $12 - 3/8$ ; $12 - 3/8$ ; $12 - 3/8$ ; $12 - 3/8$ ; $12 - 3/8$ ; $12 - 3/8$ ; $12 - 3/8$ ; $12 - 3/8$ ; $12 - 3/8$ ; $12 - 3/8$ ; $12 - 3/8$ ; $12 - 3/8$ ; $12 - 3/8$ ; $12 - 3/8$ ; $12 - 3/8$ ; $12 - 3/8$ ; $12 - 3/8$ ; $12 - 3/8$ ; $12 - 3/8$ ; $12 - 3/8$ ; $12 - 3/8$ ; $12 - 3/8$ ; $12 - 3/8$ ; $12 - 3/8$ ; $12 - 3/8$ ; $12 - 3/8$ ; $12 - 3/8$ ; $12 - 3/8$ ; $12 - 3/8$ ; $12 - 3/8$ ; $12 - 3/8$ ; $12 - 3/8$ ; $12 - 3/8$ ; $12 - 3/8$ ; $12 - 3/8$ ; $12 - 3/8$ ; $12 - 3/8$ ; $12 - 3/8$ ; $12 - 3/8$ ; $12 - 3/8$ ; $12 - 3/8$ ; $12 - 3/8$ ; $12 - 3/8$ ; $12 - 3/8$ ; $12 - 3/8$ ; $12 - 3/8$ ; $12 - 3/8$ ; $12 - 3/8$ ; $12 - 3/8$ ; $12 - 3/8$ ; $12 - 3/8$ ; $12 - 3/8$ ; $12 - 3/8$ ; $12 - 3/8$ ; $12 - 3/8$ ; $12 - 3/8$ ; $12 - 3/8$ ; $12 - 3/8$ ; $12 - 3/8$ ; $12 - 3/8$ ; $12 - 3/8$ ; $12 - 3/8$ ; $12 - 3/8$ ; $12 - 3/8$ ; $12 - 3/8$ ; $12 - 3/8$ ; $12 - 3/8$ ; $12 - 3/8$ ; $12 - 3/8$ ; $12 - 3/8$ ; $12 - 3/8$ ; $12 - 3/8$ ; $12 - 3/8$ ; $12 - 3/8$ ; $12 - 3/8$ ; $12 - 3/8$ ; $12 - 3/8$ ; $12 - 3/8$ ; $12 - 3/8$ ; $12 - 3/8$ ; $12 - 3/8$ ; $12 - 3/8$ ; $12 - 3/8$ ; $12 - 3/8$ ; $12 - 3/8$ ; $12 - 3/8$ ; $12 - 3/8$ ; $12 - 3/8$ ; $12 - 3/8$ ; $12 - 3/8$ ; $12 - 3/8$ ; $12 - 3/8$ ; $12 - 3/8$ ; $12 - 3/8$ ; $12 - 3/8$ ; $12 - 3/8$ ; $12 - 3/8$ ; $12 - 3/8$ ; $12 - 3/8$ ; $12 - 3/8$ ; $12 - 3/8$ ; $12 - 3/8$ ; $12 - 3/8$ ; $12 - 3/8$ ; $12 - 3/8$ ; $12 - 3/8$ ; $12 - 3/8$ ; $12 - 3/8$ ; $12 - 3/8$ ; $12 - 3/8$ ; $12 - 3/8$ ; $12 - 3/8$ ; $12 - 3/8$ ; $12 - 3/8$ ; $12 - 3/8$ ; $12 - 3/8$ ; $12 - 3/8$ ; $12 - 3/8$ ; $12 - 3/8$ ; $12 - 3/8$ ; $12 - 3/8$ ; $12 - 3/8$ ; $12 - 3/8$ ; $12 - 3/8$ ; $12 - 3/8$ ; $12 - 3/8$ ; $12 - 3/8$ ;		4.31	34.84		,03		I RPE OCTIVE,	60 500 - 300' TO 2	S GEND. TO ZEACH: FE CO.	OP B
$\begin{array}{cccccccccccccccccccccccccccccccccccc$	<u>R</u>	4.12		4,20 3	0,4		R1 20.	0.7 mi. To & Poster -	DITCH & A SUARP CURIE D'	NZO.
4.26 3.00 4.20 0.23 29.63 4.96 4.96 4.96 4.96 4.20 4.20 4.20 4.20 4.20 4.20 4.20 4.20 4.20 4.20 4.20 4.20 4.20 4.20 4.20 4.20 4.20 4.20 4.20 4.20 4.20 4.20 4.20 4.20 4.20 4.20 4.20 4.20 4.20 4.20 4.20 4.20 4.20 4.20 4.20 4.20 4.20 4.20 4.20 4.20 4.20 4.20 4.20 4.20 4.20 4.20 4.20 4.20 4.20 4.20 4.20 4.20 4.20 4.20 4.20 4.20 4.20 4.20 4.20 4.20 4.20 4.20 4.20 4.20 4.20 4.20 4.20 4.20 4.20 4.20 4.20 4.20 4.20 4.20 4.20 4.20 4.20 4.20 4.20 4.20 4.20 4.20 4.20 4.20 4.20 4.20 4.20 4.20 4.20 4.20 4.20 4.20 4.20 4.20 4.20 4.20 4.20 4.20 4.20 4.20 4.20 4.20 4.20 4.20 4.20 4.20 4.20 4.20 4.20 4.20 4.20 4.20 4.20 4.20 4.20 4.20 4.20 4.20 4.20 4.20 4.20 4.20 4.20 4.20 4.20 4.20 4.20 4.20 4.20 4.20 4.20 4.20 4.20 4.20 4.20 4.20 4.20 4.20 4.20 4.20 4.20 4.20 4.20 4.20 4.20 4.20 4.20 4.20 4.20 4.20 4.20 4.20 4.20 4.20 4.20 4.20 4.20 4.20 4.20 4.20 4.20 4.20 4.20 4.20 4.20 4.20 4.20 4.20 4.20 4.20 4.20 4.20 4.20 4.20 4.20 4.20 4.20 4.20 4.20 4.20 4.20 4.20 4.20 4.20 4.20 4.20 4.20 4.20 4.20 4.20 4.20 4.20 4.20 4.20 4.20 4.20 4.20 4.20 4.20 4.20 4.20 4.20 4.20 4.20 4.20 4.20 4.20 4.20 4.20 4.20 4.20 4.20 4.20 4.20 4.20 4.20 4.20 4.20 4.20 4.20 4.20 4.20 4.20 4.20 4.20 4.20 4.20 4.20 4.20 4.20 4.20 4.20 4.20 4.20 4.20 4.20 4.20 4.20 4.20 4.20 4.20 4.20 4.20 4.20 4.20 4.20 4.20 4.20 4.20 4.20 4.20 4.20 4.20 4.20 4.20 4.20 4.20 4.20 4.20 4.20 4.20 4.20 4.20 4.20 4.20 4.20 4.20 4.20 4.20 4.20 4.20 4.20 4.20 4.20 4.20 4.20 4.20 4.20 4.20 4.20 4.20 4.20 4.20 4.20 4.20 4.20 4.20 4.20 4.20 4.20 4.20 4.20 4.20 4.20 4.20 4.20 4.20 4.20 4.20 4.20 4.20 4.20 4.20 4.20 4.20 4.20 4.20 4.20 4.20 4.20 4.20 4.20 4.20 4.20 4.20 4.20 4.20 4.20 4.20 4.20 4.20 4.20 4.20 4.20 4.20 4.20 4.20 4.20 4.20 4.20 4.20 4.20		3,14	54.10				50074,	MARK IS do'E. OF Zamp	W W. EDGE OF RO.	
3,00 (0,23 29,03 0,23 29,03	(BM	4,20		4,30 3	.80		800'	E of Bm LC7. W	E. 2062 08 20.	
Δ.9 ₁₀	12		5656	6.23 2	9.63		~~~ ~~,	5,0 3,675 0,5 5,0 3,675	Wetter at them Da	
		2.30	34.59	0, 53		· · · · · · · · · · · · · · · · · · ·				

BCB	FB 83 11-1	).33	Beb	F8 83 16.19.98
(C) 5CB	LEVELS CONTO 72. PO			
57A +	42 - 34.59 4.43 2.33	E.E. Bm 3016	Comments	
4.30 2.40	35.02 4.84 2.42			HI HUDSON T. MOLLESSEL & BRALAM
4.43 2.78	2,42 34,60 4,32 2,94			
4.72 2.54	2,94			
3,39 3,37	34.64			
4.60 2.60 2.60	35.25	30,45		
4.42	35.08	30.59		
R 4.52 2.74	4,53 2,43 34,77	30.25		
Br (0.40 0.36	4,28 2,93 36.93	30.49 30.50	1) Code 03' るう 1) Tab. Co 2, 0, 2 02 足に、 Ro. 0, 91	A S.F. D. M. D. Awn CAP IN A 11/4" I.P. D. GLUD. F. OFFICE, Go + 800 To EAST CUENT 33 NI. TO SE, DE SOUTH BND, TAL. RD. GO SOUTH Ni. TO STP. LOCATION ON LEFT. MARK 5
	Letas coto 73.	28	11.0' EN OF 12020 4 South of Pausie	2, 410 w of methid. Post & Jost Dich, STRINGD BM 423 1998 "

		1,2	1,12	1,1	10	12	Ţ₽ Ţ₽		17	1	STA	3
	4.59	4.88		2.50	4.22 3.04	4.51 2.75	4.71	4.24 3.00	4.05 2,01	1		368
Levéus c	35.40	35.93		35.43	35.50	35.19	25.73	35.27	35.02	36.89	لمشاغد Cod	Be
outo 76,29		5.12 2,14	4,38	4,57 2,69	8.91 8.35	N.N.	4.25		4.01 3.25	6.74	⇒ ∓¢ 72 - 27 -	
		30,81	31,05	30,78	31,28	30,68	31.02		31,01	30.37	قرية كم.	11-19.98
											Bur	
					,				;			
												3
											Com	2B
										- 4	neurs	
												A 3
												3
									N O	17		11-19
									Hoeers Moeers Geers	40000		- 93
1									547 2n	J		
n												<
2												1S

2	BCB	18 8	3	-19.93	T
		Lis Con	TD FR 78.28		
5īA	+ 22	45 25,40	- 5.25 2.01	زاری رہے 30 ، 13	Bm
- (P	4.97 2.29	35,12	4.18	20,94	
<u>R</u>	4.34 2.92	35.28	3.81	31.47	
uz Br	4.28 2.93	35.75	5.30 1,40	29,95	29,965
lp.	5.47	35.12	4.22 3.04-	31,25	
1.2	4.27 2.79	35.47	4.58	30,89	
12	4,52 2,74	35,41	حمار ،4	30.81	
	4.78 2.48	35.59	2.00		
19	4.00	35,38	4.51 2.45	35,78	
		Lievers Ce	DID F. B.	30	

11.19.98

Note: ADT. on 109 MADE BY Amoust of Ellor FR TURN, (D.0003), Xª No. DE TURNS TO BM.,

68 83

BIR

But LLC9 SET. A S.F.W.M.D. ALUM COP. J. A. M/2" I.P. SET IN CONC. 0.3' BLOOD GREND STAMPED BAT LC9 1998" TO REACH. FE OFFICE. GO SONTH TO BOO'TO EXET BEND IN RD., CONTINUE EAST 0.83 Mi. TO JET. OF STOTH BUD RE. RD AND STP LOCOTION MARK IS IN THE N. EDGE OF THE E./W. B. IN LINE ID/ THE REDECTED & OF THE E./W. B. IN LINE ID/ THE REDECTED & OF THE A. JS RO. N SEC. 3, TEP 4405, Zoc 275

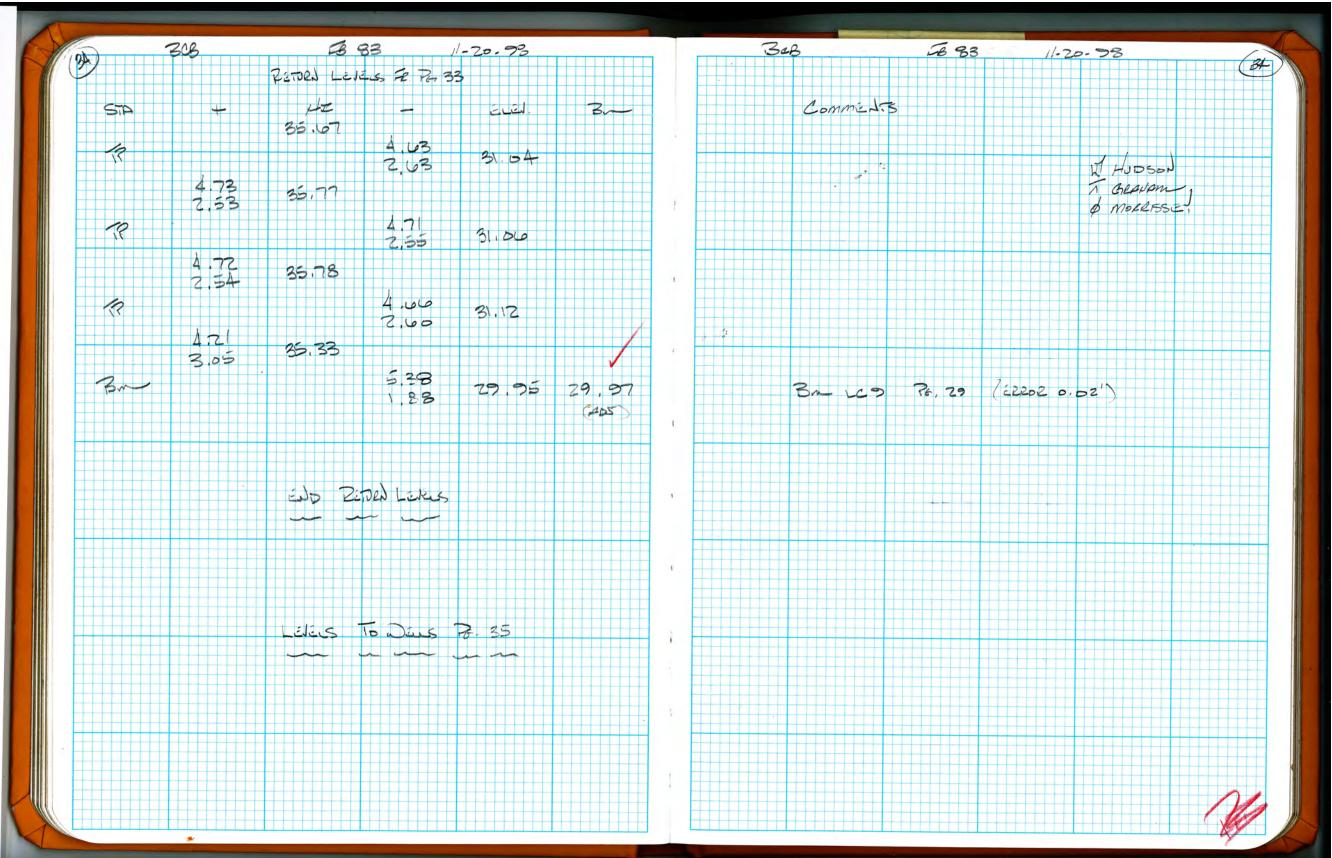
-	ZCB	683		-19-93	11111		ET		313			£	\$ 83	>	, /	-19-	98			3
		Levis co	NTD TR. R. 2	9																5
-									1			_								
SA	<b></b>	4E 35,38		<u> </u>	31	~			Ċ	om	nent									
		35,58	1-				3													
17			4.70	30.62												-	, /			
			6,50							. Int	14					K	400	SON		
	2,50	35.33					8									7	GAAH MORR	an	1	
	4,00		,				*									Ø1	Molk	ISSE 1		
10			4,00	30.72																
			2100	10116			_													
	2.65 2.61	35.37																		
	2,61																			
12			4.08	30,69								8								
			2,58				· 🛱													
	5.10 2.19	35.79					1	1.4												
	2.10																			
P			2.00	33.73																
VV			5,20	22,12																
	1.24	34.97																		
	602	24.721																		
12			4.05	30.92																
- X X			3.21	20.76																
	4.32	35,24					1													
	2.94	22,64																		
19			4.37	1000																
X			4.37 2.39	30,37																
	4.24 3.02	7=11					4													
	3.02	35,11																		
11			4.52	0																
1			4:52	30,59																
	4,40						1 -													
	2,80	34,99																		
12			4,22																	
K			4,23 3103	30,76		1								++++						
	4.31					1	÷													
	4.31 2,95	35.07					Ħ													
m			5			V														
pn			5.04	30.03	30.	05			Bu	63	2.	19 1	-2202	0.00	2	5.5	mili		SP	
																				1/1
		END Li	EL LOOP																	X

)	"Bcb	-s Calto	28	11-20-9	3	HIH	BCB	FB 83	11-20.93
5774		42	-	1010	3-		Comment. Br 109	\$	
Br	5.36	35, 33			29.97 (405	ſ	3m 109	76 29	
1.12	4.70	35,87	4.16 3.10	31.17		§			HI HUIDSON
17			2.67	31,20		;			The GRAVANC
17	4.64 2.62	35,84	4.7!	31, 13		Ø			
	4.63 2.63	35,70		-1.1.2					
12	5.24	30 51	4.49 2.77	31.27					
10			4.72	31,79		?			
19	4.40	36.25	4.72	A: 17		1			
	4.30	35,53	4.72 2,54	31,53					
10	4.81	0: -77	4.92 2,34	30,91					
	2.45	35.72							
		Livies Co	NTD 76.32						


F 32	BCB.	6 83	3 1/	-20.93			Bab	F8 93	11-20-93
		Leites Con	TD 72 2.3	1					
574		HE			Bur		COMMENTS		
		35.72		، لاخليمت	1.200		Comment	2	
- P			4.49	31.03					
	4.90		2,37			*			H Hupson
	2.30	35.93					CO-OF3 OFFICE		6 MORRISSE
2			5.17 2.09	30.76			SUOP	Br LL 10	\$ MOER SE
	4 9 9		6,07						- GEDJE
	4.88	35.04						LOW AD	
- P			4.99	30,65			- 200		Rump 20.10
	4.73		6.61			<del>,</del>		Diet Ferre	
	4.73	35.38							T- 900'
12			4.82 2.44	30.50			//	SHELL 22. 20	
	5.12	35.68						1.4 Mars	
	5.12 2.14	50,60				Ledée -			
TP			5.40	30.22					
	4.70	21 23	1.30				RUTENTION PELP		
	2,56	3A.92							
2m			2,93	31,99	32,00	3	Br LC 10	SUT A S.F. D.M.	D Awn CAP 5
					32.00		IN TOP OF T	45 N.C. Col of a	a Code. Fuel T.
							STOMED "	e A Pomp STA . Bn LL 10 1998"	e will # w-
		RETURN	Lédèrs						
						~			
	2.89 4.37	34,88							
10	4151		4,1000						
			4,66	30.22					
	5.41 1.82	35.43							
	1,02								
		REDEN LE	is Calib	Pe. 33		*			

Ca

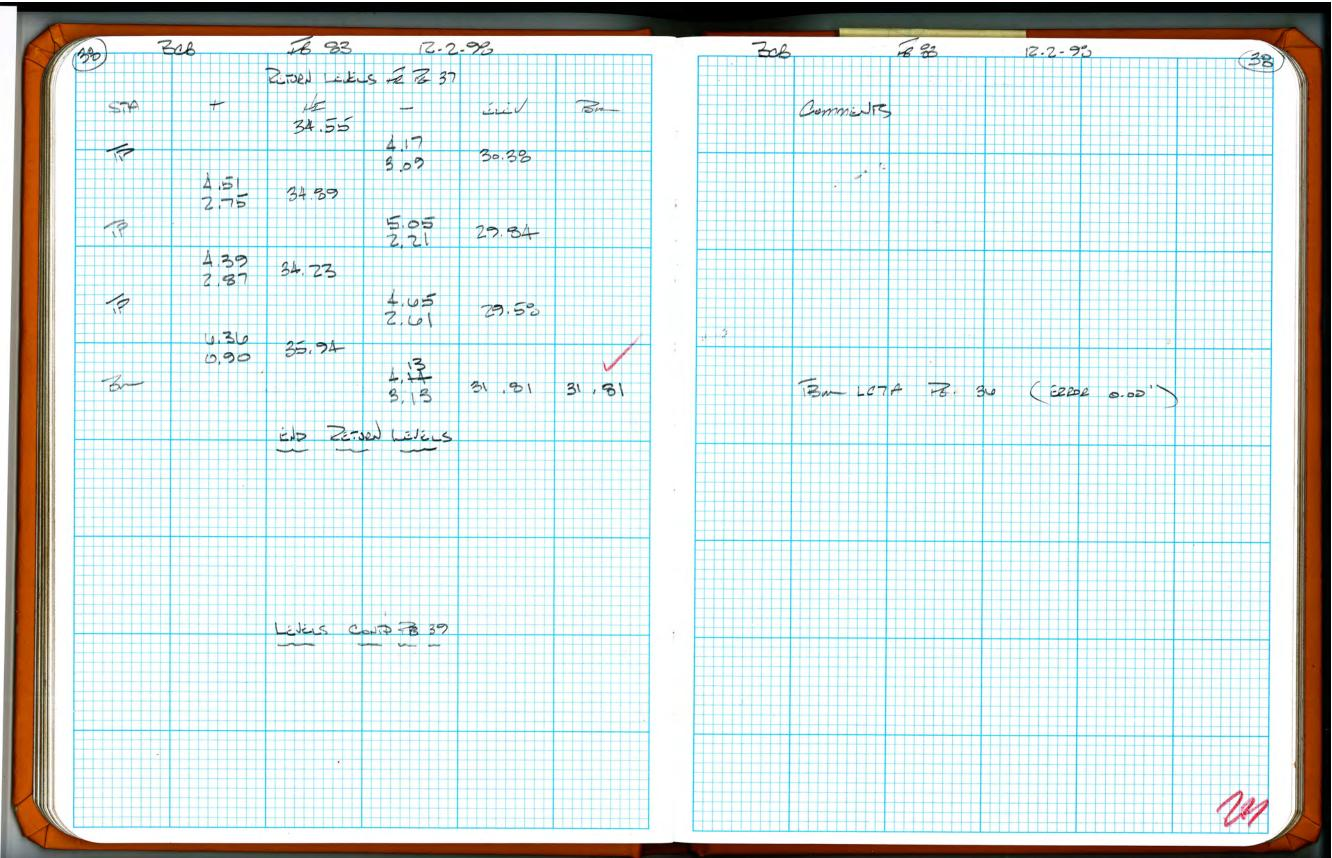
	3CB	F8 83		11-20-93				Beb			6 83		1-20.	28		
$\geq$	200	ZETORN LEVELS														
			5 46, 86, 56					0								
STA	<u> </u>	1/1 35.63		ELEI.	Bur			Co,	nménti	5						
		35.63														##
n			5.12 2.14	30,51									5	,		
	1.0		G.I T										KE	TUDSAN	,	
	4.09	35,20				2							1,0	RAXA norts	del	
10			4.68	0 10									91	I OFF IS		
12			4.40	30.52												##
	5.14	35,00														
	2.(2															##
19			4.99 2.27	30.67											###	
	527		6.61				1									
	5.37	30.04				- 1										
12			10.00													
76			2,21	30,99												===
	4.50	35.55				•										
	2.70															
19			4,43 2,78	3.07												
	<b>λ</b>		6,10													
	2.67 2.59	35,74														
19	4		4.24	0.5												
- /4			3,02	31.50												
	4.99	36,19														
	2,37	.)0777														
1.9			1,42 2,84	31.77												
	4.00		610													
	2,60	31.43														##
12			5.22	31,21												
N N			5.22 2.04	21, 61												
	4.40 2.80	35.07														
	2.80															
		REDRA LEVELS	5 Casto 222	4												1
			m m.	-												6



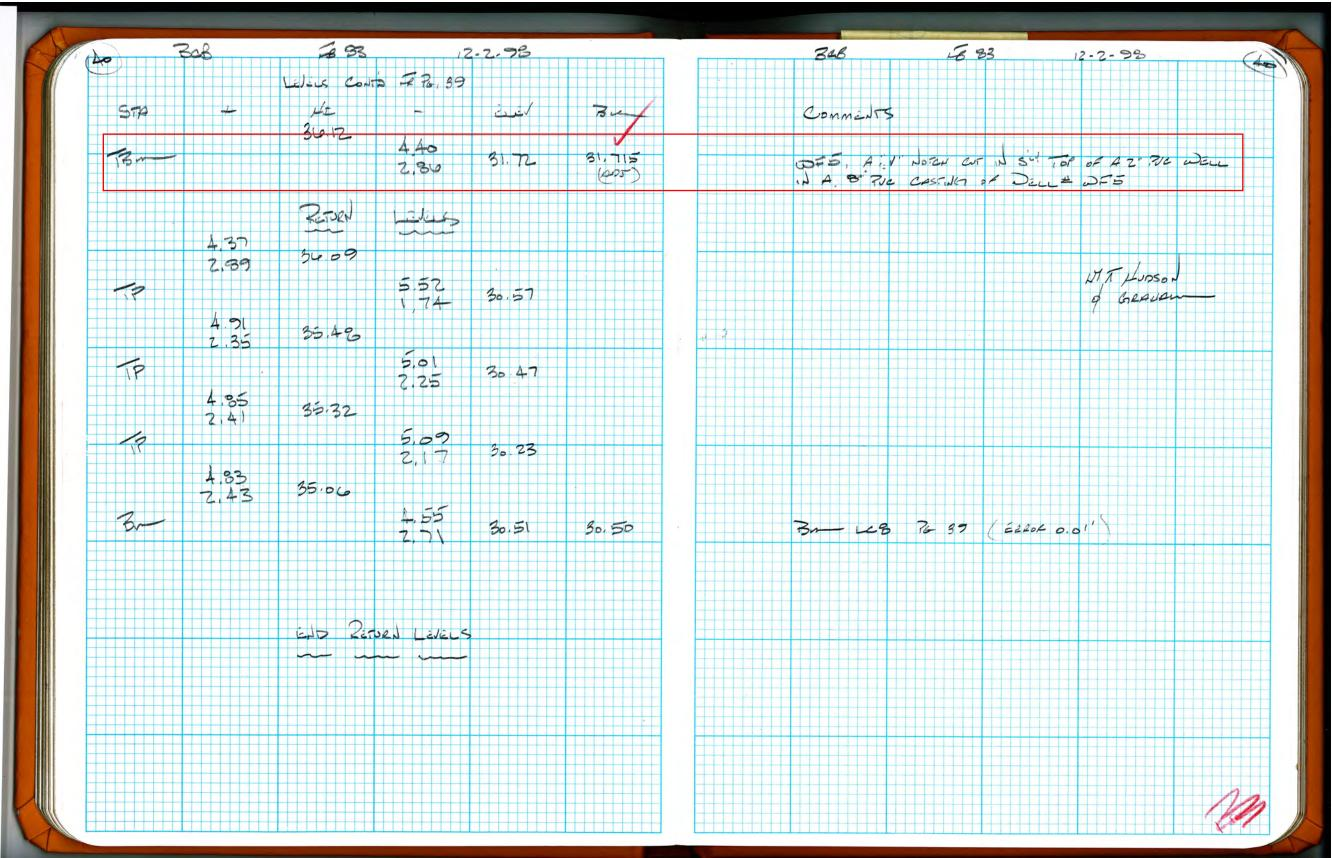
33	BCB	TE 33	1-20-93		ZCB	6 83	11-20-99	
	لذياشده	To went # we	3					
STA	+	HE	ندية .	3m	C.	annew 13		
	4.09	37.02		32.93	3m	~ ~ ~ ~ ~ ~ ~ ~ ~ ~ ~ ~ ~ ~ ~ ~ ~ ~ ~		
(3m)		4,61 5,59	30,35	30.345 (ADS)		1- North wit is D'n - For Costing of Dec	TOP OF Z'PUC DELL,	م د
		REJEN LEVELS	>					
3~	0,02 0,64	30.97 4.07 3.23	32.94	32.93	i 3	- <i>A</i> BDJE (E2200 0	, ol	
			>					
	4.07	27.29	×4	33.22	Br	- LC 10 PE. 24		
TRUT	2.1.2	دي . جن 0,8 0		30,33	Д.", А. 5	1. Noter Cot NOW TO 8 PJC COSTING OF	P 62 4 2" Re Del Del 4 274	۵. ـ
		RETORN LEVELS						
	0.30 0.38	37.21		· · · · · · · · · · · · · · · · · · ·				
Brot		3,99 3,28	. 33.22	33.22	R.	- LCLO ABOJE (EREO	6 0,00')	~
		Esso Leder	>					A




30	B	78 °B		-2-93				5	CB		· · · · ·	6 83	-	12	-2-3	3				51
		Livis Con	1D FR. 73.3	0																
STA	-	45.00	-	E451	.3n_				Ca	mm	C.D.T.	5								
_		35.00	1,			< 🗄														
10			2.59	30.39						. 4					17	T for	oson)			
	2.35	34. 80													ø	Ge,	allain			
	2.85		1.92			3														
TP .			4.98	27,82																
	4.64	34.40																		F
R	2.62		4.34	10 0								*								F
**			2,42	29,62			:													
	8.72 4.55	38,34												-						
Br			0.10	32,18 32	, 18						· J · )	0.54	COT IN	100	04	4 7."	2/1			)
1.DV-			1.10	22,10 22	110								DE							
						4														
Bren			0.75	31.79 31	,79			-	Br		7 4	1. 20:	er c	LT IV	Pofi	71 1	op or	a a :	2. 94	c
			0. 11			4			Dèc	لر. ب	p 90	" PJC	COSTI	NG O	e Di		# Di	=7		
		RETORN	لسقافلح																	
																		·		
	0.53	33.37																		
-	0.00		275																++++	
TP .			8.75 4.51	29.62		*														
	4.70 2.50	34.3%																		F
12	6.50		4.05 2.01	0002																Ħ
N.			10.5	29.73																
	4,82	34,55																		
																				Ħ
		Ritsed Lied	is Conto T	4 3 6															1 and a start	1
											++++		+++++						- 1	R



) 30		-6 23	12-2-			Beb		F8 83	12-2-93	
	LEdick	To Dius	WED 0	DF 2						
STA	+	45	-	. لى ت	Buy		Comments			
Part					32.00		3- 2010	Pe. 32		
	0.21	38.8(			(205)			100.00		
Bar			5.94	32.87	32.87					
			1.32	56.0	22,87		379, AV ~	CASTING, OF	DELL DET	2' PK DEL
En			5.52	02 00	22.20					
10/			1.74-	33.29	33, 29		DFZ, AJ	Note + Cut : Castillo 22	Dau + DFZ	A 2" WE WELL
			0,31			- 1 - 1 - 1 - 1 - 1 - 1 - 1 - 1 - 1 - 1		,		
Br			0,81 0,45	32.00	32.00		3- 10.0	(ELROR	e.00	
		ÉND	لستتلذرج							
×					the second secon					
	LEVELS	To Dens	SOF	5						
					30,50		Bm LCB	2 27		
	4.40	34.90					'Sm- 66 0	16. 01		
	2,80	34.00								
TP			4.8	30.15						
	5.07		~, <b>~</b> , <b>~</b>							
	5.07 2.19	35.22								
TP			4,75 2.52 51	p						
	5,010		431	30,47						
	5.00	35,53								
TP			4.90	30.57						
	111		2.30							
	1 7 7 7	310.12			*					
	171									
	10-		NOD Po .40							n







L

# South Florida Water Management District Benchmark Database

Scaled values only

Report run on: March 8, 2008 9:47 AM

Designation:	LC1		Latitude:	263101.300
County:	LEE		Longitude:	813449.400
JSGS Quad:	ALVA SE		Monument By:	SFWMD
Project:	WF1 & WF08	WELL SITE	Year:	1998
Sec:	35 Twp: 4	45 Rge: 2	Туре:	V
000.	55 Twp	fo Rgc. 2	Stamping:	BM LC1 1998
Status:			Party Chief:	HUDSON
NAD 1027	Coordinates:		Field Book	BCB 83
N =	coordinates.		Page:	13
E =			NGVD 1	1000
			NGVD	1929
Adjustment:			Elevation:	29.670
NAD 1983	Coordinates:		Order:	3
	Coordinates:		Order: Class:	3
X =	Coordinates:		Class:	
X = Y =	Coordinates:		Class: NAVD	
X = Y = Adjustment:	Coordinates:		Class: <b>NAVD</b> Elevation:	
X = Y =	Coordinates:		Class: NAVD	
X = Y = Adjustment:	Coordinates:		Class: <b>NAVD</b> Elevation:	
X = Y = Adjustment: Order:	Coordinates:		Class: <b>NAVD</b> Elevation: Order:	

#### Description:

FROM THE JUNCTION OF STATE ROAD 29 AND STATE ROAD 82, APPROXIMATELY 5.0 MILES NORTH OF IMMOCKALEE, GO WEST ON STATE ROAD 82 FOR 8.6 MILES TO THE ENTRANCE ROAD TO WILDCAT FARM ON THE LEFT. GO THROUGH GATE AND MAKE A SHARP LEFT TURN ON ROCK ROAD AND FOLLOW ROAD FOR 1.1 MILES TO STATION LOCATION ON THE RIGHT. MARK IS A SFWMD ALUMINUM DISC STAMPED BM LC1 1998, SET IN A 1 1/4" IRON PIPE WITH CONCRETE COLLAR RECESSED 0.3' BELOW GROUND, AT THE CENTERLINE OF THE LEVEE RAMP , AND IS N86^W, 21.1 FT FROM A METAL WITNESS POST , AND N22^W 22.65 FT TO WELL NO. WF 8.

WF08 WELL DATA FB BCB83 PAGE41 WF08 A "V" CUT IN THE NORTH TOP OF A 2-INCH PVC WELL IN AN 8-INCH PVC CASTING OF WELL WF08 EL. 33.16 NGVD 1929

WF01 WELL DATA FB BCB83 PAGE41 WF01 A "V" CUT IN THE NORTH TOP OF A 2-INCH PVC WELL IN AN 8-INCH PVC CASTING OF WELL WF01 EL. 32.26 NGVD 1929

### SOUTH FLORIDA WATER MANAGEMENT DISTRICT

# Survey Monument BenchMark Database Search

CountyLeeLongitude $813624.3$ QuadAlva seMonumentSfwmdProjectLee county levelsYear Set1998S/T/R44627TypeVStatusStampingBm lc2 1998Bm lc2 1998NAD 1927FBBcb 83StampingBcb 83N: $791030.84$ Pg18E: $301505.53$ NGVD 1929StationAdjustmentImage: Station of the set of the	Designation	Lc2			Latitude	263032.7
Project       Lee county levels       Year Set       1998         S/T/R       4       46       27       Type         Status       Image: Stamping       Bm lc2 1998         Status       Image: Stamping       Bm lc2 1998         Nable       Image: Stamping       Bm lc2 1998         Stamping       Image: Stamping       Bm lc2 1998         Nable       Image: Stamping       Bg         Stamping       Image: Stamping       Bg         Adjustment       Image: Stamping       Image: Stamping         Stamping       Image: Stamping       Image: Stamping         Adjustment       Image: Stamping       Image: Stamping         Adjustment       Image: Stamping       Image: Stamping         Adjustment       Image: Stamping       Image: Stamping      <	County	Lee		Longitude	813624.3	
S/T/R       4       46       27       Type       V         Status       I       I       Stamping       Bm lc2 1998         Nab       I       I       Party Chief       Hudson         NAD 1927       FB       Bcb 83       Image: Stamping       Bcb 83         N:       791030.84       Pg       18       Image: Stamping       Image: Stamping         E:       301505.53       NGVD 1929       Image: Stamping       Image: Stamping       Image: Stamping         Adjustment       Image: Stamping       Image: Stamping       Image: Stamping       Image: Stamping       Image: Stamping         N:       Image: Stamping       Image: Stamping       Image: Stamping       Image: Stamping       Image: Stamping         N:       Image: Stamping       Image: Stamping       Image: Stamping       Image: Stamping       Image: Stamping         N:       Image: Stamping       Image: Stamping       Image: Stamping       Image: Stamping       Image: Stamping         N:       Image: Stamping       Image: Stamping       Image: Stamping       Image: Stamping       Image: Stamping         N:       Image: Stamping       Image: Stamping       Image: Stamping       Image: Stamping       Image: Stamping       Image: Stamping	Quad	Alva	se		Monument	Sfwmd
StatusStampingBm lc2 1998NAD 1927Party ChiefHudsonNAD 1927FBBcb 83N:791030.84Pg18E:301505.53NGVD 1929AdjustmentElevation30.06NAD 1983Order3N:ClassIE:NAVD 1988ElevationAdjustmentElevation10.06	Project	Lee c	ounty leve	els	Year Set	1998
Party ChiefHudsonNAD 1927FBBcb 83N:791030.84Pg18E:301505.53NGVD 1929AdjustmentElevation30.06NAD 1983Order3N:Image: ClassImage: ClassE:NAVD 1988ElevationAdjustmentImage: ClassImage: ClassAdjustmentElevationImage: ClassAdjustmentImage: ClassImage: Class<	S/T/R	4	46	27	Туре	V
NAD 1927FBBcb 83N:791030.84Pg18E:301505.53NGVD 1929AdjustmentElevation30.06NAD 1983Order3N:Image: ClassImage: ClassE:Image: NAVD 1988Image: ClassE:Image: ClassImage: ClassAdjustmentImage: ClassImage: ClassAdjustmentImage: ClassImage: ClassE:Image: ClassImage: ClassAdjustmentImage: Clas	Status				Stamping	Bm lc2 1998
N:791030.84Pg18E:301505.53NGVD 1929AdjustmentElevation30.06NAD 1983Order3N:Image: ClassImage: ClassE:Image: ClassImage: ClassAdjustmentElevationImage: ClassAdjustmentElevationImage: ClassBiblicImage: ClassImage: ClassAdjustmentImage: ClassImage: ClassAdjustment					Party Chief	Hudson
E:301505.53NGVD 1929AdjustmentElevation30.06NAD 1983Order3N:ClassImage: Second Secon	NAD 1927	NAD 1927		FB	Bcb 83	
AdjustmentElevation30.06NAD 1983Order3N:ClassImage: ClassE:NAVD 1988Image: ClassAdjustmentElevationImage: Class	N:	791030.84		Pg	18	
NAD 1983Order3N:ClassE:NAVD 1988AdjustmentElevation	E:	301505.53		NGVD 1929		
N:ClassE:NAVD 1988AdjustmentElevation	Adjustment			Elevation	30.06	
E:NAVD 1988AdjustmentElevation	NAD 1983				Order	3
Adjustment Elevation	N:				Class	
	E:				NAVD 1988	
Order Order	Adjustment				Elevation	
	Order				Order	
Class Class	Class			Class		

Back

FROM THE JUNCTION OF STATE ROAD 29 AND STATE ROAD 82, APPROXIMATELY 5.0 MILES NORTH OF IMMOCKALEE, GO WEST ON STATE ROAD 82 FOR 8.6 MILES TO THE ENTRANCE ROAD TO WILDCAT FARM ON THE LEFT. GO THROUGH GATE AND MAKE A SHARP LEFT TURN ON ROCK ROAD AND FOLLOW ROAD FOR 1.48 MILES TO STATION LOCATION ON THE RIGHT. MARK IS A SFWMD ALUMINUM DISC STAMPED BM LC2 1998, SET IN A 1 1/4" IRON PIPE WITH CONCRETE COLLAR RECESSED 0.3' BELOW GROUND. BM IS +/- 190FT SOUTH OF PC OF CURVE IN ROAD, 3 FT EAST OF METAL WITNESS POST, AND LOCATED ON WEST SIDE OF DIRT GRADE ON THE PROJECTION OF THE CENTERLINE OF A DRAINAGE DITCH ON THE EAST SIDE OF THE ROAD.



Report run on: March 7, 2008 3:51 PM

Designation: L	.C3		Latitude:	Scaled values only
County: L	.EE		Longitude:	
USGS Quad: A	ALVA SE		Monument By: S	FWMD
Project: L	EE COUNTY LEVE	_S	Year: 19	998
Sec: 3	5 Twp: 46	Rge: 27	Type: V	
000. 0	, iwp. 40	Ng0. 27	Stamping: LO	C 3 1998
Status:			Party Chief: H	UDSON
NAD 1927 Co	oordinatos:		Field Book B	CB 83
	787517.110		Page: 19	9
	299889.760		NGVD 19	20
	299009.700			
Adjustment:			Elevation:	30.045
NAD 1983 Co	oordinates:		Order: 3	
X =			Class:	
Y =			NAVD 19	988
Adjustment:			Elevation:	
Order:			Order:	
Class:			Class:	

#### Description:

FROM THE JUNCTION OF STATE ROAD 29 AND STATE ROAD 82, APPROXIMATELY 5.0 MILES NORTH OF IMMOCKALEE, GO WEST ON STATE ROAD 82 FOR 8.6 MILES TO THE ENTRANCE ROAD TO WILDCAT FARM ON THE LEFT. GO THROUGH GATE AND MAKE A SHARP LEFT TURN ON ROCK ROAD AND FOLLOW ROAD FOR 2.25 MILES TO MAIN OFFICE AND STATION LOCATION. MARK IS A SFWMD ALUMINUM DISC STAMPED BM LC 3 1998, SET IN A 1 1/4" IRON PIPE WITH CONCRETE COLLAR RECESSED 0.4' BELOW GROUND. BM IS 2 FT NE OF WOOD POST WITH OFFICE SIGN AND WITNESS SIGN, 53 FT S70^W OF EAVE OF OFFICE BUILDING, 54 FT N61^W OF EAVE OF OFFICE BUILDING.



Report run on: December 18, 2002 11:57 AM

Designation: LC			Latitude	:	Scaled values only
County: LE	E		Longitude:		
USGS Quad: CC	DRKSCREW		Monument By:	SFWMD	
Project: BC	В		Year:	1998	
Sec: 9	Twp: 46	Rge: 27	Туре:	V	
			Stamping:	BM LC 4	
Status:			Party Chief:	HUDSON	
NAD 1927 Coc	ordinates:		Field Book	BCB #83	
	85246.290		Page:	22	
	99280.770		NGVD	1929	
Adjustment:			Elevation:	32.930	
			Order:		
NAD 1983 Coc	brainates:		Class:		
X =				4000	
Y =			NAVD		
Adjustment:			Elevation:		
Order:			Order:		
Class:			Class:		

#### Description:

FROM THE JUNCTION OF STATE ROAD 29 AND STATE ROAD 82, APPROXIMATELY 5.0 MILES NORTH OF IMMOCKALEE, GO WEST ON STATE ROAD 82 FOR 8.6 MILES TO THE ENTRANCE ROAD TO WILDCAT FARM ON THE LEFT. GO THROUGH GATE AND MAKE A SHARP LEFT TURN ON ROCK ROAD AND FOLLOW ROAD FOR 2.25 MILES TO THE OFFICE. CONTINUE SOUTH 0.1 MILE TO INTERSECTION OF MAIN ROAD AND LEVEE ROAD, TURN RIGHT ON LEVEE ROAD AND GO 0.15 MILE TO STATION LOCATION ON THE RIGHT . MARK IS A SFWMD ALUMINUM DISC STAMPED BM LC4 1998, SET IN A 1 1/4" IRON PIPE WITH CONCRETE COLLAR ON NORTH SHOULDER OF ROAD, RECESSED 0.3' BELOW GROUND. BM IS S36^E APPROXIMATELY 230 FT TO WELL WF 3, S18^E 19 FT TO METAL WITNESS POST.

### SOUTH FLORIDA WATER MANAGEMENT DISTRICT

### Survey Monument BenchMark Database Search

CountyLeeLongitude813656.7QuadCorkscr#MonumentSfwmdProjectLee cou#Year Set1998S/T/R15 $46$ $27$ TypeStatus $46$ $27$ StampingBm lc 5 1998NAD 1927FBBcb 83N: $782053 \cdot \#$ Pg23FBScampingStatus23Adjustment $141 \cdot \#$ Flevation3.46NAD 1983 $411 \cdot \#$ Corder3.46	Designation	Lc5		Latitude	262903.6	
ProjectLee county levelsYear Set1998S/T/R15 $46$ $27$ TypeVStatusImage: StatusStampingBm lc 5 1998Nable 1927FBHudsonN: $782053.89$ Pg23E: $298522.56$ NGVD 1929AdjustmentImage: StatusStatusNAD 1983Image: StatusStatus	County	Lee		Longitude	813656.7	
S/T/R       15       46       27       Type       V         Status       Image: Status       Stamping       Bm lc 5 1998         NAD 1927       Party Chief       Hudson         N:       782053.89       Pg       23         E:       298522.56       NGVD 1929       3.46         NAD 1983       Image: Status       Order       3	Quad	Corkscre	ew		Monument	Sfwmd
StatusStampingBm lc 5 1998NAD 1927Party ChiefHudsonNS782053.89Pg23E:298522.56NGVD 1929AdjustmentElevation33.46NAD 1983Order3	Project	Lee cour	nty levels	5	Year Set	1998
NAD 1927Party ChiefHudsonNAD 1927FBBcb 83N:782053.89Pg23E:298522.56NGVD 1929AdjustmentElevation33.46NAD 1983Order3	S/T/R	15	46	27	Туре	V
NAD 1927     FB     Bcb 83       N:     782053.89     Pg     23       E:     298522.56     NGVD 1929       Adjustment     Elevation     33.46       NAD 1983     Order     3	Status				Stamping	Bm lc 5 1998
N:       782053.89       Pg       23         E:       298522.56       NGVD 1929         Adjustment       Elevation       33.46         NAD 1983       Order       3					Party Chief	Hudson
E: 298522.56 NGVD 1929 Adjustment Elevation 33.46 NAD 1983 Order 3	NAD 1927				FB	Bcb 83
AdjustmentElevation33.46NAD 1983Order3	N:	782053.89		Pg	23	
NAD 1983         Order         3	E:	298522.56		NGVD 1929		
	Adjustment			Elevation	33.46	
	NAD 1983				Order	3
N: Class	N:				Class	
E: NAVD 1988	E:				NAVD 1988	
Adjustment Elevation	Adjustment			Elevation		
Order Order	Order			Order		
Class Class	Class			Class		

Back

FROM THE JUNCTION OF STATE ROAD 29 AND STATE ROAD 82, APPROXIMATELY 5.0 MILES NORTH OF IMMOCKALEE, GO WEST ON STATE ROAD 82 FOR 8.6 MILES TO THE ENTRANCE ROAD TO WILDCAT FARM ON THE LEFT. GO THROUGH GATE AND MAKE A SHARP LEFT TURN ON ROCK ROAD AND FOLLOW ROAD FOR 2.25 MILES TO MAIN OFFICE, CONTINUE PAST OFFICE FOR APPROXIMATELY 800 FT, TURN RIGHT, TAKE LEVEE ROAD AND GO 1.0 MILE TO 90^ BEND AND STATION LOCATION. MARK IS A SFWMD ALUMINUM DISC STAMPED BM LC5 1998, SET IN A 1 1/4" IRON PIPE WITH CONCRETE COLLAR RECESSED 0.3' BELOW GROUND. BM IS LOCATED 11.7 FT SW OF THE CENTERLINE OF THE LEVEE ROAD, N52^E 6.8 FT FROM A METAL WITNESS POST, S26^W 95.1 FT TO A WOOD CORNER POST OF A BARBED WIRE FENCE.



Report run on: December 18, 2002 12:03 PM

Designation:			Latitude:	Scaled values only
County:	LEE		Longitude:	
USGS Quad:	CORKSCREW		Monument By: SFWMD	
Project:	WF4 WELL SITE		Year: 1998	
Sec:	15 Twp: 46	Rge: 27	Туре: V	
000.	10 110	1190. 27	Stamping: BM LC 6 1998	
Status:			Party Chief: HUDSON	
NAD 1927	Coordinates:		Field Book BCB #83	
N =	779583.450		Page: 24	
E =				
-	299700.010		NGVD 1929	
Adjustment:			Elevation: 33.220	
NAD 1983 (	Coordinates:		Order: 3	
X =	oooramates.		Class:	
Y =			NAVD 1988	
Adjustment:			Elevation:	
Order:			Order:	
Class:			Class:	

#### Description:

FROM THE JUNCTION OF STATE ROAD 29 AND STATE ROAD 82, APPROXIMATELY 5.0 MILES NORTH OF IMMOCKALEE, GO WEST ON STATE ROAD 82 FOR 8.6 MILES TO THE ENTRANCE ROAD TO WILDCAT FARM ON THE LEFT. GO THROUGH GATE AND MAKE A SHARP LEFT TURN ON ROCK ROAD AND FOLLOW ROAD FOR 2.25 MILES TO MAIN OFFICE, CONTINUE PAST OFFICE FOR APPROXIMATELY 800 FT, TURN RIGHT, TAKE LEVEE ROAD AND GO SOUTHERLY 2.31 MILES TO CURVE IN LEVEE AND STATION LOCATION ON LEFT APPROXIMATELY CENTER OF CURVE. MARK IS A SFWMD ALUMINUM DISC STAMPED BM LC 6 1998, SET IN A 1 1/4" IRON PIPE WITH CONCRETE COLLAR RECESSED 0.3' BELOW GROUND. BM IS LOCATED 11.7 FT EAST OF THE CENTERLINE OF THE LEVEE ROAD, 3.9 FT WEST OF A METAL WITNESS POST, N67^E 98.4 FT TO WELL # WF4.



Report run on: December 18, 2002 12:06 PM

	•			
Designation: I			Latitude:	Scaled values only
County: L	_EE		Longitude:	
USGS Quad: (	CORKSCREW		Monument By: SFWMD	
Project: \	WF6 WELL SITE		Year: 1998	
Sec:	15 Twp: 46	Rge: 27	Type: V	
060.	10 I Wp. 40	Nge. 27	Stamping: BM LC 7 1998	
Status:			Party Chief: HUDSON	
NAD 4007 C			Field Book BCB #83	
NAD 1927 C			Page: 36	
	779765.530		Ŭ	
E =	302066.660		NGVD 1929	
Adjustment:			Elevation: 30.040	
NAD 1983 C	oordinates		Order: 3	
X =	ooramates.		Class:	
Y =			NAVD 1988	
Adjustment:			Elevation:	
Order:			Order:	
Class:			Class:	

#### Description:

FROM THE JUNCTION OF STATE ROAD 29 AND STATE ROAD 82, APPROXIMATELY 5.0 MILES NORTH OF IMMOCKALEE, GO WEST ON STATE ROAD 82 FOR 8.6 MILES TO THE ENTRANCE ROAD TO WILDCAT FARM ON THE LEFT. GO THROUGH GATE AND MAKE A SHARP LEFT TURN ON ROCK ROAD AND FOLLOW ROAD FOR 2.25 MILES TO MAIN OFFICE, CONTINUE PAST OFFICE FOR APPROXIMATELY 800 FT, TURN LEFT, GO EAST FOR 0.83 MILE TO JUNCTIONOF ROADS, GO SOUTHERLY ON ROCK ROAD FOR 0.68 MILE TO DOUBLE DITCH, CROSS DOUBLE DITCH ANDTURN RIGHT AND GO APPROXIMATELY 800 FT TO STATION LOCATION ON RIGHT. MARK IS A SFWMD ALUMINUM DISC STAMPED BM LC7 1998, SET IN A 1 1/4" IRON PIPE WITH CONCRETE COLLAR. BM IS LOCATED 35 FT WEST OF A METAL CULVERT, 8.35 FT SOUTH OF A METAL WITNESS POST, AND 40 FT EAST OF A DIRT RAMP OVER A DITCH.



Latitude: 262908.400

Longitude: 813552.100

Stamping: BM LC8 1998

30.500

Year: 1998 Type: V

Party Chief: HUDSON Field Book BCB 83

Page: 27

**NGVD 1929** 

**NAVD 1988** 

Order: 3

Class:

**Elevation:** 

Order:

Class:

Elevation:

Monument By: SFWMD

Scaled values only

Report run on: March 8, 2008 10:11 AM

### Designation: LC8 County: LEE USGS Quad: ALVA SE Project: WF05 WELL SITE Sec: 10 Twp: 46 Rge: 27

Status:

### NAD 1927 Coordinates:

N =

E =

Adjustment:

### NAD 1983 Coordinates:

X = 787723.000

Y = 782416.000

Adjustment:

Order:

Class:

### Description:

TO REACH: FROM THE JUNCTION OF STATE ROAD 29 AND STATE ROAD 82, APPROXIMATELY 5.0 MILES NORTH OF IMMOCKALEE, GO WEST ON STATE ROAD 82 FOR 8.6 MILES TO THE ENTRANCE ROAD TO WILDCAT FARM ON THE LEFT. GO THROUGH GATE AND MAKE A SHARP LEFT TURN ON ROCK ROAD AND FOLLOW ROAD FOR 2.25 MILES TO MAIN OFFICE, CONTINUE PAST OFFICE FOR APPROXIMATELY 800 FEET, TURN LEFT, GO EAST FOR 0.83 OF A MILE TO THE JUNCTION OF ROADS, GO SOUTHERLY ON ROCK ROAD FOR 0.91 OF A MILE TO STATION LOCATION ON LEFT. MARK IS A SFWMD ALUMINUM DISC STAMPED BM LC8 1998, SET IN A 1 1/4" IRON PIPE WITH CONCRETE COLLAR RECESSED 0.3 FT BELOW GROUND . BM IS LOCATED 11 FT EAST OF THE CENTERLINE OF ROCK

ROAD AND 4.6 FT FROM A METAL WITNESS POST.

WF05 WELL DATA FB BCB83 PAGE40 WF05 A "V" CUT IN THE SOUTHERLY TOP OF A 2-INCH PVC WELL IN AN 8-INCH PVC CASTING OF WELLWF05 EL. 31.715 NGVD 1929



Report run on: March 7, 2008 8:44 AM

Designation:	LC9		Latitude	:	Scaled values only
County:	LEE		Longitude	:	
USGS Quad:	ALVA SE		Monument By:	: SFWMD	
Project:	LEE COUNTY LEVE	_S	Year	: 1998	
Sec:	3 Twp: 46	Rge: 27	Туре:	V	
000.	0 1 Wp. 40	11go. 27	Stamping:	BM LC9 1998	
Status:			Party Chief:	HUDSON	
NAD 1927 C	coordinates:		Field Book	BCB 83	
N =	786818.640		Page:	29	
	303998.620		NGVD	1020	
	303990.020		NGVD	1929	
Adjustment:			Elevation:		
NAD 1983 C	coordinates:		Order:	3	
X =			Class:		
Y =			NAVE	0 1988	
Adjustment:			Elevation:		
Order:			Order		
Class:			Class		
01035.			Old35	·	

#### Description:

FROM THE JUNCTION OF STATE ROAD 29 AND STATE ROAD 82, APPROXIMATELY 5.0 MILES NORTH OF IMMOCKALEE, GO WEST ON STATE ROAD 82 FOR 8.6 MILES TO THE ENTRANCE ROAD TO WILDCAT FARM ON THE LEFT. GO THROUGH GATE AND MAKE A SHARP LEFT TURN ON ROCK ROAD AND FOLLOW ROAD FOR 2.25 MILES TO MAIN OFFICE, CONTINUE PAST OFFICE FOR APPROXIMATELY 800 FT, TURN LEFT, GO EAST FOR 0.83 MILE TO STATION LOCATION ON LEFT. MARK IS A SFWMD ALUMINUM DISC STAMPED BM LC9 1998, SET IN A 1 1/4" IRON PIPE WITH CONCRETE COLLAR RECESSED 0.4 FT BELOW GROUND . BM IS LOCATED ON THE NORTH EDGE OF ROCK ROAD, ON THE PROJECTION OF THE CENTERLINE OF THE ROCK ROAD ON THE RIGHT, AND IS N83^W 89 FT TO POWERPOLE.



Report run on: March 7, 2008 8:35 AM

Designation: LC10 County: LEE USGS Quad: CORKSCREW Project: WF2 WELL SITE Sec: 2 Twp: 46 Rge: 27 Status: GOOD

NAD 1927 Coordinates:

N =

E =

Adjustment:

### NAD 1983 Coordinates:

X = 793285.000

Y = 794344.000

Adjustment:

Order:

Class:

### Description:

Latitude: 263006.800 Longitude: 813524.200 Monument By: SFWMD Year: 1998 Type: V Stamping: BM LC 10 1998 Party Chief: HUDSON Field Book BCB 83 Page: 32 **NGVD 1929** Elevation: 31.899 Order: 3 Class:

Scaled values only

NAVD 1988

Elevation: 30.686 Order: 3 Class:

OLD DISTRICT EL. 32.00 NGVD 29 3/21/2003 CONSUL-TECH FIELD BOOK 516-6, PAGE 6 TO REACH: FROM THE INTERSECTION OF SR-29 AND SR-82 (SOUTH OF LABELLE, FLORIDA); GO WEST ALONG SR-82, 8.6 MILES, TO THE THE SOUTH SIDE OF THE ROAD, GO SOUTH THROUGH FARM ENTRANCE (CITRUS CO'OP) ON ALONG A DIRT ROAD 0.9 MILE, TO A 90 DEGREE BEND TO THE SOUTH; GO THE GATE AND EAST SOUTH 1.5 MILES, TO A 90 DEGREE BEND TO THE WEST; GO WEST 0.5 MILE, TO A 90 DEGREE BENT TO THE SOUTH; GO WEST NORTHWEST ALONG A **DIRT TRAIL WITH A DITCH** ON THE WEST SIDE, 550 FEET, TO A PUMP ON A CONCRETE PAD AND THE MARK. "LC-10" IS A 2" ALUMINUM DISC, BEARING SO. FLA WATER MANAGEMENT DIST... LC-10, 1998, FOUND IN THE NORTHEAST CORNER OF FUEL TANK RETENTION STRUCTURE. ..... FROM THE JUNCTION OF STATE ROAD 29 AND STATE ROAD 82, APPROXIMATELY 5.0 MILES NORTH OF

IMMOCKALEE, GO WEST ON STATE ROAD 29 AND STATE ROAD 82, APPROXIMATELY 5.0 MILES NORTH OF IMMOCKALEE, GO WEST ON STATE ROAD 82 FOR 8.6 MILES TO THE ENTRANCE ROAD TO WILDCAT FARM ON THE LEFT. GO THROUGH GATE AND MAKE A SHARP LEFT TURN ON ROCK ROAD AND FOLLOW ROAD FOR 2.25 MILES TO MAIN OFFICE, CONTINUE PAST OFFICE FOR APPROXIMATELY 800 FT, TURN LEFT, GO EAST FOR 1.2 MILES TO 90^ TURN TO THE NORTH, CONTINUE NORTH ON ROCK ROAD +/- 900 FT TO 90^ TURN TO THE EAST, TURN LEFT AND FOLLOW GROVE ROAD APPROXIMATELY 400 FT TO GROVE PUMP, AND STATION LOCATION ON LEFT. MARK IS A SFWMD ALUMINUM DISC STAMPED BM LC10 1998, SET IN THE TOP OF THE NORTHEAST CORNER OF A CONCRETE FUEL TANK CATCH BASIN.



Report run on: March 7, 2008 8:47 AM

Designation: 58WTM1952 Latitude: 263114.100 County: COLLIER Longitude: 813423.500 USGS Quad: ALVA SE Monument By: US GEOLOGICAL SURVEY Project: LEE COUNTY LEVELS Year: 1952 Type: V Sec: 36 Twp: 45 Rge: 27 Stamping: 58 WTM 1952 Status: Party Chief: HUDSON Field Book BCB 83 NAD 1927 Coordinates: Page: 12 N =E = **NGVD 1929** Adjustment: Elevation: Order: 3 NAD 1983 Coordinates: Class: X = Y = **NAVD 1988** Adjustment: **Elevation:** Order: Order: Class: Class: Description: THE USC&GS DATA SHEET THIRD-ORDER LEVELING SEA LEVEL DATUM OF 1929 DENAUD QUADRANGLE **UNITED STATES** 

DEPARTMENT OF THE INTERIOR **GEOLOGICAL SURVEY** COLLIER, HENDRY AND LEE COUNTIES 9/3/53 MCE

DENAUD QUADRANGLE

#### **FLORIDA**

N2630-W8130/15

58 FLORIDA

N2630-W8130/15

30.373

Scaled values only

LINE 2

FEET

FROM A POINT NEAR CENTER WEST BORDER, SOUTHEAST TO SOUTHEAST CORNER OF QUADRANGLE (BY W.T.MILLS, 1952; BOOK AV 1022)

21.9 FT. MYERS, COURTHOUSE AT 21.1 MI. SE. OF ALONG STATE HIGHWAY 82, 394 FT. E. ALONG HIGHWAY, 100 FT. S. AND 3 FT. LOWER THAN CENTER OF FIELD RD. S., 1 FT N. OF FENCE LINE, IN CONCRETE POST; STANDARD TABLET STAMPED 30.373 "58 WTM 1952"