



					Rev. 1/16		
SCADA RTU Station Name: C43201A C43201B	DB Hydro Station Name: C43201G1 C43201G2	DB H C432	ydro Site Name: 01	Agency: S.F.W.M.D	Date of Field Work: 3/04/2019		
Party Chief: EBANKS	Field Book: SCADA FB#13	Page			Prepared by: A.Schauer		
	SIT	TE SPECIFI	C DATA				
Site Benchmark(s): PZ201A 2018 PZ201B 2018	Benchmark Elevation(s) (NAVI 18.21 feet 17.64 feet	D88)	 Corpscon 6.0.1 Conversion Factor (NAVD88 to NGVD29) +1.26 feet 				
Reference Elevation(s) (<i>NAV</i> C43201A = 21.56 feet C43201B = 21.55 feet	/D88):	Calib N/A	ration Port Elevation(s)	(NAVD88):			
Ground Elevation (NAVD88)	: 17.9 feet	Pad E	levation (NAVD88): 18	18 feet			
	GE	OGRAPH	C DATA				
Section 29	1	Towr	ship 43 South	Range 28 Ea	st		
Well(s) Gate(s)	Latitude: C43201A 26°42'07.2" C43201B 26°42'07.1"	C432	Longitude: Source: Scale C43201A -81°33'00.3" product C43201B -81°33'00.2"		ed pick point aerial esri		
Benchmark(s)	State Plane Coordinates	Nort	ning (Y) = N/A	Easting (X) =	N/A		
ALL THE			erall Site	No management			
	C43201A Latitude: 26°42'07.2" Longitude: -81°33'00.3"	scale (es	sin product)	UNICE HAL UNICE HAL PZ 201 HE LB 7971 CS 2018	ALANT OJO		
and the second	20	1A 💡	M PZ201A	Benchmark "PZ2 Latitude: 26°4 Longitude: -81 El. 18.21 feet	12'07.2″ °33'00.2″		
	Alt Alt		B ⁴ BM PZ20	1B			
	C43201B Latitude: 26°42'07.1" Longitude: -81°33'00	.2""		and the second se	PZ201B 2018"		
N.S. A	and the second second			Longitude:	26°42'06.9" -81°33'00.1" eet NAVD88		



Rev. 1/16










Rev. 1/16







Rev. 1/16





			Rev. 1/2		
	"PZ201A 2018"	Benchmark Datashe	eet (1 of 1)		
SOUTH F	LORIDA WA	TER MANAGI	EMENT DISTRICT Rev. 8/07		
DESIGNATION: PZ 201 A		PROJECT: C-43 VERTICAL CONTROL SURVEY FOR PIEZOMETER WELLS			
ESTABLISHED BY: J. HAYWOOD		SURVEYOR: SCOTT URQUHART			
RECOVERED BY		DATE: FEBRUAR	RY 21, 2018		
and the second sec	GEOG	RAPHIC POSITION			
SECTION: 32	TOWNSHI	P: 43 SOUTH	RANGE: 28 EAST		
COUNTY: HENDRY		NAME OF QUADRANGLE: ALVA GEOGRAPHIC INDEX OF QUAD:			
HORIZONTAL DATUM: 192	7 (1983) Other	(circle	one) ZONE(E) or W		
VERTICAL DATUM: MSL	1929 (1988) 0	ther N/A (circle	a one)		
CONTROL ACCURACY: H	IORIZONTAL 1	2 3 (circle	one) VERTICAL 1 2 3 N/A		
STATE PLANE COORDINATES	X = 476590.6	Y = 861225.2	NAVD 88 ELEV. 18.21' NGVD 29 ELEV. 19.46'		
LATITUDE = N26º 42' 07.09		LONGITUD	E = W81° 33' 00.15"		
	RECOV	ERY DESCRIPTION	4		
Stamping: SET ALUMINIUM DI	SK SO. FLA. WATER	MANAGEMENT DIST.	"PZ 201A LB 7975 2018"		
To Reach: To reach the sta 80 SW for 3.9 miles to Cor	tion from the inter igen Rd. on the lef	section of S.R. 80 and the section of S.R. 80 and the section of t	and West Cowboy Way, Go along S.R. n Rd. South 0.14 miles to gate		
(SFWMD Lock) continue S West, along the dirt road, fo			an East-West dirt road. Thence go		
Notable Land marks: PZ 2	01 A, is an alumin	um disk in a concr	ete pad stamped "SFWMD PZ 201A .5 ft. SW of the NE bollard around		



	"PZ201B 2018"	Benchmark Datashe	et (1 of 1)		
SOUTH I	FLORIDA WA	TER MANAGE	MENT DISTRICT		
			Rev. 8/07		
DESIGNATION: PZ 201 B		PRO IECT. C 421	ERTICAL CONTROL SURVEY FOR		
DESIGNATION: PZ 201 B		PIEZOMETER WE			
ESTABLISHED BY: J. HAY	WOOD	SURVEYOR: SCO	TT URQUHART		
RECOVERED BY		DATE: FEBRUAR	Y 21, 2018		
	GEOG	RAPHIC POSITION			
SECTION: 32	TOWNSH	IP: 43 SOUTH	RANGE: 28 EAST		
COUNTY: HENDRY		NAME OF QUADR	ANGLE: ALVA		
		GEOGRAPHIC IND	EX OF QUAD:		
HORIZONTAL DATUM: 192	27 (1983) Other	(circle	one) ZONE(E)or W		
VERTICAL DATUM: MSL	1929 (1988) 0	ther N/A (circle			
CONTROL ACCURACY:	HORIZONTAL 1	-	one) VERTICAL 1 2 3 N/A		
STATE PLANE	X = 476596.0	Y = 861200.1	NAVD 88 ELEV. 17.63'		
COORDINATES			NGVD 29 ELEV. 18.88'		
LATITUDE = 26° 42' 06.84"		LONGITUDE	= 81° 33' 00.09"		
		VERY DESCRIPTION			
			The second s		
PZ 2018 LB 7975 2018"	E CONCRETE MONUM	ENT WITH ALUMINIUM	DISK SO. FLA. WATER MANAGEMENT DIST.		
To Reach: To reach the st	ation from the inter	rsection of S.R. 80 a	nd West Cowboy Way, Go along S.R.		
the second se	the second se		Rd. South 0.14 miles to gate		
			n East-West dirt road. Thence go		
West, along the dirt road,	for 2.5 miles. The	mark is on the left.			
Notable Land marks: PZ 2	01 B, is a poured in	place concrete mor	nument with an aluminum disk		
stamped "SFWMD PZ 20	1B LB 7975 2018"	and is 11.0 ft. North	n of a metal power pole with overhead		
	West. 25.0 ft. South	h of the SE bollard a	round wells. 25.0 ft. South of the SW		
bollard around wells.					
FIELD BOOK: 510	PAG	E: 20			



	C4	3201 Field Notes (1	of 1)		
10	SCA	DA FB#13		314/19	
19		TWP 42		8	Eller
ESTABLIST	REF ELEV.	FUR PIE	20 METER	e wells	SCHA
P2201	@ c-4	13 RESERV	JOIR.		SCHAUE
STA.	_+	+11		ELEV	Rm
8m 201A	5.21	23,42 1		18.21 /	BETH
STA - SHALLON	0		1.86	21.56 /	(NAUDSE
STG1=DEEP	Spill Birth		1.87	21.55	
sw cor pad			5.23	18.19	
SE COR PAD			5,24	18.18	
NE COR PAD			5.25	18.17	
NW COR PAD			5.23	18.19	
SOUTH GROUND			5 80	17.62 -	
EAST GROUND		5,20	18.22	7 4 (ka	
WEST GROUNT	0		5.50	m, 92	1. 1.
& SHELL BOCK	RD		4.00	18.82	
BM PZZOIB			5.78	17.64	and the second
BAPZZOIB		-TRT-			
	5.80	23.52			
Sto 2			1.96	21.56	
5761			195	21.57	
EM P2201A			5,31	18.21	/
				d	E'A.
					5.42
					HHE
					H
					HELE
					11-16
					리구 1: S