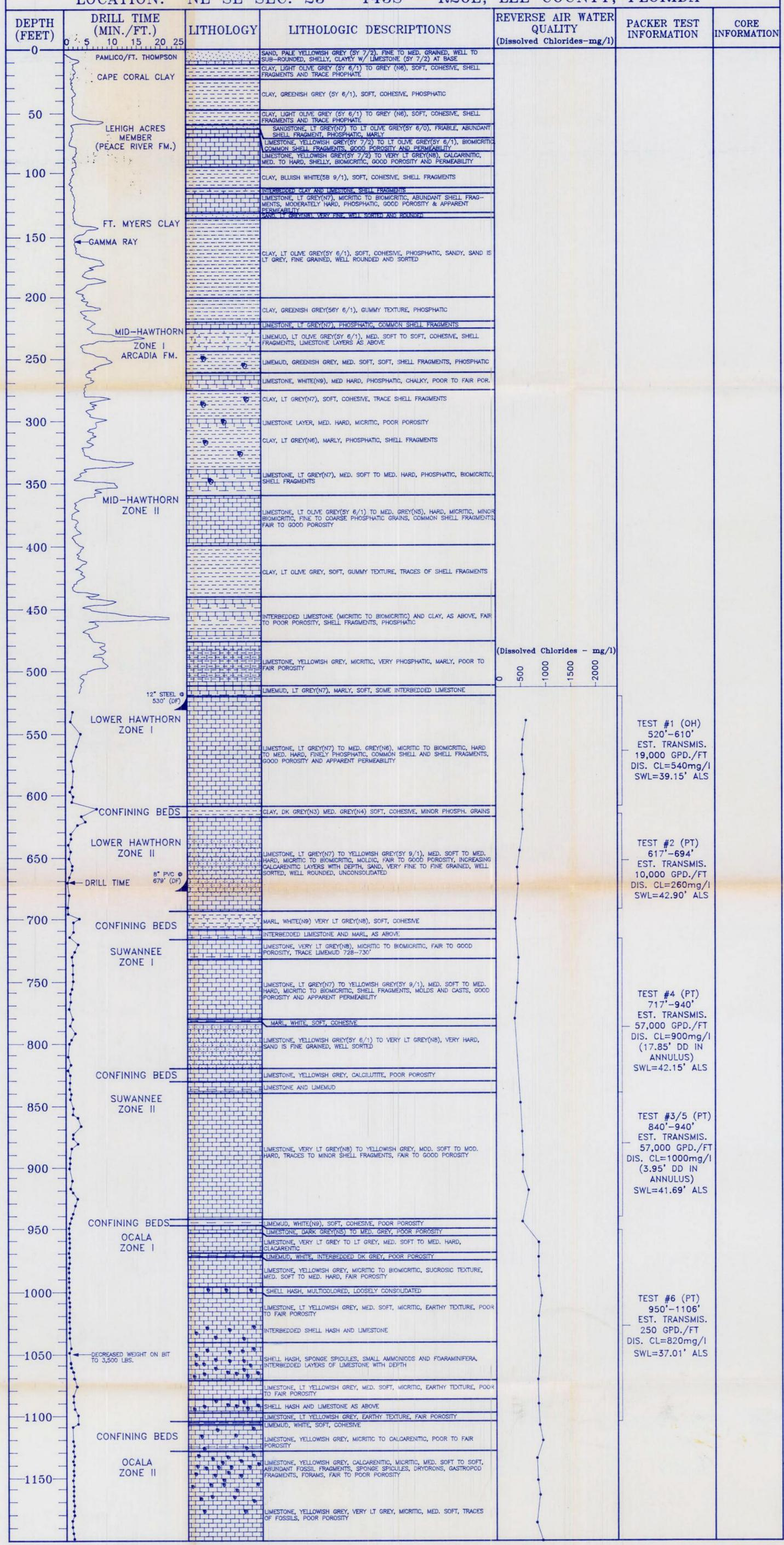



PLATE I

WELL NAME: OLGA WTP OBSERVATION WELL #1(LM-6209)
 LOCATION: NE SE SEC. 23 - T43S - R26E, LEE COUNTY, FLORIDA





Southern ^{INC.} LM-6209
Resource (L-5917)
Exploration Inc.

P.O. Box 14311
 Gainesville, Florida 32604
 Phone 352-3725950

CALIPER LOG

COMPANY : WELL WATER SYSTEMS
 WELL : T-1
 LOCATION/FIELD : OLGA WATER PLANT
 COUNTY : LEE
 STATE : FL
 SECTION : 23

OTHER SERVICES:

TOWNSHIP : 43S RANGE : 26E

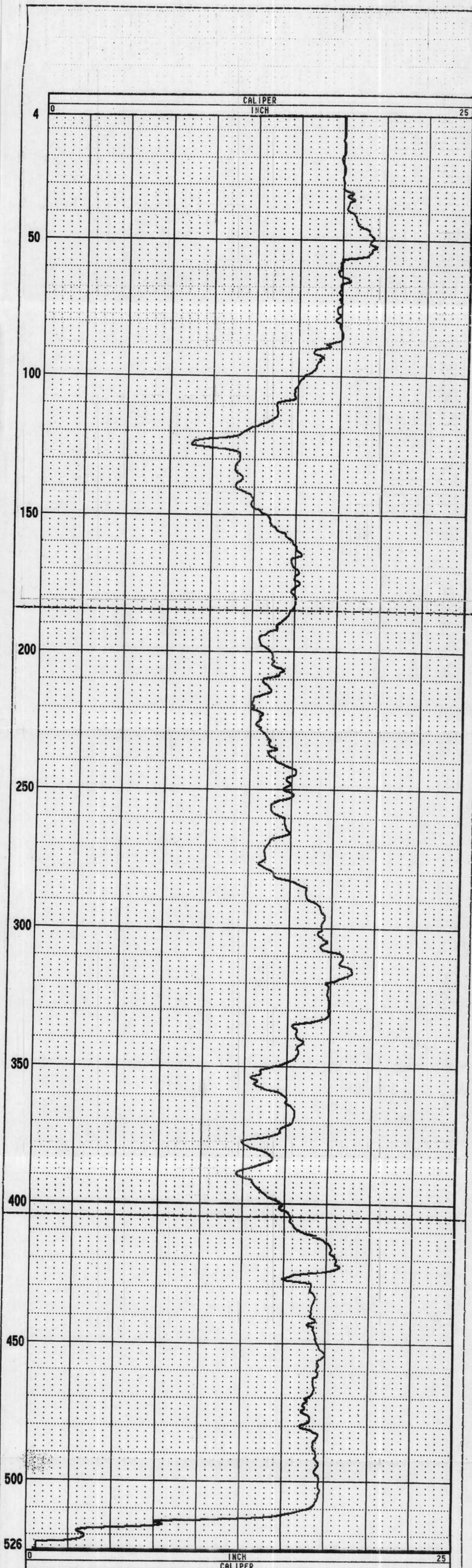
DATE : 12/21/98 PERMANENT DATUM :
 DEPTH DRILLER : 530' ELEV. PERM. DATUM: KB :
 LOG BOTTOM : 525.00 LOG MEASURED FROM: GL DF :
 LOG TOP : 5.00 DRL MEASURED FROM: GL GL :


CASING DRILLER : 35 LOGGING UNIT : BMT
 CASING TYPE : STEEL FIELD OFFICE : GVL
 CASING THICKNESS: - RECORDED BY : MAF

BIT SIZE : 17.5 BOREHOLE FLUID : MUD FILE : PROCESSED
 MAGNETIC DECL. : RM TYPE : ANIMC
 MATRIX DENSITY : RM TEMPERATURE : LOG : 1
 FLUID DENSITY : MATRIX DELTA T : PLOT : CALIPER 2
 NEUTRON MATRIX : FLUID DELTA T : 189 THRESH: 5000

REMARKS :
 LOGGING OBSERVED BY JACK BRELAND

ALL SERVICES PROVIDED SUBJECT TO STANDARD TERMS AND CONDITIONS





LM-6209
L-5817

Southern Resource Exploration Inc.

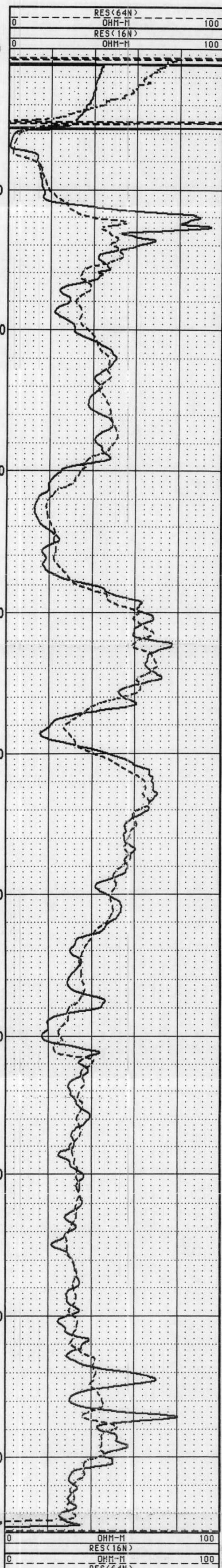
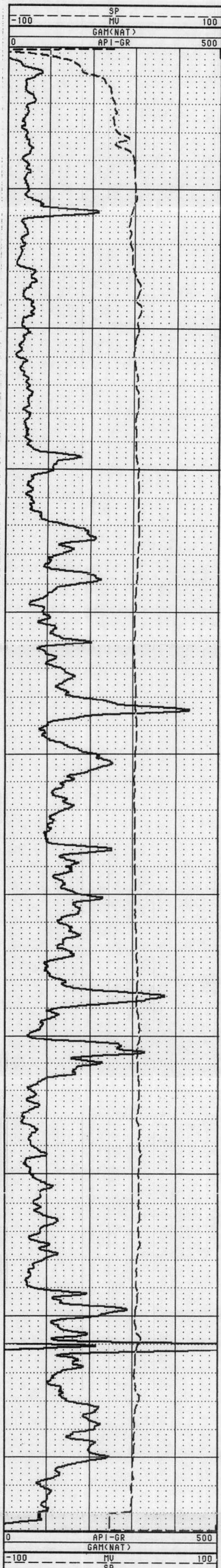
P.O. Box 14311
Gainesville, Florida 32604
Phone 352-372-5950


GAM, RES (16-64), SP

COMPANY : WELL WATER SYSTEMS		OTHER SERVICES:
WELL : T-1		
LOCATION/FIELD : OLGA WATER PLANT		
COUNTY : LEE		
STATE : FL		
SECTION : 23	TOWNSHIP : 43S	RANGE : 26E
DATE : 12/10/98	PERMANENT DATUM :	ELEVATIONS
DEPTH DRILLER : 525'	ELEV. PERM. DATUM:	KB :
LOG BOTTOM : 526.00	LOG MEASURED FROM: GL	DF :
LOG TOP : 0.60	DRL MEASURED FROM: GL	GL :
CASING DRILLER : 35	LOGGING UNIT : BMT	
CASING TYPE : STEEL	FIELD OFFICE : GVL	
CASING THICKNESS: -	RECORDED BY : MAF	
BIT SIZE : 8.75	BOREHOLE FLUID : MUD	FILE : ORIGINAL
MAGNETIC DECL. :	RM :	TYPE : 9041A
MATRIX DENSITY :	RM TEMPERATURE :	LOG : 5
FLUID DENSITY :	MATRIX DELTA T :	PLOT : 9040B 0
NEUTRON MATRIX :	FLUID DELTA T : 189	THRESH: 5000
REMARKS :		

LOGGING OBSERVED BY JACK BRELAND & JUSTIN CHAMBERLAND

ALL SERVICES PROVIDED SUBJECT TO STANDARD TERMS AND CONDITIONS





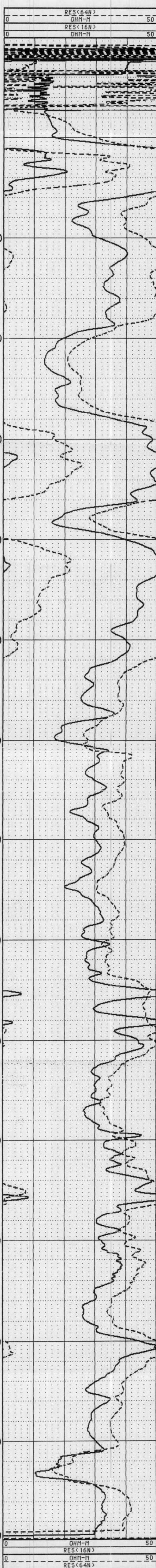
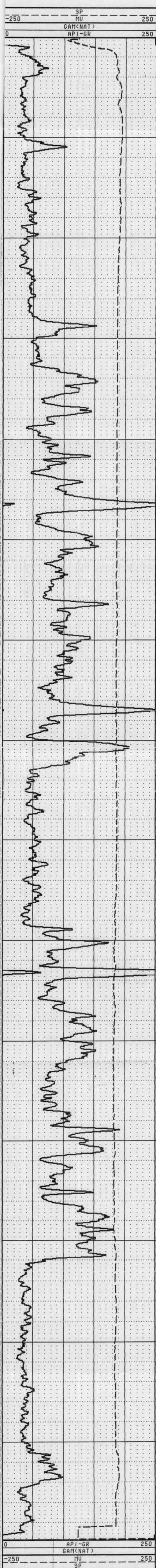
LM-6615
P.O. Box 14311
Gainesville, Florida 32604
Phone 352-372-5950


Southern Resource Exploration Inc.

GAM, RES (16-64), SP

COMPANY	: WELL WATER SYSTEMS	OTHER SERVICES:
WELL	: OLGA ASR OBS. WELL #3	
LOCATION/FIELD	: OLGA WATER TREATMENT PLANT	
COUNTY	: LEE	
STATE	: FL	
SECTION	: 23	TOWNSHIP : 43S RANGE : 26E
DATE	: 03/11/99	PERMANENT DATUM : .
DEPTH DRILLER	: 747'	ELEV. PERM. DATUM: KB :
LOG BOTTOM	: 749.00	LOG MEASURED FROM: GL DF :
LOG TOP	: 1.20	DRL MEASURED FROM: GL GL :
CASING DRILLER	: 35	LOGGING UNIT : BWT
CASING TYPE	: STEEL	FIELD OFFICE : CUL
CASING THICKNESS	: -	RECORDED BY : MAF
BIT SIZE	: 17.25	BOREHOLE FLUID : MUD
MAGNETIC DECL.	:	RM :
MATRIX DENSITY	:	RM TEMPERATURE :
FLUID DENSITY	:	MATRIX DELTA T :
NEUTRON MATRIX	:	FLUID DELTA T : 189
REMARKS	:	FILE : ORIGINAL
		TYPE : 9041A
		LOG : 1
		PLOT : 9040B 0
		THRESH: 5000

ALL SERVICES PROVIDED SUBJECT TO STANDARD TERMS AND CONDITIONS





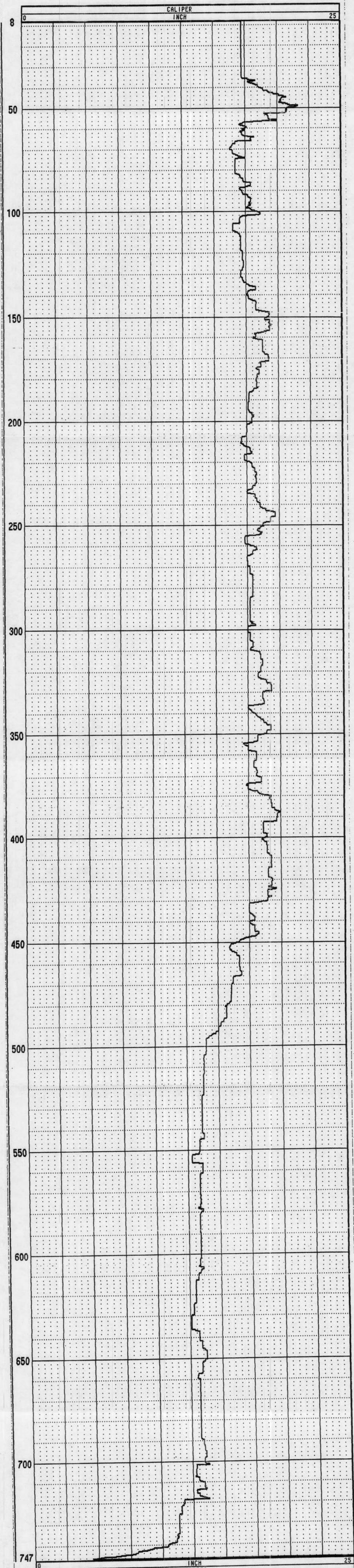
Southern ^{LM-6615}
Resource ^(L-5818)
Exploration Inc.


P.O. Box 14311
 Gainesville, Florida 32604
 Phone 352-372-5950

CALIPER LOG

COMPANY	: WELL WATER SYSTEMS	OTHER SERVICES:	
WELL	: OLGA ASR OBS. WELL #3		
LOCATION/FIELD	: OLGA WATER TREATMENT PLANT		
COUNTY	: LEE		
STATE	: FL		
SECTION	: 23	TOWNSHIP	: 43S
		RANGE	: 26E
DATE	: 03/11/99	PERMANENT DATUM	: .
DEPTH DRILLER	: 747'	ELEV. PERM. DATUM	: KB
LOG BOTTOM	: 750.20	LOG MEASURED FROM	: GL
LOG TOP	: 8.60	DRL MEASURED FROM	: GL
CASING DRILLER	: 35	LOGGING UNIT	: BWT
CASING TYPE	: STEEL	FIELD OFFICE	: GVL
CASING THICKNESS	: -	RECORDED BY	: MAF
BIT SIZE	: 17.25	BOREHOLE FLUID	: MUD
MAGNETIC DECL.	:	RM	:
MATRIX DENSITY	:	RM TEMPERATURE	:
FLUID DENSITY	:	MATRIX DELTA T	:
NEUTRON MATRIX	:	FLUID DELTA T	: 189
REMARKS	:	FILE	: PROCESSED
		TYPE	: 9065A2
		LOG	: 3
		PLOT	: CALIPER 2
		THRESH	: 5000

ALL SERVICES PROVIDED SUBJECT TO STANDARD TERMS AND CONDITIONS





Southern Resource Exploration

LM-6415

P.O. Box 14311
Gainesville, Florida 32604
Phone 352-372-5950

OLGA ASR OBS. WELL #3

COMPANY	: WELL WATER SYSTEMS	OTHER SERVICES:	
WELL	: OLGA ASR OBS. WELL #3		
LOCATION/FIELD	: OLGA WATER TREATMENT PLANT		
COUNTY	: LEE		
STATE	: FL		
SECTION	: 23	TOWNSHIP	: 43S RANGE : 26E
DATE	: 03/23/99	PERMANENT DATUM	: .
DEPTH DRILLER	: 945'	ELEV. PERM. DATUM	: .
LOG BOTTOM	: 946.40	LOG MEASURED FROM:	GL
LOG TOP	: 493.00	DRL MEASURED FROM:	GL
CASING DRILLER	: 742	LOGGING UNIT	: BWT
CASING TYPE	: STEEL	FIELD OFFICE	: GVL
CASING THICKNESS:	.375	RECORDED BY	: MAF
BIT SIZE	: 7.875	BOREHOLE FLUID	: WATER
MAGNETIC DECL.	:	RM	:
MATRIX DENSITY	:	RM TEMPERATURE	:
FLUID DENSITY	:	MATRIX DELTA T	:
NEUTRON MATRIX	:	FLUID DELTA T	: 189
REMARKS:	FLOW LOG RUN AT 40'/MIN. DOWN. LOGGING WITNESSED BY : JUSTIN CHAMBERLIN.		

ALL SERVICES PROVIDED SUBJECT TO STANDARD TERMS AND CONDITIONS

