Surveyor's Report

Kissimmee River & Palm Beach County Monitoring Wells

NMI Project No. 1078.015

Report Date: August 18th, 2006

Submittal: Final

Prepared for:

South Florida Water Management District



TABLE OF CONTENTS

Overview of The Project	1
Purpose	I
Location of Project	2
Items Delivered to The Client	2
Vertical Datum For The Project	2
Leveling Methods	2
Configuration of Level Runs	2
Equipment Used	3
Equipment UsedProject Results	3
LKBC1C	3
LKBC2B	
LKBC3A	4
LKBC3B	5
PBF-2	5
Surveyor's Certification	

OVERVIEW OF THE PROJECT

PURPOSE

The purpose of the Kissimmee River & Palm Beach County Wells Project is to establish vertical control marks near each monitoring well. The project tests the application of Federal Geodetic Control Subcommittee (FGCS) Second-Order, Class II leveling procedures with Third-Order equipment. The goal of this hybrid pairing of procedures and equipment is to produce leveling measurements that will be acceptable to the National Geodetic Survey (NGS) and used in future vertical adjustments throughout the District.

This project utilizes uncalibrated "off-the-shelf" fiberglass level rods. Such rods are not currently approved by NGS for precise leveling (Second-Order Class II and above) for three primary reasons:

- 1. The fiberglass material used to construct the rods is less dimensionally stable than rods constructed of Invar metal.
- 2. The fiberglass rods are not individually calibrated by the manufacturer to identify scale errors across the length of the rod.
- 3. The fiberglass rods are a three-section snap-together style that will, over time, wear at the connection points creating error in measurements on the top two sections.

While these limitations make the rods unsuitable for the extreme precision required in First-Order and Second-Order, Class I leveling, it is the hypothesis of this project that such rods can deliver Second-Order, Class II precisions. Fiberglass rods are commonly used by surveyors today. In contrast, Invar level rods are expensive and specialized equipment only used by surveyors working on the highest precision vertical control surveys. By demonstrating that fiberglass level rods such as those used in this project are suitable for Second-Order, Class II leveling the District will benefit from the increased number of consultants using these rods. As a result, more level lines run within the District should meet NGS's requirements for inclusion in future vertical adjustments, further refining the elevation models used for water control.

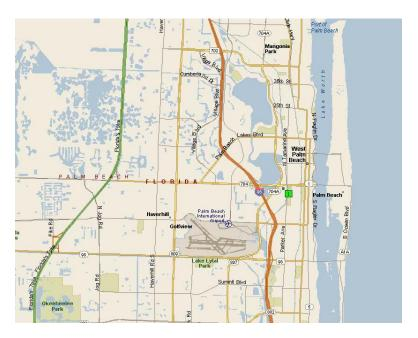
LOCATION OF PROJECT

The Kissimmee River portion of the project is located in Highlands and Okeechobee Counties. Following is a map and legend.



- 1. LKBC1C
- 2. LKBC2B
- 3. LKBC3A
- 4. LKBC3B

The remaining portion of the project is located in Palm Beach County. Following is a map and legend.



1. PBF-2

ITEMS DELIVERED TO THE CLIENT

The following items are delivered to the client with this report. Neither the report nor the items listed below are complete without the other.

- 1. Paper and electronic copy of field notes
- 2. Paper and electronic copy of all computation sheets
- 3. CORPSMET file for each site
- 4. Paper and electronic copy of site photographs
- 5. Paper copy of South Florida Water Management District Benchmark Description
- 6. Paper and electronic copy of NGS Blue Book submittal

VERTICAL DATUM FOR THE PROJECT

The vertical datum for the project is the North American Vertical Datum of 1988. For correlation with older data sets, the elevations of the benchmarks are also shown in the National Geodetic Vertical Datum (NGVD) of 1929. The NGVD 29 elevations were derived using data provided by the South Florida Water Management District in a file named "NGVD29.ABS" when applicable, otherwise NGS superseded values were used. The linear unit for all elevations is the meter unless otherwise stated.

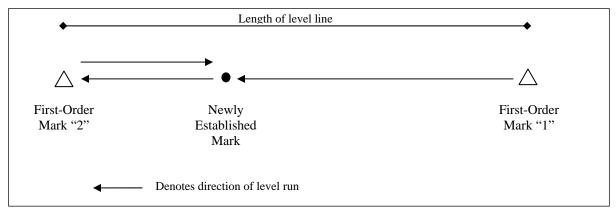
LEVELING METHODS

CONFIGURATION OF LEVEL RUNS

The leveling for the project was performed in accordance with the Federal Geodetic Control Subcommittee standard for Second-Order, Class II geodetic leveling. A brief description of the procedures used follows.

For each level line, two existing First or Second Order vertical marks were used. The run was started at one of the First or Second Order marks and continued through the newly established mark near the structure and closed on the second First or Second Order vertical mark. The run was then looped back from the second First or Second Order mark to the newly established mark (see Figure 1 below).

Figure 1 Typical Level Run Pattern



The FGCS maximum allowable misclosure for this type of run is eight millimeters multiplied by the length of the line in kilometers.

EQUIPMENT USED

All leveling during the project was performed with a Leica DNA03 digital level and Leica three-section, fiberglass bar-code level rods. Information and technical specification for the Leica DNA03 digital level are available at http://www.leica-geosystems.com.

PROJECT RESULTS

The following tables list the elevations established for each new mark, the level run misclosure, "to-reach" description for each mark and a photo of the mark. All elevations are in US Survey Feet.

LKBC1C	Elevation:	40.22 ft	(NAVD 88)	41.42 ft	(NGVD 29)
Bench Mark 1:	C 555	45.58	ft (NAVD 88)	46.77 ft	(NGVD 29)
Bench Mark 2:	B 555	48.63	ft (NAVD 88)	49.83 ft	(NGVD 29)
Monitoring Well:	LKBC1C	44.53	ft (NAVD88)	45.72 ft	(NGVD 29)
Concrete Pad:	LKBC1C	40.75	ft (NAVD88)	41.94 ft	(NGVD 29)
Ground Elevation:	LKBC1C	40.27	ft (NAVD 88)	41.46 ft	(NGVD 29)
Length of Run:	3.20 km	To Reach Li	KBC1C:		

Max Allowable Misclosure: 14 mm
Actual Misclosure: 2 mm



FROM THE INTERSECTION OF U.S. HIGHWAY 98/441, (PARROT AVE.) AND U.S. HIGHWAY 98/ STATE HIGHWAY 70, (N. PARK ST.) IN OKEECHOBEE, GO WEST ON U.S. 98/S.H. 70 FOR 1.5 MILES THEN TURN RIGHT AND CONTUNUE NORTHWEST ON U.S. 98/S.H. 700 FOR 15.9 M ILES TO A JUNCTION WITH MICCO BLUFF ROAD (NW 230TH AVE) AT BASINGER, THEN TURN RIGT ON MICCO BLUFF ROAD AND GO NORTH FOR 0.2 MILES, THEN TURN LEFT AND CONTINUE NORTHWESTERLY ON THE MICCO BLUFF FOR 6.1 MILES TO THE END OF THE PAVED ROAD AND BEGINNING OF A DIRT ROAD (NW 285TH DR.), WHICH CONTINUES TO THE NORTHWEST TO A LOCKED GATE ON THE LEFT (NEED L KEY). GO WESTERLY ON THE DIRT ROAD FOR 0.5 MILES TO LOCKED GATE (NEED L KEY). CONTINUE DOWN THE DIRT ROAD FOR 0.25 MILES TO THE STATION ON THE LEFT. THE MARK IS 79.65 FEET SOUTH OF THE CENTERLINE OF THE DIRT ROAD, 9.3 FEET, NORTH OF THE STILLING WELL LKBCIC AND 3.0 FEET SOUTH OF METAL GATE (NEED S KEY). A MAGNET WAS SET 1 FOOT NORTH OF MONUMENT.



Date of Photo: July 31, 2006 View: Looking at the well facing south



Nick Miller, Inc. Date of Photo: July 31, 2006

View: Close-up of the well showing the contractor's markings



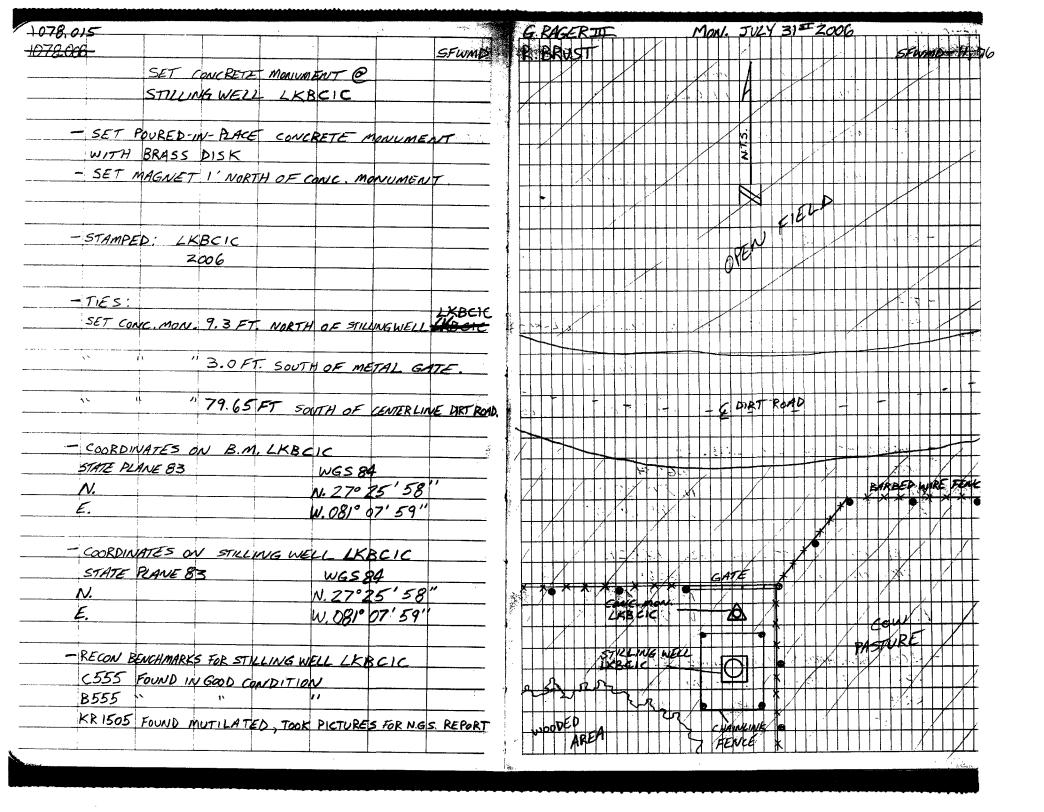
Nick Miller, Inc.

Date of Photo: July 31, 2006 View: Looking at the benchmark facing south



Nick Miller, Inc. Date of Photo: July 31, 2006 View: A top view of the benchmark

78.015		·	<u> </u>	T	- 4 S. d.	16	RAGI	SR7		- - -		MON	4-1	>UL	Y :	31-	14	$\Box c c$
8008			<u> </u>		SFWMD	R.	BR	151		$\perp \! \! \perp \! \! \perp \! \! \perp \! \! \perp$	$\perp \perp$	\coprod		$\bot\!\!\!\!\bot$	44	$\downarrow\downarrow\downarrow$	44	\vdash
<u> </u>	SET CONC	RETE MONE	MENT 6			1								\perp				$\perp \downarrow$
	STILLING WE	ŧ					1/1	111	1					$H \mid$				
							И				1			41				
- SET	POURED -IN- PE	ACE CONCE	TE MAN	VIIMENT		1 1		1/1	111				Π					
WITH		201000		10000		1 -	H	///	119	\mathcal{T}			11	<u> </u>	11		T	,
	MAGNET I' NO	DTH AT CO	Il Mas	1, 1 40 200 1	+	1 -	HA		10	2		1/1	\dagger	7				\mathbf{I}
	ALCIVE) 100	ATTO OF CO.	C. Mon	20MEN	1	1	1	A) I''	5MP	76 T		111	$\dagger \dagger$		41	ΠT	1	1
						<i> </i> +	•	AUD	-114		1-1-4	+++	+-		++	+++	++	++
= CE046		- k			-			or	411		4	+++	++	/	++	+++	++	++
- STAMP		1				1 -	111	444	+				++		++	+++	++	++
	2001	6								\Box	++		+			+++	++	++
											$\sqcup \sqcup$	B	ARBEI	· W	RIE :	FENCE	= -	+
- TIES:	1	<u> </u>				•	* *	+		× - ×	*	9	*	7	-	× ×	*	
SET CO	NC. MON. 7,5	FT. NORT	OF ST	LLING WE	LLLXBCZB										44	$\perp \downarrow \downarrow$		$\downarrow \downarrow$
																$\bot \bot \bot$		$\perp \downarrow$
1,	" 2	5.2 FT SOU	TH OF CEN	TERLINE	OF DIRT RA										- R	240		
,	<u>:</u>					1 -	-	-	-	-	11-	-	2		-{		1 + 1.	-
, ,	1 46.	7FT SOUTH	OF A BA	RBED WIR	E FENCE-	4	$\dagger \dagger$											
ON NOR	TH SIDE OF ROA					# H	11											
	VATES ON B.		2 R			1 ++	+						11		Į	ouc.	MON	7.
	PLANE 83	21.00	wgs84				++				++1		+	A		-KB	CZ	В
Ν.			N. 27°		//		++	+++		+++						二	\Box	\Box
E.			w. 081°	00' 05	-//	1	4	11/2	1	+	+++	+	5714	ME	WE	<u>,4</u>	$\dagger \dagger \dagger$	++
<u> </u>			N. 501	17 02	 		9	-	\forall	1	+++	++		洲	25	++	H	+
	J			5			+1	+++	╁┼┼	{	+	++	++	¥		++	H	+
	MIES ON ST	ILLING WE	1	228		1			++	4	++-			+				\pm
51ATE YU	ane 83		WG584		11	ALL	* *	+ *		13/		•			9	77	H	-5
/V.			N. 27°		<u>}</u>	ii 6	11	111	$\sqcup \downarrow$	119	کیلا	7	15	7	14	+		4
<i>E.</i>	-		W. 081°	09' 05		\ <u>.</u> _				111	11			+		7	+++	
						This is								Ш	\coprod		\coprod	4
- RECON	BENCHMARKS	FOR STILLIM	GWELL	LKBC	2B									1	5	Ш	Ш	Ш
	6 FOUND IN C					[t		111		1	AL	2	WE	97				
KR 1490	9	11		11		1		+++	 		20 1	T" 1" 1	213					Π
OKIT	7 '	11		1			1	111	+ + +		HIVL	/ 5 /	C	1	11		\prod	
						1 L.	111	$\perp \perp \perp \perp$				 	1-1-1	+	++	+-+-	+++	++



	·				
BENCH RUN	SFWMD	RAGER, 5	WED. AUG		
- containing a containing and contai		AGER, G #		SF	wmD-13,3
B555-LKBCIC		BRUST			
Col. = 1.2					
	-		 		
HI	ELEV.				
1.6876		SEV D.H. NAT	K ON SOUTHE	95T SIDE OF YA	IVED RD.
[67.7]					
-0-1			+++++++		
1,5834	4	u	+++++		
6/3			+++++	+-	
1/010				+++:	
1.0010				+++	
[07.2]			11		
16080			IN AND SOUTHE	AST SIDE OF	DIRT RA
1.000		132 1 00 0 107	72 00 0000		
			11		
15100	e gj. i i in sammendelstæget g	11	I I		
[67.9]					
	,		1 2		·
1.5442			- 1		
T68.0 7					
		1	11		
1.2829					
[68.7]					
	B555 -> LKBCIC COL. = 1.2 HI 1.6876 [67.7] 1.5834 [67.3] 1.6010 [69.3] 1.6088 [67.9] 1.5100 [67.9] 1.5442 [68.0] 1.2829	B555 -> LKBCIC COL. = 1.2 HI	B555 -> LKBCIC BRUST COL. = 1.2 HI - FLEV. DESC. B.M. B555 1.6876 SET D.H. NA [67.7] 1.5834 [67.3] 1.6010 [69.3] 1.6088 [67.9] 1.5100 [67.9] 1.5422 [68.0] 1.2829	B555 -> LKBCIC BRUST COL. = 1.2 HI	8555—7LKBCIC BRUST COL.= 1.2 HI

1078.015	BENCH. RUN	SFWMD:	RAGER,	: 5	WED.	AVG. 2ND 2006	
			RAGER				SFWMD-13,40
r 	B555 -> LKBCIC (CONT.))	BRUST				
	COL. = 1.Z			+: +++:	<u> </u>		****
	H.I -	ELEV.	NECO	+		e e e e e e e e e e e e e e e e e e e	
1.6458		Leev.		D MAIL OF	V SOUT	YEAST SIDE OF	F DIRT RD.
8 [68.3]	[68.6]				17		
) 519/	[68.6]	· · ·					
9 [68.1]	1.5252				11		// ==-
	[68.2]	· cold file and the					,,
1.4822 10[68.1]							4
10/68.1	[.6857 [67.8]				1	,	///
1.5058	L01.8]			1.1.1.1.1	11:1	<u>. </u>	
"[69.1]	18742		1		n		ノ ノ ・・・・・・・・・・・・・・・・・・・・・・・・・・・・・・・・・・・
	[69.0]				++11+	1 + 1 1	
1.2169 2[69.6]			i i				1,
269.6	[68.7]				15		
1.0003	[68.7]						. ; ;
1.0003	1.8406	· · · · · · · · · · · · · · · · · · ·			+	(c., e - 0	
	1.8406 [69.6]						
1.2907 14[11.6]					T : ,,		
"[1.6]	1.9837 [10.9]		B.M. Lx	BCIC	10	TAL DIST: 1.7	9999 KM.
ight.	L10.4)						

1078.008	BENCH	<u> </u>	>r	-WMD	AAA	R 1	1 1 1	W.	ED.	HUG			006	5FW	MD-	13,	}
	STILLING WELL	LKBCIC			BRUS	#1						1				+	
t 6.505	<u>HT.</u>		E	ŒV,	DESC B.M	-44	64	:10						+			-
		6.460	-		GRau				FR	ONT	OF	- we	E44	Co	vc.	P	A
		5.980			conc	PAL	> 01	= a	EL	4						++	-
		2.200			\$7144	ING	WE	4	LKI	BC	10						1
2.390	:			, A	5T1L1	'NG	·u	=26	. _	KB	2 6	1 4					
		6.170	-	4	Conc	. PAI	20	zu	IEL.	4							
	6	6.695			B.M.	LKB	410	,									
														++-			_
																	
		÷								+				++-		+	-

1078.015	BENCH RUN LKBCIC -> B555 COL. = 1. Z	SFWMD	RAGER 5 RAGER G III BRUST	WED. AVG. ZND ZOO	6 SFWMD-13,42
2.3569 [Z8.4]	HI - 1.5019 [28.5]	EZEV.	DESC. B.M. LKBC SET 60 D NAIR	IC ON SOUTHEAST SIDE O	F DIRT RD.
1.9168 2 [67.0] 1.8227 3 [69.1]	1.0905 [67.0]		\\\\\\\\\\\\\\\\\\\\\\\\\\\\\\\\\\\\\\	11	
3[69.1] 1.6833 4[69.8]	1.2212 [69.1] 1.4789 [68.9]			11	
1.6098 5[67.8]	[68.9]			11	
·[69.0] 1.4161 7[69.3]	1.5543 [69.0]			17?	
	[69.1]				

1078.015	BENCH RUN	SELLMAN	D A		,			17 h	Δ,	ı	20/D -	7 40	<i>(</i>			
	DEIYUM : NVIV	SFWMD:	RAZ	EX		` 		WEL	2. 730	9.4		200		wmb	Liz	1
	LKBCIC -> B555 (CONT.)		BRI							-	+		13,	WITT	1717	-
	col. = 1.2															\Box
				++	11										11	
	H,I, -	ELEV.	DE	sc.												
1.4394 8 [69.Z				6	OD	NA	12 0	w:	SOUT	HEA	57 .	SIDE	OF	- DI	RT	PD.
8 [64.2]	[69.3]		1			G +			in							1)
1 - 717	L69.3]															
9[69.1]					41			111	1,1		1	- +	+ +	_	+	//
L 67.1	1.535Z [69.4]	· • · · · · · · · · · · · · · · · · · ·		\Box				111	יו		1	-		+		,
1/2/1	L07.4 J				-				- 1	- -				.	-	+
1.436L 10[68.7]	15562	· · · · · · · · · · · · · · · · · · ·				-		111	71	-	+	+		4	1	
	[68.0]		<i>SE</i> 7	D	H. N	IAIL	ar	Sau	THEM	57	SIDA	E 01	F P	9 VE	PI	RA
1.5344				++	+		\vdash		1.1		- -				1	,,
1.5344	15004			+	+	++			11					++	++	
famous · sour-;	[68.0]				\dashv	+		+	, · ;	+++		+++	+++	++	++-	H
1.5616			-			-								, ,		1,
1.5616	1.5428				$\dashv \uparrow$	++		+++	11		++		+++	++	1	
•	1.5428 [68.3]	•			+			111	+		+	++	1	+		H
1.5793			4	+	+	++		++	13	111		1 1 1			17	1
13/68.8	[68.1]		1		11	++		111	20			† † †	111	11	1	11
·	[68.1]															
1.6751									11						/	′
14/46.1	1.3908		B.M.	B	552	5			To	TAL	0157	: 1.	795	98	Kn	7.
*	[47.0]											mm				

```
Identification_Information:
          Ci tati on:
                    Citation_Information:
                              Originator: Nick Miller, Inc. (comp.)
                              Originator: Stephen M. Gordon, PSM(ed.)
Publication_Date: 20060315
Publication_Time: Unknown
Title: S.F.W.M.D. Monitoring Well LKBC1C
                              Edition: 1
                              Publication_Information:
                                         Publication Place: West Palm Beach, FL
                                         Publisher: South Florida Water Management District
          Description:
                    Abstract:
                              South Florida Water Management District Monitoring Well
                              LKBC1C.
                    Purpose:
                              To determine as built dimensions relative to NAVD 88 and
                              NGVD 29 vertical datum
          Time_Period_of_Content:
                    Time_Period_Information:
                              Si ngl e_Date/Ti me:
                                         Cal endar_Date: 20060818
                    Currentness_Reference: Publication Date
          Status:
                    Progress: Complete
                    Mai ntenance_and_Update_Frequency: Unknown
          Spati al _Domai n:
                    Boundi ng_Coordi nates:
                              West_Boundi ng_Coordi nate: -081D 07M 59.0S
East_Boundi ng_Coordi nate: -081D 06M 57.0S
North_Boundi ng_Coordi nate: +27D 26M 14.0S
South_Boundi ng_Coordi nate: +27D 25M 44.0S
          Keywords:
                    Theme:
                              Theme_Keyword_Thesaurus: Tri - Service Spatial Data Standard
                              Theme_Keyword: Improvement
                              Theme_Keyword: Geodedic/Cadastral
                    PI ace:
                              Pl ace_Keyword_Thesaurus: None
                              Place_Keyword: S. F. W. M. D. Monitoring Well LKBC1C
Place_Keyword: Sec. 16, Twp. 35 S., Rge. 32 E
Place_Keyword: Okeechobee County, Florida
                              Place_Keyword_Thesaurus: Geographic Names Information System
                              Place_Keyword: Florida
                              Place_Keyword: Okeechobee County
                              Place_Keyword: Basinger NW
          Access_Constraints: None
          Use_Constraints: None
          Point_of_Contact:
                    Contact_Information:
                              Contact_Person_Pri mary:
                                         Contact_Person: Howard Ehmke
                                         Contact_Organization: South Florida Water Management
District
                              Contact_Position: Project Manager
                              Contact_Address:
                                        Address_Type: mailing and physical address
Address: 3301 Gun Club Road
City: West Palm Beach
                                         State_or_Province: Florida
                                         Postal_Code: 33406
                                         Country: USA
                              Contact_Voi ce_Tel ephone: 561-682-6672
                              Contact_Electronic_Mail_Address: hehmke@sfwmd.gov
Data_Quality_Information:
          Attribute_Accuracy:
                    Attribute_Accuracy_Report: N/A
          Logical_Consistency_Report:
Horizontal data was established using mapping grade GPS
```

Page 1

LKBC1C. met

equipment. Vertical data was established using NGS control points B 555 & C 555. Coordinates are in the Florida State Plane Coordinate System, East Zone, NAD 83/90. Elevations are in the NAVD 88 and the NGVD 29.

Completeness_Report:

Horizontal location taken at site benchmark Lat. +27D 25M 58.0S -081D 13M 30.6S N 1, 126, 518 ft E 613,007 ft Site Benchmark. "LKBC1C" is a South Florida Water Management District (SFWMD) brass disk set in concrete. FROM THE INTERSECTION OF U.S. HIGHWAY 98/441, (PARROT AVE.) AND U.S. HIGHWAY 98/ STATE HIGHWAY 70, (N. PARK ST.) IN OKEECHOBEE, GO WEST ON U.S. 98/S.H. 70 FOR 1.5 MILES THEN TURN RIGHT AND CONTUNUE NORTHWEST ON U.S. $98/S.\,H.$ 700 FOR 15.9 M ILES TO A JUNCTION WITH MICCO BLUFF ROAD (NW 230TH AVE) AT BASINGER, THEN TURN RIGT ON MICCO BLUFF ROAD AND GO NORTH FOR O. 2 MILES, THEN TURN LEFT AND CONTINUE NORTHWESTERLY ON THE MICCO BLUFF FOR 6. 1 MILES TO THE END OF THE PAVED ROAD AND BEGINNING OF A DIRT ROAD (NW 285TH DR.), WHICH CONTINUES TO THE NORTHWEST TO A LOCKED GATE ON THE LEFT (NEED L KEY). GO WESTERLY ON THE DIRT ROAD FOR 0.5 MILES TO WESTERLY ON THE DIRT ROAD FOR 0.5 MILES TO LOCKED GATE (NEED L KEY). CONTINUE DOWN THE DIRT ROAD FOR 0.25 MILES TO THE STATION ON THE LEFT. THE MARK IS 79.65 FEET SOUTH OF THE CENTERLINE OF THE DIRT ROAD, 9.3 FEET. NORTH OF THE STILLING WELL LKBCIC AND 3.0 FEET SOUTH OF METAL GATE (NEED S KEY). A MAGNET WAS SET 1 FOOT NORTH OF MONUMENT. Benchmark Elevation is 40.22 feet (NAVD 88). Well Elevation (LKBC1C) is 44.53 feet (NAVD 88) as observed at the existing reference mark for the well which is a black mark at the top of a PVC pipe at the center of the well. Concrete Pad Elevation is 40.75 feet (NAVD 88). Ground Elevation is 40.27 feet (NAVD 88). NGVD 29 minus NAVD 88 equals 1.197 feet. The NGVD 1929 value was taken from the NGVD29. ABS file provided from the SFWMD for benchmark C 555. Vertical Control used B 555 El. 14.822 (m) (NAVD 88) El. 15.188 (m) (NGVD 29), C 555 El. 13.892 (m) (NAVD 88) El. 14.257 (m) (NGVD 29).

Posi ti onal _Accuracy:

Hori zontal Posi ti onal Accuracy:

Horizontal_Positional_Accuracy_Report:
The horizontal position of Site Benchmark "LKBC1C" was established using a mapping grade GPS receiver (Trimble Pro XR in accordance with the Florida Minimum Technical Standards (Chapter 61G17-6, Florida Administrative Code).

Quanti tati ve_Hori zontal _Posi ti onal _Accuracy_Assessment: Horizontal_Positional_Accuracy_Value: 3 to 5 meters Horizontal_Positional_Accuracy_Explanation: The intended

positional accuracy for this survey is 3 to 5 meters more or less. Vertical_Positional_Accuracy:

Verti cal _Posi ti onal _Accuracy_Report:

A level line was run originating on benchmark C 555 and terminating at benchmark B 555 with an allowable error of 8mm times the square root of the distance

leveled (in kilometers).

Quantitative_Vertical_Positional_Accuracy_Assessment:

Vertical_Positional_Accuracy_Value: 0.002 m

Vertical_Positional_Accuracy_Explanation: NAVD 88 level
loop, 0.002 m closure in 3.20 km, max. allowed 0.014m.

LKBC1C. met

Li neage: Process_Step: Process_Description: The horizontal work was performed using a Trimble Pro XR GPS receiver (mapping grade). The level loop was run with a Leica DNAO3 digital level. Process_Date: 20060816 Metadata_Reference_Information: Metadata_Date: 20060818 Metadata_Contact: Contact Information: Contact_Person_Pri mary: Contact_Person: Stephen M. Gordon Contact_Organization: Nick Miller, Inc. Contact_Position: Project Surveyor Contact_Address: Address_Type: mailing and physical address Address: 2560 RCA_Blvd., Suite 105 City: Palm Beach Gardens State_or_Province: Florida Postal _Code: 33410 Country: USA

Contact_Voice_Telephone: 561-627-5200

Contact_Facsimile_Telephone: 561-627-0983

Contact_Electronic_Mail_Address: sgordon@nickmillerinc.com

Metadata_Standard_Name: FGDC Content Standards for Digital Geospatial Metadata Metadata_Standard_Version: 2.0 Metadata_Time_Convention: Local time Metadata_Access_Constraints: South Florida Water Management District controls access.

Metadata_Use_Constraints: Per South Florida Water Management District

Metadata_Securi ty_I nformation:

Metadata_Securi ty_HandI i ng_Description: None

Metadata_Securi ty_Classification: Unclassified Metadata_Security_Classification_System: Structure

LKBC1C. ABS Windows Abstra Version 2.3 -- Jan 1, 2004 Wed Aug 16 16: 26: 26 2006

-*- FIELD ABSTRACT -*-060802-060802 HGZ L10785

8.0 MM ORDER 2 CLASS 2

PAGE 1

SOUTH FLORIDA WATER MANAGEMENT DISTRICT HIGHLANDS AND OKEECHOBEE COUNTY MONITORING WELLS ESTABLISH BENCH MARK NEAR MONITORING WELL LKBC1C

	FROM TO	START	F/B	DIST TOTAL (KM)	ELEV DIFF (MT)	-(F+B) TOTAL (MM)	MEAN DIFF FLD ELEV (MT)	C
0327	C 555						13. 89200	
0327	C 555 B 555	8020930	F	1. 40	0. 93239	* 0.00	0. 93239	1
0320	Б 333			1. 40		0.00	14. 82439	
	B 555	8021050		1. 80	-2. 30200	* -3.95	-2. 56483	1
	LKBC1C	8021300		1.80 3.20	2. 56681	-3. 95	12. 25956 [♀]]

ELEVATION REJECTION AND ERROR CODES

C - section elevation difference was rejected for cause

ie. *43* record rejection code set to "F"

R - section elevation difference was rejected by Halperin rejection algorithm

@ - section elevation difference does not include refraction correction

- section elevation difference does not include rod correction

INSTRUMENT CODE INSTRUMENT **RODS**

1 396 - 333 396 - 444 243 - 331132

LEVEL LINE SECTION RUNNING TREE

0327 0326 0325♀ FIELD DISTANCE VS. COMPUTED FROM T0 N. LATI TUDE W. LONGI TUDE 0.00 0327 272614 0810724 0.00 0327 0326 272544 0810657 1.40 1.18 0326 0325 272558 0810759 1.80 1. 76♀

Windows Abstra Version 2.3 -- Jan 1, 2004 -- Wed Aug 16 16:26:26 2006

SECTI ON FROM TO

우

ERROR MESSAGES



SOUTH FLORIDA WATER MANAGEMENT DISTRICT

				Rev. 4/01
COUNTY OKEECHOBEE	PROJECT Hyd Kissimmee Riv Wells	drology - er & Palm Beach	DESIGN	ATION LKBC1C 2006
SECTION 16	TOWNSHIP 3	5 SOUTH	RANGE	32 EAST
GEOGRAPHIC INDEX OF QUAD				
Established by Nick Miller Inc. Recovered by		NAME OF QUADRA BASINGER NW	NGLE	
SURVEYOR Stephen M. Gordon DA	ATE <u>07/31/2006</u>	FIELD BOOK	11	PAGE _ 76
HORIZONTAL DATUM: 1927	983 Other_	(circle	e one)	ZONE E or W
STATE PLANE COORDINATES		E 613,007 ft		N 1,126,518 ft
LATITUDE: N 27.43278°		LONGITUDE: W 81	.13306°	
VERTICAL DATUM: MSL 1929	1988 Other	(circle	e one)	EL. 40.22 ft
VERTICAL DATUM: MSL 1929	1988 Other	(circle	e one)	EL. 41.42 ft
CONTROL ACCURACY: HORIZON	NTAL 1 2 3	SUB-METER circ	cle one) V	ERTICAL 1 2 3
	DESC	CRIPTION		
To Reach: FROM THE INTERSECTION OF U.S. HIGHWAY 70, (N. PARK ST.) IN OKE RIGHT AND CONTUNUE NORTHWE MICCO BLUFF ROAD (NW 230 TH AV) GO NORTH FOR 0.2 MILES, THEN T BLUFF FOR 6.1 MILES TO THE END DR.), WHICH CONTINUES TO THE N WESTERLY ON THE DIRT ROAD FO THE DIRT ROAD FOR 10.25 MILES TO THE CENTERLINE OF THE DIRT ROAD	ECHOBEE, GO NEST ON U.S. 98/SE) AT BASINGER URN LEFT AND OF THE PAVED NORTHWEST TO THE STATION	VEST ON U.S. 98/S.H .H. 700 FOR 15.9 M II ., THEN TURN RIGT (CONTINUE NORTHW ROAD AND BEGINNI) A LOCKED GATE ON LOCKED GATE (NEE ON THE LEFT. THE N	I. 70 FOR LES TO A ON MICCO /ESTERLY ING OF A IN THE LEF ED L KEY). MARK IS 7	1.5 MILES THEN TURN JUNCTION WITH DELUFF ROAD AND ON THE MICCO DIRT ROAD (NW 285 TH FT (NEED L KEY). GO CONTINUE DOWN 9.65 FEET SOUTH OF

SOUTH OF METAL GATE (NEED S KEY). A MAGNET WAS SET 1 FOOT NORTH OF MONUMENT.


Benchmarks Used: B 555 & C 555

Notable Land marks:



SOUTH FLORIDA WATER MANAGEMENT DISTRICT

Rev. 4/01



DATASHEETS Page 1 of 3

The NGS Data Sheet

See file dsdata.txt for more information about the datasheet.

```
PROGRAM = datasheet95, VERSION = 8.7
       National Geodetic Survey, Retrieval Date = JULY 22, 2015
DF8357 DESIGNATION - B 555
DF8357 PID - DF8357
DF8357 STATE/COUNTY- FL/OKEECHOBEE
DF8357 COUNTRY - US
DF8357 USGS QUAD - BASINGER (1972)
DF8357
DF8357
                               *CURRENT SURVEY CONTROL
DF8357
DF8357* NAD 83(1986) POSITION- 27 25 44. (N) 081 06 57. (W)
DF8357* NAVD 88 ORTHO HEIGHT - 14.822 (meters) 48.63 (feet) ADJUSTED
DF8357
DF8357 GEOID HEIGHT -
                                -26.14 (meters)
                                                                    GEOID12B
                                14.800 (meters)
DF8357 DYNAMIC HEIGHT -
                                                     48.56 (feet) COMP
DF8357 DYNAMIC HEIGHT - 14.800 (meter DF8357 MODELED GRAVITY - 979,129.7 (mgal)
                                                                    NAVD 88
DF8357
DF8357 VERT ORDER - SECOND
                                  CLASS I
DF8357
DF8357. The horizontal coordinates were scaled from a topographic map and have
DF8357.an estimated accuracy of \pm 6 seconds.
DF8357. The orthometric height was determined by differential leveling and
DF8357.adjusted by the NATIONAL GEODETIC SURVEY
DF8357.in May 2004.
DF8357
DF8357. The dynamic height is computed by dividing the NAVD 88
DF8357.geopotential number by the normal gravity value computed on the
DF8357.Geodetic Reference System of 1980 (GRS 80) ellipsoid at 45
DF8357.degrees latitude (g = 980.6199 \text{ gals.}).
DF8357. The modeled gravity was interpolated from observed gravity values.
DF8357
DF8357; North
DF8357; SPC FL E - 342,930.
                                       East
                                                Units Estimated Accuracy
                                     188,550.
                                              MT (+/-180 \text{ meters Scaled})
DF8357
                               SUPERSEDED SURVEY CONTROL
DF8357
DF8357
DF8357.No superseded survey control is available for this station.
DF8357 U.S. NATIONAL GRID SPATIAL ADDRESS: 17RML885339 (NAD 83)
DF8357
DF8357 MARKER: DD = SURVEY DISK
DF8357 SETTING: 7 = SET IN TOP OF CONCRETE MONUMENT
DF8357 STAMPING: B 555 2001
DF8357 MARK LOGO: FLDEP
DF8357 PROJECTION: FLUSH
DF8357 MAGNETIC: M = MARKER EQUIPPED WITH BAR MAGNET
DF8357 STABILITY: C = MAY HOLD, BUT OF TYPE COMMONLY SUBJECT TO
DF8357+STABILITY: SURFACE MOTION
DF8357 SATELLITE: THE SITE LOCATION WAS REPORTED AS SUITABLE FOR
DF8357+SATELLITE: SATELLITE OBSERVATIONS - February 27, 2006
DF8357
DF8357 HISTORY
                   - Date
                             Condition
                                              Report By
DF8357 HISTORY - 20011005 MONUMENTED
DF8357 HISTORY - 20050608 GOOD
                                              FLDEP
                                              MACTEC
```

Page 2 of 3

DATASHEETS DF8357 HISTORY - 20060227 GOOD DF8357 HISTORY - 20090401 GOOD NTCKMT MOREKI DF8357 STATION DESCRIPTION DF8357 DF8357 DF8357'DESCRIBED BY FL DEPT OF ENV PRO 2001 (JLM) DF8357'THE MARK IS ABOUT 23.7 MI NORTHWEST OF OKEECHOBEE, 6.0 MI NORTHWEST OF DF8357'BASINGER, ON DF8357'NORTHWEST 160TH DRIVE, IN SECTION 15, TOWNSHIP 35 SOUTH, RANGE 32 DF8357'EAST. DF8357' DF8357'TO REACH THE MARK FROM THE INTERSECTION OF U.S. HIGHWAY 441 (PARROTT DF8357'STREET) AND U.S. DF8357'HIGHWAY 98 (STATE HIGHWAY 70, PARK STREET) IN OKEECHOBEE, GO WEST ON DF8357'U.S. HIGHWAY 98 DF8357'(STATE HIGHWAY 70, PARK STREET) FOR 1.15 MI TO THE JUNCTION OF U.S. DF8357'HIGHWAY 98 NORTH ON DF8357'THE RIGHT, TURN RIGHT ON U.S. HIGHWAY 98 AND GO NORTHWESTERLY FOR 0.65 DF8357'MI TO THE DF8357'RAILROAD TRACKS, CONTINUE NORTHWESTERLY ON U.S. HIGHWAY 98 FOR 11.9 MI DF8357'TO THE JUNCTION DF8357'OF COUNTY ROAD 68 EAST ON THE RIGHT, CONTINUE NORTHWESTERLY ON U.S. DF8357'HIGHWAY 98 FOR DF8357'1.85 MI TO THE JUNCTION OF NORTHWEST 176TH AVENUE (COUNTY ROAD 700-A) DF8357'ON THE RIGHT, DF8357'CONTINUE NORTHWESTERLY ON U.S. HIGHWAY 98 FOR 1.7 MI TO THE JUNCTION DF8357'OF NORTHWEST DF8357'203RD AVENUE (MICCO BLUFF ROAD) ON THE RIGHT, TURN RIGHT ON NORTHWEST DF8357'203RD AVENUE DF8357'(MICCO BLUFF ROAD) AND GO NORTH-NORTHWESTERLY FOR 0.2 MI TO THE DF8357'JUNCTION OF NORTHWEST DF8357'160TH DRIVE (MICCO BLUFF ROAD, COUNTY ROAD 68), TURN LEFT ON NORTHWEST DF8357'160TH DRIVE DF8357' (MICCO BLUFF ROAD, COUNTY ROAD 68) AND GO WEST-NORTHWESTERLY FOR 5.85 DF8357'MI TO THE MARK DF8357'ON THE LEFT, SET IN THE TOP OF A ROUND CONCRETE MONUMENT FLUSH WITH DF8357'THE GROUND AND DF8357'ABOUT 0.5 FT ABOVE THE LEVEL OF NORTHWEST 160TH DRIVE. DF8357' DF8357'LOCATED 33.0 FT SOUTH OF THE APPROXIMATE CENTERLINE OF THE ROAD, 18.6 DF8357'FT WEST OF THE DF8357'CENTER OF A GATE, 10.0 FT WEST OF A BARBWIRE FENCE LEADING SOUTH, 1.1 DF8357'FT NORTH OF A DF8357'BARBWIRE FENCE AND 1.0 FT NORTH OF A CARSONITE WITNESS POST. DF8357' DF8357'NOTE A MAGNET WAS IMBEDDED IN THE GROUND ON THE SOUTH SIDE OF THE DF8357'MONUMENT. DF8357' DF8357' DF8357' DF8357' DF8357' DF8357' DF8357 DF8357 STATION RECOVERY (2005) DF8357 DF8357'RECOVERY NOTE BY MACTEC ENGINEERING AND CONSULTING 2005 (CBG) DF8357'RECOVERED AS DESCRIBED DF8357 DF8357 STATION RECOVERY (2006) DF8357 DF8357'RECOVERY NOTE BY NICK MILLER INCORPORATED 2006 (ECD) DF8357'RECOVERED AS DESCRIBED.

DF8357 STATION RECOVERY (2009) DF8357

DF8357

DF8357'RECOVERY NOTE BY MORGAN AND EKLUND INC 2009 (PCV) DF8357'RECOVERED AS DESCRIBED

*** retrieval complete. Elapsed Time = 00:00:02 DATASHEETS Page 1 of 2

The NGS Data Sheet

See file dsdata.txt for more information about the datasheet.

```
PROGRAM = datasheet95, VERSION = 8.7
1 National Geodetic Survey, Retrieval Date = JULY 22, 2015
DF8358 DESIGNATION - C 555
DF8358 PID - DF8358
DF8358 STATE/COUNTY- FL/OKEECHOBEE
DF8358 COUNTRY - US
DF8358 USGS QUAD - BASINGER (1972)
DF8358
DF8358
                              *CURRENT SURVEY CONTROL
DF8358
DF8358* NAD 83(1986) POSITION- 27 26 14. (N) 081 07 24. (W)
DF8358* NAVD 88 ORTHO HEIGHT - 13.892 (meters) 45.58 (feet) ADJUSTED
DF8358
DF8358 GEOID HEIGHT -
                                -26.13 (meters)
                                                                   GEOID12B
                                13.870 (meters)
DF8358 DYNAMIC HEIGHT -
                                                     45.51 (feet) COMP
DF8358 DYNAMIC HEIGHT - 13.870 (meter DF8358 MODELED GRAVITY - 979,131.1 (mgal)
                                                                   NAVD 88
DF8358
DF8358 VERT ORDER - SECOND
                                  CLASS I
DF8358
DF8358. The horizontal coordinates were scaled from a topographic map and have
DF8358.an estimated accuracy of \pm 6 seconds.
DF8358.
DF8358. The orthometric height was determined by differential leveling and
DF8358.adjusted by the NATIONAL GEODETIC SURVEY
DF8358.in May 2004.
DF8358
DF8358. The dynamic height is computed by dividing the NAVD 88
DF8358.geopotential number by the normal gravity value computed on the
DF8358.Geodetic Reference System of 1980 (GRS 80) ellipsoid at 45
DF8358.degrees latitude (g = 980.6199 \text{ gals.}).
DF8358. The modeled gravity was interpolated from observed gravity values.
DF8358
DF8358; North
DF8358; SPC FL E - 343,860.
                                      East
                                               Units Estimated Accuracy
                                     187,810. MT (+/-180 \text{ meters Scaled})
DF8358
                               SUPERSEDED SURVEY CONTROL
DF8358
DF8358
DF8358.No superseded survey control is available for this station.
DF8358 U.S. NATIONAL GRID SPATIAL ADDRESS: 17RML878348 (NAD 83)
DF8358
DF8358 MARKER: DD = SURVEY DISK
DF8358 SETTING: 7 = SET IN TOP OF CONCRETE MONUMENT
DF8358 STAMPING: C 555 2001
DF8358 MARK LOGO: FLDEP
DF8358 PROJECTION: FLUSH
DF8358 MAGNETIC: M = MARKER EQUIPPED WITH BAR MAGNET
DF8358 STABILITY: C = MAY HOLD, BUT OF TYPE COMMONLY SUBJECT TO
DF8358+STABILITY: SURFACE MOTION
DF8358 SATELLITE: THE SITE LOCATION WAS REPORTED AS SUITABLE FOR
DF8358+SATELLITE: SATELLITE OBSERVATIONS - June 07, 2005
DF8358
DF8358 HISTORY
                   - Date Condition
                                              Report By
DF8358 HISTORY - 20011005 MONUMENTED
DF8358 HISTORY - 20050607 GOOD
                                              FLDEP
                                              MACTEC
```

DF8358 DF8358 STATION DESCRIPTION DF8358 DF8358'DESCRIBED BY FL DEPT OF ENV PRO 2001 (JLM) DF8358'THE MARK IS ABOUT 24.6 MI NORTHWEST OF OKEECHOBEE, 6.9 MI NORTHWEST OF DF8358'BASINGER, ON DF8358'NORTHWEST 160TH DRIVE, IN SECTION 10, TOWNSHIP 35 SOUTH, RANGE 32 DF8358'EAST. DF8358' DF8358'TO REACH THE MARK FROM THE INTERSECTION OF U.S. HIGHWAY 441 (PARROTT DF8358'STREET) AND U.S. DF8358'HIGHWAY 98 (STATE HIGHWAY 70, PARK STREET) IN OKEECHOBEE, GO WEST ON DF8358'U.S. HIGHWAY 98 DF8358'(STATE HIGHWAY 70, PARK STREET) FOR 1.15 MI TO THE JUNCTION OF U.S. DF8358'HIGHWAY 98 NORTH ON DF8358'THE RIGHT, TURN RIGHT ON U.S. HIGHWAY 98 AND GO NORTHWESTERLY FOR 0.65 DF8358'MI TO THE DF8358'RAILROAD TRACKS, CONTINUE NORTHWESTERLY ON U.S. HIGHWAY 98 FOR 11.9 MI DF8358'TO THE JUNCTION DF8358'OF COUNTY ROAD 68 EAST ON THE RIGHT, CONTINUE NORTHWESTERLY ON U.S. DF8358'HIGHWAY 98 FOR DF8358'1.85 MI TO THE JUNCTION OF NORTHWEST 176TH AVENUE (COUNTY ROAD 700-A) DF8358'ON THE RIGHT, DF8358'CONTINUE NORTHWESTERLY ON U.S. HIGHWAY 98 FOR 1.7 MI TO THE JUNCTION DF8358'OF NORTHWEST DF8358'203RD AVENUE (MICCO BLUFF ROAD) ON THE RIGHT, TURN RIGHT ON NORTHWEST DF8358'203RD AVENUE DF8358'(MICCO BLUFF ROAD) AND GO NORTH-NORTHWESTERLY FOR 0.2 MI TO THE DF8358'JUNCTION OF NORTHWEST DF8358'160TH DRIVE (MICCO BLUFF ROAD, COUNTY ROAD 68), TURN LEFT ON NORTHWEST DF8358'160TH DRIVE DF8358' (MICCO BLUFF ROAD, COUNTY ROAD 68) AND GO WEST-NORTHWESTERLY FOR 6.15 DF8358'MI TO THE END OF DF8358'THE PAVED ROAD AND THE JUNCTION OF A DIRT ROAD LEADING NORTHWEST AND DF8358'THE BEGINNING OF DF8358'NORTHWEST 285TH DRIVE (A DIRT ROAD LEADING NORTHWESTERLY), BEAR RIGHT DF8358'ON NORTHWEST DF8358'285TH DRIVE AND GO NORTHWESTERLY FOR 0.55 MI TO THE JUNCTION OF A DIRT DF8358'ROAD ON THE DF8358'RIGHT LEADING EAST AND THE MARK ON THE RIGHT, SET IN THE TOP OF A DF8358'ROUND CONCRETE DF8358'MONUMENT FLUSH WITH THE GROUND AND ABOUT 1.5 FT BELOW THE LEVEL OF DF8358'NORTHWEST 285TH DF8358'DRIVE. DF8358' DF8358'LOCATED 70.0 FT NORTH OF THE APPROXIMATE CENTERLINE OF A ROAD LEADING DF8358'EAST, 41.5 FT EAST DF8358'OF THE APPROXIMATE CENTERLINE OF THE ROAD, 1.1 FT WEST OF A BARBWIRE DF8358'FENCE AND 1.0 FT DF8358'WEST OF A CARSONITE WITNESS POST. DF8358' DF8358'NOTE A MAGNET WAS IMBEDDED IN THE GROUND ON THE SOUTH SIDE OF THE DF8358'MONUMENT. DF8358' DF8358' DF8358' DF8358' DF8358 DF8358 STATION RECOVERY (2005) DF8358 DF8358'RECOVERY NOTE BY MACTEC ENGINEERING AND CONSULTING 2005 (CBG) DF8358'RECOVERED AS DESCRIBED *** retrieval complete. Elapsed Time = 00:00:02

LKBC2B	Elevation:	42.65 ft	(NAVD 88)	43.85 ft	(NGVD 29)
Bench Mark 1:	KR 1506	45.91 ft	(NAVD 88)	47.11 ft	(NGVD 29)
Bench Mark 2:	KR 1499	47.05 ft	(NAVD 88)	48.24 ft	(NGVD 29)
Monitoring Well:	LKBC2B	46.49 ft	(NAVD 88)	47.69 ft	(NGVD 29)
Concrete Pad:	LKBC2B	43.18 ft	(NAVD 88)	44.38 ft	(NGVD 29)
Ground Elevation:	LKBC2B	42.83 ft	(NAVD 88)	44.03 ft	(NGVD 29)
Length of Run:	2 12 km	To Reach I KBC2I	3·		

Max Allowable Misclosure: 12 mm Actual Misclosure: 3 mm



FROM THE INTERSECTION OF U.S. HIGHWAY 98/441 (PARROT AVE), AND U.S. HIGHWAY 98/STATE HIGHWAY 70, (N.PARK ST.) IN OKECHOBEE, GO WEST ON U.S. HIGHWAY 98/ STATE HIGHWAY 70 FOR 1.15 MILES, THEN TURN RIGHT AND CONTINUE NORTHWEST ON U.S. HIGHWAY 98/ STATE HIGHWAY 700 FOR 15.9 MILES, TO A JUNCTION WITH MICCO BLUFF ROAD (NW 230TH AVE) AT BASINGER, THEN TURN RIGT ON MICCO BLUFF ROAD AND GO NORTH FOR 0.2 MILES, THEN TURN LEFT AND CONTINUE NORTHWESTERLY ON THE MICCO BLUFF FOR 6.1 MILES TO THE END OF THE PAVED ROAD AND BEGINNING OF A DIRT ROAD (NW 285TH DR.) AND CONTINUE TO THE NORTHWEST FOR 2.8 MILES TO THE STATION ON THE LEFT. THE MARK IS 46.7 FEET SOUTH OF A BARBED WIRE FENCE ON THE NORTH SIDE OF THE ROAD. 25.2 FEET SOUTH OF THE CENTERLINE OF THE DIRT ROAD, AND 7.5 FEET NORTH OF STILLING WELL LKBC2B. A MAGNET WAS SET 1.0 FOOT NORTH OF MONUMENT.

LKBC3A	Elevation:	42.44 ft	(NAVD 88)	43.63 ft	(NGVD 29)
Bench Mark 1:	V 462	56.12 ft	(NAVD 88)	57.32 ft	(NGVD 29)
Bench Mark 2:	U 462	46.96 ft	(NAVD 88)	48.16 ft	(NGVD 29)
Monitoring Well:	LKBC3A	47.13 ft	(NAVD 88)	48.32 ft	(NGVD 29)
Concrete Pad:	LKBC3A	43.02 ft	(NAVD 88)	44.21 ft	(NGVD 29)
Ground Elevation:	LKBC3A	42.55 ft	(NAVD 88)	43.74 ft	(NGVD 29)
Longth of Dun:	2.15 km	To Peach LKBC3	Λ.		

Length of Run: Max Allowable Misclosure: 12 mm 2 mm Actual Misclosure:



FROM THE JUNCTION OF US 98 AND SR 70, HEAD NORTHERLY AND WESTERLY ON US 98 FOR 20.8 MILES TO BLUFF HAMMOCK ROAD. GO NORTHERLY FOR 4.7 MILES ON BLUFF HAMMOCK ROAD, TO GRASS ROAD WITH LOCKED SFWMD GATE ON RIGHT. GO THROUGH SFWMD LOCKED GATE AND GO EAST FOR + OR - 470 FEET. TO MARK ON RIGHT. MARK IS LOCATED 66.0 FEET SOUTH WEST OF THE NORTHWEST CORNER OF A 4 FEET DIAMETER CULVERT. 6.95 FEET WEST OF A 12 INCH GREY PIPE OF MONITORING WELL LKBC3A, 35.80 FEET EAST OF PK NAIL AND DISK ON THE NORTH SIDE OF A 8 INCH DIAMETER OAK TREE WHICH IS 4 FEET EAST OF SECOND 8 INCH DIAMETER OAK TREE. MONUMENT IS FLUSH WITH GROUND AND HAS A MAGNET SET 1FOOT NORTH OF MARK.



Nick Miller, Inc.

Date of Photo: July 31, 2006 View: Looking at the well facing east



Nick Miller, Inc. Date of Photo: July 31, 2006 View: Close-up of the well showing the contractor's markings



Nick Miller, Inc. Date of Photo: July 31, 2006 View: Looking at the benchmark facing south



Nick Miller, Inc. Date of Photo: July 31, 2006 View: A top view of the benchmark

	al .							
1078.015	BENCH RUN		RAGEP.J	THES, AUGUST 1, 200	X.			
1079-008			SFWMD	PAGER GITT	T	SFWM0-12 72		
	<u> </u>			Beusy, R				
	KE1506	- KR1499						
	Col	= -1.9						
+ ;	HI		EL	DESC.				
, , , , , , , , , , , , , , , , , , , ,								
1.7438				B.M. 1506				
66.7		1.4484		DH NAIL SE	T ON EAST SIDE OF A	PAVED ROAD		
		67.6						
1.6649				n	11	11		
2 69.7		1.5022				4,1		
		69.Z_		j lilia lilia				
1.6373					1)			
67.8		1.4299		14	41			
		684		1				
1.6715				v III	41			
68.5		1.4971			1718			
		68.4		5				
1.5823),			
67.7		1.52.64			. 14			
		68.4						
15593				N	10			
[68.5]		1.7137			n in the second			
1.6258		68.7						
1.68				1				
Z1.Z		1.4762			J.			
		20.0						
1.3197					/3			
15.4		1.8616		BM. KR1499				
		1.8616						
					TOTAL DIS	T: 0.89048 Km V		
		·						

1078.01	5	BENCH	RUN		1			RA	GE	R.	5	
1078.008	f ,					SFWMD		RA	E	P,G	77	7
	K	R1499-	LKBC	2B				RF	U 5	7,	R	
		COL = -	1.9				i.		11			! !
								-	-			H
+	H.I			-	ELEV.					۷.		$\perp \downarrow$
1.6984								B	M	K	1 1	1
1 [64.Z			1.4603					50	7	60	D	1
		1	64.)			<u> </u>		-	1	-		Н
1.4886 2[67.3]							•	11				
2 67.3			1.577)				1		- -		\sqcup
		4	66.3					<u> </u>		111		
1.4552			. '		ļ			11				
1.4552 3[69.Z			1.6093					1				
		1	69.1		<u> </u>			-	-	444	<u> </u>	\dashv
1.2740							:	1				\sqcup
4 [68.2			1.7547				i .	16	igert		$\vdash \vdash \vdash$	
			67.8		<u> </u>		i di	-	-		$\sqcup \sqcup$	$\mid \downarrow \mid$
1.5879							. .	11	-			\sqcup
5 66.6			1.4621				- Stellershift	1	Ш			$\left \cdot \right $
			65.4				Page-Pade, St.					
1.547	3							11	\prod			
6 69.6			1.3735				Ì	11			Ш	\sqcup
			68.9				1		\coprod			
1.707	b							1				Ц
7 [65.8			1.399	2				11				Ц
		1	66.6						-			
1.2076								n		\Box		
8 69.2			Z.Z088				- T	1		\Box		
			68.5_				-		Щ			Ц
1.3853	3	·					1	1				
1.3853			1,736	<u> </u>				1				Ц
			67.8						\coprod			Ш
1.537	4							yı				
10/10.4			1.6496					8	1	LK	BC	2
	S. D. Gardine	Sant	9.1]		e grange a				A		

	RAGER T	TUES	AUG 12	ET 2006	
SFWMD	RAGER 5 RAGER G 700 BRUST R				5FWMD-12,7
3,00,10	RRIST R				
EV.	Drsc.				
	DESC. B.M. KR1499				
	SET GOD NAVE ON	SOUTH	SIDE	OF DIRT	ROAD
•		,	,,		
	1				<
	u	ı	1		//
	,,	. 1	1,		//
		K			
	.		<u>, </u>		11
	NU	1			//
			.,		
	, N		•		<i> </i>
	Selver Color		,		
	Spanis States	1 5			
			<u>/, </u>		1 1 1 1 1 1 1 1
		335	/4	4	11111
					111111111
			<i>!</i>		
		1 1 1			111
	11	1			111/11111
		1	4: 1 1 1		1 1 1
			14		
,		1			1 1 1 1 1 1 1
		1 3 9 1	11		1111
			 		
	BM LKBCZB	701/	12 DIS	1: 11.2281	BKM

1078.015	B <i>€</i>	NCH. RUN		RAGER 5		TUES AVG	1 ST 2006		
1078008			SFWMC	RAGER G	77			SFWMD	-12,74
	, ,	CZB -> KR1499		BRUST				·	
	Ca	12 = -1.9							
				-	1 1 1 1 1 1 1 1 1			+	
+	HI		ELEV.	DESC.		1		! 	
1.5040				BM ZXE			THE RESERVE AND ADDRESS OF THE PARTY OF THE		
1.5040 1.18.7		1.3804	,	60 D NA)	L SET O	NORTH SIDE	E OF DIR	T ROAD.	
		L 18.1		-			!	<u> </u>	
1.7486				. "		1		,,	
2 67.Z		1.2472						//	
		[66.7]					 		
2.1955				11					
3 [69.3]		1.4126		11		1		//	
		[67.5]							
1.5075						1,6		11	
1[63.8]		1.8992				55/1		//	
		67.0							
1.5874						,,		//	
[67.3]		1.5716				11		, ,	
		67.9.							
12638				.		11		17	
[67.6]		1.3908						, ,	
		[67.7]							
1.7963								4	
169.0		1.3659				111		/ /	
		[69.1]							
1.6138						1.4		11	
[66.3]		1.4755		1 1		1 1		11	
		[66.6]		. 3					
16217				1		R		/,	
166.5		1.5534	*	\(\lambda\)				1,,	
		65.8.		, .					
1.5044								,,,	
60.1		1.7044 [55.7]		BM. KR 4	99	TOTA	L DIST: 17	1779 A	
		[55.7]			-V 18 : 1	1 1 1 1 1 1 1 1 1 1 1 1 1 1 1 1 1 1 1 1	1-1-1-1-1-1-1-1-1-1-1-1-1-1-1-1-1-1-1-		- 1384 J

17.11

1078.015	<i>Bt</i>	ENCH RUN				RAC
-1078.008	1 1	55 -> B555		5FWMD	i	RAG
	i i	01=1.2				BRU
					1	
+	HI		ELEY.	<u> </u>		DE
1.9617		. 4.7				B. /
269.1		1.4163				SE
15010		64.9				
1.5018 2 [65.9]		1.4816				111
		680			ï	
1.5514						1
3 67.8		1.5456				11
		68.1			1	
1.5554						1
4 68.8		1.60Z7			}	n
		69.5				
1.5683						1
5 66.0		1.4882			1	
1 722		66.7				
1.5330 6 66.Z		1 (32)		_	-	111
66.2		1.533			1	111
1.4418						
165.9		1.6781			\$ \$ \$ \$	SET
		65.9			M	Je!
1,7224						
1.7224		1.6159		•	i),\
		67.0			•	
1.6070						, ,
9 [66.7]		1.5559			1	, ,
. (100)		66.5			100	
1.6494					1	
10 67.7		1.3802			12	m
		[66.3]				Ш

		RAGE	RJ					WE	D.	AVG	.Z.XI	20	06				1. T		
SFWMD.		RAGER						<u> </u>						j	5,1	wm	2-12	2 7	7.5
		BRUS	r	1 1	<u>.</u>			: :	:									-3	
							****						:					\top	7
	,	DES	C					1 1					1				11		
		B.M.	C	555	+												\prod		
		SET	D. F	. 119	72	5E	10	<i>.</i>	No	RH	مع الما	5T :	SIDE	DE	DA	(F)	Pa	41	
					; ; }							-		<u> </u>					1
)) . ;							,	t				1	:				
		11:	1	1				1 7	. 1				:	1			11	††	7
	•														;				1
		1/1							11		;			1	1		\top	1	1
		v V	:						1.1		1			1	1		\prod	T	1
			;												,		11	$\dagger \dagger$	1
		1						<u> </u>	11					//			\Box	$\dagger \dagger$	1
		Y	The second second						4.					1.			\prod	$\dagger \dagger$	1
																		11	1
		1							,					1,	\top	71	H	$\dagger \dagger$	1
									,					,,		11	\sqcap	\prod	1
																71		$\dagger \dagger$	1
		1 1							1	ı					/,	\dagger	\Box	$\dagger \dagger$	
	. [, \							t						ı	11	\prod		1
																			1
	養養	1							1				1		\prod	11		T	1
	* L	SET !	0.11	VAIZ	0		50	UT	42	9 \$] •	10	= 02	PAN	(A)	Ray	20		1
															44				1
	1								1,								, ,		
)								en							1,	,		1
															П				1
		, ,							1								/1		
1	_	,							, ,										
	3												-					\top	1
	Merical A	,													\prod		t (\top	
	34.36	n													\prod			+	
										\prod					\prod			\top	
	22													<u>-</u> _					

		BENCH RUN						, 5		and the second		WEI	A	UG.	24	200	6			
1078.015	C555	$\rightarrow B555$ (con	T.)	SFWMD	· [1	RAG	ER	, G.	777		. 4			-, - , -				<u> </u>	FW	mD-12
0.550		COL. = 1.Z			1	BRU	ST	-			1					. ~			:	
						1 1														
+	HI	-	ELEV.		1	DES	<u>;</u>	.					_		av 22 200	*	,	1 + -	; ; ; -+	
1.6234					1	>, <i>H</i> .	NAI	16 5	ET	on	50	UTHE	45	· T	SID	ہ سے	/	PAVE	SO	Radi
172.0		1.5603))				177			1						i ! !		<u>.</u>
		19.9									1						,		: : :	
1,4919						Į.					i	t		: :						
711.1		1.4173			· 3	B.M.	В.	555	-											
		[12.3]			1								To	TAL	LDI	ST :	1.4	1006	,8 K	m
											. !					mm				
								1	: :			٠.,			1					
					,					·										
						<u>.</u>		<u> </u>			<u>. i i</u>	`		ii	1					
					. 1					.					<u>.</u>					
					1															
																	Ш			
										A										
										-										
										and gas							Ш			
										1		1								
										-										
										,				\prod						
							1													
												1 1								
				بدهوی		\prod	11			$\prod_{i=1}^{n}$	\prod	TI		7					1.11	

1078.015	BENCH LOOP	SFWMD RAGER, J WED. AUG.	2 ^{MD} 2006 SFWMD-13,4
	STILLING WELL LKBCZB	BRUST 3	
± 5.440	H.I.	ELEV. DESC. B.M. LKBCZB	
	5.260	GROUND SHOT IN FRONT OF U	IELL CONC. PAD.
	4.910	CONC. PAD OF WELL	
	1.600	STILLING WELL LKBCZE	
1.500		STILLING WELL LKBCZE	3
•	4.810	CONC. PAD OF WELL	المحسوب در - -
	5.340	8.M. 2KBCZB V	
·	· · · · · ·		

```
Identification_Information:
          Ci tati on:
                    Citation_Information:
                              Originator: Nick Miller, Inc. (comp.)
                              Originator: Stephen M. Gordon, PSM(ed.)
Publication_Date: 20060315
Publication_Time: Unknown
Title: S.F.W.M.D. Monitoring Well LKBC2B
                              Edition: 1
                              Publication_Information:
                                         Publication Place: West Palm Beach, FL
                                         Publisher: South Florida Water Management District
          Description:
                    Abstract:
                              South Florida Water Management District Monitoring Well
                              LKBC2B.
                    Purpose:
                              To determine as built dimensions relative to NAVD 88 and
                              NGVD 29 vertical datum
          Time_Period_of_Content:
                    Time_Period_Information:
                              Si ngl e_Date/Ti me:
                                         Cal endar_Date: 20060818
                    Currentness_Reference: Publication Date
          Status:
                    Progress: Complete
                    Mai ntenance_and_Update_Frequency: Unknown
          Spati al _Domai n:
                    Boundi ng_Coordi nates:
                              West_Boundi ng_Coordi nate: -081D 09M 05.0S
East_Boundi ng_Coordi nate: -081D 08M 03.9S
North_Boundi ng_Coordi nate: +27D 28M 00.0S
South_Boundi ng_Coordi nate: +27D 27M 35.2S
          Keywords:
                    Theme:
                              Theme_Keyword_Thesaurus: Tri - Service Spatial Data Standard
                              Theme_Keyword: Improvement
                              Theme_Keyword: Geodedic/Cadastral
                    PI ace:
                              Pl ace_Keyword_Thesaurus: None
                              Place_Keyword: S. F. W. M. D. Monitoring Well LKBC2B
Place_Keyword: Sec. 05, Twp. 35 S., Rge. 32 E
Place_Keyword: Okeechobee County, Florida
                              Place_Keyword_Thesaurus: Geographic Names Information System
                              Place_Keyword: Florida
                              Place_Keyword: Okeechobee County
                              Place_Keyword: Basinger NW
          Access_Constraints: None
          Use_Constraints: None
          Point_of_Contact:
                    Contact_Information:
                              Contact_Person_Pri mary:
                                         Contact_Person: Howard Ehmke
                                         Contact_Organization: South Florida Water Management
District
                              Contact_Position: Project Manager
                              Contact_Address:
                                        Address_Type: mailing and physical address
Address: 3301 Gun Club Road
City: West Palm Beach
                                         State_or_Province: Florida
                                         Postal_Code: 33406
                                         Country: USA
                              Contact_Voi ce_Tel ephone: 561-682-6672
                              Contact_Electronic_Mail_Address: hehmke@sfwmd.gov
Data_Quality_Information:
          Attribute_Accuracy:
                    Attribute_Accuracy_Report: N/A
          Logical_Consistency_Report:
Horizontal data was established using mapping grade GPS
```

Page 1

LKBC2B. met

equipment. Vertical data was established using NGS control points KR 1506 & KR 1499. Coordinates are in the Florida State Plane Coordinate System, East Zone, NAD 83/90. Elevations are in the NAVD 88 and the NGVD 29.

Completeness_Report:

Horizontal location taken at site benchmark Lat. +27D 28M 00.0S -081D 09M 05.0S N 1, 138, 841 ft E 607,076 ft Site Benchmark. "LKBC2B" is a South Florida Water Management District (SFWMD) brass disk set in concrete. FROM THE INTERSECTION OF U.S. HIGHWAY 98/441 (PARROT AVE), AND U.S. HIGHWAY 98/STATE HIGHWAY 70, (N. PARK ST.) IN OKECHOBEE, GO WEST ON U.S. HIGHWAY 98/STATE HIGHWAY 70 FOR 1.15 MILES, THEN TURN RIGHT AND CONTINUE NORTHWEST ON U.S. HIGHWAY 98/ STATE HIGHWAY 700 FOR 15.9 MILES, TO A JUNCTION WITH MICCO BLUFF ROAD (NW 230TH AVE) AT BASINGER, THEN TURN RIGT ON MICCO BLUFF ROAD AND GO NORTH FOR O.2 MILES, THEN TURN LEFT AND CONTINUE NORTHWESTERLY ON THE MICCO BLUFF FOR 6.1 MILES TO THE END OF THE PAVED ROAD AND BEGINNING OF A DIRT ROAD (NW 285TH DR.) AND CONTINUE TO THE NORTHWEST FOR 2.8 MILES TO THE STATION ON THE LEFT. THE MARK IS 46.7 FEET SOUTH OF A BARBED WIRE FENCE ON THE NORTH SIDE OF THE ROAD, 25.2 FEET SOUTH OF THE CENTERLINE OF THE DIRT ROAD, AND 7.5 FEET NORTH OF STILLING WELL LKBC2B. A MAGNET WAS SET 1.0 FOOT NORTH OF MONUMENT. Benchmark Elevation is 42.65 feet (NAVD 88). Well Elevation (LKBC2B) is 46.49 feet (NAVD 88) as observed at the existing reference mark for the well which is a black mark at the top of a PVC pipe at the center of the well. Concrete Pad Elevation is 43.18 feet (NAVD 88). Ground Elevation is 42.83 feet (NAVD 88).
NGVD 29 minus NAVD 88 equals 1.197 feet.
The NGVD 1929 value was taken from the NGVD29. ABS file provided from the SFWMD for backward (T) (NAVE). Vertical Control used KR 1506 El. 13.994 (m) (NAVD 88) El. 14.359 (m) (NGVD 29), KR 1499 El. 14.340 (m) (NAVD 88) El. 14.705 (m) (NGVD 29).

Posi ti onal _Accuracy:

Horizontal_Positional_Accuracy:
Horizontal_Positional_Accuracy_Report:
The horizontal position of Site Benchmark "LKBC2B"
was established using a mapping grade GPS receiver
(Trimble Pro XR in accordance with the Florida Minimum Technical Standards (Chapter 61G17-6, Florida Administrative Code)

Quanti tati ve_Hori zontal _Posi ti onal _Accuracy_Assessment: Horizontal_Positional_Accuracy_Value: 3 to 5 meters

Horizontal_Positional_Accuracy_Explanation: The intended

positional accuracy for this survey is 3 to 5 meters more or less.

Vertical_Positional_Accuracy:

Vertical_Positional_Accuracy_Report:

A level line was run originating on benchmark KR 1506 and terminating at benchmark KR 1499 with an allowable error of 8mm times the square root of the distance leveled (in kilometers)

Quanti tati ve_Verti cal _Posi ti onal _Accuracy_Assessment:

Vertical_Positional_Accuracy_Value: 0.003 m Vertical_Positional_Accuracy_Explanation: NAVD 88 level

loop, 0.003 m closure in 2.12 km, max. allowed 0.012m. Li neage:

Process_Step:

LKBC2B. met

Process_Description:

The horizontal work was performed using a Trimble Pro XR GPS receiver (mapping grade). The level loop was run with a Leica DNAO3 digital level.

Process_Date: 20060807

Metadata_Reference_Information:

Metadata_Date: 20060818

Metadata_Contact:

Contact_Information:

Contact_Person_Pri mary:

Contact_Person: Stephen M. Gordon

Contact_Organization: Nick Miller, Inc. Contact_Position: Project Surveyor

Contact_Address:

Address_Type: mailing and physical address Address: 2560 RCA Blvd., Suite 105 City: Palm Beach Gardens

State_or_Province: Florida

Postal_Code: 33410

Country: USA

Contact_Voi ce_Tel ephone: 561-627-5200 Contact_Facsi mi I e_Tel ephone: 561-627-0983

Contact_Electronic_Mail_Address: sgordon@nickmillerinc.com Metadata_Standard_Name: FGDC Content Standards for Digital Geospatial Metadata

Metadata_Standard_Version: 2.0 Metadata_Time_Convention: Local time

Metadata_Access_Constraints: South Florida Water Management District controls

access.

Metadata_Use_Constraints: Per South Florida Water Management District

Metadata_Securi ty_Cl assi fi cati on: Uncl assi fi ed Metadata_Securi ty_Cl assi fi cati on_System: Structure

LKBC2B. ABS Windows Abstra Version 2.3 -- Jan 1, 2004 Mon Aug 07 14:47:13 2006

FROM TO	START	F/B	DIST TOTAL (KM)	ELEV DIFF (MT)	-(F+B) TOTAL (MM)	FLD ELEV C
0329 KR 1506						13. 99400
0329 KR 1506 0330 KR 1499	8011030	F	0. 89	0. 34914	* 0.00	0. 34914 1
0330 KK 1499			0.89		0. 00	14. 34314
0330 KR 1499 0328 LKBC2B	8011125 8011255	-	1. 23 1. 23	-1. 34256 1. 34205	* 0.51	-1. 34230 1
ELEVATION	SL 1		2. 12	1. 34203	0. 51	13. 00084

C - section elevation difference was rejected for cause

ie. *43* record rejection code set to "F"

R - section elevation difference was rejected by Halperin rejection algorithm

e - section elevation difference does not include refraction correction

section elevation difference does not include rod correction

F INSTRUMENT CODE INSTRUMENT RODS

1 243 - 331132 396 - 333 396 - 444

EVEL LINE SECTION RUNNING TREE

0329 0330 (03289 FROM T0 N. LATITUDE W. LONGI TUDE FIELD DISTANCE VS. COMPUTED 0329 272735 0810803 0.00 0.00 0329 0330 272759 0810820 0.89 0.87 0330 0328 1.23 272800 0810905 1. 24♀ Windows Abstra Version 2.3 -- Jan 1, 2004 -- Mon Aug 07 14:47:13 2006

SECTION FROM TO E R

ERROR MESSAGES



Benchmarks Used: KR 1506 & KR 1499

Notable Land marks:

SOUTH FLORIDA WATER MANAGEMENT DISTRICT

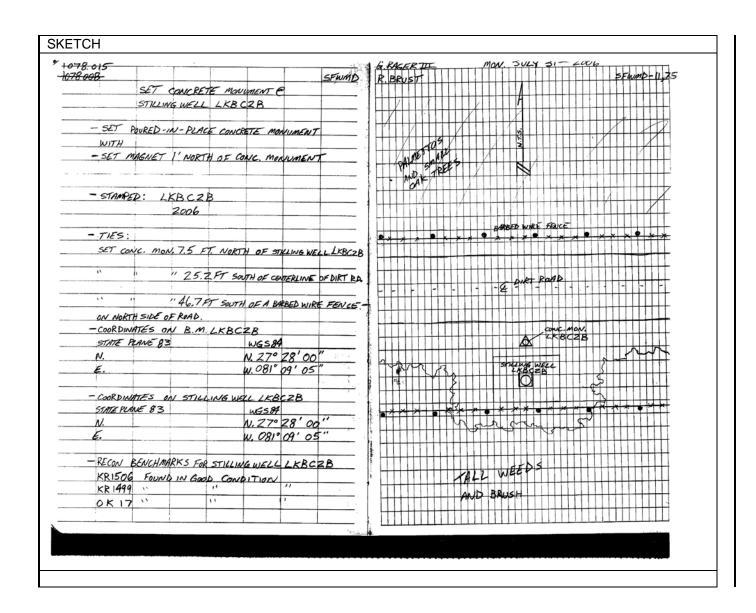
Rev. 4/01

				11CV. 1 7O1						
COUNTY OKEECHOBEE	PROJECT Hyd Kissimmee Riv Wells	drology - er & Palm Beach	DESIGNAT	TION LKBC2B 2006						
SECTION 05	TOWNSHIP 3	5 SOUTH	RANGE 3	2 EAST						
GEOGRAPHIC INDEX OF QUAD										
Established by Nick Miller Inc. Recovered by		NAME OF QUADRANGLE BASINGER NW								
SURVEYOR Stephen M. Gordon DA	ATE <u>07/31/2006</u>	FIELD BOOK	11	PAGE75						
HORIZONTAL DATUM: 1927	HORIZONTAL DATUM: 1927 1983 Other (circle one) ZONE E or W									
STATE PLANE COORDINATES		E 607,076 ft		N 1,138,841 ft						
LATITUDE: N 27.46666° LONGITUDE: W 81.15139°										
VERTICAL DATUM: MSL 1929	1988 Other	(circle	e one)	EL. 42.65 ft						
VERTICAL DATUM: MSL 1929	1988 Other	(circle	e one)	EL. 43.85 ft						
CONTROL ACCURACY: HORIZON	NTAL 1 2 3	SUB-METER cir	cle one) VE I	RTICAL 1 2 3						
	DESC	CRIPTION								
FROM THE INTERSECTION OF U.S. HIGHWAY 98/441 (PARROT AVE), AND U.S. HIGHWAY 98/STATE HIGHWAY 70, (N.PARK ST.) IN OKECHOBEE, GO WEST ON U.S. HIGHWAY 98/ STATE HIGHWAY 70 FOR 1.15 MILES, THEN TURN RIGHT AND CONTINUE NORTHWEST ON U.S. HIGHWAY 98/ STATE HIGHWAY 700 FOR 15.9 MILES, TO A JUNCTION WITH MICCO BLUFF ROAD (NW 230 TH AVE) AT BASINGER, THEN TURN RIGT ON MICCO BLUFF ROAD AND GO NORTH FOR 0.2 MILES, THEN TURN LEFT AND CONTINUE NORTHWESTERLY ON THE MICCO BLUFF FOR 6.1 MILES TO THE END OF THE PAVED ROAD AND BEGINNING OF A DIRT ROAD (NW 285 TH DR.) AND CONTINUE TO THE NORTHWEST FOR 2.8 MILES TO THE STATION ON THE LEFT. THE MARK IS 46.7 FEET SOUTH OF A BARBED WIRE FENCE ON THE NORTH SIDE OF THE ROAD, 25.2 FEET SOUTH OF THE CENTERLINE OF THE DIRT ROAD, AND 7.5 FEET NORTH OF STILLING WELL LKBC2B. A MAGNET WAS SET 1.0 FOOT NORTH OF MONUMENT.										



SOUTH FLORIDA WATER MANAGEMENT DISTRICT

Rev. 4/01



DATASHEETS Page 1 of 4

The NGS Data Sheet

See file dsdata.txt for more information about the datasheet.

```
PROGRAM = datasheet95, VERSION = 8.7
1 National Geodetic Survey, Retrieval Date = JULY 22, 2015
AH9330 DESIGNATION - KR 1499
AH9330 PID - AH9330
AH9330 STATE/COUNTY- FL/OKEECHOBEE
AH9330 COUNTRY - US
AH9330 USGS QUAD - BASINGER NW (1972)
AH9330
AH9330
                             *CURRENT SURVEY CONTROL
AH9330
AH9330* NAD 83(2011) POSITION- 27 27 59.75085(N) 081 08 20.57438(W) ADJUSTED
AH9330* NAD 83(2011) ELLIP HT- -11.795 (meters) (06/27/12) ADJUSTED
AH9330* NAD 83(2011) EPOCH - 2010.00
AH9330* NAVD 88 ORTHO HEIGHT - 14.340 (meters)
                                                   47.05 (feet) ADJUSTED
AH9330
AH9330 NAD 83(2011) X - 872,345.007 (meters)
                                                                  COMP
AH9330 NAD 83(2011) Y - -5,595,626.081 (meters)
                                                                 COMP
AH9330 NAD 83(2011) Z - 2,924,181.191 (meters)
                                                                 COMP
AH9330 LAPLACE CORR - -0.75 (seconds) DEFLI
AH9330 GEOID HEIGHT - -26.14 (meters) GEOID
AH9330 DYNAMIC HEIGHT - 14.318 (meters) 46.98 (feet) COMP
AH9330 MODELED GRAVITY - 979,136.2 (mgal) NAVD
                                                                 DEFLEC12B
                                                                  GEOID12B
                                                                  NAVD 88
AH9330
AH9330 VERT ORDER - SECOND CLASS I
AH9330
AH9330 Network accuracy estimates per FGDC Geospatial Positioning Accuracy
AH9330 Standards:
AH9330 FGDC (95% conf, cm) Standard deviation (cm) CorrNE AH9330 Horiz Ellip SD_N SD_E SD_h (unitless)
AH9330 -----
AH9330 NETWORK 1.16 1.63 0.49 0.46 0.83 0.03690113
AH9330 -----
AH9330 Click here for local accuracies and other accuracy information.
AH9330
AH9330
AH9330. The horizontal coordinates were established by GPS observations
AH9330.and adjusted by the National Geodetic Survey in June 2012.
AH9330.NAD 83(2011) refers to NAD 83 coordinates where the reference
AH9330.frame has been affixed to the stable North American tectonic plate. See
AH9330.NA2011 for more information.
AH9330
AH9330. The horizontal coordinates are valid at the epoch date displayed above
AH9330.which is a decimal equivalence of Year/Month/Day.
AH9330. The orthometric height was determined by differential leveling and
AH9330.adjusted by the NATIONAL GEODETIC SURVEY
AH9330.in May 2004.
AH9330
AH9330. The X, Y, and Z were computed from the position and the ellipsoidal ht.
AH9330. The Laplace correction was computed from DEFLEC12B derived deflections.
AH9330. The ellipsoidal height was determined by GPS observations
AH9330.and is referenced to NAD 83.
AH9330
```

DATASHEETS Page 2 of 4

```
AH9330. The dynamic height is computed by dividing the NAVD 88
AH9330.geopotential number by the normal gravity value computed on the
AH9330. Geodetic Reference System of 1980 (GRS 80) ellipsoid at 45
AH9330.degrees latitude (g = 980.6199 gals.).
AH9330
AH9330. The modeled gravity was interpolated from observed gravity values.
AH9330. The following values were computed from the NAD 83(2011) position.
AH9330
AH9330;
                           North
                                         East Units Scale Factor Converg.
AH9330; SPC FL E - 347,111.062 186,256.982 MT 0.99994351 -0 03 50.9
AH9330; SPC FL E - 1,138,813.54 611,078.12 sFT 0.99994351 -0 03 50.9
AH9330; UTM 17 - 3,038,124.611 486,261.671 MT 0.99960233 -0 03 50.9
AH9330
                    - Elev Factor x Scale Factor = Combined Factor
AH9330!
AH9330!SPC FL E - 1.00000185 x 0.99994351 = 0.99994536
                    - 1.00000185 x 0.99960233 =
AH9330!UTM 17
                                                        0.99960418
AH9330
AH9330
                                 SUPERSEDED SURVEY CONTROL
AH9330
                                           081 08 20.57551(W) AD(2002.00) 0
AH9330 NAD 83(2007) - 27 27 59.75114(N)
AH9330 ELLIP H (02/10/07) -11.794 (m)
                                                                GP(2002.00)
                                          081 08 20.57541(W) AD(
AH9330 NAD 83(1999) - 27 27 59.75096(N)
AH9330 ELLIP H (05/31/01) -11.770 (m)
                                                                 GP(
                                                                          ) 4 1
AH9330 NAD 83(1990) - 27 27 59.74993(N)
                                          081 08 20.57507(W) AD(
                                                                          ) 1
AH9330 ELLIP H (06/01/99) -11.774 (m)
                                                                GP(
                                                                          ) 4 1
AH9330 NAVD 88 (06/01/99) 14.4
                                      (m) GEOID96 model used GPS OBS
AH9330
AH9330. Superseded values are not recommended for survey control.
AH9330.NGS no longer adjusts projects to the NAD 27 or NGVD 29 datums.
AH9330. See file dsdata.txt to determine how the superseded data were derived.
AH9330 U.S. NATIONAL GRID SPATIAL ADDRESS: 17RML8626138124 (NAD 83)
AH9330
AH9330 MARKER: DD = SURVEY DISK
AH9330 SETTING: 7 = SET IN TOP OF CONCRETE MONUMENT
AH9330 STAMPING: KR 1499 93
AH9330 MARK LOGO: USE
AH9330 PROJECTION: FLUSH
AH9330 MAGNETIC: O = OTHER; SEE DESCRIPTION
AH9330 STABILITY: C = MAY HOLD, BUT OF TYPE COMMONLY SUBJECT TO
AH9330+STABILITY: SURFACE MOTION
AH9330 SATELLITE: THE SITE LOCATION WAS REPORTED AS SUITABLE FOR
AH9330+SATELLITE: SATELLITE OBSERVATIONS - November 18, 2009
AH9330
AH9330 HISTORY
                   - Date
                               Condition
                                                 Report By
AH9330 HISTORY
                   - 1993
                              MONUMENTED
AH9330 HISTORY
                   - 20011005 GOOD
                                                 FLDEP
AH9330 HISTORY
                    - 20091118 GOOD
                                                 PICKET
AH9330
AH9330
                                 STATION DESCRIPTION
AH9330
AH9330'DESCRIBED BY US ENGINEERS 1993
AH9330'THE STATION IS ABOUT 24.1 MI (38.8 KM) NORTHWEST OF OKEECHOBEE, 7.5 MI
AH9330'(12.1 KM) EAST NORTHEAST OF LORIDA, 1.6 MI (2.6 KM) NORTHEAST OF
AH9330'KISSIMMEE RIVER CANAL C-38 IN SECTION 04, TOWNSHIP 35 SOUTH, RANGE 32
AH9330'EAST. TO REACH STATION FROM THE INTERSECTION OF U.S.HIGHWAY 98/441
AH9330'(PARROT AVE) AND U.S.HIGHWAY 98/STATE HIGHWAY 70 (N PARK ST) IN
AH9330'OKEECHOBEE, GO WEST ON U.S.HIGHWAY 98/STATE HIGHWAY 70 FOR 1.15 MI
AH9330'(1.85 KM), THEN TURN RIGHT AND CONTINUE NORTHWEST ON U.S.HIGHWAY
AH9330'98/STATE HIGHWAY 700 FOR 15.9 MI (25.6 KM) TO A JUNCTION WITH MICCO
AH9330'BLUFF ROAD (NW 230TH AVE) AT BASINGER, THEN TURN RIGHT ON MICCO BLUFF
AH9330'ROAD AND GO NORTH FOR 0.2 MI (0.3 KM) , THEN TURN LEFT AND CONTINUE
AH9330'NORTHWESTERLY ON MICCO BLUFF ROAD (NW 160TH DR) FOR 6.1 MI (9.8 KM) TO
AH9330'THE END OF THE PAVED ROAD AND BEGINNING OF A DIRT ROAD (NW 285TH DR)
```

AH9330'AND CONTINUE TO THE NORTH NORTHWEST FOR 2.8 MI (4.5 km) TO THE STATION

AH9330'ON THE LEFT, NORTH OF A PASTURE ROAD LEADING WEST AND SOUTH OF AN

- AH9330'EAST-WEST BARBWIRE FENCELINE, SET IN THE TOP OF A ROUND CONCRETE
- AH9330'MONUMENT FLUSH WITH GROUND. LOCATED 85.3 FT (26.0 M) WEST OF
- AH9330'CENTERLINE OF ROAD (NW 285TH DR) AT THE EAST-WEST FENCELINE OPENING,
- AH9330'19.7 FT (6.0 M) NORTH OF PASTURE ROAD LEADING WEST, 26.9 FT (8.2 M)
- AH9330'NORTHWEST OF CENTER OF STEEL GATE-4 TO THE PASTURE ROAD, 17.1 FT (5.2
- AH9330'M) WEST OF T-FENCE CORNER, 2.6 FT (0.8 M) SOUTH OF STEEL
- AH9330'S.FL.W.M.D.WITNESS POST AT EAST-WEST BARBWIRE FENCELINE. RECOVERABLE
- AH9330'WITH MAGNETIC LOCATOR, MAGNETIC SOURCE UNKNOWN.
- AH9330
- AH9330

STATION RECOVERY (2001)

- AH9330
- AH9330'RECOVERY NOTE BY FL DEPT OF ENV PRO 2001 (JLM)
- AH9330'THE MARK IS ABOUT 27.0 MI NORTHWEST OF OKEECHOBEE, 9.2 MI NORTHWEST OF
- AH9330'BASINGER, ON
- AH9330'NORTHWEST 285TH DRIVE, IN SECTION 4, TOWNSHIP 35 SOUTH, RANGE 32 EAST.
- AH9330'TO REACH THE MARK FROM THE INTERSECTION OF U.S. HIGHWAY 441 (PARROTT
- AH9330'STREET) AND U.S.
- AH9330'HIGHWAY 98 (STATE HIGHWAY 70, PARK STREET) IN OKEECHOBEE, GO WEST ON
- AH9330'U.S. HIGHWAY 98
- AH9330'(STATE HIGHWAY 70, PARK STREET) FOR 1.15 MI TO THE JUNCTION OF U.S.
- AH9330'HIGHWAY 98 NORTH ON
- AH9330'THE RIGHT, TURN RIGHT ON U.S. HIGHWAY 98 AND GO NORTHWESTERLY FOR 0.65
- AH9330'MI TO THE
- AH9330'RAILROAD TRACKS, CONTINUE NORTHWESTERLY ON U.S. HIGHWAY 98 FOR 11.9 MI
- AH9330'TO THE JUNCTION
- AH9330'OF COUNTY ROAD 68 EAST ON THE RIGHT, CONTINUE NORTHWESTERLY ON U.S.
- AH9330'HIGHWAY 98 FOR
- AH9330'1.85 MI TO THE JUNCTION OF NORTHWEST 176TH AVENUE (COUNTY ROAD 700-A)
- AH9330'ON THE RIGHT,
- AH9330'CONTINUE NORTHWESTERLY ON U.S. HIGHWAY 98 FOR 1.7 MI TO THE JUNCTION
- AH9330'OF NORTHWEST
- AH9330'203RD AVENUE (MICCO BLUFF ROAD) ON THE RIGHT, TURN RIGHT ON NORTHWEST
- AH9330'203RD AVENUE
- AH9330'(MICCO BLUFF ROAD) AND GO NORTH-NORTHWESTERLY FOR 0.2 MI TO THE
- AH9330'JUNCTION OF NORTHWEST
- AH9330'160TH DRIVE (MICCO BLUFF ROAD, COUNTY ROAD 68), TURN LEFT ON NORTHWEST
- AH9330'160TH DRIVE
- AH9330'(MICCO BLUFF ROAD, COUNTY ROAD 68) AND GO WEST-NORTHWESTERLY FOR 6.15
- AH9330'MI TO THE END OF
- AH9330'THE PAVED ROAD AND THE JUNCTION OF A DIRT ROAD LEADING NORTHWEST AND
- AH9330'THE BEGINNING OF
- AH9330'NORTHWEST 285TH DRIVE (A DIRT ROAD LEADING NORTHWESTERLY), BEAR RIGHT
- AH9330'ON NORTHWEST
- AH9330'285TH DRIVE AND GO NORTHWESTERLY FOR 2.8 MI TO A METAL GATE AND THE
- AH9330'JUNCTION OF A DIRT
- AH9330'ROAD ON THE LEFT LEADING WEST THROUGH A GATE AND THE MARK ON THE LEFT,
- AH9330'SET IN THE TOP
- AH9330'OF A ROUND CONCRETE MONUMENT FLUSH WITH THE GROUND AND LEVEL WITH
- AH9330'NORTHWEST 285TH
- AH9330'DRIVE.
- AH9330'
- AH9330'LOCATED 85.3 FT WEST OF THE APPROXIMATE CENTERLINE OF NORTHWEST 285TH
- AH9330'DRIVE, 27.0 FT
- AH9330'NORTHWEST OF THE CENTER OF A STEEL GATE (NUMBER 4), 19.7 FT NORTH OF
- AH9330'THE APPROXIMATE
- AH9330'CENTERLINE OF A ROAD LEADING WEST, 17.1 FT WEST OF A T-FENCE CORNER
- AH9330'AND 2.6 FT SOUTH OF A
- AH9330'METAL SFWMD WITNESS POST AND AN EAST-WEST BARBWIRE FENCE.
- AH9330'NOTE THE MARK WAS RECOVERED WITH A MAGNETIC LOCATOR. AH9330'
- AH9330'
- AH9330'
- AH9330

AH9330 STATION RECOVERY (2009)
AH9330 RECOVERY NOTE BY PICKETT AND ASSOCIATES 2009 (JM)
AH9330 RECOVERED IN GOOD CONDITION.

*** retrieval complete. Elapsed Time = 00:00:03 DATASHEETS Page 1 of 4

The NGS Data Sheet

See file dsdata.txt for more information about the datasheet.

```
PROGRAM = datasheet95, VERSION = 8.7
1 National Geodetic Survey, Retrieval Date = JULY 22, 2015
AH9329 DESIGNATION - KR 1506
AH9329 PID - AH9329
AH9329 STATE/COUNTY- FL/OKEECHOBEE
AH9329 COUNTRY - US
AH9329 USGS QUAD - BASINGER NW (1972)
AH9329
AH9329
                             *CURRENT SURVEY CONTROL
AH9329
AH9329* NAD 83(2011) POSITION- 27 27 35.24591(N) 081 08 03.85777(W) ADJUSTED
AH9329* NAD 83(2011) ELLIP HT- -12.145 (meters) (06/27/12) ADJUSTED
AH9329* NAD 83(2011) EPOCH - 2010.00
AH9329* NAVD 88 ORTHO HEIGHT - 13.994 (meters)
                                                   45.91 (feet) ADJUSTED
AH9329
AH9329 NAD 83(2011) X - 872,852.062 (meters)
                                                                  COMP
AH9329 NAD 83(2011) Y - -5,595,898.759 (meters)
                                                                 COMP
AH9329 NAD 83(2011) Z - 2,923,511.752 (meters)
                                                                 COMP
AH9329 LAPLACE CORR - -0.83 (seconds)

AH9329 GEOID HEIGHT - -26.14 (meters)

AH9329 DYNAMIC HEIGHT - 13.973 (meters)

AH9329 MODELED GRAVITY - 979,135.2 (mgal)

DEFLICATION OF THE COMP
                                                                 DEFLEC12B
                                                                 GEOID12B
                                                                  NAVD 88
AH9329
AH9329 VERT ORDER - SECOND CLASS I
AH9329
AH9329 Network accuracy estimates per FGDC Geospatial Positioning Accuracy
AH9329 Standards:
AH9329 FGDC (95% conf, cm) Standard deviation (cm) CorrNE AH9329 Horiz Ellip SD_N SD_E SD_h (unitless)
AH9329 -----
AH9329 NETWORK 1.32 1.72 0.56 0.52 0.88 0.04971662
AH9329 -----
AH9329 Click here for local accuracies and other accuracy information.
AH9329
AH9329
AH9329. The horizontal coordinates were established by GPS observations
AH9329.and adjusted by the National Geodetic Survey in June 2012.
AH9329.NAD 83(2011) refers to NAD 83 coordinates where the reference
AH9329.frame has been affixed to the stable North American tectonic plate. See
AH9329.NA2011 for more information.
AH9329
AH9329. The horizontal coordinates are valid at the epoch date displayed above
AH9329.which is a decimal equivalence of Year/Month/Day.
AH9329. The orthometric height was determined by differential leveling and
AH9329.adjusted by the NATIONAL GEODETIC SURVEY
AH9329.in May 2004.
AH9329
AH9329. The X, Y, and Z were computed from the position and the ellipsoidal ht.
AH9329. The Laplace correction was computed from DEFLEC12B derived deflections.
AH9329. The ellipsoidal height was determined by GPS observations
AH9329.and is referenced to NAD 83.
AH9329
```

DATASHEETS Page 2 of 4

```
AH9329. The dynamic height is computed by dividing the NAVD 88
AH9329.geopotential number by the normal gravity value computed on the
AH9329. Geodetic Reference System of 1980 (GRS 80) ellipsoid at 45
AH9329.degrees latitude (g = 980.6199 \text{ gals.}).
AH9329
AH9329. The modeled gravity was interpolated from observed gravity values.
AH9329. The following values were computed from the NAD 83(2011) position.
AH9329
AH9329;
                           North
                                         East Units Scale Factor Converg.
AH9329; SPC FL E - 346,356.319 186,715.112 MT 0.99994335 -0 03 43.1
AH9329; SPC FL E - 1,136,337.36 612,581.16 sFT 0.99994335 -0 03 43.1
AH9329; UTM 17 - 3,037,370.125 486,719.645 MT 0.99960218 -0 03 43.1
AH9329
                    - Elev Factor x Scale Factor = Combined Factor
AH9329!
AH9329!SPC FL E - 1.00000191 x 0.99994335 = 0.99994526
                    - 1.00000191 x 0.99960218 =
AH9329!UTM 17
                                                       0.99960409
AH9329
AH9329
                                 SUPERSEDED SURVEY CONTROL
AH9329
AH9329 NAD 83(2007) - 27 27 35.24623(N)
                                           081 08 03.85888(W) AD(2002.00) 0
AH9329 ELLIP H (02/10/07) -12.143 (m)
                                                                GP (2002.00)
AH9329 NAD 83(1999) - 27 27 35.24602(N) 081 08 03.85873(W) AD(
AH9329 ELLIP H (05/31/01) -12.114 (m)
                                                                GP(
                                                                          ) 4 1
AH9329 NAD 83(1990) - 27 27 35.24500(N)
                                          081 08 03.85837(W) AD(
                                                                          ) 1
AH9329 ELLIP H (06/01/99) -12.118 (m)
                                                                GP(
                                                                          ) 4 1
AH9329 NAVD 88 (06/01/99) 14.0
                                      (m) GEOID96 model used GPS OBS
AH9329
AH9329. Superseded values are not recommended for survey control.
AH9329.NGS no longer adjusts projects to the NAD 27 or NGVD 29 datums.
AH9329. See file dsdata.txt to determine how the superseded data were derived.
AH9329 U.S. NATIONAL GRID SPATIAL ADDRESS: 17RML8671937370 (NAD 83)
AH9329
AH9329 MARKER: DD = SURVEY DISK
AH9329 SETTING: 7 = SET IN TOP OF CONCRETE MONUMENT
AH9329 STAMPING: KR-1506 93 JAX-GPS
AH9329 MARK LOGO: USE
AH9329 PROJECTION: FLUSH
AH9329 MAGNETIC: O = OTHER; SEE DESCRIPTION
AH9329 STABILITY: C = MAY HOLD, BUT OF TYPE COMMONLY SUBJECT TO
AH9329+STABILITY: SURFACE MOTION
AH9329 SATELLITE: THE SITE LOCATION WAS REPORTED AS SUITABLE FOR
AH9329+SATELLITE: SATELLITE OBSERVATIONS - November 18, 2009
AH9329
AH9329 HISTORY
                   - Date
                              Condition
                                                 Report By
                   - 1993 MONUMENTED
AH9329 HISTORY
AH9329 HISTORY
                   - 20011005 GOOD
                                                FLDEP
AH9329 HISTORY
                   - 20060810 GOOD
                                                HOLE
AH9329 HISTORY
                   - 20091118 GOOD
                                                PICKET
AH9329
                                 STATION DESCRIPTION
AH9329
AH9329'DESCRIBED BY US ENGINEERS 1993
AH9329'THE STATION IS ABOUT 23.5 MI (37.8 KM) NORTHWEST OF OKEECHOBEE, 7.7 MI
AH9329'(12.4 KM) EAST NORTHEAST OF LORIDA, 1.6 MI (2.6 KM) NORTHEAST OF
AH9329'KISSIMMEE RIVER CANAL C-38 IN SECTION 04, TOWNSHIP 35 SOUTH, RANGE 32
AH9329'EAST. TO REACH STATION FROM THE INTERSECTION OF U.S.HIGHWAY 98/441
AH9329'(PARROT AVE) AND U.S.HIGHWAY 98/STATE HIGHWAY 70 (N PARK ST) IN
AH9329'OKEECHOBEE, GO WEST ON U.S.HIGHWAY 98/STATE HIGHWAY 70 FOR 1.15 MI
AH9329'(1.85 KM), THEN TURN RIGHT AND CONTINUE NORTHWEST ON U.S.HIGHWAY
AH9329'98/STATE HIGHWAY 700 FOR 15.9 MI (25.6 KM) TO A JUNCTION WITH MICCO
AH9329'BLUFF ROAD (NW 230TH AVE) AT BASINGER, THEN TURN RIGHT ON MICCO BLUFF
AH9329'ROAD AND GO NORTH FOR 0.2 MI (0.3 KM), THEN TURN LEFT AND CONTINUE
AH9329'NORTHWESTERLY ON MICCO BLUFF ROAD (NW 160TH DR) FOR 6.1 MI (9.8 KM) TO
```

AH9329'THE END OF THE PAVED ROAD AND BEGINNING OF A DIRT ROAD (NW 285TH DR) AH9329'AND CONTINUE TO THE NORTH NORTHWEST FOR 2.2 MI (3.5 km) TO THE STATION AH9329'ON THE RIGHT, SOUTH OF A DIRT PASTURE ROAD LEADING NORTHEAST WITH A 30 AH9329'FT (9.1 M) HIGH PINE SNAG GATE POST ENTRANCE, SET IN THE TOP OF A AH9329'ROUND CONCRETE MONUMENT IN A 0.5 FT (15.2 CM) METAL PIPE SLEEVE, 0.3 AH9329'FT (9.1 CM) BELOW GROUND LEVEL. LOCATED 36.0 FT (11.0 M) NORTHEAST OF AH9329'THE CENTERLINE OF THE ROAD (NW 285TH DR) , 15 FT (4.6 M) SOUTHEAST OF AH9329'CENTERLINE OF DIRT PASTURE ROAD LEADING NORTHEAST, 10.0 FT (3.0 M) AH9329'NORTH OF SOUTHEAST END OF 2.0 FT (0.6 M) DIAMETER METAL PIPE CULVERT AH9329'UNDER THE DIRT PASTURE ROAD, 0.95 FT (28.96 CM) WEST OF A WOOD CORNER AH9329'R/W FENCE POST, AND 0.8 FT (24.4 CM) WEST OF A S.FL.W.M.D.STEEL

AH9329

AH9329 STATION RECOVERY (2001)

AH9329

AH9329'RECOVERY NOTE BY FL DEPT OF ENV PRO 2001 (JLM)

AH9329'WITNESS POST. RECOVERABLE WITH A MAGNETIC LOCATOR.

- AH9329'THE MARK IS ABOUT 26.5 MI NORTHWEST OF OKEECHOBEE, 8.7 MI NORTHWEST OF AH9329'BASINGER, ON
- AH9329'NORTHWEST 285TH DRIVE, IN SECTION 4, TOWNSHIP 35 SOUTH, RANGE 32 EAST.
- AH9329'TO REACH THE MARK FROM THE INTERSECTION OF U.S. HIGHWAY 441 (PARROTT AH9329'STREET) AND U.S.
- AH9329'HIGHWAY 98 (STATE HIGHWAY 70, PARK STREET) IN OKEECHOBEE, GO WEST ON AH9329'U.S. HIGHWAY 98
- AH9329'(STATE HIGHWAY 70, PARK STREET) FOR 1.15 MI TO THE JUNCTION OF U.S.
- AH9329'HIGHWAY 98 NORTH ON
- AH9329'THE RIGHT, TURN RIGHT ON U.S. HIGHWAY 98 AND GO NORTHWESTERLY FOR 0.65 AH9329'MI TO THE
- AH9329'RAILROAD TRACKS, CONTINUE NORTHWESTERLY ON U.S. HIGHWAY 98 FOR 11.9 MI AH9329'TO THE JUNCTION
- AH9329'OF COUNTY ROAD 68 EAST ON THE RIGHT, CONTINUE NORTHWESTERLY ON U.S.
- AH9329'HIGHWAY 98 FOR
- AH9329'1.85 MI TO THE JUNCTION OF NORTHWEST 176TH AVENUE (COUNTY ROAD 700-A) AH9329'ON THE RIGHT,
- AH9329'CONTINUE NORTHWESTERLY ON U.S. HIGHWAY 98 FOR 1.7 MI TO THE JUNCTION AH9329'OF NORTHWEST
- AH9329'203RD AVENUE (MICCO BLUFF ROAD) ON THE RIGHT, TURN RIGHT ON NORTHWEST AH9329'203RD AVENUE
- AH9329'(MICCO BLUFF ROAD) AND GO NORTH-NORTHWESTERLY FOR 0.2 MI TO THE
- AH9329'JUNCTION OF NORTHWEST
- AH9329'160TH DRIVE (MICCO BLUFF ROAD, COUNTY ROAD 68), TURN LEFT ON NORTHWEST AH9329'160TH DRIVE
- AH9329' (MICCO BLUFF ROAD, COUNTY ROAD 68) AND GO WEST-NORTHWESTERLY FOR 6.15 AH9329'MI TO THE END OF
- AH9329'THE PAVED ROAD AND JUNCTION OF A DIRT ROAD LEADING NORTHWEST AND THE AH9329'BEGINNING OF
- AH9329'NORTHWEST 285TH DRIVE (A DIRT ROAD LEADING NORTHWESTERLY), BEAR RIGHT AH9329'ON NORTHWEST
- AH9329'285TH DRIVE AND GO NORTHWESTERLY FOR 2.25 MI TO THE JUNCTION OF A DIRT AH9329'ROAD ON THE
- AH9329'RIGHT LEADING EAST THROUGH A GATE WITH A 30.0 FT HIGH PINE SNAG GATE AH9329'POST ENTRANCE AND
- AH9329'THE MARK ON THE RIGHT, SET IN THE TOP OF A ROUND CONCRETE MONUMENT AH9329'FLUSH WITH THE
- AH9329'GROUND AND LEVEL WITH NORTHWEST 285TH DRIVE.
- AH9329'
- AH9329'LOCATED 36.0 FT NORTH OF THE APPROXIMATE CENTERLINE OF THE ROAD, 15.5 AH9329'FT SOUTHEAST OF
- AH9329'THE APPROXIMATE CENTERLINE OF A ROAD LEADING NORTHEAST, 10.0 FT NORTH AH9329'OF THE
- AH9329'SOUTHEAST END OF A 24-INCH METAL PIPE CULVERT UNDER THE ROAD LEADING AH9329'NORTHEAST, 1.0 FT
- AH9329'WEST OF A WOODEN FENCELINE CORNER POST AND 0.8 FT WEST OF A SFWMD AH9329'METAL WITNESS POST.
- AH9329'
- AH9329'NOTE THE MARK WAS RECOVERED WITH A MAGNETIC LOCATOR.
- AH9329'


DATASHEETS Page 4 of 4

AH9329
AH9329
STATION RECOVERY (2006)
AH9329
AH9329'RECOVERY NOTE BY HOLE MONTES AND ASSOCIATES INC 2006 (BRH)
AH9329'RECOVERED IN GOOD CONDITION.
AH9329
AH9329
AH9329
AH9329'RECOVERY NOTE BY PICKETT AND ASSOCIATES 2009 (JM)
AH9329'RECOVERED IN GOOD CONDITION.

*** retrieval complete.
Elapsed Time = 00:00:02



Nick Miller, Inc. Date of Photo: August 1, 2006 View: Looking at the well facing south



Nick Miller, Inc.

Date of Photo: August 1, 2006
View: Close-up of the well showing the contractor's markings

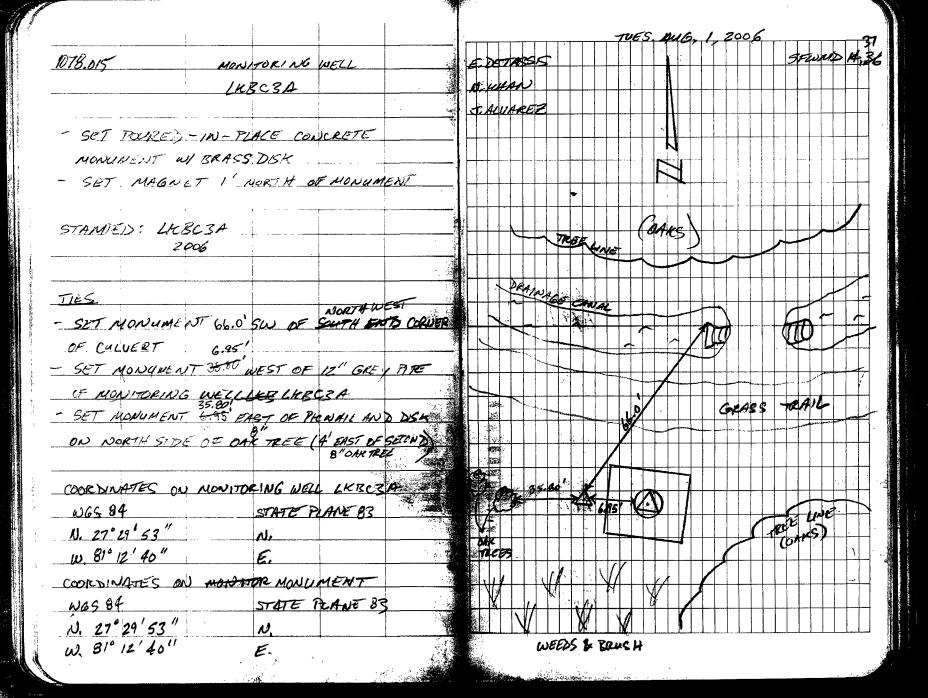


Nick Miller, Inc.

Date of Photo: August 1, 2006 View: Looking at the benchmark facing south



Nick Miller, Inc. Date of Photo: August 1, 2006 View: A top view of the benchmark



<i>(</i>					WED. AUG	6.2,2006		777
1078.015	MONTERING MONTHS NELL	SFWWD .	E DETASS	S			Sterr D (4,3
	LHBC 3A	***	NXHAN	 		+ + - +		
	LEVEL RUN	1 1 1 1 1 1 1 1 1 1 1 1 1 1 1 1 1 1 1	J. ALVAR	 				
	V462 -> U462				_			-
		-						
	H.T.	FL.	DESC.		- ! - - !			-
1.6314			V 46 Z	-	4414			-
1 [65]	1.6050		SET GOD	NAIC OF	U EAST E	POF BLY	FF HAMADO	exc
	[65]							
1.35//			u	4	c,	41	1	1
Z [69]	1.6287			. K	4	4	u	
	[69]	,	4-					
1.3121	1- 1- 1- 1- 1- 1- 1- 1- 1- 1- 1- 1- 1- 1			u	u	10		
3 [66]	1.6678		,	ч	(1	//		
3 L60 1	[65]							/
12077		1		10	M		11	
1,3873.	1.6565	400			4,		<i>y</i>	
4 [65]	[67]							
	661			1,	13		12	1
1.4097	1,000					1/	12	
5 [66]	1.6/05			[A 3			+11++++	
	[66]					11		
1.4157					<u> </u>			.\
6 [67]	1.5749			M		<u> </u>	17	-
	[68]							-
		- 3						

i .				WED AUG 2, 2006
1078,515	MONITORING W	WE LL	STUMD	
	LKBC3A			a, KAAN
	LOVEL RAN 1	CONT'D.	. 4	J. Acuare 2
<u>+</u>	H.T.		£ 4,	- X 5C
1.4274			<u> </u>	SET 60 8 NAIL ON EAST ED OF BUTT HAMPLE'S
7 [67]		1,7 3 25 [66]	, 2 (3)	
1,4748				er u u u u
8 [68]		1.5870 [68]		
I Azal		600		41 41 41
9 [67]		1.6373		
	· · 	[67]	1	
1.3792	.			# 4
10 [66]	. !	1.7470	-	3 4 + + + + + + + + + + + + + + + + + +
		[67]	-	
1.2075				41 41 41
11 [67]		1.7172		A CONTRACTOR OF THE PROPERTY O
!		[67]	101	
1,4542				
12 [7]		1.5057		BM 442 TOTAL DIST: 1487 FO
		[7]		DI FFERENCE Z. 4 prom
				TOLERANCE 97500
:				

t

The state of the s	Austropetit ett geste statister var en state en		(a)	**
				AUG. 2, 2006
1078.015	LEVEL RUN) SF	FLMD.	N. KURN STUND M. 35
Average and the second	u462 → LKBC	.34	The second	J. acum 52
+	H.T. 16.028	- 4	<u>EL</u> 4.314	Bu U46Z
1.7140 13 [60]	16.028	** T	4.5396	
1.6205	16.1601			
14 [68]		1.4049 14 [68]	4.7652	
1.4558	16,211		4.9745	
15[67]		[67]	3	
1, 2689 16 [63]	16.2434	1.9806 +.97 [62]	14.2634	4 9 4 4
	15.1385			Will by 1/ 1/2
0.8751 17 [49]	1311,302		13.0017	
1.7450	14.7469	[49]		
18[22]	1	[.8147]. [22]	2.93Z	Z BA LEBC3A 70THL DIST: 0.65857
e de la companya de l				

1078,015	ELEVATE MONTOURN	6 SAUMD	WED. Aug. 2, 2006
10101015	WU CKBC3A	1.5	N. KHAN
		,	T. ALVAREZ
<u>+</u>	H, I,		BM LKBC3A
5.08			
	[0.5	397	M
	4-2	50	CONC. PAD
	4.	97	GROCIND SHOT
		:	CONC. PAN
4.62	1		
	0:	51	March 1
•			BM LUBCZA
	. <u> </u>	.20	
:			
	-		
; · · · · · · · · · · · · · · · · · · ·			

T.J.				<i>W</i>	ED. AUG. 2,	2005	42
1078.015	LEVEL RUN	SFUMD	EDETASSIS			Stud	12 14,37
•			N. HUHAN				į. "
	LK8C3A → U 46Z		J. ALVARE	7			
	H.T	- El	DESC				No de la serie
1.7750			BM LACKE	34	$\frac{1}{1}$, $\frac{1}{1}$.		
19[22]		7156	SET GOD A	سره المراها	SOUTH SID	a of Dist	1000 D
2.1399		[22]		+++++		2.	112 - 12 - 1 13 - 13 - 1
2-14		0.01		4	EP	9 F- x E- 5 - 7	F Bush
20[50]		· 48]		WAIL on	WEST STO	U OF ISLLAN	The second second
2.0659		401	61	11	4	y	1
21[66]		3879	61	4		21	
	, , , , , , , , , , , , , , , , , , , ,	66]		+1+++		- 1	
1.3503				u	4	W.	
ZZ [67]	4.5	5516	и	4		17.	
		67]					
1.4707				Lu L	_ h	4	
23 [66]		6756	1	<u>u</u>		17	: ! !
1.4440		66]				_ 1	
1.443			4	4	u	<i>"</i>	7 2 150
24 [56]		6655	1 4		4	T 1	ST: 0.65830
		57]				DIFFERENCE	1.31687 KM
***************************************					 	THERAPOE	. 1 1 1 1
1					1 1 1 L L 1 1 1 .	I would be	: -1

```
Identification_Information:
          Ci tati on:
                     Citation_Information:
                               Originator: Nick Miller, Inc. (comp.)
                               Originator: Stephen M. Gordon, PSM(ed.)
Publication_Date: 20060315
Publication_Time: Unknown
Title: S.F.W.M.D. Monitoring Well LKBC3A
                               Edition: 1
                               Publication_Information:
                                          Publication Place: West Palm Beach, FL
                                          Publisher: South Florida Water Management District
          Description:
                     Abstract:
                               South Florida Water Management District Monitoring Well
                               LKBC3A.
                     Purpose:
                               To determine as built dimensions relative to NAVD 88 and
                               NGVD 29 vertical datum
          Time_Period_of_Content:
                     Time_Period_Information:
                               Si ngl e_Date/Ti me:
                                          Cal endar_Date: 20060818
                     Currentness_Reference: Publication Date
          Status:
                     Progress: Complete
                     Mai ntenance_and_Update_Frequency: Unknown
          Spati al _Domai n:
                     Boundi ng_Coordi nates:
                               West_Boundi ng_Coordi nate: -081D 18M 15. 9S
East_Boundi ng_Coordi nate: -081D 12M 40. 0S
North_Boundi ng_Coordi nate: +27D 29M 53. 0S
South_Boundi ng_Coordi nate: +27D 28M 55. 0S
          Keywords:
                     Theme:
                               Theme_Keyword_Thesaurus: Tri - Service Spatial Data Standard
                               Theme_Keyword: Improvement
                               Theme_Keyword: Geodedic/Cadastral
                     PI ace:
                               Pl ace_Keyword_Thesaurus: None
                               Place_Keyword: S.F.W.M.D. Monitoring Well LKBC3A
Place_Keyword: Sec. 27, Twp. 34 S., Rge. 31 E
Place_Keyword: Highlands County, Florida
Place_Keyword_Thesaurus: Geographic Names Information System
                               Place_Keyword: Florida
                               Place_Keyword: Highlands County
                               Place_Keyword: Basinger NW
          Access_Constraints: None
          Use_Constraints: None
          Point_of_Contact:
                     Contact_Information:
                               Contact_Person_Pri mary:
                                          Contact_Person: Howard Ehmke
                                          Contact_Organization: South Florida Water Management
District
                               Contact_Position: Project Manager
                               Contact_Address:
                                          Address_Type: mailing and physical address
Address: 3301 Gun Club Road
City: West Palm Beach
                                          State_or_Province: Florida
                                          Postal_Code: 33406
                                          Country: USA
                               Contact_Voi ce_Tel ephone: 561-682-6672
                               Contact_Electronic_Mail_Address: hehmke@sfwmd.gov
Data_Quality_Information:
          Attribute_Accuracy:
                     Attribute_Accuracy_Report: N/A
          Logical_Consistency_Report:
Horizontal data was established using mapping grade GPS
```

Page 1

LKBC3A. met

equipment. Vertical data was established using NGS control points V 462 & U 462. Coordinates are in the Florida State Plane Coordinate System, East Zone, NAD 83/90. Elevations are in the NAVD 88 and the NGVD 29. Completeness_Report:

Horizontal location taken at site benchmark Lat. +27D 29M 53.0S -081D 12M 40.0S N 1, 150, 284 ft E 587,730 ft Site Benchmark. "LKBC3A" is a South Florida Water Management District (SFWMD) brass disk set in concrete. FROM THE JUNCTION OF US 98 AND SR 70, HEAD NORTHERLY AND WESTERLY ON US 98 FOR 20.8 MILES TO BLUFF HAMMOCK ROAD. GO NORTHERLY FOR 4.7 MILES ON BLUFF HAMMOCK ROAD, TO GRASS ROAD WITH LOCKED SFWMD GATE ON RIGHT. GO THROUGH SFWMD LOCKED GATE AND GO EAST FOR +/- 470 FEET TO MARK ON RIGHT. MARK IS LOCATED 66.0 FEET SOUTH WEST OF THE NORTHWEST CORNER OF A 4 FEET DIAMETER CULVERT. 6.95 FEET WEST OF A 12 INCH GREY PIPE OF MONITORING WELL LKBC3A, 35.80 FEET EAST OF PK NAIL AND DISK ON THE NORTH SIDE OF A 8 INCH DIAMETER OAK TREE WHICH IS 4 FEET EAST OF SECOND 8 INCH DIAMETER OAK TREE. MONUMENT IS FLUSH WITH GROUND AND HAS A MAGNET SET 1 FOOT NORTH OF MARK. Benchmark Elevation is 42.44 feet (NAVD 88). Well Elevation (LKBC3A) is 47.13 feet (NAVD 88) as observed at the existing reference mark for the well which is a black mark at the top of a PVC pipe at the center of the well Concrete Pad Elevation is 43.02 feet (NAVD 88). Ground Elevation is 42.55 feet (NAVD 88). NGVD 29 minus NAVD 88 equals 1.193 feet. The NGVD 1929 value was taken from the NGVD29. ABS file provided from the SFWMD for benchmark F 555 which was the closest control with NGVD29 data.
Vertical Control used V 462 El. 17.106 (m) (NAVD 88)
El. N/A (m) (NGVD 29), U 462 El. 14.314 (m) (NAVD 88) El. N/A (m) (NGVD 29).

Posi ti onal _Accuracy

Hori zontal _Posi ti onal _Accuracy:

Hori zontal _Posi ti onal _Accuracy_Report:

The horizontal position of Site Benchmark "LKBC3A" was established using a mapping grade GPS receiver (Trimble Pro XR in accordance with the Florida Minimum Technical Standards (Chapter 61G17-6, Florida

Administrative Code).

Quantitative_Horizontal_Positional_Accuracy_Assessment:
 Horizontal_Positional_Accuracy_Value: 3 to 5 meters
 Horizontal_Positional_Accuracy_Explanation: The intended

positional accuracy for this survey is 3 to 5 meters more or less. Vertical_Positional_Accuracy:

Verti cal _Posi ti onal _Accuracy_Report:

A level line was run originating on benchmark V 462 and terminating at benchmark U 462 with an allowable error of 8mm times the square root of the distance leveled (in kilometers).

Quanti tati ve_Verti cal _Posi ti onal _Accuracy_Assessment:

Vertical_Positional_Accuracy_Value: 0.002 m

Vertical_Positional_Accuracy_Explanation: NAVD 88 level

loop, 0.002 m closure in 2.15 km, max. allowed 0.012m. Li neage:

Process_Step:

Process_Description:

The horizontal work was performed using a Trimble Pro XR GPS receiver (mapping grade). The level

LKBC3A. met

loop was run with a Leica DNAO3 digital level.

Process_Date: 20060803

Metadata_Reference_Information:

Metadata_Date: 20060818

Metadata_Contact:

Contact_Information:

Contact_Person_Primary:
Contact_Person: Stephen M. Gordon

Contact_Organization: Nick Miller, Inc.

Contact_Position: Project Surveyor

Contact_Address:

Address_Type: mailing and physical address Address: 2560 RCA Blvd., Suite 105

City: Palm Beach Gardens State_or_Province: Florida Postal_Code: 33410

Country: USA Contact_Voi ce_Tel ephone: 561-627-5200

Contact_Facsimile_Telephone: 561-627-0983

Contact_Electronic_Mail_Address: sgordon@nickmillerinc.com Metadata_Standard_Name: FGDC Content Standards for Digital Geospatial Metadata

Metadata_Standard_Version: 2.0
Metadata_Time_Convention: Local time
Metadata_Access_Constraints: South Florida Water Management District controls

access.

Metadata_Use_Constraints: Per South Florida Water Management District

Metadata_Securi ty_I nformati on:

Metadata_Security_Handling_Description: None Metadata_Securi ty_Cl assi fi cati on: Uncl assi fi ed Metadata_Security_Classification_System: Structure

LKBC3A. ABS Windows Abstra Version 2.3 -- Jan 1, 2004 Thu Aug 03 13:35:05 2006

FROM TO	START	F/B	DIST TOTAL (KM)	ELEV DIFF (MT)		-(F+B) TOTAL (MM)	MEAN DIFF FLD ELEV (MT)	C
0320 V 462							17. 10600	
0320 V 462 0319 U 462	8020900	F	1. 49	-2. 78982	*	0.00	-2. 78982	1
0317 0 402			1. 49			0.00	14. 31618	
0319 U 462 0321 LKBC3A	8021020 8021130		0. 66 0. 66	-1. 38198 1. 37988	* *	2. 10	-1. 38093	1
ELEVATION	SL 1		2. 15	1.3/900		2. 10	12. 93 525♀]

C - section elevation difference was rejected for cause ie. *43* record rejection code set to "F"

R - section elevation difference was rejected by Halperin rejection algorithm

@ - section elevation difference does not include refraction correction

section elevation difference does not include rod correction

LEVEL LINE SECTION RUNNING TREE

우

0320 0319 (03219 FROM T0 N. LATITUDE W. LONGI TUDE FIELD DISTANCE VS. COMPUTED 0320 272855 0811253 0.00 0.00 0320 0319 272938 0811237 1.49 1.39 0319 0321 272953 0811240 0.66 0. 47♀ Windows Abstra Version 2.3 -- Jan 1, 2004 -- Thu Aug 03 13:35:05 2006

SECTION FROM TO ERROR MESSAGES



Notable Land marks:

SOUTH FLORIDA WATER MANAGEMENT DISTRICT


Rev. 4/01

COUNTY HIGHLANDS	PROJECT Hydrology - Kissimmee River & Palm Beach Wells		DESIGNATION LKBC3A 2006	
SECTION 27 TOWNSHIP 3		4 SOUTH	RANGE 31 EAST	
GEOGRAPHIC INDEX OF QUAD				
Established by Nick Miller Inc. Recovered by		NAME OF QUADRANGLE BASINGER NW		
SURVEYOR Stephen M. Gordon DATE 08/01/2006		FIELD BOOK	14	PAGE _ 37
HORIZONTAL DATUM: 1927 1983 Other (circle one) ZONE E or W				
STATE PLANE COORDINATES		E 587,730 ft		N 1,150,284 ft
LATITUDE: N 27.49806° LONGITUDE: W 81.21111°				
VERTICAL DATUM: MSL 1929 1988 Other		(circle one)		EL. 42.44 ft
VERTICAL DATUM: MSL 1929	(circle one)		EL. 43.63 ft	
CONTROL ACCURACY: HORIZONTAL 1 2 3 SUB-METER (circle one) VERTICAL 1 2 3				
DESCRIPTION				
FROM THE JUNCTION OF US 98 AND SR 70, HEAD NORTHERLY AND WESTERLY ON US 98 FOR 20.8 MILES TO BLUFF HAMMOCK ROAD. GO NORTHERLY FOR 4.7 MILES ON BLUFF HAMMOCK ROAD, TO GRASS ROAD WITH LOCKED SFWMD GATE ON RIGHT. GO THROUGH SFWMD LOCKED GATE AND GO EAST FOR +/- 470 FEET TO MARK ON RIGHT. MARK IS LOCATED 66.0 FEET SOUTH WEST OF THE NORTHWEST CORNER OF A 4 FEET DIAMETER CULVERT. 6.95 FEET WEST OF A 12 INCH GREY PIPE OF MONITORING WELL LKBC3A, 35.80 FEET EAST OF PK NAIL AND DISK ON THE NORTH SIDE OF A 8 INCH DIAMETER OAK TREE WHICH IS 4 FEET EAST OF SECOND 8 INCH DIAMETER OAK TREE. MONUMENT IS FLUSH WITH GROUND AND HAS A MAGNET SET 1 FOOT NORTH OF MARK.				



SOUTH FLORIDA WATER MANAGEMENT DISTRICT

Rev. 4/01



DATASHEETS Page 1 of 3

The NGS Data Sheet

See file dsdata.txt for more information about the datasheet.

```
PROGRAM = datasheet95, VERSION = 8.7
1 National Geodetic Survey, Retrieval Date = JULY 22, 2015
AH8813 DESIGNATION - U 462
AH8813 PID - AH8813
AH8813 STATE/COUNTY- FL/HIGHLANDS
AH8813 COUNTRY - US
AH8813 USGS QUAD - BASINGER NW (1972)
AH8813
AH8813
                              *CURRENT SURVEY CONTROL
AH8813
AH8813* NAD 83(2011) POSITION- 27 29 38.00951(N) 081 12 37.58529(W) ADJUSTED
AH8813* NAD 83(2011) ELLIP HT- -11.795 (meters) (06/27/12) ADJUSTED
AH8813* NAD 83(2011) EPOCH - 2010.00
AH8813* NAVD 88 ORTHO HEIGHT - 14.314 (meters)
                                                    46.96 (feet) ADJUSTED
AH8813
AH8813 NAD 83(2011) X - 865,158.788 (meters)
                                                                   COMP
AH8813 NAD 83(2011) Y - -5,595,329.465 (meters)
                                                                   COMP
AH8813 NAD 83(2011) Z - 2,926,864.420 (meters)
                                                                   COMP
AH8813 LAPLACE CORR - -0.44 (seconds)

AH8813 GEOID HEIGHT - -26.13 (meters)

AH8813 DYNAMIC HEIGHT - 14.292 (meters)

AH8813 MODELED GRAVITY - 979,134.8 (mgal)

DEFLI

GEOID

HEIGHT - 14.292 (meters)

AH8813 MODELED GRAVITY - 979,134.8 (mgal)
                                                                   DEFLEC12B
                                                                   GEOID12B
                                                                   NAVD 88
AH8813
AH8813 VERT ORDER - SECOND CLASS I
AH8813
AH8813 Network accuracy estimates per FGDC Geospatial Positioning Accuracy
AH8813 Standards:
AH8813 FGDC (95% conf, cm) Standard deviation (cm) CorrNE AH8813 Horiz Ellip SD_N SD_E SD_h (unitless)
AH8813 -----
AH8813 NETWORK 0.84 1.39 0.35 0.34 0.71 0.07575508
AH8813 -----
AH8813 Click here for local accuracies and other accuracy information.
AH8813
AH8813. The horizontal coordinates were established by GPS observations
AH8813.and adjusted by the National Geodetic Survey in June 2012.
AH8813.NAD 83(2011) refers to NAD 83 coordinates where the reference
AH8813.frame has been affixed to the stable North American tectonic plate. See
AH8813.NA2011 for more information.
AH8813
AH8813. The horizontal coordinates are valid at the epoch date displayed above
AH8813.which is a decimal equivalence of Year/Month/Day.
AH8813. The orthometric height was determined by differential leveling and
AH8813.adjusted by the NATIONAL GEODETIC SURVEY
AH8813.in July 1999.
AH8813
AH8813. The X, Y, and Z were computed from the position and the ellipsoidal ht.
AH8813. The Laplace correction was computed from DEFLEC12B derived deflections.
AH8813. The ellipsoidal height was determined by GPS observations
AH8813.and is referenced to NAD 83.
AH8813
```

DATASHEETS Page 2 of 3

```
AH8813. The dynamic height is computed by dividing the NAVD 88
AH8813.geopotential number by the normal gravity value computed on the
AH8813. Geodetic Reference System of 1980 (GRS 80) ellipsoid at 45
AH8813.degrees latitude (g = 980.6199 \text{ gals.}).
AH8813
AH8813. The modeled gravity was interpolated from observed gravity values.
AH8813. The following values were computed from the NAD 83(2011) position.
AH8813
AH8813;
                          North
                                        East Units Scale Factor Converg.
AH8813;SPC FL E - 350,145.309 179,205.987 MT 0.99994651 -0 05 49.7
AH8813;SPC FL E - 1,148,768.40 587,944.98 sFT 0.99994651 -0 05 49.7
AH8813;UTM 17 - 3,041,157.822 479,213.082 MT 0.99960533 -0 05 49.7
AH8813
                    - Elev Factor x Scale Factor = Combined Factor
AH8813!
AH8813!SPC FL E - 1.00000185 x 0.99994651 = 0.99994836
                   - 1.00000185 x
AH8813!UTM 17
                                      0.99960533 =
                                                      0.99960718
AH8813
AH8813
                                SUPERSEDED SURVEY CONTROL
AH8813
AH8813 NAD 83(2007) - 27 29 38.00973(N)
                                           081 12 37.58637(W) AD(2002.00) 0
AH8813 ELLIP H (02/10/07) -11.799 (m)
                                                               GP(2002.00)
) 4 1
                                                                        ) 1
AH8813 ELLIP H (06/01/99) -11.798 (m)
                                                               GP(
                                                                        ) 4 1
AH8813 NAVD 88 (06/01/99) 14.35
                                                   47.1
                                                           (f) LEVELING 3
AH8813
AH8813. Superseded values are not recommended for survey control.
AH8813.NGS no longer adjusts projects to the NAD 27 or NGVD 29 datums.
AH8813. See file dsdata.txt to determine how the superseded data were derived.
AH8813 U.S. NATIONAL GRID SPATIAL ADDRESS: 17RML7921341157 (NAD 83)
AH8813
AH8813 MARKER: DD = SURVEY DISK
AH8813 SETTING: 7 = SET IN TOP OF CONCRETE MONUMENT
AH8813 STAMPING: U 462 1997
AH8813 MARK LOGO: FLDNR
AH8813 MAGNETIC: N = NO MAGNETIC MATERIAL
AH8813 STABILITY: C = MAY HOLD, BUT OF TYPE COMMONLY SUBJECT TO
AH8813+STABILITY: SURFACE MOTION
AH8813 SATELLITE: THE SITE LOCATION WAS REPORTED AS SUITABLE FOR
AH8813+SATELLITE: SATELLITE OBSERVATIONS - January 15, 2011
AH8813
AH8813 HISTORY
                  - Date
                              Condition
                                                Report By
                   - 1997 MONUMENTED
AH8813 HISTORY
                                               FLDEP
AH8813 HISTORY
                   - 19981128 GOOD
                                               DENI
AH8813 HISTORY
                   - 20050517 GOOD
                                               MACTEC
AH8813 HISTORY
                   - 20080821 GOOD
                                               MOREKL
AH8813 HISTORY
                   - 20110115 GOOD
                                                NOGUCO
AH8813
                                STATION DESCRIPTION
AH8813
AH8813'DESCRIBED BY FL DEPT OF ENV PRO 1997 (JLM)
AH8813'THE MARK IS ABOUT 33.5 MI (53.9 KM) NORTHWEST OF OKEECHOBEE, 4.6
AH8813'NORTHEAST OF LORIDA, 1.0 MI (1.6 KM) WEST OF KISSIMMEE RIVER IN
AH8813'SECTION 27, TOWNSHIP 34 SOUTH, RANGE 31 EAST. TO REACH THE MARK FROM
AH8813'THE POST OFFICE IN LORIDA, GO SOUTHEAST ON U.S. HIGHWAY 98 FOR 1.05
AH8813'MI (1.69 KM) TO THE JUNCTION OF BLUFF HAMMOCK ROAD ON THE LEFT, TURN
AH8813'LEFT ON BLUFF HAMMOCK ROAD AND GO NORTHEAST FOR 4.15 MI (6.68 KM) TO
AH8813'THE END OF THE PAVED ROAD AND A Y-JUNCTION, BEAR LEFT ON THE SAND ROAD
AH8813'AND GO NORTH FOR 0.35 MI (0.56 KM) TO THE MARK ON THE RIGHT, SET IN
AH8813'THE TOP OF A ROUND CONCRETE MONUMENT FLUSH WITH THE GROUND AND LEVEL
AH8813'WITH THE SAND ROAD. LOCATED 67.7 FT (20.6 M) SOUTHEAST OF THE CENTER
AH8813'OF A METAL GATE, 60.0 FT (18.3 M) SOUTHEAST OF THE SOUTHEAST GATE
```

DATASHEETS Page 3 of 3

AH8813'POST, 59.8 FT (18.2 M) SOUTHEAST OF THE SOUTHEAST END OF A 30-INCH AH8813'STEEL PIPE UNDER A ROAD LEADING NORTH-SOUTH, 41.3 FT (12.6 M) AH8813'SOUTHEAST OF THE CENTER OF A WOODEN GATE, 32.2 FT (9.8 M) NORTHEAST OF AH8813'THE CENTERLINE OF THE SAND ROAD, 1.0 FT (0.3 M) SOUTHWEST OF A HOG AH8813'WIRE FENCE AND 0.8 FT (24.4 CM) SOUTHWEST OF A CARSONITE WITNESS POST. AH8813 STATION RECOVERY (1998) AH8813 AH8813'RECOVERY NOTE BY DENI ASSOCIATES INCORPORATED 1998 (RLW) AH8813'THE STATION IS ABOUT 28.7 MI (46.2 KM) NORTHWEST OF OKEECHOBEE, 4.5 MI AH8813'(7.2 KM) NORTHEAST OF LORIDA, 1.0 MI (1.6 KM) WEST OF THE KISSIMMEE AH8813'RIVER CANAL C-38 IN SECTION 27, TOWNSHIP 34 SOUTH, RANGE 31 EAST. AH8813'REACH THE STATION FROM THE POST OFFICE IN LORIDA, GO SOUTHEAST ON AH8813'U.S.HIGHWAY 98 FOR 1.05 MI (1.69 KM) TO THE JUNCTION OF BLUFF HAMMOCK AH8813'ROAD ON THE LEFT, TURN LEFT ON BLUFF HAMMOCK ROAD AND GO NORTHEAST FOR AH8813'4.15 MI (6.68 KM) TO THE END OF THE PAVED ROAD AND A Y-JUNCTION, BEAR AH8813'LEFT ON THE SAND ROAD AND GO NORTH FOR 0.35 MI (0.56 KM) TO THE AH8813'STATION ON THE RIGHT, SET IN THE TOP OF A ROUND CONCRETE MONUMENT AH8813'FLUSH WITH THE GROUND AND LEVEL WITH THE SAND ROAD. LOCATED 67.7 FT AH8813'(20.6 M) SOUTHEAST OF THE CENTER OF A METAL GATE, 59.0 FEET (18.0 M) AH8813'SOUTHEAST OF THE SOUTHEAST GATE POST/T FENCE POST, 138 FT (42.1 M) AH8813'SOUTHEAST OF THE NORTHEAST END OF A 4.0 FT (1.2 M) DIAMETER METAL PIPE AH8813'CULVERT UNDER THE SAND ROAD, 31 FT (9.4 M) NORTHEAST OF THE CENTERLINE AH8813'OF THE SAND ROAD, 2.5 FT (0.8 M) SOUTHWEST OF A HOG WIRE R/W FENCE AND AH8813'N.G.S.CARSONITE WITNESS POST. AH8813 AH8813 STATION RECOVERY (2005) AH8813 AH8813'RECOVERY NOTE BY MACTEC ENGINEERING AND CONSULTING 2005 (CGB) AH8813'RECOVERED AS DESCRIBED AH8813 AH8813 STATION RECOVERY (2008) AH8813 AH8813'RECOVERY NOTE BY MORGAN AND EKLUND INC 2008 AH8813'RECOVERED IN GOOD CONDITION. AH8813 AH8813 STATION RECOVERY (2011) AH8813 AH8813'RECOVERY NOTE BY NORTHROP GRUMMON CORPORATION 2011 (MR) AH8813'RECOVERED IN GOOD CONDITION. *** retrieval complete.

DATASHEETS Page 1 of 2

The NGS Data Sheet

See file dsdata.txt for more information about the datasheet.

```
PROGRAM = datasheet95, VERSION = 8.7
  National Geodetic Survey, Retrieval Date = JULY 22, 2015
AH8814 DESIGNATION - V 462
AH8814 PID - AH8814
AH8814 STATE/COUNTY- FL/HIGHLANDS
AH8814 COUNTRY - US
AH8814 USGS QUAD - BASINGER NW (1972)
AH8814
AH8814
                               *CURRENT SURVEY CONTROL
AH8814
AH8814* NAD 83(1986) POSITION- 27 28 55. (N) 081 12 53. (W)
AH8814* NAVD 88 ORTHO HEIGHT - 17.106 (meters) 56.12 (feet) ADJUSTED
AH8814
AH8814 GEOID HEIGHT -
                                -26.11 (meters)
                                                                   GEOID12B
                                17.080 (meters)
AH8814 DYNAMIC HEIGHT - 17.080 (meter: AH8814 MODELED GRAVITY - 979,132.8 (mgal)
                                                     56.04 (feet) COMP
                                                                   NAVD 88
AH8814
AH8814 VERT ORDER - SECOND
                                  CLASS I
AH8814
AH8814. The horizontal coordinates were scaled from a topographic map and have
AH8814.an estimated accuracy of \pm 6 seconds.
AH8814. The orthometric height was determined by differential leveling and
AH8814.adjusted by the NATIONAL GEODETIC SURVEY
AH8814.in July 1999.
AH8814
AH8814. The dynamic height is computed by dividing the NAVD 88
AH8814.geopotential number by the normal gravity value computed on the
AH8814.Geodetic Reference System of 1980 (GRS 80) ellipsoid at 45
AH8814.degrees latitude (g = 980.6199 \text{ gals.}).
AH8814. The modeled gravity was interpolated from observed gravity values.
AH8814
AH8814; North East Units Estimated Accuracy AH8814; SPC FL E - 348,820. 178,780. MT (+/- 180 meters Scaled)
AH8814
                               SUPERSEDED SURVEY CONTROL
AH8814
AH8814
AH8814.No superseded survey control is available for this station.
AH8814 U.S. NATIONAL GRID SPATIAL ADDRESS: 17RML787398 (NAD 83)
AH8814
AH8814 MARKER: DD = SURVEY DISK
AH8814 SETTING: 7 = SET IN TOP OF CONCRETE MONUMENT
AH8814 STAMPING: V 462 1997
AH8814 MARK LOGO: FLDEP
AH8814 MAGNETIC: N = NO MAGNETIC MATERIAL
AH8814 STABILITY: C = MAY HOLD, BUT OF TYPE COMMONLY SUBJECT TO
AH8814+STABILITY: SURFACE MOTION
AH8814 SATELLITE: THE SITE LOCATION WAS REPORTED AS SUITABLE FOR
AH8814+SATELLITE: SATELLITE OBSERVATIONS - 1997
AH8814
AH8814 HISTORY - Date Condition
AH8814 HISTORY - 1997 MONUMENTED
                                              Report By
                                              FLDEP
AH8814 HISTORY - 20080731 GOOD
                                               MOREKL
AH8814
```

AH8814 STATION DESCRIPTION AH8814 AH8814'DESCRIBED BY FL DEPT OF ENV PRO 1997 (JLM) AH8814'THE MARK IS ABOUT 33.0 MI (53.1 KM) NORTHWEST OF OKEECHOBEE, 3.6 AH8814'NORTHEAST OF LORIDA, 2.0 MI (3.2 KM) WEST OF KISSIMMEE RIVER IN AH8814'SECTION 34, TOWNSHIP 34 SOUTH, RANGE 31 EAST. TO REACH THE MARK FROM AH8814'THE POST OFFICE IN LORIDA, GO SOUTHEAST ON U.S. HIGHWAY 98 FOR 1.05 AH8814'MI (1.69 KM) TO THE JUNCTION OF BLUFF HAMMOCK ROAD ON THE LEFT, TURN AH8814'LEFT ON BLUFF HAMMOCK ROAD AND GO NORTHEAST FOR 3.5 MI (5.6 KM) TO THE AH8814'JUNCTION OF A BARBWIRE FENCES ON THE RIGHT, LEADING EAST AND THE MARK AH8814'ON THE RIGHT, SET IN THE TOP OF A ROUND CONCRETE MONUMENT FLUSH WITH AH8814'THE GROUND AND LEVEL WITH THE BLUFF HAMMOCK ROAD. LOCATED 39.5 FT AH8814'(12.0 M) SOUTHEAST OF THE CENTERLINE OF BLUFF HAMMOCK ROAD, 1.8 FT AH8814'(0.5 M) NORTHWEST OF THE BARBWIRE FENCES AND 1.2 FT (0.4 M) NORTHWEST AH8814'OF A CARSONITE WITNESS POST. AH8814 AH8814 STATION RECOVERY (2008) AH8814 AH8814'RECOVERY NOTE BY MORGAN AND EKLUND INC 2008 AH8814'RECOVERED IN GOOD CONDITION.

*** retrieval complete. Elapsed Time = 00:00:02

LKBC3B	Elevation:	43.12 ft	(NAVD 88)	44.32 ft	(NGVD 29)
Bench Mark 1:	KKR PC 41	47.22 ft	(NAVD 88)	48.41 ft	(NGVD 29)
Bench Mark 2:	KRR PC 26	49.82 ft	(NAVD 88)	51.02 ft	(NGVD 29)
Monitoring Well:	Monitoring Well: LKBC3B		(NAVD 88)	47.64 ft	(NGVD 29)
Concrete Pad:	LKBC3B	43.59 ft	(NAVD 88)	44.79 ft	(NGVD 29)
Ground Elevation:	LKBC3B	43.39 ft	(NAVD 88)	44.59 ft	(NGVD 29)
Length of Run:	2 54 km	To Reach LKBC3	B.		

13 mm

1 mm



Max Allowable Misclosure:

Actual Misclosure:

Actual Misclosure:

FROM THE INTERSECTION OF U.S. HIGHWAY 98 (PARROT AVE.) AND STATE HIGHWAY 70 (N. PARK ST.) IN OKEECHOBEE, GO WEST ON U.S. 98 FOR 1.5 MILES THEN TURN RIGHT AND CONTUNUE NORTHWEST ON U.S. 98 FOR 15.9 MILES TO A JUNCTION WITH MICCO BLUFF ROAD (NW 230TH AVE) AT BASINGER, THEN TURN RIGT ON MICCO BLUFF ROAD AND GO NORTH FOR 0.2 MILES, THEN TURN LEFT AND CONTINUE NORTHWESTERLY ON THE MICCO BLUFF FOR 10.3 MILES TO A DIRT ROAD ON THE LEFT WITH A SFWMD LOCKED GATE. GO THROUGH THE GATE AND CONTINUE WEST ON DIRT ROAD FOR 0.10 MILE TO DIRT TRAIL. GO NORTH ON DIRT TRAIL FOR 0.5 MILE THEN EAST +/- 450 FEET TO THE MARK. MARK IS LOCATED 55.75 FEET EAST OF PK NAIL AND DISK LB 4318 ON NORTH SIDE OF A 14 INCH OAK TREE, 7.4 FEET SOUTH OF A 12 INCH GREY MONITORING WELL PIPE FOR LKBC3B AND 93.70 FEET WEST OF A GREEN SIGN POST FOR SFWMD VEGETATION MONITORING PROJECT. MONUMENT IS FLUSH WITH THE GROUND. A MAGNET WAS SET 1 FOOT NORTH OF MONUMENT.

PBF-2		vation:	14.83 ft	(NAVD 88)	16.35 ft	(NGVD 29)			
Bench Mark 1: REFEREN		ICE 2	14.44 ft	(NAVD 88)	15.97 ft	(NGVD 29)			
Bench Mark 2:	ark 2: A 71			(NAVD 88)	18.78 ft	(NGVD 29)			
Monitoring Well:	Monitoring Well: PBF-2		17.60 ft	(NAVD 88)	19.12 ft	(NGVD 29)			
Concrete Pad:	PBF-2		14.78 ft	(NAVD 88)	16.30 ft	(NGVD 29)			
Ground Elevation: PBF-2		14.36 ft	(NAVD 88)	15.88 ft	(NGVD 29)				
Length of Run: 3.91 km			To Reach PBF-2:						
Max Allowable Misclosure	Max Allowable Misclosure:								

8 mm



FROM THE INTERSECTION OF AUSTRALIAN AVE. AND OKEECHOBEE BLVD, GO EAST ON OKEECHOBEE BLVD. FOR 0.1 MILE TO TAMARIND AVE. GO SOUTH ON TAMARIND AVE FOR +/- 400 FEET TO ACCESS ROAD ON YOUR RIGHT. TAKE RIGHT ON ACCESS ROAD AND HEAD SOUTHWEST FOR +/- 300 FEET TO A GATED PARKING LOT. MAKE RIGHT INTO THE GATED PARKING LOT AND CONTINUE NORTH WEST FOR +/- 250 FEET TO A PAVED ROAD. TURN LEFT ONTO THE PAVED ROAD AND CONTINUE SOUTHWEST FOR +/- 100 FEET TO A FENCED IN PARKING LOT. TURN RIGHT INTO THE PARKING LOT AND CONTINUE NORTHWEST FOR +/- 135 FEET TO MONUMENT ON THE RIGHT. MONUMENT IS SET IN THE SOUTHWEST CORNER OF A 3 FEET BY 3 FEET CONCRETE PAD LOCATED 10.1 FEET SOUTH OF THE CENTERLINE OF A SANITARY MANHOLE, 33.4 FEET WEST OF THE CENTER OF A CONCRETE LIGHT POST AND 49.45 FEET NORTHWEST OF THE NORTHWEST CORNER OF CATCH BASIN GRATE.

Surveyor's Report Page 5



Nick Miller, Inc. Date of Photo:August 1, 2006 View: Looking at the well facing north





Nick Miller, Inc.

Date of Photo: August 1, 2006
View: Close-up of the well showing the contractor's markings

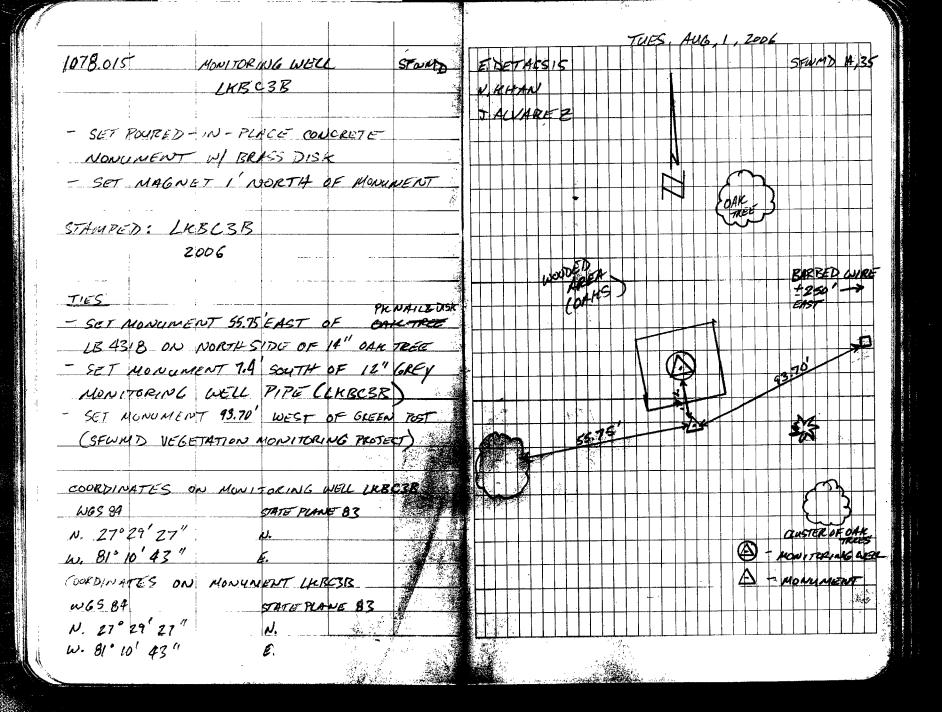


Nick Miller, Inc.

Date of Photo: August 1, 2006 View: Looking at the benchmark facing east



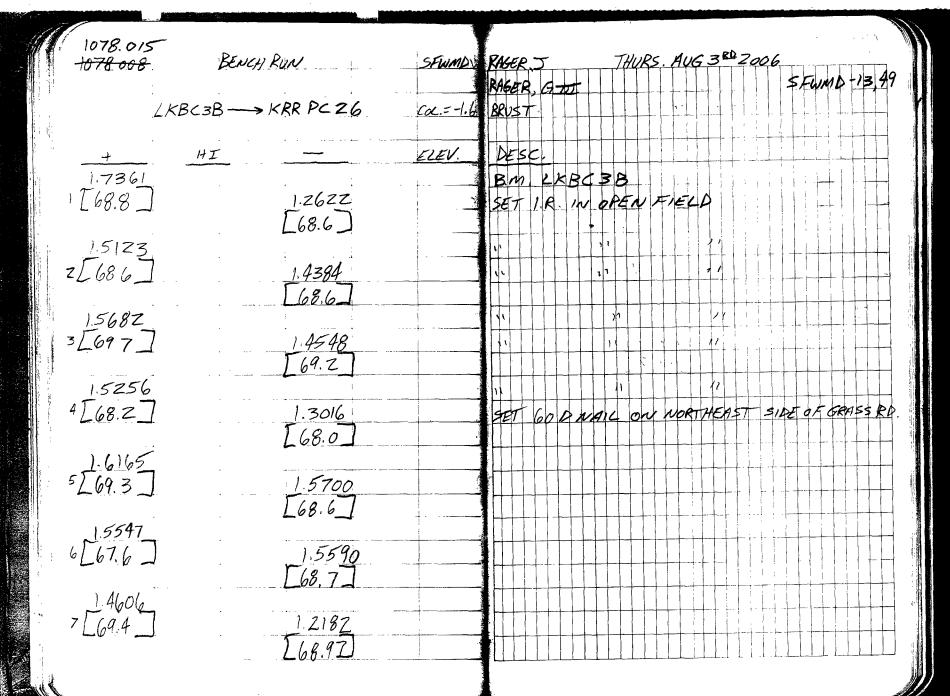
Nick Miller, Inc. Date of Photo: August 1, 2006 View: A top view of the benchmark



				,		
	,					TUES. AUG. 1, 2006
1078.015		LEVEZ	TO MON	, TORING	SRUM	E. DENOSSIS 55 aural) 14,36
		WETT	LKBC	313		v. and
	•					H. ALVARES
	•				1	
_					, c	
		H.T.	1		EL	
4.90		20.90		; 	16.00	BA CRBC3B
				•	(Assumed)	<u>▊</u> ▗▗▗▗▗▗▗▗ ▄ ▗▗▗ ▄ ▗ ▗▗▗▗▗▗▗▗▗
			. , ,	1.58	19.32	Man TORING WELL
	:	1				
-			!	4.43	16.47	CONSERENT PAD
	-	A N. Wall and Address Control			10.	
	1			4.63	16.27	GROUND
	•	11.06	•	4.67	16.21	
		20-86				
4.59		21.06		1 22 1 24-		concecte pas
		,				
•	,	1		1.74	19.32	man, top ac well
-	1	, , , , , , , , , , , , , , , , , , , ,		•		
				5.06	16.00	GÅ VESCSE
				5.06	1	
		:	<u> </u>			
	•		1		,	
			 	<u> </u>		
				1		
		4	i	i 		
, ₁₀₀ parts 1					1	
	•	·		-		
				<u> </u>		

1078.015 1078.008	BENCH	RUN	SFWMD				· • · · · · · · · · · · · · · · · · · ·		HURS	. AVC	į. 3 ^g	D 2006			- -
. -				RAGET	2,4			-				: 1	SFW.	4D-1	3, <i>4</i> ;
•	KKK KC Z6-	→ LKBC3B	coz.=-1.6	BRUS	<u> </u>										
+	HI		ELEV.								+				
1.3696 1 [45.1]	-	1/771		8.M.	K	RR	PC	26	Soun	يعن المات	et c	۔ استار	FGRY	< P	7
1243.12		1.4731 [44.9]		<i>\$41</i> (O A) NA	•		300	HWE	<i>>/ >/</i>	ve o	9/52	130 K	<u>ا</u>
1.3450				ı)		+ !		- -		2 7
z [68.8]		1.6380 [68.6]		1	-				1 - 1 -						
1.2681		L08.6 _		1			-	+		, \					1,
1.2681 3 [66.1]		17513		11						1			-		
1		[66.7]				-				,1	++ 1	1 †	+ +		
1.3220		15948	1						+++	v			++-		,,
		1.5948 [68.7]													
1.6268 5[69.6Z]				11			-		1 1	2.1					//
5 [69.62]		[68.8]		61	-		+		+	1					1'
1.6598		-								/!		·	+-+ -	+ + + +	1/
6 <u>[67.5]</u>		166 1.6557 [67.9]		(t						11			+ +	-	ر ((
) 7777	•	L67.9 J			+ -		+-		1	++		, ; ; ;		-	
7[663]	· · · · · · · · · · · · · · · · · · ·	14823		SET	I.R	. IN	OP	N)	TIEL			.			
		14823 [667]													

1078.015	BENCH RUN	SFWMD	RAGER, J THURS. ANG 3ED ZOOB RAGER, G-777 SFWMD-13,48
K.	RRPC26 -> LKBC3B(CONT.)	(OL : - il	
+	H.I	ELEV.	DESG. SET IR. IN OPEN FIELD
1.44 61 8 [69.6]	1.5321 [694]		
1.5080 9[67.7]			
	1.5818 [68.0]		
1.3818	1.6725 [64.5]		
1.5881	1.5563		1) 1) 1 1 1 1 1 1 1 1 1 1 1 1 1 1 1 1 1
148 1.4918	[165]		
12[15.8]	1.675] [17.0]		B.M. LKBC3B TOTAL DIST: 1.37389 KM.
		1 () () () () () () () () () (
<i>i</i>			



1078 015	BENCH RUN	SFWAD	RAGER, J THURS. AUG. 3RD 2006
•		-	RAKER, GTT SFWMD-13,50
Z)	KBC3B -> KRR PC Z6(cont.)	Co2. = -1,6	BRUST
	HI	ELEV.	DESC
1.680Z 8_68.3_			SET GOD NAIL ON NORTHEAST SIDE OF GRASS RD
8_68.3_	1.507Z [68.9]		
	168.91		
1.7161 9[69.1]			
9/69.1	[69.5]	·	
1.4260	L67.3 J		
10[51,5]	1 7920		B.M. KRR PCZ6
	1.2900		B.M. RKK (C26)
ř			TOTAL DIST. 1.51857 KM
			V0.07 m.m.
	e e e e e e e e e e e e e e e e e e e		
1			
	•		
.	•		

```
Identification_Information:
          Ci tati on:
                    Citation_Information:
                              Originator: Nick Miller, Inc. (comp.)
                              Originator: Stephen M. Gordon, PSM(ed.)
Publication_Date: 20060315
Publication_Time: Unknown
Title: S.F.W.M.D. Monitoring Well LKBC3B
                              Edition: 1
                              Publication_Information:
                                         Publication Place: West Palm Beach, FL
                                         Publisher: South Florida Water Management District
          Description:
                    Abstract:
                              South Florida Water Management District Monitoring Well
                              LKBC3B.
                    Purpose:
                              To determine as built dimensions relative to NAVD 88 and
                              NGVD 29 vertical datum
          Time_Period_of_Content:
                    Time_Period_Information:
                              Si ngl e_Date/Ti me:
                                         Cal endar_Date: 20060818
                    Currentness_Reference: Publication Date
          Status:
                    Progress: Complete
                    Mai ntenance_and_Update_Frequency: Unknown
          Spati al _Domai n:
                    Boundi ng_Coordi nates:
                              West_Boundi ng_Coordi nate: -081D 10M 43.0S
East_Boundi ng_Coordi nate: -081D 09M 36.0S
North_Boundi ng_Coordi nate: +27D 29M 46.0S
South_Boundi ng_Coordi nate: +27D 28M 19.0S
          Keywords:
                    Theme:
                              Theme_Keyword_Thesaurus: Tri - Service Spatial Data Standard
                              Theme_Keyword: Improvement
                              Theme_Keyword: Geodedic/Cadastral
                    PI ace:
                              Pl ace_Keyword_Thesaurus: None
                              Place_Keyword: S. F. W. M. D. Monitoring Well LKBC3B
Place_Keyword: Sec. 25, Twp. 34 S., Rge. 31 E
Place_Keyword: Okeechobee County, Florida
                              Place_Keyword_Thesaurus: Geographic Names Information System
                              Place_Keyword: Florida
                              Place_Keyword: Okeechobee County
                              Place_Keyword: Basinger NW
          Access_Constraints: None
          Use_Constraints: None
          Point_of_Contact:
                    Contact_Information:
                              Contact_Person_Pri mary:
                                         Contact_Person: Howard Ehmke
                                         Contact_Organization: South Florida Water Management
District
                              Contact_Position: Project Manager
                              Contact_Address:
                                        Address_Type: mailing and physical address
Address: 3301 Gun Club Road
City: West Palm Beach
                                         State_or_Province: Florida
                                         Postal_Code: 33406
                                         Country: USA
                              Contact_Voi ce_Tel ephone: 561-682-6672
                              Contact_Electronic_Mail_Address: hehmke@sfwmd.gov
Data_Quality_Information:
          Attribute_Accuracy:
                    Attribute_Accuracy_Report: N/A
          Logical_Consistency_Report:
Horizontal data was established using mapping grade GPS
```

Page 1

LKBC3B. met

equipment. Vertical data was established using NGS control points KKR PC 41 & KRR PC 26. Coordinates are in the Florida State Plane Coordinate System, East Zone, NAD 83/90. Elevations are in the NAVD 88 and the NGVD 29.

Completeness_Report:

Horizontal location taken at site benchmark Lat. +27D 29M 27.0S -081D 10M 43.0S N 1, 150, 257 ft E 598, 266 ft Site Benchmark. "LKBC3B" is a South Florida Water Management District (SFWMD) brass disk set in concrete. FROM THE INTERSECTION OF U.S. HIGHWAY 98 (PARROT AVE.) AND STATE HIGHWAY 70 (N. PARK ST.) IN OKEECHOBEE, GO WEST ON U.S. 98 FOR 1.5 MILÉS THEN TURN RIGHT AND CONTUNUE NORTHWEST ON U.S. 98 FOR 15.9 MILES TO A JUNCTION WITH MICCO BLUFF ROAD (NW 230TH AVE) AT BASINGER, THEN TURN RIGT ON MICCO BLUFF ROAD AND GO NORTH FOR O. 2 MILES, THEN TURN LEFT AND CONTINUE NORTHWESTERLY ON THE MICCO BLUFF FOR 10.3 MILES TO A DIRT ROAD ON THE LEFT WITH A SFWMD LOCKED GATE. THROUGH THE GATE AND CONTINUE WEST ON DIRT ROAD FOR O. 10 MILE TO DIRT TRAIL. NORTH ON DIRT TRAIL FOR 0.5 MILE THEN EAST +/- 450 FEET TO THE MARK. MARK IS LOCATED 55.75 450 FEET TO THE MARK. MARK IS LOCATED 55.75 FEET EAST OF PK NAIL AND DISK LB 4318 ON NORTH SIDE OF A 14 INCH OAK TREE, 7.4 FEET SOUTH OF A 12 INCH GREY MONITORING WELL PIPE FOR LKBC3B AND 93.70 FEET WEST OF A GREEN SIGN POST FOR SFWMD VEGETATION MONITORING PROJECT. MONUMENT IS FLUSH WITH THE GROUND. MAGNET WAS SET 1 FOOT NORTH OF MONUMENT. Benchmark Elevation is 43.12 feet (NAVD 88). Well Elevation (LKBC3B) is 46.44 feet (NAVD 88) as observed at the existing reference mark for the well which is a black mark at the top of a PVC pipe at the center of the well. Concrete Pad Elevation is 43.59 feet (NAVD 88). Ground Elevation is 43.39 feet (NAVD 88). NGVD 29 minus NAVD 88 equals 1.197 feet. The NGVD 1929 value was taken from the NGVD29. ABS file provided from the SFWMD for benchmark KRR PC 26. Vertical Control used KKR PC 41 El. 14.392 (m) (NAVD 88) EI. 14.756 (m) (NGVD 29), KKR PC 26 EI. 15.185 (m) (NAVD 88) EI. 15.550 (m) (NGVD 29). <u>(NAVD 88) Elì.</u>

Posi ti onal _Accuracy:

Horizontal_Positional_Accuracy:
Horizontal_Positional_Accuracy_Report:
The horizontal_position of Site Benchmark "LKBC3B"

The horizontal_position of Site Benchmark "LKBC3B" was established using a mapping grade GPS receiver (Trimble Pro XR in accordance with the Florida Minimum Technical Standards (Chapter 61G17-6, Florida Administrative Code)

Quanti tati ve_Hori zontal _Posi ti onal _Accuracy_Assessment:

Horizontal_Positional_Accuracy_Value: 3 to 5 meters
Horizontal_Positional_Accuracy_Explanation: The intended
positional accuracy for this survey is 3 to 5 meters more or less.

Vertical_Positional_Accuracy:

Vertical_Positional_Accuracy_Positional_Accuracy

Verti cal _Posi ti onal _Accuracy_Report:

A level line was run originating on benchmark KKR PC 41 and terminating at benchmark KRR PC 26 with an allowable error of 8mm times the square root of the

distance leveled (in kilometers).

Quantitative_Vertical_Positional_Accuracy_Assessment:
 Vertical_Positional_Accuracy_Value: 0.001 m
 Vertical_Positional_Accuracy_Explanation: NAVD 88 level

LKBC3B. met loop, 0.001 m closure in 2.54 km, max. allowed 0.013m. Li neage: Process_Step: Process_Description: The horizontal work was performed using a Trimble Pro XR GPS receiver (mapping grade). The level loop was run with a Leica DNAO3 digital level. Process_Date: 20060804 Metadata_Reference_Information: Metadata_Date: 20060818 Metadata_Contact: Contact_Information: Contact_Person_Pri mary: Contact_Person: Stephen M. Gordon Contact_Organization: Nick Miller, Inc. Contact_Position: Project Surveyor Contact_Address: Address_Type: mailing and physical address Address: 2560 RCA_Blvd., Suite 105 City: Palm Beach Gardens State_or_Province: Florida Postal_Code: 33410 Country: USA
Contact_Voi ce_Tel ephone: 561-627-5200
Contact_Facsi mi l e_Tel ephone: 561-627-0983 Contact_Electronic_Mail_Address: sgordon@nickmillerinc.com Metadata_Standard_Name: FGDC Content Standards for Digital Geospatial Metadata Metadata_Standard_Version: 2.0 Metadata_Time_Convention: Local time

Metadata_Access_Constraints: South Florida Water Management District controls access.

Metadata_Use_Constraints: Per South Florida Water Management District Metadata_Security_Information:

Metadata_Security_Handling_Description: None

Metadata_Security_Handling_Description: None Metadata_Security_Classification: Unclassified Metadata_Security_Classification_System: Structure

LKBC3B. ABS

Windows Abstra Version 2.3 -- Jan 1, 2004 Fri Aug 04 12:03:58 2006

FROM TO	START	F/B	DIST TOTAL (KM)	ELEV DIFF (MT)	-(F+B) TOTAL (MM)	MEAN DIFF FLD ELEV (MT)	I C
0324 KKR PC 41						14. 39200	
0324 KKR PC 41 0323 KRR PC 26	8030845	F	1. 20	0. 79233 *	0.00	0. 79233	1
U323 KRR PC 20			1. 20		0.00	15. 18433	
0323 KRR PC 26 0322 LKBC3B	8031000 8031130		1. 37 1. 34	-2. 04028 * 2. 04143 *	- 1. 13	-2. 04086	1
	8031130 REJECTION AND E		2.54	2.04143	-1. 15	13. 14347♀	'

PAGE 1

C - section elevation difference was rejected for cause

N. LATITUDE

ie. *43* record rejection code set to "F"

R - section elevation difference was rejected by Halperin rejection algorithm

@ - section elevation difference does not include refraction correction

section elevation difference does not include rod correction

FINSTRUMENT CODE INSTRUMENT RODS

1 243 - 331132 396 - 333 396 - 444

LEVEL LINE SECTION RUNNING TREE

0324
0323
03229

Windows Abstra Version 2.3 -- Jan 1, 2004 -- Fri Aug 04 12:03:58 2006

W. LONGI TUDE

SECTION FROM TO

FROM

T0

ERROR MESSAGES

FIELD DISTANCE VS. COMPUTED



SOUTH FLORIDA WATER MANAGEMENT DISTRICT

				Rev. 4/01				
COUNTY OKEECHOBEE	PROJECT Hyd Kissimmee Riv Wells	drology - er & Palm Beach	DESIGNA	TION LKBC3B 2006				
SECTION 25	TOWNSHIP 3	4 SOUTH	RANGE 3	31 EAST				
GEOGRAPHIC INDEX OF QUAD								
Established by Nick Miller Inc. Recovered by	NAME OF QUADRA BASINGER NW	NGLE						
SURVEYOR Stephen M. Gordon DA	ATE <u>08/01/2006</u>	FIELD BOOK	14	PAGE _ <u>35</u>				
HORIZONTAL DATUM: 1927	983 Other_	(circle	e one) Zo	ONE E or W				
STATE PLANE COORDINATES	E 598,266 ft	N 1,150,257 ft						
LATITUDE: N 27.49803°		LONGITUDE: W 81	.17861°					
VERTICAL DATUM: MSL 1929	1988 Other	(circle	EL. 43.12 ft					
VERTICAL DATUM: MSL 1929	1988 Other	(circle	e one)	EL. 44.32 ft				
CONTROL ACCURACY: HORIZON	NTAL 1 2 3	SUB-METER (circ	cle one) VE	RTICAL 1 2 3				
	DESC	CRIPTION						
To Reach:								
FROM THE INTERSECTION OF U.S. HIGHWAY 98 (PARROT AVE.) AND STATE HIGHWAY 70 (N. PARK ST.) IN OKEECHOBEE, GO WEST ON U.S. 98 FOR 1.5 MILES THEN TURN RIGHT AND CONTUNUE NORTHWEST ON U.S. 98 FOR 15.9 MILES TO A JUNCTION WITH MICCO BLUFF ROAD (NW 230 TH AVE) AT BASINGER, THEN TURN RIGT ON MICCO BLUFF ROAD AND GO NORTH FOR 0.2 MILES, THEN TURN LEFT AND CONTINUE NORTHWESTERLY ON THE MICCO BLUFF FOR 10.3 MILES TO A DIRT ROAD ON THE LEFT WITH A SFWMD LOCKED GATE. GO THROUGH THE GATE AND CONTINUE WEST ON DIRT ROAD FOR 0.10 MILE TO DIRT TRAIL. GO NORTH ON DIRT TRAIL FOR 0.5 MILE THEN EAST +/- 450 FEET TO THE MARK. MARK IS LOCATED 55.75 FEET EAST OF PK NAIL AND DISK LB 4318 ON NORTH SIDE OF A 14 INCH OAK TREE, 7.4 FEET SOUTH OF A 12 INCH GREY MONITORING WELL PIPE FOR LKBC3B AND 93.70 FEET WEST OF A GREEN SIGN POST FOR SFWMD VEGETATION MONITORING PROJECT. MONUMENT IS FLUSH WITH THE GROUND. A MAGNET WAS SET 1 FOOT NORTH OF								

Benchmarks Used: KRR PC 26 & KKR PC 41


Notable Land marks:

MONUMENT.



SOUTH FLORIDA WATER MANAGEMENT DISTRICT

Rev. 4/01



DATASHEETS Page 1 of 2

The NGS Data Sheet

See file dsdata.txt for more information about the datasheet.

```
PROGRAM = datasheet95, VERSION = 8.7
       National Geodetic Survey, Retrieval Date = JULY 22, 2015
DF8405 DESIGNATION - KRR PC 26
DF8405 PID - DF8405
DF8405 STATE/COUNTY- FL/OKEECHOBEE
DF8405 COUNTRY - US
DF8405 USGS QUAD - BASINGER NW (1972)
DF8405
DF8405
                              *CURRENT SURVEY CONTROL
DF8405
DF8405* NAD 83(1986) POSITION- 27 29 46. (N) 081 10 02. (W)
DF8405* NAVD 88 ORTHO HEIGHT - 15.186 (meters) 49.82 (feet) ADJUSTED
DF8405
DF8405 GEOID HEIGHT -
                                -26.15 (meters)
                                                                    GEOID12B
                                15.163 (meters)
DF8405 DYNAMIC HEIGHT -
                                                     49.75 (feet) COMP
DF8405 DYNAMIC HEIGHT - 15.163 (meter DF8405 MODELED GRAVITY - 979,139.5 (mgal)
                                                                    NAVD 88
DF8405
DF8405 VERT ORDER - SECOND
                                  CLASS I
DF8405
DF8405. The horizontal coordinates were scaled from a topographic map and have
DF8405.an estimated accuracy of \pm 6 seconds.
DF8405. The orthometric height was determined by differential leveling and
DF8405.adjusted by the NATIONAL GEODETIC SURVEY
DF8405.in May 2004.
DF8405
DF8405. The dynamic height is computed by dividing the NAVD 88
DF8405.geopotential number by the normal gravity value computed on the
DF8405.Geodetic Reference System of 1980 (GRS 80) ellipsoid at 45
DF8405.degrees latitude (g = 980.6199 \text{ gals.}).
DF8405. The modeled gravity was interpolated from observed gravity values.
DF8405
DF8405;
DF8405; North
DF8405;SPC FL E - 350,390.
                          North
                                      East
                                                Units Estimated Accuracy
                                     183,480.
                                              MT (+/-180 \text{ meters Scaled})
DF8405
                               SUPERSEDED SURVEY CONTROL
DF8405
DF8405
DF8405.No superseded survey control is available for this station.
DF8405 U.S. NATIONAL GRID SPATIAL ADDRESS: 17RML834413(NAD 83)
DF8405
DF8405 MARKER: DD = SURVEY DISK
DF8405 SETTING: 7 = SET IN TOP OF CONCRETE MONUMENT
DF8405 STAMPING: KRR PC 26 1997 JAX DIST
DF8405 MARK LOGO: USE
DF8405 PROJECTION: FLUSH
DF8405 MAGNETIC: M = MARKER EQUIPPED WITH BAR MAGNET
DF8405 STABILITY: C = MAY HOLD, BUT OF TYPE COMMONLY SUBJECT TO
DF8405+STABILITY: SURFACE MOTION
DF8405 SATELLITE: THE SITE LOCATION WAS REPORTED AS SUITABLE FOR
DF8405+SATELLITE: SATELLITE OBSERVATIONS - October 06, 2001
DF8405
DF8405 HISTORY
                   - Date
                              Condition
                                              Report By
DF8405 HISTORY - 1997 MONUMENTED
DF8405 HISTORY - 20011006 GOOD
                                               FLDEP
```

DF8405

DF8405 STATION DESCRIPTION

DF8405

DF8405'DESCRIBED BY FL DEPT OF ENV PRO 2001 (JLM)

DF8405'THE MARK IS ABOUT 29.7 MI NORTHWEST OF OKEECHOBEE, 11.9 MI NORTHWEST DF8405'OF BASINGER, IN

DF8405'SECTION 30, TOWNSHIP 34 SOUTH, RANGE 32 EAST.

DF8405'

DF8405'TO REACH THE MARK FROM THE INTERSECTION OF U.S. HIGHWAY 441 (PARROTT DF8405'STREET) AND U.S.

DF8405'HIGHWAY 98 (STATE HIGHWAY 70, PARK STREET) IN OKEECHOBEE, GO WEST ON DF8405'U.S. HIGHWAY 98

DF8405'(STATE HIGHWAY 70, PARK STREET) FOR 1.15 MI TO THE JUNCTION OF U.S.

DF8405'HIGHWAY 98 NORTH ON

DF8405'THE RIGHT, TURN RIGHT ON U.S. HIGHWAY 98 AND GO NORTHWESTERLY FOR 0.65 DF8405'MI TO THE

DF8405'RAILROAD TRACKS, CONTINUE NORTHWESTERLY ON U.S. HIGHWAY 98 FOR 11.9 MI DF8405'TO THE JUNCTION

DF8405'OF COUNTY ROAD 68 EAST ON THE RIGHT, CONTINUE NORTHWESTERLY ON U.S.

DF8405'HIGHWAY 98 FOR

DF8405'1.85 MI TO THE JUNCTION OF NORTHWEST 176TH AVENUE (COUNTY ROAD 700-A) DF8405'ON THE RIGHT,

DF8405'CONTINUE NORTHWESTERLY ON U.S. HIGHWAY 98 FOR 1.7 MI TO THE JUNCTION DF8405'OF NORTHWEST

DF8405'203RD AVENUE (MICCO BLUFF ROAD) ON THE RIGHT, TURN RIGHT ON NORTHWEST DF8405'203RD AVENUE

DF8405'(MICCO BLUFF ROAD) AND GO NORTH-NORTHWESTERLY FOR 0.2 MI TO THE

DF8405'JUNCTION OF NORTHWEST

DF8405'160TH DRIVE (MICCO BLUFF ROAD, COUNTY ROAD 68), TURN LEFT ON NORTHWEST DF8405'160TH DRIVE

DF8405' (MICCO BLUFF ROAD, COUNTY ROAD 68) AND GO WEST-NORTHWESTERLY FOR 6.15 DF8405'MI TO THE END OF

DF8405'THE PAVED ROAD AND THE JUNCTION OF A DIRT ROAD LEADING NORTHWEST AND DF8405'THE BEGINNING OF

DF8405'NORTHWEST 285TH DRIVE (A DIRT ROAD LEADING NORTHWESTERLY), BEAR RIGHT DF8405'ON NORTHWEST

DF8405'285TH DRIVE AND GO NORTHWESTERLY FOR 2.8 MI TO A EAST-WEST FENCELINE DF8405'0PENING AND THE

DF8405'JUNCTION OF A DIRT ROAD ON THE LEFT LEADING WEST, PASSING THROUGH THE DF8405'OPENING

DF8405'CONTINUE NORTHWEST ON THE DIRT ROAD (NORTHWEST 285TH DRIVE) FOR 0.7 MI DF8405'TO AN

DF8405'EAST-WEST FENCELINE OPENING WITH ONE 25.0 FT CONCRETE POLE ON BOTH DF8405'SIDES OF THE ROAD,

DF8405'CONTINUE NORTHWEST ON THE DIRT ROAD FOR 0.7 MI TO INTERSECTION OF AN DF8405'EAST-WEST DIRT

DF8405'ROAD, CONTINUE NORTHWEST ON THE DIRT ROAD FOR 1.3 MI TO THE MARK ON DF8405'THE LEFT, SET IN THE

DF8405'TOP OF A ROUND CONCRETE MONUMENT FLUSH WITH THE GROUND AND LEVEL WITH DF8405'THE ROAD.

DF8405'

DF8405'LOCATED 99.2 FT EAST OF AND ACROSS THE ROAD FROM THE APPROXIMATE DF8405'CENTERLINE OF A ROAD

DF8405'LEADING NORTHWEST AND A STEEL GATE, 28.5 FT NORTHEAST OF THE DF8405'APPROXIMATE CENTERLINE

DF8405'OF THE ROAD, 27.0 FT SOUTHEAST OF A BARBWIRE GATE, 1.0 FT SOUTHWEST OF DF8405'THE BARBWIRE

DF8405'FENCE AND A FENCELINE POST WITH A WITNESS POST AND 0.9 FT SOUTH OF A DF8405'CARSONITE WITNESS

DF8405'POST.

DF8405'

DF8405'NOTE AUTHORIZED PERSONNEL ONLY BEYOND THIS POINT.

DF8405'

*** retrieval complete. Elapsed Time = 00:00:02 DATASHEETS Page 1 of 3

The NGS Data Sheet

See file dsdata.txt for more information about the datasheet.

```
PROGRAM = datasheet95, VERSION = 8.7
  National Geodetic Survey, Retrieval Date = JULY 22, 2015
DF8360 DESIGNATION - KKR PC 41
DF8360 PID - DF8360
DF8360 STATE/COUNTY- FL/OKEECHOBEE
DF8360 COUNTRY - US
DF8360 USGS QUAD - BASINGER NW (1972)
DF8360
DF8360
                              *CURRENT SURVEY CONTROL
DF8360
DF8360* NAD 83(1986) POSITION- 27 29 19. (N) 081 09 36. (W)
DF8360* NAVD 88 ORTHO HEIGHT - 14.392 (meters) 47.22 (feet) ADJUSTED
DF8360
DF8360 GEOID HEIGHT -
                                -26.14 (meters)
                                                                   GEOID12B
                                14.370 (meters)
DF8360 DYNAMIC HEIGHT -
                                                     47.15 (feet) COMP
DF8360 DYNAMIC HEIGHT - 14.370 (meter DF8360 MODELED GRAVITY - 979,138.9 (mgal)
                                                                   NAVD 88
DF8360
DF8360 VERT ORDER - SECOND
                                  CLASS I
DF8360
DF8360. The horizontal coordinates were scaled from a topographic map and have
DF8360.an estimated accuracy of \pm 6 seconds.
DF8360.
DF8360. The orthometric height was determined by differential leveling and
DF8360.adjusted by the NATIONAL GEODETIC SURVEY
DF8360.in May 2004.
DF8360
DF8360. The dynamic height is computed by dividing the NAVD 88
DF8360.geopotential number by the normal gravity value computed on the
DF8360.Geodetic Reference System of 1980 (GRS 80) ellipsoid at 45
DF8360.degrees latitude (g = 980.6199 \text{ gals.}).
DF8360. The modeled gravity was interpolated from observed gravity values.
DF8360
DF8360; North DF8360; SPC FL E - 349,550.
                                     East
                                               Units Estimated Accuracy
                                     184,190.
                                              MT (+/-180 \text{ meters Scaled})
DF8360
                               SUPERSEDED SURVEY CONTROL
DF8360
DF8360
DF8360.No superseded survey control is available for this station.
DF8360 U.S. NATIONAL GRID SPATIAL ADDRESS: 17RML841405 (NAD 83)
DF8360
DF8360 MARKER: DD = SURVEY DISK
DF8360 SETTING: 7 = SET IN TOP OF CONCRETE MONUMENT
DF8360 STAMPING: KKR PC 41 1998 JAX DIST
DF8360 MARK LOGO: USE
DF8360 PROJECTION: FLUSH
DF8360 MAGNETIC: M = MARKER EQUIPPED WITH BAR MAGNET
DF8360 STABILITY: C = MAY HOLD, BUT OF TYPE COMMONLY SUBJECT TO
DF8360+STABILITY: SURFACE MOTION
DF8360 SATELLITE: THE SITE LOCATION WAS REPORTED AS SUITABLE FOR
DF8360+SATELLITE: SATELLITE OBSERVATIONS - October 06, 2001
DF8360
DF8360 HISTORY
                   - Date
                              Condition
                                              Report By
DF8360 HISTORY - 1998 MONUMENTED
DF8360 HISTORY - 20011006 GOOD
                                              FLDEP
```

DF8360

DF8360 STATION DESCRIPTION

DF8360

- DF8360'DESCRIBED BY FL DEPT OF ENV PRO 2001 (JLM)
- DF8360'THE MARK IS ABOUT 29.0 MI NORTHWEST OF OKEECHOBEE, 11.2 MI NORTHWEST DF8360'OF BASINGER, IN
- DF8360'SECTION 30, TOWNSHIP 34 SOUTH, RANGE 32 EAST.

DF8360'

- DF8360'TO REACH THE MARK FROM THE INTERSECTION OF U.S. HIGHWAY 441 (PARROTT DF8360'STREET) AND U.S.
- DF8360'HIGHWAY 98 (STATE HIGHWAY 70, PARK STREET) IN OKEECHOBEE, GO WEST ON DF8360'U.S. HIGHWAY 98
- DF8360'(STATE HIGHWAY 70, PARK STREET) FOR 1.15 MI TO THE JUNCTION OF U.S.
- DF8360'HIGHWAY 98 NORTH ON
- DF8360'THE RIGHT, TURN RIGHT ON U.S. HIGHWAY 98 AND GO NORTHWESTERLY FOR 0.65 DF8360'MI TO THE
- DF8360'RAILROAD TRACKS, CONTINUE NORTHWESTERLY ON U.S. HIGHWAY 98 FOR 11.9 MI DF8360'TO THE JUNCTION
- DF8360'OF COUNTY ROAD 68 EAST ON THE RIGHT, CONTINUE NORTHWESTERLY ON U.S.
- DF8360'HIGHWAY 98 FOR
- DF8360'1.85 MI TO THE JUNCTION OF NORTHWEST 176TH AVENUE (COUNTY ROAD 700-A) DF8360'ON THE RIGHT,
- DF8360'CONTINUE NORTHWESTERLY ON U.S. HIGHWAY 98 FOR 1.7 MI TO THE JUNCTION DF8360'OF NORTHWEST
- DF8360'203RD AVENUE (MICCO BLUFF ROAD) ON THE RIGHT, TURN RIGHT ON NORTHWEST DF8360'203RD AVENUE
- DF8360'(MICCO BLUFF ROAD) AND GO NORTH-NORTHWESTERLY FOR 0.2 MI TO THE
- DF8360'JUNCTION OF NORTHWEST
- DF8360'160TH DRIVE (MICCO BLUFF ROAD, COUNTY ROAD 68), TURN LEFT ON NORTHWEST DF8360'160TH DRIVE
- DF8360'(MICCO BLUFF ROAD, COUNTY ROAD 68) AND GO WEST-NORTHWESTERLY FOR 6.15 DF8360'MI TO THE END OF
- DF8360'THE PAVED ROAD AND THE JUNCTION OF A DIRT ROAD LEADING NORTHWEST AND DF8360'THE BEGINNING OF
- DF8360'NORTHWEST 285TH DRIVE (A DIRT ROAD LEADING NORTHWESTERLY), BEAR RIGHT DF8360'ON NORTHWEST
- DF8360'285TH DRIVE AND GO NORTHWESTERLY FOR 2.8 MI TO AN EAST-WEST FENCELINE DF8360'OPENING AND THE
- DF8360'JUNCTION OF A DIRT ROAD ON THE LEFT LEADING WEST, PASSING THROUGH THE DF8360'OPENING
- DF8360'CONTINUE NORTHWEST ON THE DIRT ROAD (NORTHWEST 285TH DRIVE) FOR 0.7 MI DF8360'TO AN
- DF8360'EAST-WEST FENCELINE OPENING WITH ONE 25.0 FT CONCRETE POLE ON BOTH DF8360'SIDES OF THE ROAD,
- DF8360'CONTINUE NORTHWEST ON THE DIRT ROAD FOR 0.7 MI TO INTERSECTION OF AN DF8360'EAST-WEST DIRT
- DF8360'ROAD, CONTINUE NORTHWEST ON THE DIRT ROAD FOR 0.6 MI TO THE MARK ON DF8360'THE LEFT, SET IN
- DF8360'SIDE OF A 10-INCH PVC PIPE FLUSH WITH THE GROUND AND LEVEL WITH THE DF8360'ROAD.
- DF8360'
- DF8360'LOCATED 130.0 FT SOUTH OF AND ACROSS THE ROAD FROM THE APPROXIMATE DF8360'CENTERLINE OF A
- DF8360'ROAD AND A STEEL GATE, 18.7 FT WEST-SOUTHWEST OF THE APPROXIMATE
- DF8360'CENTERLINE OF THE
- DF8360'ROAD AND 1.6 FT EAST-NORTHEAST OF A HOGWIRE FENCE AND A CUT-OFF POWER DF8360'POLE WITH A C.O.E.
- DF8360' WITNESS SIGN.
- DF8360'
- DF8360'NOTE A MAGNET WAS IMBEDDED IN THE GROUND ON THE SOUTH SIDE OF THE DF8360'MONUMENT.
- DF8360'
- DF8360'NOTE AUTHORIZED PERSONNEL ONLY BEYOND THIS POINT.
- DF8360'

*** retrieval complete. Elapsed Time = 00:00:02

PBF-2



Nick Miller, Inc.
Date of Photo:August 7, 2006
View: Looking at the well facing north

PBF-2



Nick Miller, Inc.

Date of Photo: August 7, 2006

View: Close-up of the well showing the contractor's markings

PBF-2



Nick Miller, Inc. Date of Photo: August 7, 2006 View: A top view of the benchmark

JSZULGINSKI SET MONUMENT J. CAMPBELL Sturns 1078-015 R. WEKOAA SET MONUMENT IN SOUTHWEST CORNER OF 3'x 3' CONFRETE PAD THAT WELL 21.22 en. THE MONUMENT IS 1015 10.1' SOUTH OF THE CENTER OF A SANITARY MANHOLE, 33.4' WEST OF THE CENTER OF A CONCRETE LIGHT BUT, 49.45' NE OF DEPT. OF THE NW CORNER OF THE CATCH BASIN PARKING LOT GRATE LAT: 28042117" LONG 0800 03148" ÷ 1

1078.015 Reference 2 = A71 Even +		B.	ENCH	RUN			
+ H.I. — ELEV 1.9887 68.06 1.2444 68.79 1.4253 2.69.65 69.84 1.6864 3.68.97 1.6499 1.55.30 1.7549 5.6.02 1.7549 5.6.02 1.7042 65.36 1.7042 65.36 1.7042 69.47 1.4553 69.47 1.8032 9.69.40 1.8735 1.9058 1.14541	1078.015						SEWMD
+ H.L. — ELEV 1.9887 68.06 1.2444 68.79 1.4253 2.69.65 1.6864 1.69.84 1.69.3 1.69.97 1.6499 1.55.30 1.7549 1.7549 1.7549 1.7549 1.7549 1.7549 1.7549 1.7549 1.7549 1.7549 1.7549 1.7549 1.7549 1.7549 1.8421 65.36 1.7643 1.7643 1.7544 1.7553 69.47 1.4553 1.8932 9.69.47 1.8735 1.9958	1	REFER	ENCE	2 7 /	171		
1.9887 68.06 1.2444 68.79 1.4253 2.69.65 1.2566 69.84 1.69.3 68.97 1.6499 1.6764 55.30 1.7549 1.8421 65.36 1.7042 66.81 1.3641 63.53 1.2837 4.69.47 1.4552 69.49 1.8735 1.9878 1.18735 1.9878 1.18741	77						
68.06	+	H.L.				ELEV.	
1.4253							
1.4253	68.06			1.2444			
2 69.65				68.79			<u> </u>
1.6864	1.4253						
1.6864	2 69.65						
1.69/3 68.97 1.6499 1.6764 55.30 1.6764 56.02 1.7549 56.728 1.8421 65.36 1.7042 1.7506 66.46 1.3644 63.53 1.2837 69.47 1.4552 68.99 1.8032 9.69.40 1.8735 69.69 1.6386 1.4541 1.4541				69.84			
1.6499	1.6864						
1.6499 4 55.30 1.6764 55.30 1.7549 1.8421 65.36 1.7042 66.81 1.364 63.53 1.2837 8 69.47 1.8032 9 69.40 1.8735 69.69 1.6386 1.4541	3 68.08			1.6913	_		
1.6764 5.5.30 1.7549 1.8421 6.5.36 1.7042 1.6788 1.4546 1.3641 6.3.53 1.2837 8.69.47 1.4552 6.9.49 1.8032 9.69.40 1.8735 6.9.69 1.6386 1.4541				68.97			
1.7549 5 67.28 1.8421 65.36 1.7042 1.7506 66.81 1.3641 63.53 1.2837 8 69.47 1.4552 68.99 1.8032 9 69.40 1.8735 69.69 1.6381	1.6499						
1.7549 5 67.28 1.8421 65.36 1.7042 1.7506 66.81 1.3641 63.53 1.2837 8 69.47 1.4552 68.99 1.8032 9 69.40 1.8735 69.69 1.6381	1 55.30				R.		
1.7042 1.7506 1.6788 1.3641 1.3641 63.53 1.2837 8 69.47 1.4552 68.99 1.8032 9 69.40 1.8735 69.69 1.16386 1.4541				56.02			·
1.7642 1.7506 1.6788 1.3641 1.3641 63.53 1.2837 869.47 1.4552 68.99 1.8032 1.8735 69.49 1.6386 1.4541	7549 الم						
1.7642 1.7506 1.6788 1.3641 63.53 1.2837 8 69.47 1.4552 68.99 1.8032 9 69.40 1.8735 69.69 1.6386 1.4541	5 67.28				3		. ,
1.7506 66.46 1.364 69.47 1.4552 68.99 1.8032 9 69.40 1.8735 69.69 1.6386 1.4541				65.36			
1.6788 64.67 69.47 1.4552 68.99 1.8032 9 69.40 1.8735 69.69 1.6386 1.4541	1.7042			ļ			
1.6788 64.67 1.2837 869.47 1.4552 68.99 1.8032 9 69.40 1.8735 69.69 1.6386 1.4541	6621			1.7506			!
1.364 63.53 1.2837 8 69.47 1.4552 68.99 1.8032 9 69.40 1.8735 69.69 1.638 1.4541			, .	66.46	<u> </u>	,	<u> </u>
1.2837 8 69.47 1.4552 68.99 1.8032 9 69.40 1.8735 69.69	1.6788			<u> </u>	1. 4) 1. 4)	<u> </u>	
1.2837 8 69.47 1.4552 68.99 1.8032 9 69.40 1.8735 69.69	64.51			1.3641	1		ļ
1.8032 9 69.40 1.8735 69.69 1.638 1.4541				63.53	}		<u> </u>
1.8032 9 69,40 1.8735 69.69 1.6386 1.4541	1.2837						
1.8032 9 69.40 1.8735 69.69 10 69.58 1.4541	8 69:47			1.4550			
1.8735 69.69 1.6386 10 69.58		_		68.99			
1.6386	1.8032						
1.6386	9 69.40						١ ـــــــ
10 69.58				69.69	<u></u>		
10) 69.58				1	- -		,
and the state of t	10) 69.58			1.4541	*		
				69.61	1 was -	<u>. </u>	L

	J. Szucewski J. Campbeck	MON. AUG. 7,2006	
	J CAMPBELL		Stumb 15, 3
	R Beust		
	Desc		+++++++++++++++++++++++++++++++++++++++
			
	600 MAIL SE	T ON EAST SIDE OF FL. FA	STCOAST RAILWAY
İ			1
l			
		╎╎╎╎╎╎╎╎╎ ┼┼┼	
			
ţ			
1		<u>,,,,,,,,,,,,,,,,,,,,,,,,,,,,,,,,,,,,,</u>	
-			The solution
į			
	 		
		 	
	$\frac{1}{1}$		
	┡╋╫┼╫┼┼┼┼┼┼	╎╏╏╏┩╏╏╏╏╏	
,	+ h + + + + + + + + + + + + + + + + +	┆┧╎┫╃╎╎╎┞┞ ┼┼┼ ┆ ╁┼╎┼┼┼┤	++++++
			+++++
1		╁┼┼╏╁┼┼┼┼┼┼┼┼┼┼┼┼┼┼	

	BEN	CH RUN		J. Szwewsk		MON, AUG.	7, 2006		
1078.015	1 1 1 1 1 1 1 1 1 1 1 1 1 1 1 1 1 1 1		Stumb	J. CAMPBE	44		++++++	Stamo	1274
1010.013	REFER	CANCE 2 -> ATI (CO	ONT.	P. BRUST					
+	H.1.	- EU	EU.	DESC					
1.3563							+		+++++
1.3563		1.1451			111				
		62.77		60D MAV	SETG	N E. SNO	OF FL.	FASTCOAS	TKAKR
12157							 		+++++
1,2157 2 69.71		1.7475							
101.71		69.50				1111111		+	
1.3004				.				 	
13 69.45		1.4991						 	
1.73		69.71					11111		
1/115			-			_			
14 69.30		1.4612						 	
69.30		68.95							
1 1/2/							44444		
1.1536		1.2515			753				
15 69.33		69.34		38		1 = 41			
		-01.013							
1.7976		1.1857							
68.75		69.18				1	111		2
		67.78				**************************************			
1.0420		1.1298							
n [68.31]	 	68.41							
		108.91							
1.5040									
35.39		1.7151		AZ	+++++				
		30.75		 	++++				
				1 1 1 1 1 1 1 1 1 1 1 1 1 1 1 1 1 1 1 1	-}-}-}-	TOTAL	Not - 3	35678 K	
					+++++			12.28 mm	
						1			
				5 3		++++++	DIFFERENCE	2- 0.7 m	7
<u> </u>						++++++	$\frac{1}{1} + \frac{1}{1} + \frac{1}$	+++++	++++
						A STATE OF THE STA			

			BENK	HK	PUN			
	1078.015			•				Saund
		A71	->	PBF	2			
1	<u>+</u>	<u> </u>	1,				ELEU.	
نے	18276							
1	38.38_				1.7756			
					38.37			<u>, , , , , , , , , , , , , , , , , , , </u>
, .	1.6878							
2	67.47				0.554	14		
					67.32			
	2.7006							
3	67.58				2.1716			
					67.85			
en de	1.0814							
4	67.74				2.2612			-
	-		 		68.47			
	0.8237	·						
5	67.63				2.4535			
					69.23			
	0.9134							
b	68.52				1.0404	<u></u>		
					69.61	<u> </u>		100
	1.5760		7		1.9749			Ar Ar
	38.92			·	T	, S _k ,		<u></u>
7) P. C.	1 0100				37.63			,
9	1.8182				1.6669			
v T.	67.10/				69.19		 	
	177119			4	67.17			
اه	1,7249 69.64				1.4933	<u> </u>		
	67.67				69.50			
E. 1	ו פעז				_07.50			
10	69.23			·	1 3724			
	61.42		- -		69.87	, 5-		
			in the same of the		1011	7.,1	<u> </u>	L

A TOTAL CONTRACTOR

Ī	وم	Sz	·U	LH	٤	22	K	1						1	10	Ν	ė	J	12	26	• 	7	>	20	2	6																	
J	1.	C		n	ø.	B	EL	-		1	1	1			-	- [1		1				-					5,	50	1	7	5		15		_		
4	2	R	2,	5					1														1.					1		1	!	!	† -	i							-		
								1	1	1	1																T	1	T		1			Γ				T					
	1)	E	9				.		1		-		1	1		Ì							T		T	T	T	T	1	Ī	1	1											
					1	1	1		1													T	T			T		T	1		-					T							
	T				1			1	1	1	1	1	7	1							Γ	T	1	T			T	1		1	 	-			-	T			r			,	į
7	16	,		10		,	1	4	_	+		3	1	1	C			,,			 	=	1	1	-	4	6		-	D	ـــــــــــــــــــــــــــــــــــــ	-	<u> </u>		 		-		-		-	-	
			-		7		-	ه د		7	1	1		1		٦	٠.			Ī			T						1						-	-		-		سر	-	_	ļ
	T			1	\dagger	+	+	\dagger	\dagger	\dagger	1	+	+	1	1	1			-	l	-			T	\vdash	\vdash	\dagger	╁	+	\vdash	- 	\vdash	-	-		-	-	-	-		•	-	
+	1	7		+	+	+	\dagger	\dagger	\dagger	\dagger	1	-	1	1	+	1	-	_	-		\vdash	\vdash	\dagger	-	-	\vdash	7	+	\vdash	1	-	-	-	H	-	-	-	-	-			_	
+	t			+	+	\dagger	\dagger	\dagger	+	+	\dagger	1	+	+	+	-	-	-	-	-	-	-	\vdash	\vdash	-	+	+	\vdash	t	-	-	-	-	-		-	-	-					
+	+	H	-	\dashv	+	+	+	+	+	+	+	+	+	+	+	-	-		-	-	-	-	+	\vdash	-	-	+	+	H	H	-	L	-	-	-	\vdash	-	-		· •	-	_	
+	11	H		+	+	+	+	+	+	+	+	+.	1	1	1	-	`,	_		\vdash	-	-	-	-	-	-	1	\vdash	+	\vdash	-	-	_	-	<u> </u>	_	-		-			•	
+	-		1	+	+	+	+	+	+	\dagger	+	+	+	+	-			' '	-	-	-	-	\vdash	-	-		-	-	\vdash	\vdash	-	-		-	_	_	-	-		Н			
+	+	H	+	+	+	+	+	+	+	+	+	+	+	+	+	+	1	_	-	-	-	-	-	-	-	-	+	-	-	H	-		-	_	-	-	-	-	-			1	
+	11	H	+	+	+	+	+	+	+	+	+	1	"	+	+	+	+			•	-	-	H	-	-	1	-	H	H	H	-		-	_	_	_	_	_				-	
+	+	H	-	+	+	+	+	+	+	+	+	+	+	+	+	+	+	-			_	-	H	-	-	L	H	H	H	-	_	_		_		_	L	_			4	4	
+	╀	H	+	+	+	+	+	+	+	+	+	+	+	+	+	+	4	-			-	-	-	L	L	_	L	\vdash	-	-	_			_	_	_	-			Ĥ	-	4	
+	-		+	+	+	\downarrow	+	+	+	+	+		,	+	+	4	4	4	_			_	_	L	_	1	-	-	L	-	_		_								4		
+	\perp	H	4	1	+	1	1	1	\downarrow	1	+	+	1	\downarrow	4	4	4	4	÷			L	L	L	Ľ	Ļ.	L	_	_	_	_										_	_	
1	1		-	1	1	1	-	\downarrow	\downarrow	1	1	1	1	\downarrow	4	1	4	_				_	L	_		_		L		L							L					_	
4	-		4	\downarrow	1	1	1	1	\downarrow	\downarrow	1	4	\downarrow	1	4	4	-	-				<u> </u>	L		_	_	L	L	L	_											4		٠.:
1	þe	2	2	4	'n	1	1	1	4	4	L	1	1	\$	4	扌	1	4	24	,		Ł	ŽA	S	1		5,	۵	E		G _I	\subseteq	4	26	2	É	4	Š	2	2		4	
	L		4	1	1	1	1	\perp	\perp	\perp	1	1	1	1	1	1	_	_				_	L				L	L	L														
P	ŀ	14		M	4	41	4	\perp	5		扣	1	1	k	24		1	4		15	7		L	ع	,	Z	E	2_		Ø	f		4	4	A		6	ث	A	21	1	ja.	19 19
_			\downarrow	1	1	1	\perp		L	\perp	\perp	1		1	1	1				·								L															
					\downarrow			L			1				1	1																											
,					floor																																						
1																			1	1																			1	•			
				T	Ī	T		T		T	T	T	T	T	T		1		7	1																				1	1		
							T			T	T	T	1	T	7		1	1	1	1												7				1		1	1	1	1		
1	1		1	T	T	T	T			1		1	T	1	1	1	1	1	1	7												7		1	7	7		1	7	1	7	7	
1			1	†	T	\dagger	T	T	T	1	1	1	T	†	†	†	†	7	1	+	-		_									7	1	7	-	1		1	+	7	+	-	
		<u> </u>	+	+		-		1		1	1	1	_1 _	_L		4	-	_ 1		_ 1			1 1	- 1	1						_ 1	_1	_ 1	_ 1		1	l	- 1	- 1	- 1	- 1	- 1	
3								Γ		T	T	T								1															٦					1	1		

	Ве	WCH.	RUN			
1078.015	Di	1 7	1362	(cont))	SFWMD
	H.I.				ELEV-	
1.9224						
11 68.40	:		1.6502			
			68.64	L		
1.8896						
12 55.66			2.245		ļ	
			50.79			
1.4802						
13 19.10		ļ	1.8472	1 2	-	-
			21.79			
1.5643		-	1 22113	,	 	
14 10.00		 	1.3343	1	+	· ;
		-	10.07	-		
7.		 				
		-	1			
		1				
		:				
					3 2 2 3	
						
				1		
				 	<u> </u>	
		-				_
			_	-		
			-	-		+
			-	-		
		-	-	-	_	
		-	-	-		
			_	+		

Market and the second s

J. Szulfuski	MON. AUG. 7,2	006
J. Szuruski J. Campery R. Brust		S4400 156
		11 13 13 6
THE PROPERTY OF THE PROPERTY O		
	- 	+++++++++
Desc-	+++++++++++++++++++++++++++++++++++++++	
		
	 	
DH WAIL SET	ON E SIDE OF CLA	PERE AVE.
DH NAVICATION	V DAW PARKING	
	+++++++	+++++++++++++++++++++++++++++++++++++++
		}
		
		
PBF2		
	TOTAL DIST.	= 1.55818 KM
		7 11 1 11 11 11 11 11 11 11 11 11 11 11
	 	
╁╅╁╃╅╂╂┼┼┼┼┼	 	
┠ ┨┋╏ ┼┼┼┼┼	\\\\\\\\\\\\\\\\\\\\\\\\\\\\\\\\\\\\\	
++++++++++++++++++++++++++++++++++++	 	•
╏╂╂╀┧╂╁╂╂┨╬╂╂┼		
 	 	444444444444
	 	+
} 	╎╎╎╎╏╏╏╏╏	+++++++++++++++++++++++++++++++++++++++
┠╂╂┼┼┼┼┼┼┼┼┼┼	┤╂┩╎╏┩╋╏╏┩┪┡ ┼	++++++++++++++
┞╂╉╂┩╂ ┼ ╏╏ ┼┼┼┼	┼┼┼┼┼┼┼┼┼┼┼┼	+++++++++++
+ + + + + + + + + + + + + + + + + + +	+++++++++++++	
	 	444444444444444444444444444444444444444

		BENCH	RUN			
1078.015						S+NMD
	PBF-2	7	771			
*						
+	Heli				ELEV	
1.4803						
1 24.31			1.4464		-	<u> </u>
			24.32			
1.4034					ļ	
2 67.90			1.3179	1	 	
			168.21	!	-	
1.6983 +-6982				<u> </u>		-
3 50.92			1.6756	7	 	
50.61 50.92	ļ	<u> </u>	51.26	 		
1.2103		 	ļ	 	-	
4 68.34	ļ	<u> </u>	1.8850		-	-
	1	 	68.37	<u> </u>	-	
1.4364				-	-	
5 67.95	 	 	1.6780		+	
	 	-	68,20	2		
b 67.60						
6 67.60		+	1.7469			-
			64.97			
1.6574	 		2 000		+	-
7 68.54			2.073	<i>[</i>	+	
	-	+	101.19		1	1
2.3113	-	-	10 60	78	1	
8 68.44	-	-	68.2	2		
	+	-	140.0	4	1	
9 61,49	+	+	0.881	3	_	
9 61,47			64-0			
2 >===		-	V 1-82	7		
2.2723			0.54	O7		
10 69.03	+		68,1	7		
	y se a de la companya	16382617244	<u> 10051</u>			

J. SZUEWSKI	Man. Aug. 7,2006	
J. SZULEWSKI J. CAMPBELL R. BRUST	Steren	15.7
R. BRUST		
Desc		
DH ALAN COTTON	W. SYDE OF CHARLOTTE	
	M-1777-191-1977-1977-19	Priliti
	SIDE OF FREDRICK ST	
DA MAIL SEVONS	· SIDEDE FREDRICK ST	
	╶┤╏╏╏╏╏╏	
 		
	SIDE OF OKEECHOBEE	RA
		
		
DA NAVA SETON	E SOF OF CLARE AVE.	╎╎ ┼┼┼┼┼
` ┣╄╂╇╇╇╃┼┼┼┼┼┼┼┼┼		$\left \begin{array}{cccccccccccccccccccccccccccccccccccc$
H-14-1-1-1-1-1-1-1-1-1-1-1-1-1-1-1-1-1-1		
? } 		
· 		
}- - - - - - - - - - - - - 		
		

	BENC	H RUN			J	Szu	Eusi	K/ , ,		Max	v. A	10,6.	7, 20	06				
1678.015				SEWMD '	耳	CAN	EUS!	4						111.	Skal	no	Is	
					R	BRUS	7		111									
	PBF-27	AVI (COUT.)		}								\prod	TLL			TIL	\prod	Τ
				·					T		$T \coprod$							T
+	H. (.		ELEVI		1	650												1
10061																		, T
1.0061 68.68		3.4645										111	111				111	,
-60.00-		69,38									111	111					+++	1
1 1110	+		.								111	111		111		11	1.1:	+
1,4169 68.91	-	1.6/29					1111	111	1111		111	111	111	111	1	+++	+++	,+
68.11	-	68.70	1			<u> </u>	++++	111	1111		_	111	+++			-	+++	,+
1	-	100,712	1	,	.		++++	111	111	111	+++	+++	+++	1	+++	11	+++	+
11.39	-	1.9284	+ 1	i			++++	+++	1111	+++	+++	+++	++++				+++	+
11.34	-	12.87		 [++++	+++	++++	111	+++	+++	++++			-	+++	+
1 3:00	-	19.01	+			1111	++++	+++	++++	+++	+++	+++	++++				+++	+
1.8182	-	1.5038	+	 ;			++++	+++	++++	+++	+++	+++	++++				+++	+
8.09	-	10.24	-	1	- 	171	++++	+++	1111	+++	+++	+++	++++	 			+++	+
	+	10.07	+	1	1-1-1-4		++++	+++	++++	+++	+++	+++	++++	+++		 		+
	-	-	+	1	 	- 	++++	++++		11	1	 		- l,		11	+++	+
	_	-	-		1	 	++++	++++	++++	114	44	HAY	1-1-1-1	04	7/6	AM		+
		+	-		++-	-+++	++++	++++	++++	+++	+++	+++	++++	-+	++++	-++-		+
	-+	-	-			+++	++++	++++	 	+++	+++	+++	 	+++	+++	-++-	+++	+
					1	+++	++++	++++	HHH	+++	+++	+++	╁┼╆┤	+++		-+	H	+
Processor.		1 - 1	+		11	-+++	++++	++++	+++	+++	+++	+++	╀┼┼	+++	-+++	-+++	++	+
·		**************************************			##	+++	++++	++++		+++	+++	+++	++++	++-	+++	+++	++	+
					1	+++	++++	++++	+++	+++	+++	+++		+++	+++	+++	+	+
					1	+++	++++	++++		+++	+++	+++			+++		+	+
					1-1-1-1	+++	++++	++++		+++	+++	+++	1111	++1	+++	444	+	+
					1	+++	++++	++++		+++	+++	+++-				444	+	4
				1	1-1-1-1	+++	++++	4444		444	+++	 		444	441	441	4	4
				1	1	111	4444	1111		444	444		1111	444	444	111		1
-					1111	44	444	1111		444	111		111	111	111			1
				<u> </u>		111	1111	1111		111	111							
						444	1111	1111										
			1			111	1111	1111	. [] [111	111	$\Gamma \cap \Gamma$		T I I	T - 1	1	1	7

5 1

الدوم كالأمر

J. Sales

```
Identification_Information:
          Ci tati on:
                     Citation_Information:
                               Originator: Nick Miller, Inc. (comp.)
                               Originator: Stephen M. Gordon, PSM(ed.)
Publication_Date: 20060315
Publication_Time: Unknown
Title: S.F.W.M.D. Monitoring Well PBF-2
                               Edition: 1
                               Publication_Information:
                                          Publication Place: West Palm Beach, FL
                                          Publisher: South Florida Water Management District
          Description:
                     Abstract:
                               South Florida Water Management District Monitoring Well
                               PBF-2.
                     Purpose:
                               To determine as built dimensions relative to NAVD 88 and
                               NGVD 29 vertical datum
          Time_Period_of_Content:
                     Time_Period_Information:
                               Si ngl e_Date/Ti me:
                                          Cal endar_Date: 20060818
                     Currentness_Reference: Publication Date
          Status:
                     Progress: Complete
                     Mai ntenance_and_Update_Frequency: Unknown
          Spati al _Domai n:
                     Boundi ng_Coordi nates:
                               West_Boundi ng_Coordi nate: -080D 03M 48.0S
East_Boundi ng_Coordi nate: -080D 03M 15.0S
North_Boundi ng_Coordi nate: +26D 43M 05.0S
South_Boundi ng_Coordi nate: +26D 41M 52.0S
          Keywords:
                     Theme:
                               Theme_Keyword_Thesaurus: Tri - Service Spatial Data Standard
                               Theme_Keyword: Improvement
                               Theme_Keyword: Geodedic/Cadastral
                     PI ace:
                               Pl ace_Keyword_Thesaurus: None
                               Place_Keyword: S.F.W.M.D. Monitoring Well PBF-2
Place_Keyword: Sec. 28, Twp. 43 S., Rge. 43 E
Place_Keyword: Palm Beach County, Florida
Place_Keyword_Thesaurus: Geographic Names Information System
                               Place_Keyword: Florida
                               Place_Keyword: Palm Beach County
                               Place_Keyword: Palm Beach
          Access_Constraints: None
          Use_Constraints: None
          Point_of_Contact:
                     Contact_Information:
                               Contact_Person_Pri mary:
                                          Contact_Person: Howard Ehmke
                                          Contact_Organization: South Florida Water Management
District
                               Contact_Position: Project Manager
                               Contact_Address:
                                         Address_Type: mailing and physical address
Address: 3301 Gun Club Road
City: West Palm Beach
                                          State_or_Province: Florida
                                          Postal_Code: 33406
                                          Country: USA
                               Contact_Voi ce_Tel ephone: 561-682-6672
                               Contact_Electronic_Mail_Address: hehmke@sfwmd.gov
Data_Quality_Information:
          Attribute_Accuracy:
                     Attribute_Accuracy_Report: N/A
          Logical_Consistency_Report:
Horizontal data was established using mapping grade GPS
```

Page 1

equipment. Vertical data was established using NGS control points REFERENCE 2 & A71. Coordinates are in the Florida State Plane Coordinate System, East Zone, NAD 83/90. Elevations are in the NAVD 88 and the NGVD 29.

Completeness_Report:

Horizontal location taken at site benchmark Lat. +26D 42M 17.0S Long. -080D 03M 48.0S N 862, 961 ft E 961, 966 ft Site Benchmark. "PBF-2" is a South Florida Water Management District (SFWMD) aluminum disk set in concrete. FROM THE INTERSECTION OF AUSTRALIAN AVE. AND OKEECHOBEE BLVD, GO EAST ON OKEECHOBEE BLVD. FOR O. 1 MILE TO TAMARIND AVE. GO SOUTH ON TAMARIND AVE FOR +/- 400 FEET TO ACCESS ROAD ON YOUR RIGHT. TAKE RIGHT ON ACCESS ROAD AND HEAD SOUTHWEST FOR +/- 300 FEET TO A GATED PARKING LOT. MAKE RIGHT INTO THE GATED PARKING LOT AND CONTINUE NORTH WEST FOR +/- 250 FEET TO A PAVED ROAD. TURN LEFT ONTO THE PAVED ROAD AND CONTINUE SOUTHWEST FOR +/- 100 FEET TO A FENCED IN PARKING LOT. TURN RIGHT INTO THE PARKING LOT AND CONTINUE NORTHWEST FOR +/-135 FEET TO MONUMENT ON THE RIGHT. MONUMENT IS SET IN THE SOUTHWEST CORNER OF A 3 FEET BY 3 FEET CONCRETE PAD LOCATED 10.1 FEET SOUTH OF THE CENTERLINE OF A SANITARY MANHOLE, 33.4 FEET WEST OF THE CENTER OF A CONCRETE LIGHT POST AND 49.45 FEET NORTHWEST OF THE NORTHWEST CORNER OF CATCH BASIN GRATE. Benchmark Elevation is 14.83 feet (NAVD 88). Well Elevation (PBF-2) is 17.60 feet (NAVD 88) as observed at the existing reference mark for the well which is a black mark at the top of the metal flange at the center of the well. Concrete Pad Elevation is 14.78 feet (NAVD 88). Ground Elevation is 14.36 feet (NAVD 88). NGVD 29 minus NAVD 88 equals 1.526 feet. The NGVD 1929 value was taken from the NGS superseded control value for benchmark A 71. Vertical Control used REFERECE 2 El. 4.400 (m) (NAVD 88) El. 4.868 (m) (NGVD 29), A 71 El. 5.260 (m) (NAVD 88) EI. 5.725 (m) (NGVD 29).

Posi ti onal _Accuracy:

Hori zontal Posi ti onal Accuracy:

Horizontal_Positional_Accuracy_Report:
The horizontal position of Site Benchmark "PBF-2" was established using a mapping grade GPS receiver (Trimble Pro XR in accordance with the Florida Minimum Technical Standards (Chapter 61G17-6, Florida Administrative Code).

Quanti tati ve_Hori zontal _Posi ti onal _Accuracy_Assessment: Horizontal_Positional_Accuracy_Value: 3 to 5 meters Horizontal_Positional_Accuracy_Explanation: The intended

positional accuracy for this survey is 3 to 5 meters more or less. Vertical_Positional_Accuracy:

Verti cal _Posi ti onal _Accuracy_Report:

A level line was run originating on benchmark REFERENCE 2 and terminating at benchmark A 71 with an allowable error of 8mm times the square root of the distance leveled (in kilometers).

loop, 0.008 m closure in 3.91 km, max. allowed 0.016m.

```
Li neage:
```

Process_Step:

Process_Description:

The horizontal work was performed using a Trimble Pro XR GPS receiver (mapping grade). The level loop was run with a Leica DNAO3 digital level.

Process_Date: 20060816

Metadata_Reference_Information: Metadata_Date: 20060818

Metadata_Contact:

Contact Information:

Contact_Person_Pri mary:

Contact_Person: Stephen M. Gordon

Contact_Organization: Nick Miller, Inc. Contact_Position: Project Surveyor Contact_Address:

Address_Type: mailing and physical address Address: 2560 RCA_Blvd., Suite 105

City: Palm Beach Gardens State_or_Province: Florida

Postal _Code: 33410

Country: USA

Contact_Voice_Telephone: 561-627-5200

Contact_Facsimile_Telephone: 561-627-0983

Contact_Electronic_Mail_Address: sgordon@nickmillerinc.com

Metadata_Standard_Name: FGDC Content Standards for Digital Geospatial Metadata

Metadata_Standard_Version: 2.0

Metadata_Time_Convention: Local time Metadata_Access_Constraints: South Florida Water Management District controls

access.

Metadata_Use_Constraints: Per South Florida Water Management District

Metadata_Securi ty_I nformation:

Metadata_Securi ty_HandI i ng_Description: None

Metadata_Securi ty_Classification: Unclassified Metadata_Security_Classification_System: Structure

PBF-2. ABS

Windows Abstra Version 2.3 -- Jan 1, 2004 Wed Aug 16 16:30:00 2006

-*- FIELD ABSTRACT -*-

060807-060807 HGZ L10786 8.0 MM ORDER 2 CLASS 2 PAGE 1 SOUTH FLORI DA WATER MANAGEMENT DI STRI CT PALM BEACH COUNTY MONI TORI NG WELLS ESTABLI SH BENCH MARK NEAR MONI TORI NG WELL PBF-2

	FROM TO		START	F/B	DIST TOTAL (KM)	ELEV DIFF (MT)		-(F+B) TOTAL (MM)	MEAN DIFF FLD ELEV (MT)	C
0332	REFERENCE	2							4. 40000	
	REFERENCE A 71	2	8070900	F	2. 36	0. 85157	*	0.00	0. 85157	1
0334	A / I				2. 36			0.00	5. 25157	
	A 71		8071240		1. 56	-0. 73069	 * *	-3.43	-0. 73241	1
0331	PBF-2 FLEVATION	DE IECTI	8071430		1. 55 3. 91	0. 73413		-3.43	4. 51916♀]
	FIFVALLUN	スヒンヒしょし	UNI AINI) f	・ベベいド	CUULS					

ELEVATION REJECTION AND ERROR CODES

C - section elevation difference was rejected for cause

ie. *43* record rejection code set to "F"

R - section elevation difference was rejected by Halperin rejection algorithm

e - section elevation difference does not include refraction correction

- section elevation difference does not include rod correction

INSTRUMENT CODE INSTRUMENT RODS

1 243 - 332854 396 - 333 396 - 444

LEVEL LINE SECTION RUNNING TREE

0332 0334 0331₽ FIELD DISTANCE VS. COMPUTED FROM T0 N. LATI TUDE W. LONGI TUDE 0332 264305 0800315 0.00 0.00 0800318 0332 0334 264152 2.36 2.25 0334 0331 264216 0800348 1.55 1. 11♀

Windows Abstra Version 2.3 -- Jan 1, 2004 -- Wed Aug 16 16:30:00 2006

SECTI ON

우

FROM TO ERRORMESSAGES

South Florida Water Management District Palm Beach County Wells Vertical Control Summary

	Vertical Control				Well Elevations			NGS Blue Book			Location			Ì										
Control Name			NA\	/D 88	NG	VD 29	Diff	Desc	NA\	/D 88	Line No	Part No	SSN No		bstract Value	es	NAD	83 (dec)	NAD	83 (dms)	Lat min (dec)	Long min (dec)	Lat min (dms)	Long min (dms)
	Order	Class	meter	foot	meter	foot	foot	Desc	diff (ft)	elev (ft)	Lille NO	Fait NO	JON NO	elev (m)	diff (m)	diff (ft)	Latitude	Longitude	Latitude	Longitude	Lat max (dec)	Long max (dec)	Lat max (dms)	Long max (dms)
I																l			1					
																					1			
LKBC1C			12.260	40.222	12.624	41.419	-1.197						325	12.260	0.000	0.000	27.43278	81.13306	27.25580	81.07590	27.42889	81.11583	27.25440	81.06570
								Well LKBC1C	4.305	44.527							27.43278	81.13306	27.25580	81.07590	27.43722	81.13306	27.26140	81.07590
								Ground Elevation	0.045	40.267							27.43278	81.13306	27.25580	81.07590				
								Concrete Pad	0.525	40.747							27.43278	81.13306	27.25580	81.07590				
C 555	Second	1	13.892	45.577	14.257	46.774	-1.197						327	13.892	0.000	0.000	27.43722	81.12333	27.26140	81.07240				
B 555	Second	- 1	14.822	48.629	15.188	49.829	-1.200						326	14.824	-0.002	-0.008	27.42889	81.11583	27.25440	81.06570				
																					1			
LKBC2B			13.001	42.654	13.366	43.850	-1.197						328	13.001	0.000	0.000	27.46666	81.15139	27.27600	81.09050	27.45979	81.13441	27.27352	81.08039
								Well LKBC2B	3.840	46.494							27.46666	81.15139	27.27600	81.09050	27.46666	81.15139	27.27600	81.09050
								Ground Elevation	0.180	42.834							27.46666	81.15139	27.27600	81.09050				
								Concrete Pad	0.530	43.184							27.46666	81.15139	27.27600	81.09050				
KR 1506	Second	1	13.994	45.912	14.359	47.111	-1.199						329	13.994	0.000	0.000	27.45979	81.13441	27.27352	81.08039				
KR 1499	Second	- 1	14.340	47.047	14.705	48.244	-1.197						330	14.343	-0.003	-0.010	27.46660	81.13905	27.27597	81.08206				
	_																				•			
LKBC3A			12.935	42.438	13.299	43.631	-1.193						321	12.935	0.000	0.000	27.49806	81.21111	27.29530	81.12400	27.48194	81.21111	27.28550	81.12400
					(NG	VD offset from	r F 555)	Well LKBC3A	4.690	47.128							27.49806	81.21111	27.29530	81.12400	27.49806	81.30441	27.29530	81.18159
								Ground Elevation	0.110	42.548							27.49806	81.21111	27.29530	81.12400				
								Concrete Pad	0.580	43.018							27.49806	81.21111	27.29530	81.12400				
V 462	Second	1	17.106	56.122	17.470	57.315	-1.193						320	17.106	0.000	0.000	27.48194	81.21472	27.28550	81.12530				
U 462	Second	- 1	14.314	46.962	14.678	48.155	-1.193						319	14.316	-0.002	-0.007	27.49389	81.30441	27.29380	81.18159				
																					1			
LKBC3B			13.143	43.122	13.508	44.318	-1.197						322	13.143	0.000	0.000	27.49083	81.17861	27.29270	81.10430	27.48861	81.16000	27.29190	81.09360
								Well LKBC3B	3.320	46.442							27.49083	81.17861	27.29270	81.10430	27.49611	81.17861	27.29460	81.10430
								Ground Elevation	0.270	43.392							27.49083	81.17861	27.29270	81.10430				
								Concrete Pad	0.470	43.592							27.49083	81.17861	27.29270	81.10430				
KKR PC 41	Second	I	14.392	47.218	14.756	48.414	-1.196						324	14.392	0.000	0.000	27.48861	81.16000	27.29190	81.09360				
KKR PC 26	Second	I	15.185	49.819	15.550	51.016	-1.197						323	15.184	0.001	0.002	27.49611	81.16722	27.29460	81.10020	J			
																					1			
PBF-2			4.519	14.827	4.984	16.352	-1.526						331	4.519	0.000	0.000	26.70472	80.06333	26.42170	80.03480	26.69778	80.05417	26.41520	80.03150
								Well PBF-2	2.770	17.597							26.70472	80.06333	26.42170	80.03480	26.71806	80.06333	26.43050	80.03480
								Ground Elevation	-0.470	14.357							26.70472	80.06333	26.42170	80.03480				
								Concrete Pad	-0.050	14.777							26.70472	80.06333	26.42170	80.03480				
REFERENCE 2	First	I	4.400	14.436	4.868	15.971	-1.535						332	4.400	0.000	0.000	26.71806	80.05417	26.43050	80.03150				
A 71	First	II	5.260	17.257	5.725	18.783	-1.526						334	5.252	0.008	0.028	26.69778	80.05500	26.41520	80.03180]			

= NGVD 29 Elevation from CERP Project (NGVD29.txt)
= Assumed Closest control for NGVD 29 Adjustment
= No NGVD29 Data - Used VERTCON
= Superseded Survey Control



SOUTH FLORIDA WATER MANAGEMENT DISTRICT

				Rev. 4/01					
COUNTY PALM BEACH	PROJECT Hyd Kissimmee Riv Wells	drology - er & Palm Beach	DESIGNATION PBF-2 2006						
SECTION 28	TOWNSHIP 4	3 SOUTH	RANGE 43 EAST						
GEOGRAPHIC INDEX OF QUAD									
Established by Nick Miller Inc. Recovered by		NAME OF QUADRANGLE PALM BEACH							
SURVEYOR Stephen M. Gordon DA	ATE <u>08/02/2006</u>	FIELD BOOK 15 PAGE 01							
HORIZONTAL DATUM: 1927 1983 Other (circle one) ZONE E or W									
STATE PLANE COORDINATES		E 961,966 ft		N 862,961 ft					
LATITUDE: N 26.70472°		LONGITUDE: W 80.06333°							
VERTICAL DATUM: MSL 1929	1988 Other	(circle	e one)	EL. 14.83 ft					
VERTICAL DATUM: MSL 1929	1988 Other	(circle	e one)	EL. 16.35 ft					
CONTROL ACCURACY: HORIZONTAL 1 2 3 SUB-METER (circle one) VERTICAL 1 2 3									
DESCRIPTION									
To Reach:									
FROM THE INTERSECTION OF AUSOKEECHOBEE BLVD. FOR 0.1 MILE FEET TO ACCESS ROAD ON YOUR FOR +/- 300 FEET TO A GATED PARCONTINUE NORTH WEST FOR +/- 2 AND CONTINUE SOUTHWEST FOR THE PARKING LOT AND CONTINUE MONUMENT IS SET IN THE SOUTH 10.1 FEET SOUTH OF THE CENTER OF A CONCRETE LIGHT POST AND	TO TAMARIND A RIGHT. TAKE RI RKING LOT. MAKI 250 FEET TO A P. +/- 100 FEET TO NORTHWEST F WEST CORNER RLINE OF A SANI	AVE. GO SOUTH ON GHT ON ACCESS ROE RIGHT INTO THE GOOD TURN LOOK FENCED IN PARK OR +/- 135 FEET TO OF A 3 FEET BY 3 FETARY MANHOLE, 33.4	TAMARIND AD AND HE GATED PARE LEFT ONTO ING LOT. TU MONUMENT EET CONCR 4 FEET WES	AVE FOR +/- 400 EAD SOUTHWEST KING LOT AND THE PAVED ROAD JRN RIGHT INTO T ON THE RIGHT. ETE PAD LOCATED ST OF THE CENTER					

Benchmarks Used: REFERENCE 2 & A71

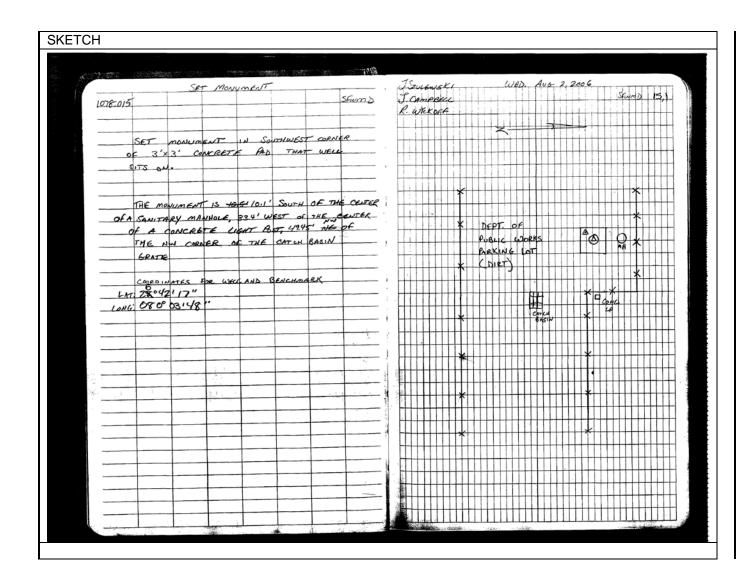
Notable Land marks:

CATCH BASIN GRATE.



SOUTH FLORIDA WATER MANAGEMENT DISTRICT

Rev. 4/01



DATASHEETS Page 1 of 3

The NGS Data Sheet

See file dsdata.txt for more information about the datasheet.

```
PROGRAM = datasheet95, VERSION = 8.7
1 National Geodetic Survey, Retrieval Date = JULY 22, 2015
AD2829 DESIGNATION - EAST RM 2
AD2829 PID - AD2829
AD2829 STATE/COUNTY- FL/PALM BEACH
AD2829 COUNTRY - US
AD2829 USGS QUAD - PALM BEACH (1983)
AD2829
AD2829
                              *CURRENT SURVEY CONTROL
AD2829
AD2829* NAD 83(1986) POSITION- 26 43 05.28 (N) 080 03 16.06 (W) HD HELD1
AD2829* NAVD 88 ORTHO HEIGHT - 4.400 (meters) 14.44 (feet) ADJUSTED
AD2829
                            -26.54 (meters)
4.393 (meters)
14.41 (feet) COMP
NAVD
AD2829 GEOID HEIGHT -
                                                                  GEOID12B
AD2829 DYNAMIC HEIGHT - 4.393 (meters AD2829 MODELED GRAVITY - 979,119.8 (mgal)
                                                                  NAVD 88
AD2829
AD2829 VERT ORDER - FIRST CLASS I
AD2829
AD2829. The horizontal coordinates were determined by differentially corrected
AD2829.hand held GPS observations or other comparable positioning techniques
AD2829.and have an estimated accuracy of +/- 3 meters.
AD2829.
AD2829. The orthometric height was determined by differential leveling and
AD2829.adjusted by the NATIONAL GEODETIC SURVEY
AD2829.in June 1991.
AD2829
AD2829. The dynamic height is computed by dividing the NAVD 88
AD2829.geopotential number by the normal gravity value computed on the
AD2829. Geodetic Reference System of 1980 (GRS 80) ellipsoid at 45
AD2829.degrees latitude (q = 980.6199 \text{ gals.}).
AD2829. The modeled gravity was interpolated from observed gravity values.
AD2829
AD2829;
                          North
                                       East
                                              Units Estimated Accuracy
AD2829; SPC FL E - 264,523.7
                                    294,079.2 MT (+/- 3 meters HH1 GPS)
AD2829
                               SUPERSEDED SURVEY CONTROL
AD2829
AD2829
AD2829 NGVD 29 (??/??/92) 4.868 (m)
                                                15.97 (f) SUPERSEDED 1 1
AD2829 NGVD 29 (09/01/92) 4.868 (m)
                                                 15.97 (f) ADJUSTED
AD2829
AD2829. Superseded values are not recommended for survey control.
AD2829.NGS no longer adjusts projects to the NAD 27 or NGVD 29 datums.
AD2829. See file dsdata.txt to determine how the superseded data were derived.
AD2829
AD2829 U.S. NATIONAL GRID SPATIAL ADDRESS: 17RNK9404755565(NAD 83)
AD2829
AD2829 MARKER: DR = REFERENCE MARK DISK
AD2829 SETTING: 7 = SET IN TOP OF CONCRETE MONUMENT
AD2829 SP SET: CONCRETE POST
AD2829 STAMPING: REFERENCE NO 2
AD2829 MARK LOGO: CGS
AD2829 PROJECTION: PROJECTING 3 CENTIMETERS
AD2829 STABILITY: C = MAY HOLD, BUT OF TYPE COMMONLY SUBJECT TO
```

```
AD2829+STABILITY: SURFACE MOTION
AD2829 SATELLITE: THE SITE LOCATION WAS REPORTED AS SUITABLE FOR
AD2829+SATELLITE: SATELLITE OBSERVATIONS - April 25, 2006
AD2829
AD2829 HISTORY - Date Condition
                                                 Report By
AD2829 HISTORY
                   - 1924
                              MONUMENTED
                   - 1965
AD2829 HISTORY
                               GOOD
                                                 CGS
                   - 1973 GOOD
AD2829 HISTORY
                                                 NGS
AD2829 HISTORY
                    - 19910117 GOOD
                                                 NGS
AD2829 HISTORY
                                                USPSQD
AD2829 HISTORY - 20020330 GOOD

AD2829 HISTORY - 20030409 GOOD

AD2829 HISTORY - 20040409 GOOD

AD2829 HISTORY - 20050408 GOOD

AD2829 HISTORY - 20060425 GOOD
                    - 20020330 GOOD
                                                USPSQD
                                                USPSQD
                                                 USPSOD
AD2829
AD2829
                                 STATION DESCRIPTION
AD2829
AD2829'DESCRIBED BY COAST AND GEODETIC SURVEY 1965
AD2829'AT WEST PALM BEACH.
AD2829'AT WEST PALM BEACH, IN SECTION 21, R 43 E, T 43 S, ABOUT 313.0
AD2829'FEET SOUTHEAST OF THE SOUTHEAST CORNER OF THE FLORIDA EAST
AD2829'COAST RAILWAY STATION, 340.0 FEET EAST OF AND ACROSS SIDE
AD2829'TRACKS FROM THE EAST RAIL OF THE NORTHBOUND TRACK, NEAR NORTHWEST
AD2829'CORNER OF LAWN OF THE CITY ENGINEERS BUILDING, 105.0 FEET
AD2829'WEST-SOUTHWEST OF THE NORTHWEST CORNER OF THE BUILDING, 65.0
AD2829'FEET NORTH OF THE CENTER LINE OF 5TH STREET, 30.0 FEET EAST OF
AD2829'THE CENTER LINE OF EAST RAILROAD AVE., 9.8 FEET SOUTH OF THE
AD2829'SOUTH RAIL OF A SPUR TRACK, 6.6 FEET EAST OF THE EAST EDGE OF THE
AD2829'SIDEWALK, ABOUT LEVEL WITH THE SIDEWALK AND SET IN THE TOP OF A
AD2829'CONCRETE POST PROJECTING 0.2 FOOT. NOTE-- THE RAILWAY STATION
AD2829'NO LONGER EXISTS. 9.8 FEET SOUTH OF THE SOUTH RAIL OF A SPUR
AD2829'TRACK SHOULD BE DELETED.
AD2829
AD2829
                                 STATION RECOVERY (1973)
AD2829
AD2829'RECOVERY NOTE BY NATIONAL GEODETIC SURVEY 1973
AD2829'RECOVERED IN GOOD CONDITION.
AD2829
AD2829
                                 STATION RECOVERY (1991)
AD2829
AD2829'RECOVERY NOTE BY NATIONAL GEODETIC SURVEY 1991
AD2829'IN WEST PALM BEACH, AT 415 5TH STREET, 33.1 M (108.6 FT) WEST OF THE
AD2829'NORTHWEST CORNER OF THE DAMSEL AND GELSTON P.A. LAWYERS OFFICE AT
AD2829'415 5TH STREET, 19.2 M (63.0 FT) NORTH OF AND LEVEL WITH THE CENTER
AD2829'OF 5TH STREET, 14.7 M (48.2 FT) SOUTHEAST OF THE CURB OF EL CAMPEON
AD2829'BOULEVARD, 3.5 M (11.5 FT) NORTHEAST OF A UTILITY BRACE POLE WITH A
AD2829'GUY WIRE, 0.2 M (0.7 FT) SOUTHEAST OF A WITNESS POST, AND THE
AD2829'MONUMENT IS RECESSED 0.05 M (0.16 FT) BELOW THE GROUND SURFACE.
AD2829
AD2829
                                 STATION RECOVERY (2002)
AD2829
AD2829'RECOVERY NOTE BY US POWER SQUADRON 2002 (AAS)
AD2829'5TH STREET DEADENDS AT LOCATION OF MARK. EL CAMPEON BLVD IS NOW
AD2829'CALLED NORTH QUADRILLE
AD2829
AD2829
                                 STATION RECOVERY (2003)
AD2829
AD2829'RECOVERY NOTE BY US POWER SQUADRON 2003 (AAS)
AD2829'MARK NOW FENCED IN ON PROPERTY AT 415 5TH STREET. CAN BE VIEWED THRU
AD2829'FENCE.
AD2829
AD2829
                                 STATION RECOVERY (2004)
AD2829
AD2829'RECOVERY NOTE BY US POWER SQUADRON 2004 (AAS)
AD2829'RECOVERED IN GOOD CONDITION.
AD2829
```

http://www.ngs.noaa.gov/cgi-bin/ds_mark.prl?PidBox=AD2829

```
AD2829
AD2829'RECOVERY NOTE BY US POWER SQUADRON 2005 (AAS)
AD2829'RECOVERED IN GOOD CONDITION.
AD2829
AD2829
AD2829
AD2829
AD2829
AD2829'RECOVERY NOTE BY US POWER SQUADRON 2006 (AAS)
AD2829'RECOVERY NOTE BY US POWER SQUADRON 2006 (AAS)
AD2829'RECOVERED IN GOOD CONDITION.

*** retrieval complete.
Elapsed Time = 00:00:02
```

The NGS Data Sheet

See file dsdata.txt for more information about the datasheet.

```
AD2819 DESIGNATION - A 71
AD2819 PID - AD28
 AD2819
         PTD
                         AD2819
         STATE/COUNTY- FL/PALM BEACH
AD2819
         USGS QUAD - PALM BEACH (1983)
 AD2819
 AD2819
                                  *CURRENT SURVEY CONTROL
 AD2819
 AD2819
                                                080 03 18.
 AD2819* NAD 83(1986)-
                         26 41 52.
                                         (N)
                                                                 (W)
                                                                         SCALED
 AD2819* NAVD 88
                                 5.260
                                                        17.26
                                                                 (feet)
                                        (meters)
                                                                         ADJUSTED
 AD2819
 AD2819
         GEOID HEIGHT-
                                 -26.46
                                          (meters)
                                                                         GEOID03
 AD2819
         DYNAMIC HT -
                                   5.252 (meters)
                                                         17.23
                                                                 (feet)
                                                                         COMP
                             979,118.6
 AD2819
         MODELED GRAV-
                                                                         NAVD 88
                                          (mgal)
 AD2819
         VERT ORDER - FIRST
                                    CLASS II
 AD2819
 AD2819
 AD2819. The horizontal coordinates were scaled from a topographic map and have
 AD2819.an estimated accuracy of +/- 6 seconds.
 AD2819
 AD2819. The orthometric height was determined by differential leveling
 AD2819.and adjusted by the National Geodetic Survey in June 1991..
 AD2819.WARNING-Repeat measurements at this control monument indicate possible
 AD2819.vertical movement.
 AD2819
 AD2819. The geoid height was determined by GEOID03.
 AD2819
 AD2819. The dynamic height is computed by dividing the NAVD 88
AD2819.geopotential number by the normal gravity value computed on the AD2819.Geodetic Reference System of 1980 (GRS 80) ellipsoid at 45
 AD2819.degrees latitude (g = 980.6199 \text{ gals.}).
 AD2819
 AD2819. The modeled gravity was interpolated from observed gravity values.
 AD2819
 AD2819;
                              North
                                             East
                                                      Units Estimated Accuracy
 AD2819; SPC FL E
                          262,270.
                                          294,040.
                                                        MT (+/-180 \text{ meters Scaled})
 AD2819
 AD2819
                                   SUPERSEDED SURVEY CONTROL
 AD2819
 AD2819
         NGVD 29 (09/01/92)
                                 5.725
                                                        18.78
                                                                (f) ADJUSTED
                                                                                  1 2
                                        ( m )
 AD2819
 AD2819. Superseded values are not recommended for survey control.
 AD2819.NGS no longer adjusts projects to the NAD 27 or NGVD 29 datums.
 AD2819. See file dsdata.txt to determine how the superseded data were derived.
 AD2819
 AD2819_U.S. NATIONAL GRID SPATIAL ADDRESS: 17RNK940533(NAD 83)
AD2819_MARKER: DB = BENCH MARK DISK
AD2819_SETTING: 7 = SET IN TOP OF CONCRETE MONUMENT
 AD2819_SP_SET: CONCRETE POST
AD2819_STAMPING: A 71 1934
AD2819_MARK LOGO: CGS
 AD2819 PROJECTION: FLUSH
AD2819_MAGNETIC: N = NO MAGNETIC MATERIAL AD2819_STABILITY: C = MAY HOLD, BUT OF TYPE COMMONLY SUBJECT TO
 AD2819+STABILITY: SURFACE MOTION
 AD2819 SATELLITE: THE SITE LOCATION WAS REPORTED AS SUITABLE FOR
 AD2819+SATELLITE: SATELLITE OBSERVATIONS - April 25, 2006
 AD2819
 AD2819
        HISTORY
                      - Date
                                  Condition
                                                     Report By
 AD2819
                      - 1934
         HISTORY
                                  MONUMENTED
                                                     CGS
                      - 1965
 AD2819
         HISTORY
                                  GOOD
                                                     NGS
 AD2819
        HISTORY
                      - 1973
                                  GOOD
                                                     NGS
        HISTORY
                      - 1979
 AD2819
                                  GOOD
                                                     NGS
 AD2819
         HISTORY
                      - 1987
                                  MARK NOT FOUND
                                                     USPSQD
                      - 19910115 GOOD
 AD2819
        HISTORY
                                                    NGS
                      - 20020408 GOOD
 AD2819
        HISTORY
                                                    USPSQD
                      - 20020514 GOOD
 AD2819 HISTORY
                                                    MAPTEC
```

```
AD2819
         HISTORY
                        - 20040408 GOOD
                                                           USPSOD
        HISTORY
                        - 20050408 GOOD
AD2819
                                                           USPSOD
AD2819
        HISTORY
                        - 20060425 GOOD
                                                           USPSQD
AD2819
                                        STATION DESCRIPTION
AD2819
AD2819
AD2819'DESCRIBED BY NATIONAL GEODETIC SURVEY 1965
AD2819'AT WEST PALM BEACH.

AD2819'AT WEST PALM BEACH, ABOUT 1.45 MILE SOUTH ALONG THE FLORIDA EAST

AD2819'COAST RAILWAY FROM THE PASSENGER STATION, IN SECTION 28, R 43 E,
AD2819'T 43 S, 0.4 MILE SOUTH OF MILEPOST 300, AT THE CROSSING OF PARK AD2819'PLACE, 150.0 FEET NORTHEAST OF THE NORTHEAST RAIL OF THE
AD2819'NORTHBOUND TRACK, 22.5 FEET NORTH OF THE NORTH CURB OF PARK AD2819'PLACE, 26.0 FEET WEST OF THE SOUTHEAST CORNER OF A LARGE CONCRETE AD2819'BLOCK BUILDING, 1.5 FEET SOUTH OF THE SOUTH SIDE OF BUILDING,
AD2819'2.5 FEET SOUTHEAST OF THE EAST SIDE OF A DOOR ON THE SOUTH SIDE
AD2819'OF BUILDING, ABOUT 1 FOOT ABOVE THE LEVEL OF PARK PLACE, AND SET
AD2819'IN THE TOP OF A CONCRETE POST PROJECTING 0.3 FOOT. NOTE-- THE
AD2819'RAILWAY PASSENGER STATION NO LONGER EXISTS.
AD2819
AD2819
                                        STATION RECOVERY (1973)
AD2819
AD2819'RECOVERY NOTE BY NATIONAL GEODETIC SURVEY 1973
AD2819'RECOVERED IN GOOD CONDITION.
AD2819
AD2819
                                        STATION RECOVERY (1979)
AD2819
AD2819'RECOVERY NOTE BY NATIONAL GEODETIC SURVEY 1979
AD2819'RECOVERED IN GOOD CONDITION.
AD2819
AD2819
                                        STATION RECOVERY (1987)
AD2819
AD2819'RECOVERY NOTE BY US POWER SQUADRON 1987 (BJS)
AD2819'MARK NOT FOUND.
AD2819
AD2819
                                       STATION RECOVERY (1991)
AD2819
AD2819'RECOVERY NOTE BY NATIONAL GEODETIC SURVEY 1991
AD2819'IN WEST PALM BEACH, AT 429 PARK PLACE, 45.0 M (147.6 FT) EAST OF THE
AD2819'NEAR RAIL OF THE FLORIDA EAST COAST RAILROAD, 15.3 M (50.2 FT) EAST AD2819'OF THE SOUTHWEST CORNER OF PALM BEACH COUNTY SERVICES OFFICES AT 429
AD2819 PARK PLACE, 8.1\ \text{M} (26.6 FT) WEST OF THE SOUTHEAST CORNER OF THE AD2819 BUILDING, 0.4\ \text{M} (1.3 FT) SOUTH OF A WITNESS POST AND THE SOUTH FACE
AD2819 OF THE BUILDING, AND THE MONUMENT PROJECTS 0.05 M (0.16 FT) ABOVE THE
AD2819'GROUND SURFACE.
AD2819
AD2819
                                        STATION RECOVERY (2002)
AD2819
AD2819'RECOVERY NOTE BY US POWER SQUADRON 2002 (AAS)
AD2819 THERE IS NO LONGER A DOOR ON THE SOUTH SIDE OF THE BUILDING
AD2819
AD2819
                                        STATION RECOVERY (2002)
AD2819
AD2819'RECOVERY NOTE BY MAPTECH INCORPORATED 2002 (CDP)
AD2819'RECOVERED AS DESCRIBED.
AD2819'
AD2819
                                       STATION RECOVERY (2004)
AD2819
AD2819
AD2819'RECOVERY NOTE BY US POWER SQUADRON 2004 (AAS)
AD2819'MARK IS 9 INCHES SOUTH OF WITNESS POST
AD2819
AD2819
                                        STATION RECOVERY (2005)
AD2819
AD2819'RECOVERY NOTE BY US POWER SOUADRON 2005 (AAS)
AD2819'RECOVERED IN GOOD CONDITION.
AD2819
AD2819
                                        STATION RECOVERY (2006)
AD2819
AD2819'RECOVERY NOTE BY US POWER SOUADRON 2006 (AAS)
AD2819'RECOVERED IN GOOD CONDITION.
*** retrieval complete.
Elapsed Time = 00:00:00
```

The combination of Second-Order, Class II methods and Third-Order fiberglass level rods produced errors of closure within the FGCS standard for Second-Order, Class II geodetic leveling. The data gathered during this project has been submitted to Mr. Ronnie Taylor, NGS Advisor for the State of Florida for further analysis and recommendations.

SURVEYOR'S CERTIFICATION

In my professional opinion, this report of survey meets applicable portions of the Minimum Technical Standards set forth by the Florida Board of Professional Surveyors and Mappers in Chapter 61-G17, Florida Administrative Code. This report is prepared for the sole and specific use of the South Florida Water Management District and is not assignable.

	NICK MILLER, INC. DBPR Authorization No. 4318	
August 07, 2006	By:	
Date of Survey	Stephen M. Gordon, PSM	
•	Professional Surveyor and Mapper	
	State of Florida	
	Certificate No. 5974	

Surveyor's Report Page 6